




BOOKS OF SURVEY AND DISTRIBUTION

VOL. III

COUNTY OF GALWAY



BOOKS OF SURVEY AND DISTRIBUTION

BEING ABSTRACTS OF VARIOUS SURVEYS AND INSTRUMENTS OF TITLE, 1636-1703

VOL. III COUNTY OF GALWAY

With Map of the county from Petty's Atlas, 1683

Prepared for publication by

BREANDÁN MAC GIOLLA CHOILLE, M.A.

Introductions by

ROBERT C. SIMINGTON, D.LITT.



DUBLIN
STATIONERY OFFICE
FOR THE
IRISH MANUSCRIPTS COMMISSION
1962

© GOVERNMENT OF IRELAND. 1962.

To be purchased from the
GOVERNMENT PUBLICATIONS SALE OFFICE, G.P.O. ARCADE,

DUBLIN 1

or through any Bookseller.

Price £3 15 0

CONTENTS


GENERAL INTRODUCTION	Page v	INTRODUCTION T	O VOL. III.	Page	xxxiii
Books of Survey and Distribution (Quit Rent	Office	Galway Book of S	urvey and Distribut	ion	xxxiii
Series)	v	Petty's Maps of G	alway, Athenry and	Loughrea	xxxiv
Legislation and Sources of Compilation	ix	Creation of Galway			xxxvi
Gross, Civil and Down Surveys	x	Boundaries of the	Facilities (Control of Control of	**	xxxix
Restoration Instruments of Title	xiv			**	
		The transplantatio	n proceedings	4 . 4	xliv
Commission of Grace 1684–88		Decrees of Innoces			xlvii xlix
Forfeited Estates, 1688	xix	Church lands			lii
Committees of Enquiry, 1670 and 1671	xxv	Williamite confisca			liv
Origin of the Auditor's Series	xxvii	The Galway Rent			lvi
Origin of the Quit Rent Office set	xxx	Ancient divisions of	of the county Galway	у	lix
List of Abbre Note on Orda Appendix A.	viations nance Survey Ma Index of parish	.ps	. lxii . lxiii . lxiv		
	TEX	(T			
Tille of Colone Dennis in Desta I and II				6 (M)	- 5
Tables of Galway Baronies in Parts I and II.		**		**	3
Alphabet (or Index) of lands in each barony of				••	7
n n n n	Part II.				154
(Parishes a	re given in alphab	petical order in Append	ix A.)		
BALLINAHINCH BARONY					
Parishes:— Page		Page			Page
The state of the s	makill	29	Ballindoon		34
Umma (Omey) 18		-			31
ROSS BARONY			ARRAN BARONY		
Parishes:— Page		Page	Parishes:—		Page
	(part)		Arran alias Killany		37
KILTARTAN BARONY		*			7
Parishes:— Page Dowras and Kinvarra 44 Kilm	assuth (Vilmand	Page	Doogh		Page
	acouth (Kilmacdurtan	.0	Beagh Kilviconta (Kilbeac		- 022
		48	TENTOONIA (IENOOACO	anty)	33
MOYCULLEN BARONY					
Parishes:— Page		Page			Page
Killanin and Killcumyn (part) 58, 83 Rah Killcumyn 64	on	73	Moycullen	\$140 1914	77

Contents

CLARE BARONY												
Parishes:—			Dogo				Dage					Dogo
TZ:11			Page 86	Killkillury (K'lkilve	0000		Page	Lackagh				Page
77'11 1	3.50	1.5.15.		Killcoonagh		*/2	96	Clare	***	***		103
77.11	***	98.80	90		• •		97	Annaghdoon	**		1989.5	105
TZ:11	**	12.5	93	Killeyny Killnamanagh and	3.5		99	Commer	••	• •	* *	
T7 '11	* *	• •	94	Donapatrick		IO	0, 102	Belclare Tuai		**	• • • •	115
Killursey	4.		95	ATTACAMENT ASSAULT	5.5	77		Delciale Tual	11		**	117
CLONMACNOWE	N BARO	NY										
Parishes :-			Page				Page					Page
Killallagton			122	Kilcloony			128	Kilgerrill				131
Clontuskert	44	12.5	126									
KILCONNELL BA	ARONY											
Parishes:—			Page				Page					Page
Fohanagh			134	Grainge			137	Ahascragh		**	19009	144
Killimor			135	Kilconnell	**	• •	138	Killyan (Killa	an)	• •		147
Clonfert (part)	(2.5)	21.1	137	Aughrim	200.0	500	141					
				PAI	RT II.							
BALLYMOE BAR	RONY											
Parishes :-			Page				Page					Page
Dunamon	***		164	Ballynakill	***		166	Templetogher				168
Kilbegnet		7	164	Killcroane			167	Clonbern				170
Boyounagh			165	Drumatemple (part		1000	168	Dunmore				171
TIAQUIN BARON	NY											
Parishes:—			Page				Page	[For remaining	ng pari	shes of	Tiaquir	ı, see
Kilkerrin	4.4	2.0	174	Clonbern		4.7	174	next page.]				
LONGFORD BAR	ONV											
Parishes:—	ONI		Page				Page					Dage
Kilquain			178	Abbygormacane			184	Donanaghta				Page
Taber	* *	**	179	Willown	* *	575	187	Killtormer	**	*(*)	• • • •	195
Kilnalinoge			180	Meelick	20		188	Lusmagh			• •	
Tiranascragh			181	Clonfert	*		189	Tynagh	÷.:	4.7	• •	199 201
Lickmolassy		**	182	Clontuskert			194	Killimor	* *	**	* * *	202
Dickinotassy		•	102	02020202020			194		• •	••	* *	202
LEITRIM BARON	NY											
Parishes:—			Page				Page					Page
Tynagh			206	Kilteskill			211	Ballynakill				214
Duniry			208	Kilcooly	***		212	Cloonrush				222
Leitrim	212		210	Kilmeen			213	Inishcaltra		• •		224

Contents

DUNKELLIN BARONY									
Parishes:—	Page			Page					Page
Killyhigney (Killeeneen)	228	Killconierin		237	Ardrahan				247
Killeely	229	Lickerrig		239	Killeenavarra				252
Ballynacourty	231	Oranmore		241	Kilcolgan				254
Drumacoo	232	Kilchreest		244	Stradbally				256
Killogilleen	234	Killora		246					
KILLIAN BARONY									
Parishes:—	Page			Page					Page
Ballynakill	258	Teaghboy		260	Athleague				263
Killian	258	Killeroran	261	, 264					
-									
TIAQUIN									_
Parishes:—	Page			Page					Page
Moylough	268	Clonkeencarrol		275	Killosolan				279
Ballymacward	272	Knockmoy	** **	277	Killoscobe	• •	* *	:• •	282
DUNMORE BARONY									
Parishes:—	Page			Page					Page
Tuam	286	Addergoole		298	Killconley (K	ilconla)			304
Dunmore	291, 293-8	Liskewy (Liskeeiry)	••	300	Kilbennan	*.*			307
ATHENRY BARONY									
Parishes :—	Page			Page					Page
Killtullagh	312	Kilreekill	44 44	314	Athenry		• •		317
LOUGHREA BARONY									
Parishes:—	Page			Page					Page
Loughrea	330	Killeenadeema		334	Kilteskil				339
Killinan	330	Kilconickny		335	Kilthomas		**		340
Isertkelly	333			*					Ave.
									Page
		INDEX O	E DEDC	ONE					1000
		INDEA O	r reks	OIND					343



INTRODUCTION

BOOKS OF SURVEY AND DISTRIBUTION

THE following text of the Book of Survey and Distribution for each Irish County is taken from the set of Books of Survey and Distribution, also called Distribution Books, formerly in official use in the Ouit Rent Office, and now lodged in the Public Record Office, Dublin. All the counties of Ireland are included in the series which consists of twenty strongly bound large folio volumes (171 x 13"), covered in green vellum; the county name or names and the Quit Rent Office serial number are printed in gold lettering on the spine of each volume; the further endorsement "Down Survey" is printed between the name of the county and the serial number. Since a common character and history applies to all volumes of the set the series as a whole may first, perhaps, be considered, special features of the actual county being noticed at a later stage (p. xxxiii). From the further circumstances that other series of Books of Survey and Distribution are extant, it is necessary to refer primarily to the particular identity of the Quit Rent Office set as described in the 56th Report (pp. 305-6) of the Deputy Keeper (Mr. J. F. Morrissey) of the Public Record Office (Ireland):

"This set is apparently the series of Distribution Books, Record Commissioners' Reports, Vol. II, p. 627. They are duplicates or copies of the set from the Auditor-General's Office which was preserved in the Record Office . . ."

The series described at the page of the *Reports*, above mentioned, forms the first item of a list signed by James Hardiman, a sub-commissioner of the Record Commission captioned "Classified Schedule of the contents of the Quit Rent Office, Custom House, Dublin." In columns headed "Number of Books" and "Number of each Species" twenty volumes of "Distribution Books" are listed county by county for the whole of Ireland, two, and sometimes three counties usually adjoining being shown to form a single volume. The list is prefaced by a brief description of the nature of the volumes:

"Distribution Books containing the names of the proprietors and forfeiting persons in 1641, the names of the lands, number of acres profitable and unprofitable, and to whom they were distributed under the Act of Settlement." The "commencing date" is stated to be "Charles II."

The summary now here given indicates the arrangement of the twenty volumes as shown by the Record Commissioners' *Reports*, an arrangement which has since prevailed. The figures within square brackets represent the Quit Rent Office numeration printed as already mentioned, on the spine of each volume:

3 volumes each containing three counties, viz. Armagh Down and Antrim [No. 1], Fermanagh, Monaghan and Cavan [No. 3], Derry, Donegal and Tyrone [No. 7]

7 volumes each containing two counties, viz. Kildare and Carlow [No. 2], Dublin and Wicklow [No. 8], Kerry and Waterford [No. 11], Wexford and Kilkenny [No. 12], King's and Queen's counties [No. 13], Westmeath and Longford [No. 16], Meath and Louth [No. 17].

5 volumes each containing one county, viz, Cork [No. 6], Limerick [No. 15], Mayo [No. 18], Tipperary [No. 19], Roscommon [No. 20]

4 volumes of which two contain the county of Clare [Nos. 4 and 5] and two the county of Galway [Nos. 9 and 10] and

r volume containing the counties of Leitrim, Sligo and the barony of Tyrawley, Co. Mayo [No. 14]

The Auditor-General's series, of which the foregoing volumes are copies, is listed in the same *Report* of the Record Commissioners (page 304) and there described as "Books of Survey and Distribution." The number and arrangement of the volumes are identical with the number and arrangement of the copies described above. Of their character, however, a fuller and more precise description is given and as this equally applies to the Quit Rent Office set it is here reproduced:

"These books are complete references to the maps in the Surveyor-General's Office, except the books of Galway, Mayo and Roscommon of which there are no corresponding maps of the Down Survey² and appear to be references

¹ This Schedule was the outcome of a visit to the Quit Rent Office by two of the Commission's sub-commissioners, Mr. Hardiman and Mr. Fowler, who had considered that a more precise account of the documents than that given in the first vol. of the *Reports* (p. 144) (A.D. 1810-15) was necessary; see p. 74, second vol. (A.D. 1816-1820)

² The Down Survey included the barony of Tyrawley, Mayo: see Hardinge's list in *Mapped and Townland Surveys, Trans. R.I.A.*, vol. XXIV, p. 97; also, according to the same source, some maps for Galway pp. 95 and 96.

to Strafford's Survey; most of the books also contain references to the Civil Survey of both of which last named Surveys, the maps are lost or were probably burned in the fire of 1711.³ These books must have been made after the Down Survey in 1655 but refer to the forfeitures in 1641, and to the distribution under the Act of Settlement; also to the forfeitures in 1688 and sale thereof in 1701."⁴ A further note states, under the heading of "Arrangement," that there is an index to each county.

The Auditor-General's set perished in 1922.

That the Ouit Rent Office Books of Survey and Distribution are copies of the Auditor-General's series is evidenced by a communication or order, dated 18th December, 1759, directed to the Clerk of the Quit Rent Office by the Commissioners of H.M. Revenue who were then charged with the management of the Land Revenues of the Crown in Ireland and of which Quit etc. Rents formed a part. From this communication which is here printed as entered in the Quit Rent Office letter-book for the period A.D. 1734-63 it appears (1) that Books of Survey and Distribution were in December, 1759, lodged in the Quit Rent Office (2) that "the said Books properly belonged" to the Auditor-General's Office and (3) that "a copy of the said Distribution Books" was in the Forfeiture Office where it was not required.5 It was accordingly directed that the Books belonging to the Auditor-General should be returned to his Office, the "copy" thereof in the Forfeiture Office "to be removed" to the Quit Rent Office. A receipt dated 22nd December, 1759, entered in the Quit Rent Office letter-book, already cited, and signed "Henry Meredyth, Deputy Auditor-General" evidences the immediate return to the office indicated of "Twenty Books of Distribution "by the hands of "Richard Vernon Esq., Clerk of the Quit Rents."

Though the precise date of the removal of the volumes from the Forfeiture Office to the Quit Rent Office has not, so far, been determined it is probable that the requirements of the latter Office were such as to demand their immediate transfer. A list, however, of books and documents contained in the Ouit Rent Office, dated 28th February, 1813, furnished to the Record Commissioners by the Clerk of the Quit Rents, Mr. William Bower, includes "Twenty Books of Survey and Distribution under the Act of Settlement "; these are described as "copies." No such item appears in a return, of a similar nature, made by the Forfeiture Office, a further circumstance corroborative of the removal as directed by the Commissioners of Revenue. It may be added that a list, without date, of documents mostly Ms. volumes contained in the Quit Rent Office found amongst a miscellaneous collection of Ouit Rent Office papers, now lodged in the Public Record Office, refers to "20 Books of Survey and Distribution perfect and authenticated transcripts of all the originals in the Auditor-General's Office."7

At a later stage the former close association of the Auditor-General's Office with the Quit Rent Office, and the circumstances governing the origin of the copies, and the succession of their custody will be noticed. For the present it is sufficient to state that every page of the twenty volumes is initialed at foot and at the end of each volume, noted as examined either by "Wm. Hawkins, Clerk in the Qt. Rts" or by "ff. Guybon, Dep. Clk. Qt. Rts." Similarly the "Alphabet" or index of denominations of land, preceding the text of each county, is noted as examined by either of these officials. The approximate period of copying may be inferred from a note in one of the two volumes for Clare [No. 4]: "Finished Ye Exmn. of this 18th August, 1739, ff. G."

Throughout the twenty volumes the framework of the text, to which there is no title page, is the same save in one important connection presently to be mentioned. Large folio sheets, containing as many as ten columns, constitute

³ No maps accompanied the Civil Survey A.D. 1654-56. ⁴ Most of the Trustees conveyances are of the year 1703.

[&]quot;The Board having given directions to Mr. Howard, solicitor for the King's rents, to apply to the Court of Exchequer to strike off all double charges, and Mr. Howard having by memorial acquainted the Board that upon application for the Constats accordingly the Auditor General had informed him that he could not grant them because the Distribution Books from which alone they could be taken are in the Quit Rent Office, that the said Books properly belonging to the Auditor General's Office and that there is a copy of the said Distribution Books in the Forfeiture Office which are of no use there as the Business of the said Office relates only to the Forfeitures of 1688 and the Distribution Books relate to the Forfeitures of 1641 and proposing that the said copies be removed from the Forfeiture Office to the Quit Rent Office. The Board direct that the Distribution Books be accordingly delivered to the Auditor General on a proper receipt to the Board for the same and that the copies 'to' be removed from ye Forfeiture Office to the Quit Rent Office. By Order of the Commissioners, Richd. Ponsonby. To the Clerk of the Quit Rent Office." Q.R.O. series of letter books p. 93—P.R.O. 2B-42-139. There is, unfortunately, a gap in this series for the period 1716-1734.

⁶ In 1806 Mr. Bower was First Clerk in the Auditor General's Office and at the same time clerk in the Quit Rent Office under appointment by Commission of January, 1786. Fourth Report Commission of Enquiry into Fees, etc., received in Public Offices, 1806, pp. 71 and 81. For Mr. Bower's list of books in Q.R.O., see Record Commrs. Reports, vol. 1, p. 144.

⁷ In parcel 2B-44-62. Probably compiled in connection with transfer of management of Quit Rent Office to the Commissioners of Woods, Forests and Land Revenues in 1827; by sec. XI of 7 and 8 Geo. IV., cap. 68, power given to transfer records.

the tabular arrangement within which the various particulars indicated by the excerpts from the Record Commissioners' Reports noted above, are entered. These are assembled on a territorial basis, the baronies within the respective counties constituting the distinguishing geographical units; further useful localisation is provided in the specification of parochial sub-divisions. Across the top of each folio page, the names of the county, barony and parish are written in large script; where a second parish appears on a folio, it is likewise prominently indicated. Clarity and uniformity characterise the handwriting of the copyist whose bold caligraphy throughout may be said to be almost as legible now as when first written.

The exception to the consistency of the format is in the apparently casual provision of headings or captions explanatory of the particulars recorded in the various columns. These headings are furnished for nine counties only, particulars of which are given here; 8 they appear on the opening page of the first barony but are not repeated except in the case of two counties comprising the one volume. It may be said that these headings, more comprehensive in some instances than in others, provide, substantially, so far as internal evidence is concerned, the clue to the significance of the major part of the whole compilation since they indicate most of the sources from which the particulars returned have been derived. While those appearing in the present text for this county might be cited, with qualification, by way of illustration, the headings appearing in the Cork volume are of a more representative nature and are here accordingly reproduced from page I of the volume for that county: the figures appearing within parentheses are provided to facilitate further reference:

[Left hand side]

- (1) "Number of reference in the Alphabet
- (2) Number of Plot in the Downe Survey
- (3) Proprietors in Anno 1640 and their Qualifications
- (4) Denominacons
- (5) Number of Unprofitable Acres by the Downe Survey
- (6) No. of Acres profitable by the Downe Survey

[Right hand side]

- (7) No. of Profitable Acres disposed of on ye Acts
- (8) To whome soe disposed with their Tytle whether by Decree, Certificate or Patent Reference to ye Record thereof
- (9) No. of the Book or Roll and No. of ye Page or Skin(10) No. of Prof. acres remaining
- (10) No. of Prof. acres remaining undisposed "

Observations are called for in respect of a number of these headings and as to the manner in which certain columns are utilised throughout the series as a whole to record transactions quite distinct from those indicated by their captions.

As regards (I) "Number of Reference in the Alphabet" the relative column is blank for every county except Clare and Roscommon; this item was again referred to when the text for the latter county was discussed (Vol. I, p.xxxvii).

With reference to (3) "Names of Proprietors in 1640 and their Qualifications," the year 1641 appears correctly in the headings of other volumes where 1640 is given in this instance. The "Oualifications" viz. "Irish Papist" "English Protestant" or simply "Protestant" when stated are expressed respectively in contracted forms: "I.P." "Engl Prot." or "Prot." The source from which such particulars were taken is shown by the appropriate heading in the Leitrim volume [No. 14] to have been the "Civil Survey"; that this was the source is confirmed by other series of Books of Survey and Distribution.9 For parts of Connacht in respect of which neither the Civil Survey nor the Down Survey was made, the Survey of circa A.D. 1636, known as Strafford's Survey, was adopted. The extent to which this was utilised will be noticed later. It may here be stated, however, that Strafford's Survey is not referred to specifically in any headings as a source from which particulars were drawn.

The heading at (8) indicates that in conjunction with the names of persons, to whom lands had been disposed, particulars are furnished of the instruments of their titles. While the names of such persons are given, the other details are not provided in the manner intimated, that is, by explicit reference to documents and dates thereof; but various distinctive marks or signs appearing immediately after the names of such persons are utilised to express merely the nature of the different instruments of title. This disappointing and, at first sight, mystifying feature characterises the entire series; it is, however, somewhat mitigated by the existence of a "Key" compiled in explanation of the Auditor-General's set and is available at the Public Record Office. Through the courtesy of the former Deputy Keeper, Mr. James F. Morrissey, this has been availed of for the purposes of the present text, the relative markings with their explanations being printed at p. liii.

For the series as a whole the headings (7) to (9) indicate the titles concerned to have been derived under "the

⁸ The Books containing headings are those for Clare (vol. 4), Cork (vol. 6), Kerry and Waterford (vol. 11), Mayo (vol. 18), Leitrim (vol. 14), Limerick (vol. 15), Roscommon (vol. 20) and Tipperary (vol. 19).

In the "First set" of the Headfort series, and in that of the R.I.A.; also in the Annesley set; these will be more extensively noticed later.

Acts," that is to say, by virtue of instruments issued in pursuance of the Acts of Settlement and Explanation; corresponding markings is signify Letters Patent of A.D. 1662-1684, Decrees of Innocence A.D. 1662-63, Certificates to Adventurers and Soldiers issued by the Courts of Claims A.D. 1666-69 and "Connaught Certificates" A.D. 1676-7. Titles derived under letters patent issued by way of concluding estates in land, left undetermined by the Acts of Settlement and Explanation, viz. Commission of Grace Grants A.D. 1684-88, are also indicated by distinctive markings. To these various instruments of title further reference will be made.

As a consequence of the innovation of markings at (8) in substitution for descriptions of instruments of titles no details appear in the adjoining column (9) with reference to the entry or enrolment of the instruments of title concerned.

With reference to (10) "Profitable Acres undisposed," the entries under this head are infrequent and the space available was utilised in conjunction with that of the previous column (9) to set out the details of another transaction presently to be indicated.

Subject to the modifications and adaptations intimated, and to the adoption of the Strafford Survey for certain counties, the particulars given under the remainder of the headings (2) to (8) are furnished in respect of forfeitures (A.D. 1641) throughout the series of Books of Survey and Distribution.

The terms of the headings, as a whole, suggest that the Books of Survey and Distribution were designed originally to express solely the distribution of forfeited lands as authorised by the Acts of Settlement and Explanation. When, in this connection, the compilation of the Auditor-General's series began cannot definitely be stated; for the reasons later to be advanced, it may, however, be suggested here that it coincided with the period when the Farm of the Crown Revenues ended, and when Revenue Commissioners were appointed for the management thereof in A.D. 1682.¹¹

Within, however, the columns so reserved, two additional and distinct items of importance not indicated by any

headings are furnished. One is concerned with particulars of unforfeited land; the other with those of sales of the Forfeited Estates, A.D. 1688. These items where they occur appear respectively on the left and right hand sides of a Ms. folio page. The particulars given of unforfeited lands consist of the names thereof, usually with their estimated acreages, as well as the names of the owners in AD. 1641. Column (2) reserved for the Down Survey number is utilised to indicate this feature by the insertion there of the letters C.S. these intimating the Civil Survey as the authority for the details appearing in the immediate succeeding columns.

The extent to which this information will be found, in the form indicated, throughout the series is governed by the geographical limitation of the Civil Survey;¹² the nonexistence of forfeited lands in particular areas is a further governing circumstance.¹³

As regards the second feature, not indicated by any heading—the sales of the Forfeited Estates, 1688—advantage is shown to have been taken of the space afforded by columns (9) and (10) to which attention has been drawn. The distinctive sign employed here \otimes , in conjunction with the particulars furnished—names of purchasers and acreages—indicates Deeds of Sale A.D. 1702-3 made by the Trustees appointed for the sale of these estates. 14

The order of presentation of this wide range of particulars lends a distinctive significance to each side of a folio page. In the sequence of the columns (1) to (6) there is provided the textual arrangement whereby (a) the details relative to forfeited lands derived from the Down Survey (b) the particulars of the proprietors of such lands in 1641, drawn from the Civil Survey, and (c) those, likewise, derived from the same source, relative to unforfeited lands, constitute the survey or left hand side; similarly the columns (7) to (10) containing the details of the disposition of such lands under the Acts of Settlement and Explanation, and Commission of Grace (and (d) the further information of the sales of the Forfeited Estates of A.D. 1688), form the Distribution or right-hand side. Hence the origin of the title Books of Survey and Distribution.

¹⁰ Confirmed by collation with abstracts, etc., published in the third vol. of the Record Commission's Reports (1821-25).

¹¹ Lib. Munerum Pub. Hib., vol. I, pt. II, p. 133.

¹² In Connacht the county of Leitrim only was included in this Survey; see introduction to Civil Survey publications by Ir.Mss. Commission.

¹³ See, particularly, Fermanagh (vol. 3) where some baronies are not included by reason of there being no forfeitures; see also, Antrim (vol. 1) where lands only given without indication of proprietors' names.

¹⁴ II and 12 Wm. III, cap. 2, sec. I.

It may be added that Church lands, Crown lands, and occasionally lands subject to or exempt from rents payable to the Crown, will also be found indicated by symbols and markings.

LEGISLATION AND SOURCES

From what has been stated it will have been manifest that the Books of Survey and Distribution constitute abstracts of numerous documents arising out of the administration of three governments, those of the Commonwealth, Restoration and Revolution. It is necessary therefore, to recall as briefly as may be the originating legislation of such documents, their character, the extent to which they were abstracted and how far confirmation is still possible from what has survived in authenticated copies, printed abstracts or otherwise.

The fountain-head of much of the confiscatory legislation enacted by the Commonwealth and Restoration Parliaments is the Act 16 Car. I, c. 3315 passed shortly after the beginning of the war of 1641, an event usually referred to in contemporary and subsequent legislative proceedings as the "Rebellion" or "Unnatural insurrection which broke out on the 23rd October" of that year. 16 A wellknown feature of this Act was the assignment of two and a half million acres, English measure, and their allotment to persons who had advanced or adventured money for the suppression of the rebellion. In this connection the Act 17 Car. I c. 34 distinguished profitable from unprofitable land, defining the former as meadow, arable and profitable pasture, and the latter as bogs, woods, barren mountains and loughs which were to be "cast in over and above" the confiscated acreage specified 17; each person who had "adventured" money was to be satisfied on this basis. Thus, it would appear, originated the distinction subsequently drawn in the allocation of the forfeited lands. classified as profitable or unprofitable in the various surveys and grants.

A later Act (17 Chas. I cap. 36) contains an important revisory provision, relative to the land measure to be em-

ployed, which likewise remained a permanent feature of the ultimate distribution of the confiscated estates. The number of acres to be assigned to each person was to be computed "according to plantation measure" the acre of which is defined by the Act as consisting of *inter alia* "21 feet to the pole or perch" as contrasted with the English content of 16½ feet: ¹⁸

"Therefore be it enacted that every Acre of the said two millions and a half of Acres shall consist of eight score perches or poles, and every perch or pole shall consist of one and twenty foot. And all the said Acres shall be measured forth out of the said Rebels Lands according to that measure."

Under the Act of 17 Car. 1, c. 34, already cited, the confiscation was to be effective "without any office or inquisition ... found "¹⁹ and it was to apply to the estates of all persons in rebellion on the "23rd October, 1641." Again, the basis of the ultimate procedure is foreshadowed by these provisions.

Out of the lands to be assigned and which were to be held in free and common soccage, and not by feudal tenure an acreable and perpetual rent, called, in a later Act,²⁰ a Quit rent, was to be reserved to the Crown according to a scale provided for the different provinces. In later times it may be observed the department charged with the collection of these rents was known as the Quit Rent Office.

Finally, it was directed that when conditions permitted, a survey was to be made of "all the lands of the rebels and all the lands forfeited by virtue of this Act."²¹

More than ten years, however, were to elapse before such conditions materialised as would permit of the determination of the confiscated estates in the manner prescribed.²² In August, 1652, an Act of the Common-

¹⁵ Amended by cc. 34, 35 and 37.

¹⁶ See cited legislation in Statutes of the Realm; Scobell's Acts and Ordinances, pt. 1 and Irish Statutes (Revised edn.) 14 and 15 Chas. II.

¹⁷ Scobell. op. cit., p. 26.

¹⁸ Idem, p. 33-

¹⁹ Idem, p. 27.

²⁰ Act of 26 Sep. 1653, for the "Satisfaction of the Adventurers for Lands in Ireland . . ." There is a copy of this Act printed in Larcom's edn. of Petty's *History of the Down Survey* (Appendix p. 353).

²¹ Scobell, op. cit,. p. 28.

²² Intermediary Acts and Ordinances are concerned with Adventurers' terms and provide for subscriptions of pay by officers and soldiers on the same conditions as adventurers. Firth and Rait: Acts and Ord. of the Intervenum.

wealth Parliament23 declared that, by virtue of the suppression of the "Rebellion" a position had then been reached when a settlement of the Irish nation might be effected. The preamble intimated that the settlement intended did not contemplate the "extirpation" of the whole Irish nation. A series of "Qualifications" distinguished various punitive circumstances-degrees of guilt in the "horrid rebellion-" under some eight heads, and defined the penalties and forfeitures attaching to the respective persons comprehended thereby. Those falling within the first five were "excepted from pardon for life and estate," the third designating particular persons so excepted. Other penalties were banishment, proportionate forfeiture of estates and removal to such places in Ireland as the Commonwealth might appoint. In this last connection, the seventh and eighth qualifications foreshadowed the subsequent Connacht transplantation project. These refer to persons, not otherwise comprehended, who were to forfeit respectively two-thirds and one-third of their estates. The eighth qualification, being of the widest application may here be cited:24

"That all and every person and persons of the Popish Religion who have resided in Ireland at any time from the 10th day of October, 1641, to the 1st day of March, 1650 and have not manifested their constant good affection to the interest of the Commonwealth of England (the said persons not being comprehended in any of the former qualifications) shall forfeit one-third part of their estates in Ireland to the said Commonwealth, to be disposed of for the use of the said Commonwealth, and the other twothird parts of their respective estates to the proportion or value thereof, to be assigned in such place in Ireland as the Parliament shall think fit to appoint And that all other persons who have resided in Ireland within the time aforesaid, and have not been in actual service for the Parliament, or otherwise manifested their good affections to the interest of the Parliament of England, having opportunity to do the same, shall forfeit one-fifth of their estates to the use of the said Commonwealth."

Throughout most of the Books of Survey and Distribution the qualifications of proprietors of land in 1641 are frequently specified, as already indicated, by the contractions I.P. ("Irish Papist") and "Prot" (Protestant), this latter class being comprehended in the second part of the eighth qualification quoted above, though not stated to be subject to removal.

THE GROSS, CIVIL, AND DOWN SURVEYS

While the proscription of the nation was thus announced the terms of its settlement were not communicated until the following year when a further Act of the 26th September, 1653, declared that forfeited lands within the province of Connacht and Clare, save as excepted, were reserved for the habitation of "all the Irish nation." Forfeited lands in the remaining provinces and counties, save those reserved for particular disposition by the Commonwealth were charged with the satisfaction of the claims of the adventurers and soldiers and of other public debts. Ten whole counties were assigned in the first instance for the satisfaction of the claimants in the two former classifications.

An Order in Council (1st June, 1653) for the determination of Adventurers' claims and a Commission with Instructions dated 22nd June, 1653, authorising various surveys were confirmed by and annexed to this Act. In pursuance of the latter and by virtue of a subsequent Commission²⁶ dated 2nd June, 1654, three distinct surveys ultimately emerged: the Gross Survey, the Civil Survey, and, in further pursuance of Articles of Agreement dated 11th December, 1654, between the Surveyor-General and Dr. William Petty, the Down Survey.

The two last named Surveys constituted the main sources from which particulars appearing on the left-hand side of the folio pages of most of the Books of Survey and Distribution were compiled. In one instance only, presently to be specified, has the Gross Survey been found so far to have been utilised as a source for particulars returned in these Books.

It will have been obvious that by virtue of the eighth qualification alone in the Act of 1652, cited above, forfeiture of their estates to a greater or lesser extent as the case might

^{28 &}quot;Setling of Ireland : Firth and Rait: op. cit. pp. 598-603 and Scobell, op. cit., p. 197.

²⁴ Scobell, op. cit., p. 109.

^{25 &}quot;Satisfaction of Adventurers and Soldiers"; see copy, in op. cit. (at note 20), p. 366.

²⁴ Idem; these documents are printed at pages 368, 370, 372 and p. 382.

be, was the fate of most of the proprietors of land in Ireland. Before such forfeitures could be applied towards the satisfaction of the various claimants, the lands involved had first to be ascertained and precisely defined before being mapped according to actual admeasurement.

The procedure to be followed in obtaining specified and preliminary particulars of these forfeited estates was also to apply according to the Instructions of June, 1653 to Church lands, to lands belonging to the Crown of England in the year 1630 or since, and to unforfeited lands. For the purposes of the Civil Survey, Courts of Survey were to be set up and the testimony of the oldest inhabitants of the country obtained regarding the following items: Names of the lands and their owners in 1641; the estimated quantities (acreages) qualities and the situation parish by parish of such lands together with their boundaries, rents valuations, letting value in 1640, and whether they were charged with charitable or pious uses; again where mines, quarries or timber trees existed, these were to be indicated.²⁷

The recording of all these details, concerning individual denominations of land, amounted to a descriptive survey of the country, save for those parts of Connacht reserved for the Irish, and for which, when required, the earlier survey of Strafford was available.28 A year, however, was to elapse before this unique account of the land of Ireland was begun. The cause of the delay or postponement is indicated by the final sections of the same Instructions of June, 1653, where it is stated that in order to expedite the plantation of adventurers and soldiers, other means, involving less time and expense than the Survey just indicated, might be found to ascertain the particulars required. Accordingly, a "Gross Survey" was directed to be made of what lands had been forfeited, and an estimate obtained of their quantity; thereby it was hoped allotments could more speedily be made between the adventurers and soldiers and "afterwards a more exact admeasurement."

In these circumstances originated the Gross Survey, on the history of which within recent years, new light has been thrown by Professor R. Dudley Edwards in the course of a review.29

Features and imperfections of the Gross Survey are indicated officially in a "Memorandum" quoted in a communication from the Lord Deputy and Council to the Committee of Adventurers: "That these surveys were taken upon oath and estimated by the acre at the rate of 21 feet to the perch, and that there is no distinction of profitable or unprofitable land, nor any mention made of proprietors or of what lands are forfeited and what not but is a gross survey of the whole contents of the ten counties." 30

That Gross Surveys of other counties, subsequently made, contained some particulars as to names of proprietors is evidenced from the fragmentary specimens published in well-known works³¹ and from the one instance of its citation in the Books of Survey and Distribution, namely in the volume for Monaghan county. There in the column reserved for the Down Survey Reference Numbers the "Gross Survey" is recorded as the authority for the details given in respect of the barony of Farney: Names of proprietors and names of denominations of land with the estimated acreages of each, these latter being distinctively set out in the "Profitable" column. The relative unprofitable proportions are nowhere distinguished, nor are the parochial locations given of the numerous lands specified. It is not surprising, therefore, to find an Order of April

²⁷ See introductory notes to Civil Survey, A.D. 1654-56, publications by Irish Mss. Commission.

²⁸ The Commonwealth orders in this connection will be quoted at a later stage.

[&]quot;It was a gross estimate of the land of each barony prepared under orders issued about 11 July, 1653, to commissioners of the precincts. It has been vaguely accepted that it extended over as much of the country as did the subsequent Civil Survey which covered 27 counties. Most of the surviving evidence connects the Gross Survey with the counties first allotted to the soldiers and adventurers and some of the documents even suggest that it was confined to these . . . But so very confused and imperfect were the first returns for these counties that special persons were nominated to complete with the aid of all available records a 'gross estimate' distinguishing the circuit or largeness of one barony from another; which was completed on the 19th December, 1653. The division between the adventurers and soldiers could consequently be made on the following January 24. In the meantime the survey had been extended to the remaining counties of Leinster, Munster and Ulster and to Sligo in Connacht in order to ascertain the total amount of land at the disposal of the State . . . Hardinge's contention that the Gross Survey included the mapping of part of the country cannot be substantiated." Irish Times, October 2, 1943.

³⁰ R. Dunlop, Ireland under the Commonwealth. Doc. No. 674.

³¹ W. H. Hardinge—"On manuscript mapped and other townland surveys in Ireland of a public character embracing the Gross, Civil and Down Surveys from 1640–1688," pub. in *Trans. R.I.A.*, vol. XXIV., pt. 1, 1864. T. A. Larcom's edition of "The History of the Survey of Ireland commonly called the Down Survey by Doctor William Petty, 1655–6" (*Irish Archaeological Society*, 1851).

14th, 1654, directing the immediate taking of the Civil Survey, already authorised, by which might be "certainly and distinctively known" the names and situations, qualities, estimated quantities, "meets" and bounds of forfeited lands. Shortly afterwards fresh Commissions and instructions, dating from 2 June, 1654, began to be issued for the undertaking of this great descriptive work which in more than one of these commissions was distinctly named the "Civil Survey." Though a Commission was issued as late as 1st September, 1656, two-thirds of this Survey had been completed within a year,

While the account of the boundaries of the various territorial units, for more than three-fourths of Ireland which the Civil Survey had provided, judging by what has survived, might well entitle it to be described as the Boundary Survey of the Gael, its importance to the State, by virtue of other details, transcended these and other valuable descriptive particulars. Forfeiting proprietors defined by the Commonwealth Act of 1652 are so indicated in the Civil Survey by the specification of their "qualifications." In this way the Civil Survey, in turn, distinguished the forfeited and other lands whose acreable contents had been directed to be estimated by the acre at the rate of 21 feet to the perch. As will presently be seen this Survey constituted the basis of the next Survey to be undertaken—the Down Survey.

The Books of Survey and Distribution contain abstracts of the Civil Survey to the following extent (1) names of proprietors, and usually their qualifications, of lands forfeited in 1641 and (2) names of proprietors of unforfeited lands and frequently, the names and estimated areas of such lands, in respect of the same year.

From the substantial remnant of the Civil Survey which has survived—it originally extended to twenty-seven counties—nine volumes have already been published by the Irish Mss. Commission. In this connection collation with the Books of Survey and Distribution can be made in respect of some ten counties by virtue of the published Civil Survey material.

The third and last of these surveys was the well-known Down Survey executed under the direction of Doctor, later Sir William Petty. Besides the well-known edition by Larcom of Petty's own history of the Survey this noted cartographical achievement has been the subject of learned exposition in Dr. Y. M. Goblet's "La transformation de la géographie politique de l'Irlande au xviie siècle (1930)"; it has also been the subject of many judicial decisions to which further reference will be made. Useful contributions on the subject of existing collections of barony maps include Lord Kerry's paper, "The Lansdowne maps of the Down Survey," Proc. R.I.A., vol. xxxv, sec. C., pp. 385-457 and Mr. S. Ó Domhnaill's "The Maps of the Down Survey," Irish Hist. Studies, vol. iii, No. 12, pp. 381-92.

Deriving its original sanction from the Commission and Instructions of 22 June, 1653, confirmed by the Act of September of that year, the Down Survey was perfected and concluded in accordance with Petty's Articles of Agreement³³ with the Surveyor-General of 11th Dec., 1654, and by virtue of an Order of 3rd Sept. 1656. This last directed the survey of such lands as had not then been admeasured including those allotted to the Adventurers.³⁴

The Down Survey was founded on the Civil Survey35 from which abstracts of the forfeited lands, Church lands36 and Crown lands were furnished to the surveyors for the purpose of ascertaining, by actual admeasurement, the contents of such lands as divided into the "lowest denominations" and as held by former proprietors. The lowest denominations are defined in Petty's agreement as "townlands, plowlands, cartrons or any other usual denominations of lands proper to the respective counties." By the Order of 3rd September, 1656, the sub-division of forfeited lands into denominations for admeasurement was also to be "according to the number of proprietors who have forfeited their estates and have lands contained in any of the said denominations," the "metes" and bounds of such respective estates to be distinguished.37 Forfeited estates as so defined on the Down Survey maps are frequently found to correspond with civil divisions, or

³² Dunlop, op. cit., Doc. No. 485.

³³ Printed in Larcom's edn., op. cit. pp. 23-29.

³⁴ Idem, pp. 390-2.

³⁵ See documents printed at pp. 41 and 52 idem; see, also, pp. 120-4 Petty's Remonstrance.

³⁶ By "Additional Instructions" given by the Protector to the Lord Deputy and Council, dated 27th March, 1656, it was directed "that the Crown lands, bishops, deans and chapters' lands, the cities, corporate towns, and the lands common of pasture . . . be reserved for the State's use and carefully distinguished from the forfeited lands in each county set apart for the satisfaction of the adventurers and soldiers." Dunlop op. cit. No. 804.

³⁷ This order is printed by Larcom, op. cit., pp. 390-2.

denominations, notably those described as ploughlands, and which in turn have been found to correspond with the boundaries of modern townlands; denominations, furthermore, are found to include several modern townlands or parts thereof. The expression "denomination" may therefore be said to have the added significance of the tract or parcel of land comprised within any one surround delineated by the Down Survey.

From admeasurements made of the forfeited lands were composed parish and barony maps, the former expressing distinctively the place-names and boundaries of the forfeited denominations as well as the distinguishing reference number given to each surround; these reference numbers correspond with those entered in the Books of Survey and Distribution within the column reserved for the purpose. Other particulars inscribed were the respective acreable contents and qualities, arable, pasture, etc., of such denominations, the unprofitable portions being similarly defined. Bounds of unforfeited lands were also indicated, these being described either as "Land unforfeited" or "Protestant Land." Such particulars were supplemented by representations of natural features, of the location of buildings and existing woods. The scale to which each map was made was likewise specified.38

The barony maps were designed in the first instance merely to express the civil bounds of the baronies in order that the meares thereof "might be better known and preserved." In their final form they described, in addition to the boundaries of parishes, those of the forfeited denominations, including the reference numbers, and, so far as space permitted, the place-names. The reference numbers in the barony and parish maps are the same and correspond with the Books of Survey and Distribution.

Explanatory of the parish and barony maps were the "Books of Reference" more generally known as "Abstracts or Reference Sheets." These, together with the maps, all duly certified, constituted the Down Survey. Assembled in volumes, the folio pages which faced each parish and barony map represented the "Books of Reference" or "Abstracts." Guided by the Civil Survey, the particulars furnished by the "Books of Reference" in respect of the parish maps were: (I) description of parish boundaries and notable features, (2) number of each denomination

38 There is now available in the National Library, Dublin, a collection of Down Survey parish and barony maps ("true copies") known as the Reeves collection.

in the "Platt" or map, (3) names of proprietors with usually their qualifications, (4) place-names of denominations of lands, (5) their number of acres as admeasured, (6) the profitable and unprofitable quantities and (7) their respective qualities—arable, meadow, and bog.

At the conclusion of the returns for each parish appeared the total of its forfeited land and the proportion represented by Church land. Facing the barony maps which follow each of the respective parochial series, the "Books of Reference" describe the barony boundaries, and furnish a summary of the forfeitures in each parish; these details were supplemented by numerous indexes.

Before the acceptance by the State the Down Survey was subject to examination and revision by the Surveyor-General and eventually became the basis of the distributions of the forfeited lands amongst the adventurers and soldiers in accordance with the Commonwealth legislation; it was again adopted as the basis of the Acts of Settlement and Explanation in respect of new provisions governing the distributions under these enactments. 41

The Books of Survey and Distribution record, parish by parish, the following particulars abstracted from the Down Survey: (1) the reference numbers in the parish maps to each forfeited, admeasured denomination, including those comprising Church and Crown lands, (2) denominations—place-names thereof, (3) the admeasured acreable contents in respect of both the profitable and unprofitable parts of such denominations and (4) acreages of bogs, commons, and frequently mountains.

What had survived of the Down Survey subsequent to the fire of 1711 perished in 1922. Substitutes now available for collation with the Books of Survey and Distribution consist of the "exact copies" made in 1786-7 of the sections which had escaped the fire of 1711. These comprise parish and barony maps as well as Books of Reference. This collection assembled in 17 volumes was formerly in the private keeping of Messrs. Reeves, Solicitors, but is now, as to 15 volumes, lodged in the National Library, Dublin; the remaining two volumes are deposited in the Public Record Office of Northern Ireland but of these it is understood photostats have been obtained by the Director of the former Institution. The set in the National Library

³⁹ See clause 7 of Petty's agreement, p. 25, Larcom op. cit.

⁴⁰ As to certificates of examination see Larcom, op. cit., p. 52 and p. 127.

^{41 14} and 15 Chas. 2, c. 2 (3) s. 2 and 17 and 18 Chas. 2, c. 2, ss. 5 and 23 (Irish Acts).

is the subject of a report by Mr. Charles McNeill in Analecta Hibernica, No. 8, p. 419. There are also available the tracings from the parish maps made by officials of the Quit Rent Office, in connection with the duties of that Office in regard to Land Purchase proceedings and which include the superimposition of the Down Survey on the six-inch maps; these tracings and maps are now lodged in the Public Record Office, Dublin; and finally there are the well-known published barony maps, reproduced by the permission of the French Government, which constitute in miniature an alternative source to the Down Survey as a whole.

There remain to be noticed the documentary sources for the particulars appearing on the right-hand or distribution side of the folio pages of the Books of Survey and Distribution. Most of these derive their authority from the Acts of Settlement and Explanation, whereby not only royal confirmation was afforded of the titles gained by the Adventurers and Soldiers, under the Commonwealth legislation, but provision made for the restoration of former owners and the satisfaction of numerous additional claimants and interests.

RESTORATION INSTRUMENTS OF TITLE

Primarily, the restoration of Charles II in June, 1660, necessitated new legislation, the Acts of the usurped powers being void at law.⁴² Though the Declaration at Breda, in April of that year,⁴³ had intimated the King's willingness to abide by whatever Parliament might decide in respect of those who had received grants or had made purchases of estates, the scope of the new settlement was not revealed until the issue of the later Declaration of 30 November.⁴⁴ One of its outstanding provisions was the restoration to

their estates of "Protestants" and of "Irish proprietors.. who had been dispossessed merely for being papists." Some five months later, under Commission of 30 April, 1661, Commissioners were appointed to carry out the provisions of the Declaration but subject to Instructions containing some seventy-two clauses, comprehending enquiries into various matters. Notorious clauses of these Instructions defined, under eleven heads, the punitive circumstances constituting disqualifications for the restoration of the old proprietors.

The judiciary, however, having considered the King's Declaration insufficient authority for warranting the disposition of men's possessions46 it was embodied, together with the Instructions, into a Bill which passing the Irish Parliament 27 September, 1662, formed the Act of Settlement 14 and 15 Chas. 2nd cap. 2. By this all lands which from the 23rd October, 1641, had been seized or sequestered or disposed of to any persons and which were in the possession of such persons on the 7th May, 1659, were inter alia vested in the King except (1) Church lands which were to be restored forthwith, (2) lands belonging to the University of Dublin and (3) estates of innocent "papists" and protestants. Commissioners, constituting the Court of Claims A.D. 1662-3, were appointed to carry out the provisions of the Act, the periods within which the various claims were to be made being specified.47 In

⁴² Cf., sections 6 and 7 of 14 and 15 Chas. 2. c. 2.

⁴³ Gardiner's Constitutional Documents of the Puritan Revolution, 1625-1660, p. 465.

⁴⁴ This, briefly, provided (r) that the lands possessed by the adventurers and soldiers 7th May, 1659, should be confirmed to them (2) that all commissioned officers who were in regiments raised in Ireland or transported out of England in the service of the King or his father before the 5th June, 1649, should be satisfied their arrears in the counties and areas specified, (3) that all commissioned officers who had received no satisfaction for their service since 1649 should also be satisfied out of the same security, (4) that Protestants should be forthwith restored to their estates and reprisals of equal value assigned to the adventurers and soldiers who should be removed therefrom, (5) that Irish proprietors who had been dispossessed merely for being "Papists" and had sued out decrees, and were possessed of lands in Connacht and Clare should also be restored, and (6) that those who had served under the King's ensigns abroad and numerous noblemen and gentlemen, mentioned by name, were all, likewise, to be restored. Finally, a parliament was to be called and an enquiry instituted into the decrees and judgments given for forfeited lands in Connacht and Clare in which it was understood "much injustice and fraud" had been used.

⁴⁵ Clause 50 directed that special care should be taken to confirm to the purchasers of lands, which had been decreed to transplanted persons in Connacht and Clare, the possessions so obtained. Further directions provided for the determination of the position with regard to the extent to which the adventurers had been satisfied, the compilation of books in connection therewith, the ascertaining of arrears due to the '49 officers, the discovery of the lands possessed by regicides and the determination of other matters constituting a stocktaking of the general position.

⁴⁶ Howard's Treatise of the Exchequer and Revenue of Ireland, vol. 1, p. 201: The commissioners for executing the declaration sat at Dublin and published proclamations requiring adventurers to bring in the particulars of their estates. But very little was done. . the judges having declared their opinion that the declaration being only an act of state . . very few or none of the Irish entered their claims.

^{47&}quot; The time for restoring all Innocents and making reprisals was limited to 22nd August, 1663 and they (the Commissioners) spent their time, they say, in restoring Innocents who took out no decrees in Connaught, but those who took out decrees had as yet no opportunity of being heard, and many of them, as the Commissioners suggest, might prove innocent, some having been, as appears by the King's Declaration of 30 November, 1660, transplanted into Connaught merely for their religion. In order to account for the short time actually given . . . to the hearing of claims of Innocence, which was only seven months, from 13 January to 21 August, 1663, the Commissioners say they were delayed after their arrival in Ireland two months before the Act of Settlement was printed "—App. 19th Report D.K.P.R.(I.), p. 39.

About 7,000 claims were made but "six-sevenths were still unheard" when the time had expired; appeals for a further extension were silenced by the "insurrection of the Cromwellians." 32nd Report, D.K.P.R. (E.) App. 1. (Russell and Prendergast), p. 153.

the King's Declaration (clause 25) thirty-eight persons, noblemen and gentlemen, representing former proprietors who for particular reasons had merited grace and favour were to be restored forthwith without further proof; of these, twenty were restored under the Act;48 many who served under the King's ensigns beyond the seas were similarly recommended by name but they would appear to have received nothing more than this distinction. 49 As the time appointed for hearing the claims of Innocence was limited to one year-actually seven months-and since the Commissioners were to restore in the first place such Innocents as had taken out no decrees in Connacht or Clare, under the Commonwealth Transplantation scheme, their labours were mainly confined to such proceedings. It may be explained that "Innocent Papists" and Protestants were required to claim because they were obliged to make out the qualification of innocence; when they made that appear, they were not obliged to take out any new patents because they were not to begin any new title from the King, but were remitted to their old title to such lands as they claimed; the lands came out of the Crown, not by any patent or grant, but by the divesting clause in the Act.50

The Decrees of Innocence issued by the Court of Claims between January and August 1663 numbered over five hundred.⁵¹ These contained particulars of the claims made—the names of the lands, etc., of which the claimants were possessed in October, 1641, and their title thereto; after reciting that the necessary evidences had been produced, the decrees declared the "innocency" of the particular claimants.⁵²

These decrees are abstracted in the Books of Survey and Distribution, the names of the persons by whom they were obtained being specified with the particulars of the lands and the acreages thereof to which they were restored.

What is now available of such decrees for collation with the Books of Survey and Distribution is contained, for the most part, in the third volume of the Record Commissioners Reports; since, however, this volume preserves particulars of other documents yet to be noticed here, it will be more convenient to indicate at a later stage its particular contents.

Dissatisfaction with the Act of Settlement led to its suspension, the Commissioners reporting to the Lord Lieutenant in November, 1663, that a new Act was necessary to remove obstructions to their proceedings. 53 After much negotiation between the interests to be satisfied it was ultimately decided that the adventurers and soliders should be confirmed in two-thirds of the lands of which they stood possessed on May 7th, 1659, likewise the Connacht purchasers as to two-thirds of what was in their possession in September, 1663, the '49 Officers to be entirely established in their present possessions.54 These resolutions were subsequently formed into a Bill which, passing the Irish Parliament 23rd December, 1665, became the Act of Explanation 17 and 18 Ch. 2nd. cap. 2. Once more the lands forfeited by virtue of the rebellion of 1641 were declared vested in the King, "without any office or inquisition thereof found," but with an important distinction. Among the estates excepted from the lands so vested in the King by the Act of Settlement were those of all innocent persons; under the Act of Explanation estates so excepted in this classification were limited to those only in respect of which Decrees of Innocence had already been obtained under the Act of Settlement. Furthermore, all remaining claims to innocency were barred,55 while those who had been decreed innocent and had not been restored, were left to law. By such means, and by the retrenchment of one-third of the lands possessed by adventurers and soldiers it was expected to provide a fund of land to meet existing

⁴⁹ These included the Earls of Clanrickarde, Fingal and Clancarty, lords Gormanston and Dillon; cf., with section 148, Act of Explanation.

^{49 &}quot;Not one man of them got so much as would make him a grave by virtue of this mock provision." Prendergast collection, King's Inns, Dublin.—vol. IX, p. 298.

⁵⁰ Howard, op. cit., vol. 1, p. 204.

⁵¹ Vol. 3 of Record Commission's Reports, p. 522; there is a roll noted as missing; see 19th Report D.K.P.R. (pp. 41-87) for "Abstract of the Decrees of the Court of Claims for the Tryall of Innocents"; see also Ferguson collection, 55th Report, p. 123.

⁵³ Idem, p. 523 for specimen.

by the Attorney-General, Sir Wm. Domville, as the most important in the vol.; it appears at p. 415 et seq. Domville "believed that over a million acres of profitable land had been set out to the adventurers and soldiers as unprofitable and that they had immense quantities of concealed lands." See, also, Howard, vol 1, p. 211: "The Act of Settlement was far from giving satisfaction to all parties; it was much complained of by the Irish and by . . . the '49 officers. They were many of them ancient inhabitants of the Kingdom . . had lost great estates by the rebellion, and had distinguished themselves by their loyalty. Notwithstanding which several grants and provisoes had been obtained from the King, and inserted in the Act, which had intrenched upon the security allotted for the payment of their arrears."

⁵⁴ It was also agreed that what any person wanted of his two-thirds should be supplied, and whatever he had more should be taken from him; that the adventurers and soldiers should make their election where the overplus should be retrenched: Howard, op. cit., vol. 1, p. 217.

As to schemes for preserving possession of the overplus, see 32nd Rep. D.K.P.R.(E.), p. 167.

⁵⁵ Section 3.

deficiencies and further claims. Provision was made for retrenchment in another connection. The King's Declaration had directed, as already noted, the immediate restoration to their estates "without further proof" of a number of persons representing former proprietors, who had merited special grace and favour. Of these, as stated above, only twenty had been restored at the time of the passing of the Bill of Explanation which contained new provisions in respect of this class of nominees. Fifty-four persons, thirtyfour of whom had already been named in the King's Declaration, were to be restored to their principal seats with 2,000 acres adjoining; whatever was possessed above this acreage, in 1641, was to be retrenched and vested in the King to the uses of the Acts. 56 In order to divest the lands, which by the vesting clauses were in the King, the various interested persons were obliged to make their claims before the Commissioners appointed to carry out the provisions of the Act and who constituted the Court of Claims A.D. 1666-69.57 Upon its certificates, reciting the claimants' names and specifying particulars of the lands allotted, their location, number of acres, rents reservable and tenure, the Lord Lieutenant was authorised and required, upon request, to cause letters patent, under the great seal of Ireland to be passed of such lands. 58 Certificates so issued to the adventurers and soldiers, etc., numbered 1,767; those issued under the name of "Adjudications" to the '40 Officers numbered 100, this corresponding with the

number of lots into which their security had been divided. 59 In the preparation of letters patent "new and proper names more suitable to the English tongue" than the "barbarous and uncouth names" by which most places were called, were to be inserted with an alias for the lands granted by such patents.60 Except where the Strafford survey was utilised, the acreages of lands contained in these certificates and letters patent were in general those of the Down Survey. Finally such certificates were to be enrolled and letters patent obtained within six months of the issue thereof; where letters patent were not issued through official delay, the grantees were to hold under their certificates as fully as if letters patent had been issued: letters patent were likewise to be enrolled "within the space of two years next after the royal assent to this bill actually given." All letters patent were to contain a clause compelling the patentees to cause their letters patent to be enrolled within a time therein limited; without such clause the patents were to be void and of no effect. 61

The names of the persons to whom such grants were issued, or if grants had not been taken out to whom certificates were given, are likewise abstracted in the Books of Survey and Distribution with the acreages of the lands disposed. It may be added that it is not easy to determine from the Books of Survey and Distribution the retrenchment directed by the Act of Explanation.

Further documents abstracted in the Books of Survey and Distribution were the "Connaught Certificates" and the letters patent founded thereon. Their origin resided in the King's Declaration of November, 1660, with Instructions, confirmed by the Act of Settlement. The governing provisions of the King's Declaration and Instructions in favour of the transplanters were (I) that persons who had received decrees for lands from the former "pretended" commissioners, and were not possessed of such lands by I November, 1661, were to be immediately satisfied 62 (2) those who should be dispossessed by virtue of the King's Declaration—which had provided for the immediate restoration by name of certain former proprietors—were to be reprised out of lands of equal value before such dispossession, 63

⁵⁶ Section 143.

⁶⁷ See Rules, etc., "Appointed by Commissioners for executing Acts of S. and E." T.C.D. (v. dd. 34), Dublin, John Cook, A.D., 1666. From these the following extracts have been made the numbers in brackets being those of the Rules: (1) "All adventurers and soldiers and protestant purchasers in Connaught and Clare and other persons claiming. shall put in their petitions or schedules. within 30 days after the date hereof (2) Every one so claiming shall. distinctly express what lands. they were possest upon 7th May, 1659 with the county and barony where the same do lie and also the denominations of the said lands and the quantity of acres profitable and unprofitable according to the Down Survey. and where the Down Survey hath not been taken by the Survey taken in the Earl of Strafford's time...(3) Every one claiming shall likewise set forth what lands they have lost or been removed from since 7th May, 1659, whether by decree of the Court of Claims or otherwise...(17) The 54 persons called the Nominees... to deliver in writing. the denominations and quantity of acres which they elect to be restored unto and in whose possession the same now are...(19) Those who have been restored by virtue of his Majesty's Letters and have not had since any adjudication of innocence are likewise within 30 days to deliver a schedule...(27) Where several persons claim the same lands, he that first bringeth his claim to trial shall give timely notice to the attorney of the other...(37) Thomas Taylor, Thomas Syms, John Burniston, and John Petty, gentlemen, are hereby appointed sub-commissioners." Dated Jan. 5, 1665. (Signed, George Philips and John Jeffreys).

⁵⁷ Section 13.

⁵⁸ Section 13.

⁵⁹ Vol. III, Rec. Com. Rep. p. 400 and p. 610.

⁵⁰ Section 234.

¹¹ Sections 16, 72 and 73, Act of Explanation.

es 14 and 15 Chas. 2, cap. 2, sec. 23.

⁶³ Idem, sec. 28.

and (3) those who had actually been removed from lands to which they had been transplanted, without any reprise, were to be satisfied forthwith. On the grounds that in obtaining decrees for lands in Connacht and Clare, during the usurpation, there had been much fraud and injustice, a Commission issued 24th October, 1662, to review and rectify the position. 65

Save, however, to confirm the protestant purchasers before September, 1663, of transplanters' lands, nothing had been done towards carrying out the foregoing provisions for some fourteen years. Then in accordance with the King's directions of September 22, 1675,66 and in pursuance of the Acts of Settlement and Explanation commissioners were appointed for hearing and determining claims of transplanted persons. Some 580 certificates were issued in the course of two years, the first being dated 20th March, 1676.67 These certificates, according to the specimen which has been preserved, recited the lands set out to the claimants or their predecessors by the former Commonwealth Commissioners at Loughrea, and to the end that letters patent might issue for a final settlement declared, on the production of the necessary evidence, the claimants entitled to such lands in fee simple subject to the rents reserved.

COMMISSION OF GRACE, A.D. 1684-88

While the foregoing documents find their authority in clauses and sections of the Acts of Settlement and Explanation, another series, also abstracted in the Books of Survey and Distribution, intimately connected with the Acts, and forming a sequence thereto, call for notice. These are the grants made A.D. 1684-1688 in pursuance of the Commission of Grace 36-37 Chas. II and 1-4 Jas. II.

When the Court of Claims (A.D. 1666-69) had been in session for over two years the Commissioners reported (February 14, 1668) to the Lord Lieutenant the result of their proceedings. The claims of the main interests, for whom the Act was intended, had been heard and settled, viz., the adventurers and soldiers, the "protestant"

purchasers" in Connacht and Clare, and the '40 Officers. Much, however, remained to be done in giving out reprisals to such as were deficient. The general stock of undisposed land had been twice gone through in open court, the debt and deficiencies of all persons stated and though care had been taken to enlarge the stock, yet there was not enough land to go round: "And upon the whole matter it appearing that the stocks of reprisals will not hold to satisfy all the ends of the Acts so that not only the (54) persons commonly called the Nominees and others of the Roman Catholic religion which are by special provisoes to be restored after reprisals of such as are possessed of their estates and transplanted persons who have been removed by special provisions, but also many of his Majesty's Protestant subjects are likely to be in a great manner deprived of the benefit of settlement."

Instructions given in reply directed how the Commissioners were to adjudicate the remaining unsatisfied claims; deficient adventurers and soldiers, the Duke of York, the '49 officers and protestants were to be preferred before all others. 69

With the closing of the Court of Claims in January, 1669, the only channel of relief for those aggrieved by the settlement was by way of appeal to the King or the Lord Lieutenant. In response to a petition to the former on behalf of Irish proprietors who were still unrestored a Committee of Enquiry was appointed in 1671 to examine all documents arising out of the proceedings. Though the relevant documents were copied for the purposes of this Enquiry, it was recalled under circumstances to which reference will be made at a later stage. Other petitions indicated that all that had been obtained by some of the Nominees—persons named in the Acts as meriting favour—were custodians of mountainous lands which had been retrenched.

⁶⁴ Idem, sec. 53.

⁶⁵ Idem, sec. 32 and see Record Com. Rep. vol. III, p. 34.

⁶⁶ Cal. State Papers (Dom.), A.D. 1675-6, p. 307.

⁶⁷ Rec. Commrs. Rep., vol. III, p. 577.

⁶⁸ Carte Papers (transcripts), vol. XXVI, pp. 118-129, P.R.O. Dublin; the Commissioners were required to report their proceedings by sec. 159 of the Act of Explanation.

^{*9} Idem, vol. XXXVI, p. 202: "An account of the method by which the Commissioners proceed to the finishing of the settlement—14 April, 1668."

⁷⁰ See Cal. State Papers (Dom.), Jan. to Novr., 1671, p. 595, for petition of Col. Richd. Talbot "on behalf of his Majesty's most distressed subjects of the Kingdom of Ireland."

⁷¹ App. 19th Rep. D.K.P.R., p. 35.

⁷² Carte Papers (transcripts) vol. XXXVIII, p. 187, PRO.; see, also, circumstances narrated in petition of James Cantwell—twenty-two years after the King's letter for his restoration, and two Acts of Parliament in which he was specially named for restoration, this nominee was still unrestored. 32nd Rep. D.K.P.R.(E.), p. 89.

xviii Introduction

Land-satisfactions and secure titles were also sought in different connections by the discovery of concealed or forfeited land or by the acquisition of unsatisfied debentures of adventurers and soldiers. "But of late it had been held for law that all the periods of those Acts (Settlement and Explanation) were expired and consequently that all concealed or forfeited land to be found was no longer in his Majesty as a royal trustee to the use of the Acts, but in his own right and therefore he hath lately issued a commission styled the Commission of Grace to free the subject from such former vexatious inquiries and to encourage those possessed under a doubtful title to purchase a confirmation at a moderate fine." 13

Thus originated the Commission of Grace, directed to the Duke of Ormond then Lord Lieutenant and others. under which numerous grants were made at the close of the reign of Charles II and during that of James II. The Commission recites that several lands to which the King was entitled still remained undisposed of, the possessors of which were disquieted for various reasons: Discoverers had endeavoured to establish defective titles, or commissions of inquiry, concealed lands, and patentees or other proprietors had been subject to much question respecting their titles, "either because they have no Letters Patent for them or because the patents granted found void or obscure." To remedy these inconveniences commissioners, as mentioned, were appointed with power to correspond with persons holding lands under such circumstances, and to grant new tenures direct from the Crown for such fines and rents, or increase of rents, and such tenures as they thought fit.74

Under this Commission close on 500 grants were made between 1684 and 1688 the names of the grantees, with the acreages passed, appearing in the Books of Survey and Distribution with the appropriate marking indicating the instrument of title.

What has survived as a whole of all the foregoing grants, decrees and certificates issued in pursuance of the Acts of Settlement and Explanation, and of the Commission of Grace, is contained in the 15th Report, or third volume of the Record Commission 75 and of the Supplement thereto. 76 The material contained in these publications is confined, however, to abstracts, indexes and specimens of the various documents concerned, prefaced as regards the grants under the Acts of Settlement and Explanation with an introduction and notes by Mr. James Hardiman. The abstracts are those made from the enrolments of the grants passed under the Acts of Settlement and Explanation, and under the Commission of Grace, and are stated to contain everything material in the original documents:—names of grantees, the lands and acreages granted, profitable and unprofitable, rents reserved to the Crown, dates of grants and of enrolment thereof. The abstracts of the Acts of Settlement and Explanation grants are supplemented by an Index of persons and of the several baronies and counties mentioned in the grants; there is also printed an "Account of the Savings contained in the Patents." Indexes of persons and lands accompany the abstracts of the Commission of Grace.

Particular indexes provided in the Report are those of the names of persons and places occurring in the enrolments of (1) the certificates of the Court of Claims for adventurers and soldiers (2) Decrees of Innocence (3) "Connaught certificates" and (4) Adjudications in favour of the (1649) officers. Each index is introduced by a transcript of the first certificate or decree appearing on the respective rolls. There is also printed an alphabetical list of persons on whose behalf the original certificates, or decrees of the Court of Claims were made.

In addition to this substantial *corpus* of Acts of Settlement material, there is also available for collation with the Books of Survey and Distribution, the extensive collection of official copies of grants, and extracts therefrom, and of extracts of decrees and certificates, and other documents, assembled by the Quit Rent Office and now in the Public Record Office.⁷⁷

^{78 &}quot;Some general (but imperfect) hints of Ireland for above 40 years past A.D. 1684" quoted by Russell and Prendergast in their report on Carte papers, 32nd Rep. cited, p. 91.

^{74&}quot; Abstract of Grants of Lands . . under the Commission of Grace, 36-37 Charles II, and 1-4 James II, 1684-88; compiled from the original enrolments in the Rolls Office by George Hatchell . . Being a supplement to the third volume of the Reports of the Commissioners on Public Records in Ireland—1820-1825." Dublin, A. Thom, 1829.

⁷⁵ "The eleventh, twelfth, thirteenth and the fourteenth and fifteenth Reports from the Commissioners appointed by his Majesty to execute the measures recommended in an Address of the House of Commons respecting the Public Records of Ireland, 1821-1823 and 1824-1825." Ordered by the House of Commons to be printed 20 Feb., 1824 and 13 June, 1825.

⁷⁶ See title at note 75.

⁷⁷ See pp. 213-300, 56th Rep. D.K.P.R. and also pp. 303-341 of the same Rep. "Books, Maps, Conveyances, and certificates in the Quit Rent Office."

FORFEITED ESTATES OF A.D. 1688

The final entries appearing in the Books of Survey and Distribution originated in the sales of the estates forfeited in 1688; of these conveyances were authorised to be made by the English Act of Parliament, II and I2 Wm. III, cap. 2, which bears the title: "An Act for granting an Aid to his Majesty by Sale of the forfeited and other Estates and Interests in Ireland, and by a Land Tax in England for the several purposes therein mentioned." The preamble to the Act recites that soon after the accession of King William and his late Consort "a desperate and bloody war and rebellion" was levied in Ireland against them by many of their Majesties subjects who had since been reduced to their due obedience to the Crown of England. It was, therefore, "highly reasonable" that the estates of "such rebels and traitors should be applied in ease of his Majesty's faithful subjects of this Kingdom to the use of the public." It was enacted, accordingly, that all the lands and possessions, within the realm of Ireland, whereof any persons who stood convicted or attainted of treason since the 13th February, 1688, or who should be convicted before the last day of Trinity term 1701, or whereof the late King James was possessed, be vested in the thirteen persons named as Trustees, to the end that the same might be sold and disposed of, with a saving for the persons comprised within the "Articles of Limerick or Galloway."78 Declaring null and void all grants made by King William since 13th February, 1688, save those allowed, and empowering the Trustees to reward discoverers of forfeited estates concealed, the Act directed all persons having claims on the lands vested in the Trustees to proceed therewith before the 10th August, 1700, subsequently enlarged to 25th March, 1702.79 The Act constituted the Trustees a Court of Record and directed the sale of the estates and interests vested in them before the 25th March, 1702, a period likewise extended to

the 24th June, 1703.80 Lands vested in the Trustees and not sold by this date were by the Act I Anne, stat. 2, cap. 2I, vested in the Queen. This Act also ordained that the sales directed to be made should be only to such persons as were protestants. It was provided by the Act II and I2 Wm. III, cap. 2, section 4I, that all the monies arising by virtue of the sales were to be appropriated and applied to the discharge of the arrears of pay due (I) to the officers of his Majesty's army who had served in the reduction of Ireland and in the late war against France and (2) of the debts owing for the transport service and the clothing of the army.

Reporting to the House of Commons on December 15, 1699, the Parliamentary Commission on the Forfeitures notified the outlawry of 3,921 persons and the forfeiture of 1,060,792 acres gross besides other forfeited lands of which no survey existed; the proportion of these lands restored to the old proprietors by virtue of the Articles of Limerick and Galway represented "233,106 acres" and those restored by the King's favour " 74,733 acres"-all plantation measure.81 There was yet to be computed, the report continued, the value of between five and six hundred houses in Dublin, Cork and elsewhere, likewise of 61 mills, of fairs and markets, ferries and fisheries, the value of woods standing on forfeited estates being estimated at £60,000. Accompanying this Report was a number of books containing lists of outlawed and forfeiting persons, of claims adjudicated, of pardons and of reversal of outlawries, and of grants and custodiams then in being, which are available in Trinity College, Dublin (Mss. No. 744).82 A description of these books is given by Dr. J. G. Simms in IRISH HISTORICAL STUDIES, vol. III, no. 27, under the caption "Historical Revision—Land owned by catholics in 1688" and where the estimates of Butler and others are discussed. It is there suggested that the proportion of land which escaped forfeiture was greater than that allowed for by Butler.

On the expiry of the time allowed for the making and hearing of claims the Trustees were directed to proceed by way of auction to sell the residue of the forfeited estates which had not been restored or already granted; upon payment of the purchase monies they were to execute deeds of bargain and sale which were to be enrolled within

^{78&}quot; Under the provisions of the articles of Galway and Limerick as finally ratified by the Irish Parliament, 1,283 Catholic proprietors retained their estates estimated to amount to 233,106 Irish acres . . Much confusion exists in our printed sources owing to the two Acts of the Irish Parliament of 1697, and the English Resumption Act of 1700. This last did not interfere with those persons who had been adjudged to be within the Articles of Limerick and Galway. But it led to a more stringent inquiry into concealed forfeitures." Butler's Confiscation in Irish History, p. 227 and p. 228.

⁷⁹ By 12 and 13 Wm. III c. 10 Eng. Cf., Hardiman's Report, third vol. Record Commission, p. 38. "Of 3,150 claims sent in," says Butler, work cited, "373 were allowed" (p. 229). "It has been decided by the case of Annesley v. Dixon that the Commissioners who constituted the Court of Claims under the Act 11 and 12 W. 3, c. 2, had no power to decide what lands were vested in them as forfeited estates; that as regards the estates of innocent persons, they had no jurisdiction at all . "Irish Equity Rep. vol. XII, p. 267.

⁸⁰ Act 1 Anne, cap. 21 sec. 2.

⁸¹ From summary given by Hardiman in third col. of Rec. Commns. Reports cited pp. 39-40.

⁸² A list of these books is provided in the 56th Rep. D.K.P.R.(I.), pp. 409-11.

six months from the date thereof; after such sales the estates were to be held of the King as of his Castle of Dublin by free and common socage tenure.⁸³

Of the 666 deeds of conveyance so made and enrolled abstracts have also been printed in the 15th Report of the Record Commission to which reference has already been made. These abstracts provide the following particulars: names of purchasers or persons to whom conveyances were made, the names of the lands, with their acreages, the consideration monies, the names of the former owners or persons attainted, and the dates of the conveyances and their enrolements. The area (plantation measure) of the lands thus sold has been estimated to have been 716,374 acres.84 In conjunction with these abstracts, and in addition to the Ms. volumes, above indicated, in Trinity College, Dublin, there is also available for collation with the Books of Survey and Distribution, tracings made by the Quit Rent Office staff from the original maps of the Trustees. These maps of which a detailed catalogue, parish by parish, is printed in the Supplement to the 8th Report of the Record Commissioners (pp. 334-50) were formerly in the Auditor-General's collection; on the covers of the volumes the endorsement was inscribed: "Maps of the lands forfeited in 1688, and sold in the year 1702, according to the several Surveys taken by the order of the Commissioners appointed under the 11th and 12th William III, for ascertaining and selling the same." Contained in the same series were three volumes of copies of Down Survey maps. It is not unlikely that in some cases, particularly those of double forfeiture of the same lands, that is in 1641 and 1688, certified copies of Down Survey maps were obtained for collation or other use. Where identical areas were the subject of both surveys the acreable content was shown by that of the Trustees to be greater than that recorded by the Down Survey; this is also evidenced by the Books of Survey and Distribution. The Quit Rent Office tracings now probably constitute the main surviving remnant of the Trustees Surveys; with the six-inch maps on which they were superimposed, they have been deposited in the Public Record Office. A collection in the British Museum relating to Mayo will be noticed in the second introduction.

Attention may also be drawn to the numerous valuable documents relative to the proceedings of the Trustees,

forming the Annesley collection, received for photographing by the National Library and of which there is an account in *Analecta Hibernica*, No. 16 (pp. 341-73).

The abstracts of the Trustees conveyances appearing in the Books of Survey and Distribution contain the names of the purchasers and frequently the acreages of the lands purchased, both items being entered exactly opposite or in juxtaposition to the names of persons in column (8) who, apparently, had become the forfeiting proprietors on this occasion. It has been found in a few instances, however, that the names of the purchasers were not entered.⁸⁵

By virtue of the parallel arrangement or specification of the particulars, within the respective columns, the one entry of denominations of land abstracted from the Down Survey and returned in column (4) sufficed for the dual purpose of showing the transactions arising out of both the proceedings relative to the years 1641 and 1688. Thus across a single line and at a glance there comes into view the proprietorship of lands in Ireland at three periods of Irish history.

Frequent collation of all the foregoing various documents as abstracted in the Record Commissioners' Reports, with the Books of Survey and Distribution, has testified to the great care and accuracy with which, in general, the latter were compiled. The essential features of the Down Survey so far as these could be expressed in a descriptive manner regarding individual denominations of forfeited land have likewise been found, so far as comparison is now possible. to have been abstracted with the utmost precision; similarly in respect of details derived from the Civil Survey. Of the particulars furnished by the Down Survey as a whole, and as it existed prior to the fire of 1711, there has thus survived this complete and considerable compendium without the aid of which all the related published barony maps are unintelligible. What the Books of Survey and Distribution preserve of the Stafford Survey has been particularly noticed in the separate section of vol. I, dealing with the Roscommon text (p. xxxiii).

"ALPHABET" OF PLACE-NAMES

Beyond the formal lists of names of persons and of lands and acreages the text as a whole otherwise provides little

⁸⁸ II and 12 Wm. III, cap. 2, sections 22 and 24.

⁸⁴ This is the approximate figure given by Hardinge, op. cit., p. 279.

⁸⁵ See Dublin Book of S. and D., pp. 40-42 and p. 59 (Duke of Yorke's lands); Kilkenny vol. pp. 231-234, same estate, and Limerick vol. p. 2, p. 13 and p. 22.

material by way of guidance. Occasional references will be found indicating that particular lands were not seized or sequestered by virtue of the Civil Survey having returned the proprietors as "Protestants," or that lands were left "out of the stock of reprisals" by virtue of sales to "protestants" before a specific year;86 more frequent references are to bogs or mountains noted as held in common or belonging to a particular parish. There are, also, occasional references to "regicides" lands which had been granted to the Duke of York;87 to lands mortgaged to the Earl of Cork and others, or leased by a Protestant proprietor to a Catholic tenant.88

It may be emphasised that the Books of Survey and Distribution were mainly concerned with exhibiting the distribution of forfeited lands and where, over wide areas, there had been no forfeitures, as in the instance of certain baronies in Fermanagh county, no returns whatever will be found.89

Each volume opens with an "Alphabet" or index of the place-names of the lands set out in the text. The baronies forming a county would appear to have been in the first instance indexed separately on a broad alphabetical basis, the arrangement being founded on the order of appearance of place-names in the text rather than on their strict alphabetical sequence. In the final form of the Alphabet all the place-names beginning, for example, with the letter A occurring in each barony of a particular county are grouped together, in paginated sequence, under the names of the respective baronies, and so on until the final letter has been reached. As the same place-name may occur on different pages caution must be exercised in the use of these alphabets. In some instances where these Alphabets had suffered from frequent use fresh copies were made by the Ouit Rent Office and inserted after the originals when the volumes were rebound in modern times. There are no indexes of persons.

To some extent the Books of Survey and Distribution of this series are annotated in connection with investigations, rendered necessary by Land Purchase proceedings. These pencil notes also include guidance to the pages at which the respective parishes appear, one of the blank folios usually that preceding the distinct baronial returns being availed of for this purpose.

ORIGIN AND PURPOSE

The origin and purpose of the Books of Survey and Distribution may now be noticed.

As originally designed it would appear that, according to the various headings of the columns set out above, the Books of Survey and Distribution were intended to comprehend merely the details of the distribution of the forfeited lands under the Acts of Settlement and Explanation. It has been seen, however, that additional particulars, beyond the periods of these Acts, and consequent upon legislation some forty years later in date, were also included. That a common purpose was to be served by the inscription of such supplementary details is therefore to be inferred. It will be recalled, in this connection, that the set of Books of Survey and Distribution belonging to the Auditor-General had found its way to the Quit Rent Office and that it was duly returned to its proper habitat.

Since the Auditor-General's department contained transcripts of enrolments of various documents and of other material assembled over a long period for the purpose of ascertaining the King's rents,90 the presence in his office of the Books of Survey and Distribution would prima facie suggest a relationship in this connection.

Lands granted or decreed in pursuance of the Acts of Settlement and Explanation were subject to a constant, yearly and acreable rent called as already stated the Quit Rent. In the second volume of his Treatise of the Exchequer and Revenue of Ireland, Howard states:91 "From these Books (of Distribution) the Auditor-General at times hath in a great measure formed his constats of charges 92 of rents which issue from his office; and hath thereon also founded his reports on references from the Court of Exchequer." A footnote briefly reviewing the contents of the Auditor's office—" the sure foundations for his constats" adds: "The distribution books may be auxiliary."

⁸⁶ Cork vol., p. 241; King's county vol., p. 32.

⁸⁷ King's co. p. 37. 88 Cork, p. 203; Queen's co. p. 105.

⁸⁹ The Baronies of Clankelly, Knockninny, Lurg, and Tirkennedy wanting; a very small area of Church land is returned for Knockninny. In the Antrim vol. several pages blank for names of proprietors in 1641 and after Restoration. In the Wicklow vol., distribution side frequently blank where there was no forfeiture.

⁹⁰ Hardiman, 15th Rep. Rec. Com., p. 37.

⁹¹ p. 113.

⁹² A constat was simply a certificate from the Auditor that certain particulars were contained in a patent or other instrument in his charge.

xxii Introduction

From the authoritative nature of the Books of Survey and Distribution, thus implied, it would be reasonable to assume that they were compiled by virtue of a legislative direction.

In this connection it is, perhaps, desirable to quote in the first instance what has already been advanced by way of explanation of the origin and purpose of the Auditor's Books of Survey and Distribution and, also, what has been stated judicially as to the legislative authorisation for their compilation. Mr. W. H. Hardinge, first keeper of the Landed Estates Record Office (1861) in the course of his well-known paper on Surveys in Ireland, already quoted, cites certain evidence which on the face of it would appear to be decisive in one respect. Having referred to the grants made by King William III of the private estates of King James, subsequently revoked, Mr. Hardinge states: "It is worthy of observation that these grants of the estates of King James testify to and explain the origin and compilation of the well-known Books of Survey and Distribution of the lands forfeited in the year 1641, concerning which there was much argument and legal ingenuity exercised in the case of Knox v. The Earl of Mayo, heard before Lord High Chancellor Napier on the 10th, 11th and 14th June, 1858; each of these grants contains a statement that all the lands granted were returned in a particular under the hands of the Auditor and Surveyor-General to have been the estate of the late King James, as appeared by the Books of Survey and Distribution compiled by the Commissioners appointed to carry into execution the Acts of Settlement and Explanation. The fact of this compilation by the commissioners was denied in argument in the case adverted to, and this point appears to be set at rest by these grants of William. The Commissioners for executing the Acts of Settlement and Explanation commenced their labours in 1662, and did not conclude them and deliver over their records of proceedings, as directed in the Act of Settlement, to the Auditor-General until 1680, or thereabouts. The Books of Survey and Distribution were not therefore, twenty years out of the Commissioners custody when the grants of William describing the mode of their compilation passed the great seal. The Attorney and Solicitor-General, as well as the Auditor and Surveyor-General were concurring parties to the statement . . . It is clear that as evidence of the fact stated, these authorities gave precedence to the Books of Survey and Distribution over the decrees and certificates of the Court of Claims and the after letters patent founded thereon and the reason why they did so is also clear; the decrees, certificates and letters patent seldom particularise unprofitable lands... and thus left the quality, quantity and situation as well as the particular profitable townlands to which they respectively belonged to be determined by the surveys; and as the Down Survey Maps do not connect the profitable lands expressed upon them with the adventurers and soldiers, or others to whom they were distributed under the Acts, the Books of Survey and Distribution were compiled for this very purpose."

It will be observed that Mr. Hardinge does not provide any authority, beyond the quotation cited, for the compilation of the Books of Survey and Distribution by the Commissioners of the Acts of Settlement and Explanation. In the light of the high legal standing which he assigns to the Books, it is thought that if any corroborative legislative or other direction for their compilation had been within his knowledge he would gladly have made it known. It may be presumed to some extent, therefore, that the only certain evidence the Record Keeper could adduce was the reference in King William's grants.

The case of Knox v. The Earl of Mayo in which Mr. Hardinge asserts much "legal ingenuity" was exercised, will be found reported in Irish Chancery Reports, 1858, Vol. VII., pp. 563-75. It is sufficient to state here that the admissibility of the Auditor-General's Books of Survey and Distribution as evidence was a pivotal issue in the proceedings. In support of the contention that they were not admissible on the grounds of being "mere abstracts two decisions, to this effect, one by the Court of Exchequer in 1747, and the other by a prior Lord Chancellor, were quoted.94 Lord Chancellor Napier, however, in Knox v. The Earl of Mayo held to the contrary and in giving judgment acknowledged the help he had received from Mr. Hardinge in the following terms: "I have ascertained from the experienced and intelligent officer of the Record office, Mr. Hardinge, that in his own time, and the time of his father to whom he succeeded, covering a period from 1787 to the present time, the records of the Auditor-General's Office, including the Book of Distributions have been always considered admissible and, on many occasions, admitted in evidence in trials relating to property of this class."

⁹³ Nor indeed does Howard in his well-known Treatise already cited.

⁹⁴ The King v. Daly reported in Howard, cited, vol. II, p. 115 and the case of The Archbishop of Dublin v. Trimleston, 12 Ir. Eq. Rep. 267.

Having stressed the importance of the question raised in the light of the security of titles and the enjoyment of a large class of property, the Lord Chancellor proceeded to explain the origin of the Books of Survey and Distribution under the Acts of Settlement and Explanation:

"By the 6th section of the Act (14 and 15 Car. 2, c. 2) the Commissioners are directed from various sources therein mentioned, and amongst others the 'Civil Survey' and by such other lawful ways and means as they should think fit, to make up books as therein directed, which, in the 46th section are called the 'Books of Distribution.' By the 60th section the Commissioners are directed, upon the completion of their labours, to hand over their books to the Auditor-General, and duplicate copies to the Surveyor-General, to remain as of record in their offices. By the 17 and 18 Car. 2, c. 2, sec. 23, rule 5, the Books of Distribution are mentioned in precedence of the Down Survey and in rule II it is stated that 'no defendant whose lots are not to be found within the Book of Distributions shall be liable to any new survey, his evidence being lost' About 1680 all these records including the Books of Survey and Distribution were . . . handed over to the Auditor-General." Quoting the statement made by Howard, given above, the Lord Chancellor concluded: "These books therefore are invested with the character of the public official documents of the country compiled by competent authority and used for the purposes of the Crown revenue and which upon established principles, by which faith is reposed in the conduct of public functionaries and credit given to public records should be held to be admissible and at least prima facie correct in describing what they profess to record as true."

THE ACT OF SETTLEMENT BOOKS

If the Auditor's Books of Survey and Distribution, to which the Lord Chancellor referred, had been the only set compiled its origin might, perhaps, be left entirely to judicial interpretation. As, however, other series existed earlier in date, it is necessary, in the interests of historical research, to indicate, in relation to the relevant sections of the Act of Settlement, the sources from which compilation of Books was directed to be made. Under section 6 of the Act of Settlement, quoted by the Lord Chancellor, the Commissioners were directed "to make up books of what is due to each adventurer and to ascertain the possession of such to whom lands are assigned therein expressing" the names of the former proprietors, the denominations of land,

parish, barony and county. These books were to be compiled from certificates or particulars furnished by the adventurer and from the existing surveys of the late pretended powers. The certificates were to be given under the hands and seals of the adventurers and were to specify the lands of which they were then, or on the 7th May, 1659, possessed.⁹⁵

Section 46 of the same Act, also quoted by the Lord Chancellor, declared that where no "certain record of the lands assigned or set out to the soldiers" existed "so that the rent payable to us cannot be ascertained," certificates were to be obtained from them as to their possessions, in the same manner as from the adventurers. "You (the Commissioners) are out of the said certificates and out of the surveys and books of debentures, or books of distributions, or subdivisions of lands forthwith to cause fair books to be made up of all the houses, lands, tenements and hereditaments set out to the adventurers, soldiers and other persons whose estates are confirmed by our said declaration, together with the rents and profits payable unto us . . . and you are carefully to reduce the measure of such lands" from plantation to English measure, "and accordingly to ascertain the rent payable to us."96

The "books of distributions or sub-divisions" referred to in the foregoing sections were of Commonwealth origin,⁹⁷ and it would thus appear that save for the certificates of

^{•5} Sec. 6 will be read in conjunction with sec. 3 which states: "In order to the more particular apportioning or dividing the said lands amongst the adventurers and satisfying their deficiencies... you are to cause public proclamation to be made... directing each adventurer... within forty days to deliver under his hand and seal a particular of the houses, lands..possessed by him... as the same were admeasured to him"; and with sec. IV. "And if any adventurer... shall neglect to return a certificate as abovesaid or shall deliver a false certificate... such adventurer shall forfeit for three years the rents and profits that such houses, lands.. shall yield."

⁹⁶ The "books of distribution or sub-divisions" referred to in the 46th section were probably those described at p. 144 of Wood's Guide to the P.R.O.: "Books of Survey and Distribution c. 1656-7" (Auditor-General's Office). "These contain, besides names of townlands, acreage and forfeiting proprietors, columns for 'decreed incumbrances, suspensions by orders, disposed by private grant, 'doubtful by the return of the Civil Survey or of the admeasurer,' 'sett out to the disbanded in 1653 and 1655,' and to 'what troops, company, or single person' 'lands net and clear to be disposed with the rates' and 'to what troop, company or single person'." For the directions as to the compilation of these books, see Dunlop, work cited, vol. II. p. 479.

The Lord Chancellor in the judgment, quoted above, indicates that the Books to be made up were called in the 46th section the "Books of Distribution"! The Books of S. and D. c. 1656-7 would also appear to be the Books referred to in the Act of Explanation, sec. 23, rule 5: "Where the books of distribution and the Down Survey agree in the satisfactions which have been allotted to any regiments, troops, societies or persons, or do not differ more than in one-tenth, there no re-survey shall be ordered, notwithstanding such information."

⁹⁷ See preceding note.

xxiv Introduction

the adventurers and soldiers, which were to be furnished within forty days of proclamation, all the sources for the authorised compilation were already in existence. It will have been observed that the sources specified for the compilation do not include the decrees and certificates of the Courts of Claims, A.D. 1663-1665, nor the grants founded thereon. The suggestion may, therefore, be advanced that the Books compiled in pursuance of sections 6 and 46 of the Acts of Settlement were those described at p. 151 of Wood's Guide to the Public Record Office under the caption "Books of Survey and Distribution. 1661": "These contain names of proprietors in both. Civil and Down Surveys, with notes as to distribution. etc., viz. (1) incumbrances, (2) lands undisposed in May. 1650, or set by lease, (3) private grants, (4) lands not set by lease, or estates of King's Judges, (5) possessors in May. 1659." This account appears in the section of Mr. Wood's Guide devoted to the Surveyor-General's Office.

In specifying the position as to the distribution of lands at the date of the King's Declaration of November, 1660, and in providing a basis for the determination of revenue, this series would appear to have furnished the requirements expressed in the above sections of the Act of Settlement. What survived the fire of 1711, perished in 1922, and no more can now be said than to express the opinion, based on the evidence alone of the above description, that these were the Books of Survey and Distribution compiled by the Commissioners of the Act of Settlement.⁹⁸

The question then arises, in connection with the quotation furnished by Mr. Hardinge, whether these Books of the Surveyor-General, cited in Wood's *Guide*, could contain particulars of the estates of King James subsequently granted away by King William. Excepted from confirmation by the King's Declaration of November, 1660 (Sec. 35), were the estates of persons "who sat as judges" upon the life of King Charles I, or "who were of the guard of halbertiers, assisting to put the bloody

sentence of death in execution." By section 194 of the Act of Settlement the estates of numerous persons specified, beginning with "Oliver Cromwell, deceased," were thereby settled and vested in his Royal Highness, James Duke of York. Since, apparently, the Surveyor-General's Books of Survey and Distribution returned the possessors of estates in 1650 the lands enjoyed by the regicides would be there recorded: but these Books also contained, as already stated, notes of the distribution of the estates of the "King's Judges" and accordingly it is to be inferred that the new proprietorship of James, Duke of York was duly indicated. If this be correct, the excerpt from King William's grants furnished by Mr. Hardinge would seem to establish the origin of the Books of Survey and Distribution in the Surveyor's Office—" 1661"—quoted above, rather than of those of the Auditor-General. It may be added that the lands the subject of the suit Knox v. The Earl of Mayo were located in the county Mayo. A Book of Survey and Distribution for this county is not included in the list of "Books of Distribution " saved from the fire of 1711 in the Surveyor-General' Office, printed at page 542 of the first volume of the Record Commission's Reports; see, also, p. 502 of the same volume and pp. 705-6 of the "Custom House Index" in the P.R.O. In parenthesis, the unsigned "Preface" to a "Book of Survey and Distribution of Westmeath," published in 1852, intimates that the text was derived from one of the Surveyor-General's Books which had survived the fire. The title-page of the printed volume reads: "The Book of Surveys and Distribution of the Estates in the County of Westmeath forfeited in the year MDCXLI": this is supplemented by the motto: "No country in Europe has suffered like Ireland, and were not the Accounts authentic beyond question, the facts would be incredible" (Ladiston: Printed by J. C. Lyons). A copy is available in the National Library, Dublin. In the text the instruments of title mostly specified—decrees and certificates of the Courts of Claims-relate to the period 1663-70; it would thus appear that series of Books of Survey and Distribution in the Survey-General's Office had contained different particulars.

COMMITTEES OF ENQUIRY A.D. 1670 AND 1671

Since, unhappily, the Surveyor and Auditor-General's sets of these unique and valuable Books have perished, no more, perhaps, might be said, but in the fortunate event of the survival of the Quit Rent Office duplicate or copy of the latter it is necessary to examine further the

⁹⁸ In the connection of the fire of 1711, a letter dated 21 June, 1711, sent by the then Clerk of the Quit Rents, Mr. Richard Thompson, to a local collector, with reference to a complaint regarding a demand for Quit Rent greater than that contained in the patent, may be quoted: "I can make no report thereon till I have made up the Books of Distribution of that county they being burnt in the Surveyor's Office which will be done before next term." Quit Rent Office letter book (A.D. 1697-1716, p. 154), 2B-39-89 P.R.O.

⁹⁹ For particulars of these estates, see Howard. op. cit., vol. I, pp. 242-44 and, also, pp. 208-9 as to the Duke of York's estate and the acquisition by Erasmus Smyth.

question of the origin of the Auditor's series and to endeavour to establish an approximate date for its compilation. This now, can only be achieved by referring to circumstances associated with, or to be deducted from, the compilation of other sets of Books of Survey and Distribution. By way of preface it is necessary to recall, briefly, certain relevant matters.

The Commissioners of the Court of Claims to whom Mr. Hardinge attributed the compilation of the Books of Survey and Distribution were Sir Edward Smith. Chief Justice of the Court of Common Pleas, Sir Edward Deering, Sir Allen Broderick, Sir Winston Churchill and Edward Cooke, Esq. 100 The powers of these gentlemen had come to an end with the conclusion of their work in the very early days of January, 1669, when, it is presumed, they returned to England. Under these Commissioners were sub-commissioners: Mr. Thomas Taylor, Mr. Thomas Syms, Mr. John Burniston and Mr. John Pettie. 101 The last-named gentleman was Surveyor-General from the Restoration until February, 1667, his deputy being the first-named Mr. Thomas Taylor, ancestor of the Lords Headfort. 102 Registrars to the Court were also appointed, their duties including the custody of all the documents used in carrying out the requirements of the Acts. For a period this custody was relinquished in respect of surveys, certificates and numerous other records, in favour of the subcommissioners. 103 All the documents remaining in the office of the Registrars were according to Mr. Hardinge handed over in 1680 or thereabouts to the Auditor-General in pursuance of the 60th section of the Instructions annexed to the Act of Settlement.

A new body of Commissioners (with sub-commissioners) was appointed in October, 1670, to ascertain all debts and sums due to the King and to enquire "into all forfeited and concealed lands." To the sub-commissioners was reserved, exclusively, up to the 26th March, 1671, the discovery of concealed lands from the records. The Archbishop of Dublin was one of the Commissioners, and it is not unlikely that some or all of the sub-commissioners

were those who acted in this capacity in the former Court of Claims. 104

Some months later, in January, 1671, by Order in Council, the King being present, a Committee of Enquiry, including the Dukes of Buckingham and Ormonde, was appointed to enquire into the proceedings under the Acts of Settlement and Explanation, having particular regard to those who had lost their estates as represented by the petition of Colonel Richard Talbot. 105 It was alleged that various unauthorised differences were to be found between the King's Declaration of 30th November, 1660, and the Acts of Settlement and Explanation. By a further Order in Council¹⁰⁶ a new committee was appointed including Lord Anglesev and other noblemen, but not the Duke of Ormonde. to peruse all papers concerning the Settlement of Ireland from first to last with power to obtain copies of all documents relating to the proceedings, an abstract of which was to be laid before the King. An address of the English House of Commons to the King, dated March 26th, 1673, asked for the recall of the Commission stating that if pursued it "would shake the peace and security of the whole Kingdom." By virtue of this, and the intervention of powerful interests, the Commission was superseded, the documents copied for its inspection being assembled in twelve large volumes these passing, it has been suggested, to the custody in the first instance of Lord Anglesev. 107

CONCEALED LANDS-THE TAYLOR BOOKS

For some years, therefore, after the closing of the Court of Claims, considerable activity prevailed as to the proceedings of the various and respective commissioners appointed to carry out the King's Declaration, the Act of Settlement and the Act of Explanation. In 1672, Arthur Capel, Earl of Essex, was appointed Lord Lieutenant. In his published correspondence there are various letters regarding the compilation of certain books, under conditions of the greatest secrecy, which cannot but be associated with the enquiries then astir and concerning which the King, apparently, was much interested. Writing to

¹⁰⁰ Sec. 159 Act of Explanation. The Commissioners for executing the Act of Settlement were Henry Coventry, Sir Edward Deering, Sir Richard Rainsford, Sir Thomas Beverley, Sir Edward Smith, Edward Cooke and Winston Churchill. Hardiman's note in third vol. Record Commission Reports, p. 34.

¹⁰¹ See Rules of Commissioners cited at note 58.

¹⁰² Hardinge, op. cit., p. 9.

¹⁰³ Analecta Hibernica No. 16, pp. 377-85.

¹⁰⁴ Cal. State Papers (I.), pp. 680-2.

¹⁰⁵ Analecta Hibernica, No. 16, p. 348; and, see, also, for copy of Order in Council, Cal. State Papers (Dom.) Jan.-Novr., 1671, p. 30.

¹⁰⁶ Cal. State Papers (Dom.), cited, p. 358.

¹⁰⁷ Analecta Hibernica, No. 16, p. 349.

¹⁰⁸ Letters of Arthur Capel, Earl of Essex, Ld-Lt. of Ireland, in 1675; second edn.; Dublin, T. Walker.

Mr. Secretary Coventry from Dublin Castle, in May, 1675, on the subject of his proposed visit to England the Lord Lieutenant thus refers to one of the matters to be discussed: "By his Majesty's command all the records of the Act of Settlement, have been searched and extracts made out of them, in order to the discovery of concealed lands. This work is contained in 12 or 14 volumes now ready to be sent over and much matter will arise upon this subject to propose to his Majesty in order to the finding out such lands as are fraudulently concealed and concerning the distribution of them pursuant to the Acts of Settlement." 109

In an earlier letter of March 28th, 1674, to his confidential secretary, Mr. Harbord, Lord Essex described the qualifications of the person to whom he had entrusted the compilation: "Mr. Thomas Taylor, formerly a subcommissioner in the Court of Claims, had the curiositie (and no other as I know of besides himself) to keep books of entrys of the disposition of all lands made by that commission. This is the man whom I have employed by comparing his books with the other records to see what can by this means be discovered to belong to the Crown. For what relates to the Records, this person Mr. Taylor is a very able man, and indeed, the only man in the Kingdom that can do a work of this nature." A further letter from the Lord Lieutenant to his secretary indicating conditions under which these Books were compiled may be given; it is dated January 23rd, 1674-5: "Upon this occasion I must remind you of a passage . . . that happened between my Lord of Arlington and me; it was concerning the preparing of books for the discovery of concealed lands in Ireland, and you cannot but call to mind how ill his lordship took it, that such a work had been so long in hand, and he knew nothing thereof, and yet when he saw what orders I had received and in what manner I was directed to proceed his lordship rested fully satisfied with what I had done."

Some six months later the Books were ready for transmission to the King, the Lord Lieutenant notifying Mr. Harbord on June 20th, 1675, that "the bearer Mr. Taylor" was then proceeding to England with the volumes adding that Mr. Taylor "had engaged" that no person would be allowed to view them until he, Lord Essex, had arrived. Their safe delivery may be inferred from the Warrant of March 17th, 1676, addressed by the King to the Lord Lieutenant: 110

"Warrant for paying £500 as a free gift to Thomas Taylor who had by the Lord Lieutenant's direction drawn out several large books containing a complete account of the disposition of all such lands as were returned forfeited in Ireland according to the Down Admeasurement as the same were disposed of by the Commissioners of the late Court of Claims which work will be of great use in discovering such concealed forfeited lands there as are unjustly detained, which, when discovered, may be applied to the satisfaction of the interests there yet remaining unsatisfied, and will likewise promote the final settlement of that Kingdom."

In course of time these Books, forming 16 large folio volumes and expressing the particulars above indicated in respect of 28 counties of Ireland, were acquired by the Marquis of Buckingham and later by Lord Ashburnham; eventually they were purchased by Government and deposited in the Royal Irish Academy. The series is described in the 56th *Report* (pp. 406-7) of the D.K. of the Public Records.

The title-pages of these volumes may here first be noted:

"The Distribution of Forfeited Land in Ireland pursuant to the Acts of Settlement and Explanation composed by Thomas Taylor, Esq., by command of his Excellency Arthur Earl of Essex, Lord Lieutenant of Ireland in the year 1677."

While the foregoing appears only in the volume for Dublin, Wicklow and Carlow the following title-page, suitably adapted appears in all the Books:

"A Distribution of Forfeited Land in the counties of Dublin, Wicklow . . . Returned by the Downe Survey showing whose they were in *Anno*, 1641.

¹⁰⁹ Quoted in H.M.C. 8th Rep. (Ashburnham collection) App. (pt. II.) p. 2. On the subject of "concealed lands" Lord Essex wrote to Lord Ranelagh on Jan, 12, 1674-5: "Upon death of Lord Dillon who left no sons, that honour and estate going to a cousin of his I find many people offering at discoveries of several lands which he possessed and did not of right belong to him . . however the proprietors in his time were glad to snelter themselves under his name and these now fearing an enquiry are, as I hear, labouring to get some other great man to patronize their estates . . . most tho' not all of these lands are in the province of Connaught . . . and I do rather tell your lordship of this particular estate because I know it to be one of the greatest covers of concealed lands in this kingdom."—Letters, cited, p. 12. See, also, 14 and 15 Chas, 2. c. 2, sec. 10: "And whereas many being conscious of their own guilt or evil intentions with respect to rebellion begun 23 Octr. 1641 have made private settlements of their estates, and many of our protestant subjects having formerly mortgaged their lands, etc., unto such as have forfeited the same have notwithstanding entered upon and kept possession of our right . . you are to make discovery of all such."

¹¹⁰ Cal. State Papers, 1676-77, p. 30.

and to whom they are now sett out by the Acts of Settlement and Explanation Tome, 1st Vol. 1st."

That there is here a set of Books having features in common with those characteristic of the Auditor-General's series will already have been obvious. Before intimating the bearing of this Taylor compilation on the origin of the latter, the relationship in matters of detail may, briefly, be more closely examined.

At the beginning of every barony in the Taylor volumes there are headings announcing the particulars contained in the various columns. These headings are of the same character and appear in the same order as those furnished in the Auditor-General's Books as evidenced by the Quit Rent Office duplicate or copy. There is also agreement in the sequence of the specification, parish by parish, of the same details explicitly stated in the Taylor set to have been derived from the Civil and Down Surveys; on the distribution side, however, the instruments of title, dates of decrees and certificates of the Court of Claims, are furnished, these being indicated merely by markings, as already stated in the Auditor-General's and Quit Rent Office series.

The absence of Books for certain counties—Roscommon, Mayo, Galway and Clare is explained by the fact that at the date of compilation the claims of transplanted persons had not been determined.

Save, therefore, as regards precise details of instruments of title, difference in arrangement of volumes and particulars governed by the date of compilation, it can be said that, basically, these Books are of the same nature as the Books formerly belonging to the Auditor-General and known as Books of Survey and Distribution.

The origin and purpose of the Taylor Books could scarcely have been more explicitly stated than in the documents quoted above. If Books expressing similar particulars had been prepared, or were in course of preparation, by the commissioners of the Acts of Settlement and Explanation, what necessity, it may be enquired, existed for the King's command. The necessity, indeed, for that command strongly induces the opinion that authority for such a compilation or, for that matter, of subsequent compilations on similar lines, did not reside in the Acts of Settlement and Explanation.

ORIGIN OF THE AUDITOR'S SERIES

In the statement of Mr. Hardinge, cited above, it is very definitely intimated that the records of the proceedings of the Court of Claims handed over, as he states, in 1680, included the Books of Survey and Distribution whose origin was in question. Elsewhere he gives the year 1678 as the approximate date of transfer. Whichever be the correct year, it may here be pointed out and recalled that the Books of the Auditor-General expressed the distribution of lands under the Acts of Settlement and Explanation subsequent to 1680. Numerous patents were taken out between this year and 1684 as indicated by the Abstracts printed in the third volume of the Record Commission's Reports; and, likewise, grants between 1684-88 issued under the Commission of Grace.

The opinion may again be expressed that the Books handed over were those directed to be compiled by the commissioners under sections 6 and 46 of the Act of Settlement which, ultimately reaching the Surveyor-General's office, were later known as the "Books of Survey and Distribution, 1661."

It would seem then more likely that the Auditor-General's set was of relative departmental composition or origin, an assumption warranted, apart from other considerations, by contemporaneous textual observations such as "discharged on plea of Disclaimer by Order of Exchequer Michaelmas Term 1681." 111 While Howard in his Treatise on the Revenue is silent as to the authority under which the Auditor's set was compiled, he indicates, as already pointed out, its utility, if not purpose, in forming a basis for the issuing of the Auditor's constats and for founding his reports on references from the Court of Exchequer. The certitude and exactness demanded in the specification of the Quit Rent payable, as well as of the lands out of which they issued, with their locations, could only be assured, it is thought, by such a compilation as that represented by the Books of Survey and Distribution. It may be suggested, therefore, that the necessity for such a series, in this particular connection, would have arisen independently of the composition of similar Books for other purposes. Finally, it is considered that the markings, leading to the various titles of the persons to whom the lands were distributed were designed to facilitate easy reference to the numerous

¹¹¹ Wexford Book of S. and D., p. 109.

and distinct volumes in the Auditor's office containing transcripts of the decrees, certificates and grants made under the Acts of Settlement and Explanation. This feature, on the face of it, indicates a system of reference the significance of which could only be understood by those charged with particular duties, a circumstance which may be thought conclusive as to the departmental origin and purpose of the Auditor-General's Books of Survey and Distribution.

The exact date when the compilation of the main body of the particulars contained in these Books began it is not easy to determine, but some guidance may be afforded by reference to yet another set and to circumstances connected with the history of the Revenue.

THE ANNESLEY BOOKS

Documents representing the Annesley collection, received for photographing in recent years by the National Library, Dublin, described in Analecta Hibernica No. 16, included another notable set of Books of Survey and Distribution similar in character to those already described but distinguished by a particular feature. This is the specification of the amount of the Quit Rent payable to the Crown in respect of each denomination of the distributed forfeited lands; in addition the instruments of title are indicated in an adjoining column reserved for "Observations." Where lands were not liable to rent the fact is intimated as in the following instance relating to an estate of the Duke of York: "Certe. and Patent-liable to no rent" or again where some particular condition prevailed: "Provisoe pa. 77 Act of Expl. Quit Rent remitted by Letters Patent from his late Majesty." The particulars thus furnished in respect of the lands disposed of under the Acts of Settlement and Explanation—the sales are not included of the 1688 forfeitures—are of such a nature, amounting to the identification of the liability or otherwise of every denomination of land to Quit Rent, as to suggest an effort to meet the possible inadequacy or uncertainty of the existing Crown Rental; whatever the purpose, the source of this particular information is to be related to the Auditor-General's office. The heading "Rent payable to his Majesty," in conjunction with the observation, indicated above, as to a remission by "his late Majesty," suggests that the compilation of this set was begun in the reign of Charles II. When and under what circumstances, this particular series reached the Annesley collection, research

has yet to disclose. In addition to the foregoing Books, the Annesley collection also contains valuable documents relative to the proceedings during the years 1700-1703 of the Trustees appointed in 1699, and of whom Mr. Francis Annesley was one, to dispose by sale of the estates and interests forfeited in 1688. These estates, under the Act II and I2 Wm. III, c. 2, were after their sale, to continue liable to the same rents as were payable on the 13th February, 1688. The conveyances made specify such rents. By a later Act (I Ann. c. 2) the Trustees, with the consent of the Revenue Commissioners, were empowered to apportion these rents. It may well have been, therefore, that this particular set of Books of Survey and Distribution was made available for the use of the Trustees in the connection stated.

THE COLLECTION OF CROWN REVENUES

Bearing further on the date of the Auditor-General's set is the resumption by the Crown in 1683 of the management of all its revenues and when "Commissioners and Governors" thereof were appointed. 112 From 1669, to that year, these revenues had been in the hands of "Farmers" who for the purposes of collection—and "slighting the course of the Exchequer,"-divided the country into districts without regard to the division by counties, appointed collectors of their own, a Clerk of Quit Rents and an Accountant-General. 113 The revenue from Ouit Rents during this period was affected either by commissions for the reducement of such rents where they were too high, or by their discharge under orders from the Court of Exchequer, of which alterations the Auditor-General had no record. Consequently, at the conclusion of the Farms he "was not able to make out any charge for the Collection

¹¹² Liber mun. pub. Hiberniae, vol. I, pt. II, p. 123.

the old method, that is before 1669, the Auditor-General made abstracts of the patents which were reduced under the heads of the several counties and where the several rents lay. A rent roll was transmitted by him to the second Remembrancer's Office or to the Clerk of the Pipe which last office "made out process to the respective sheriffs of the counties" for the collection of the rents. The sheriffs, when they passed their accounts, accounted with the court of Exchequer for these rents "and the whole rent roll for each county being in open court read over to the sheriff, he upon his oath gave his answer to each particular." This method of collection was inconvenient for several reasons, notably "arrears" in payment, and neglect to levy rents due, which led to a change in the method of collecting by sheriffs. "And there is one more which was thought to be of greater force. In the year 1669 the whole revenue of this kingdom was set to farm to John Forth, of the city of London, alderman, and ten others for seven years . . at several sums amounting in the whole to \$419,500."

of the quit rents, nor was there any certain rent roll or record for that part of the revenue, but it lay wholly in the breast of the clerk of the quit rents to the farmers, and his private books . . ." ¹¹⁴ To remedy this position the new Commissioners of Revenue took into the Public Service the Clerk of the Quit Rents and the Accountant-General who had been employed by the Farmers; "and a few years afterwards the Court of Exchequer ordered a new Rent Roll to be compiled according to the collection by districts from the Auditor's Books, and the original grants decrees and other records." ¹¹⁵ Thus, incidentally, originated the office of Clerk of the Quit rents which afterwards remained a public department.

With this period of re-organisation of the management of the Crown revenues, that is to say, the closing years of the reign of Charles II, the Auditor-General's Books of Survey and Distribution, in their main content, it is thought, began to be compiled; their completion must be assigned to a date subsequent to the sales in 1703, by the Trustees of the Forfeited Estates of 1688. The letter, however, of the Clerk of the Quit Rents, cited above (p. xxiv), is open to the interpretation that the Surveyor-General's set was then, A.D. 1711, the only official one in existence; but a letter written by the same gentleman some years previously, on the 22nd November, 1698, creates the impression that two sets were at this time available for inspection:

"I have . . . examined the Survey Books of Distribution and Decree and Letters Patent of Sir Valentine Browne for remitting the Quit Rent and find he claimed and was decreed . . . but I find by the Downe Survey and Books of Distribution the lands to contain . . ." 116 The documents referred to, in conjunction with the Books examined, may be said to localise the places of examination as those of the respective offices of the Auditor and Surveyor-General.

THE AUDITOR-GENERAL AND CLERK OF QUIT RENTS

Before considering the origin of the duplicate set of the Auditor-General's Books, formerly lodged in the Quit Rent Office, the mutual interests and concerns of both departments should first be made clear. These are indicated in a report¹¹⁷ written by the Clerk of the Quit Rent Office,

Mr. G. S. Smythe in 1869 when the question of a new custody for the former Auditor-General's collections—this office having been abolished, 1822, under Act 3 Geo. IV, cap. 56—was under renewed discussion.¹¹⁸

"From the creation in 1669 of the Office of Clerk of the Ouit Rents the most intimate relations have always existed between the Ouit Rent Office and that of the Auditor-General, the records in the custody of the latter officer being indispensable to the management and collection of revenue. All patents . . . all orders of Court of Exchequer for putting rents in or striking them out of charge in fact all instruments affecting the Revenue were entered in the Auditor's Office and the requisite addition or alteration or discharge noted on his Rental and thereupon a Constat containing a brief abstract of the new charge, discharge or other alteration with date of patent or instrument on which it was founded was sent by him to the Clerk of the Ouit Rents that he might make his rental correspond. . . . Efficiency of the Quit Rent department was dependent on the facility of obtaining information from Records in charge of the Auditor-General. If a rent was found omitted or entered erroneously he corrected the record and caused a similar correction to be made in the Rental in the Ouit Rent Office. He has also furnished General Report on lists of arrears of Quit etc. Rents . . . to assist the Collectors . . . and he exercised what might be termed a supervision over the duties of the Quit Rent Office which since 1669 was under a distinct control, but always considered and treated as a detached member of the Auditor's Office." From either circa A.D. 1683 or 1693, it may be commented, would have been the more correct year for the close connection indicated. 119 Mr. Smythe throws further light on the relationship of the two offices by an instance of the dual positions held by one individual: "For many years up to his death in 1815 Mr. William Bower held the position in the Auditor's Office (First Clerk) and during the same time he was Clerk in the Quit Rent Office, and performed the duties of the latter situation in the Auditor's Office with the cognizance of the Commissioners of the Revenue, and subsequently of the Commissioners of Excise. in whom was vested the control of the Quit Rent department 120. . . On consideration of the several facts stated

118 Wood's Guide to the P.R.O., p. 128.

begin in the letter book 1689-1696, 1A-41-88, P.R.O.

119 Howard, op. cit., p. 54, states that "the establishment of the kingdom" was settled in 1693. In this connection it may be noted that the available Q.R.O. letters to the Board of Revenue would appear to

¹¹⁴ Howard, idem, p. 58.

¹¹⁵ Q.R.O. Letter Book "G," 1829, p. 1, P.R.O.

¹¹⁶ Idem, 2B-39-89, p. 47.

¹¹⁷ Idem, 2B-35-144, p. 4.

¹²⁰ See observations at note 6.

it will appear that up to the year 1669, the Auditor-General performed all the duties since discharged by the Clerk of the Quit Rents so far as they related to the charge and receipt of those rents; that solely to enable him to perform those duties all grants and other instruments on which rents were reserved were entered in his office."

ORIGIN OF QUIT RENT OFFICE SET

If no other circumstances than those indicated were to be cited they might be considered as providing reasonable grounds for inferring the origin of the Quit Rent Office set of Books of Survey and Distribution. It will be recalled however that the Auditor's own Books were in the Ouit Rent Office in 1759 and that a copy was in the Forfeiture Office. Apart from facilitating the making of a copy for official purposes, which may easily be imagined, it is thought that the circumstances of the Auditor's Books being away from their proper habitat was originally governed by other requirements. In this connection the Act I and 2 Anne, cap. 21, sec. 2 (English) directed that all the deeds, records and papers "whatsoever" belonging to the Trustees of Forfeited Estates, 1688, were to be transferred to the keeping of the Commissioners of Revenue. The documents so delivered, in 1703, are listed in the second volume of the Record Commissions Reports (pp. 614-17). In turn the Commissioners of Revenue appointed the "Clerk of the Forfeitures" whose particular business was the care of these records, making searches, and giving copies. 121

Thus had come under the control of the Commissioners of Revenue the two departments of the "Clerk of the Quit Rents" and the "Clerk of the Forfeitures" both of which were most likely housed in the one building.

It may, therefore, be suggested that the Auditor-General for the purpose of completing his Books of Survey and Distribution in so far as the entering of the names of the purchasers of the Forfeited Estates of 1688 was concerned had recourse to the records of the Forfeiture Office. If so, then the absence of the Books from their proper habitat is explained.¹²² It may also be conjectured that when the

necessary entries were completed the Books were returned to the Auditor-General via the "Clerk of the Quit Rents" by whom they were detained pending their copying. That they were for a very considerable period in the care of the latter is indicated by the year inscribed in one of the duplicate volumes 1739, as that of its examination, or comparison, and from the date, 1759, of the return of the set. If anything this is indeed further evidence of the very close relationship of the two departments.

To conclude this section, it would appear from the report of the "Clerk of the Quit Rents," Mr. G. S. Smythe quoted above, that in 1829 on the abolition of the Office of "Clerk of the Forfeitures," its records were placed in charge of the Quit Rent department for some years, but that under an order of the Commissioners of Woods, Forests and Land Revenues, dated 31st October, 1840, they were handed over to the officer in charge of the Auditor's Records. 123 It should be added that the control and management of the office of the "Clerk of the Quit Rents" had passed in 1827 to the Commissioners of Woods and Forests, from the Revenue authorities. 124

¹²¹ Fourth Rep. Comm. of Enquiry into Fees, 1806, p. 108.

¹²² In the 4th vol. (p. 25) of the Index to his Collection in the King's Inns Library, Dublin, Prendergast furnishes the following note under the date March 4, 1879: "Edward L'Estrange told me he found a correspondence in his office (Quit Rents) showing that the Trustees for Sale of Forfeited Estates in 1703 applied for the Books of Distribution and had the use of them and marked them (with the purchasers' names, etc.) as they are now found." It is thought that the correspondence referred to

at p. vi is that cited at the opening section of this note. The powers of the Trustees came to an end 24 June, 1703, and their documents were handed over to the Commrs. of Revenue by deed dated 3 August of the same year. It is most unlikely that the Trustees themselves would have marked the Auditor's Books as indicated by Prendergast's note. Mr. L'Estrange was Scnior Clerk in the Q.R.O. in 1863.

¹²³ Cf. Wood's Guide, p. 152: "This office (Forfeitures) continued in existence until 1823 when it was abolished, and in 1831 the records were placed in the temporary charge of the Clerk of the Quit Rents from whence they were transferred in 1840 to the Record branch of the office of the Paymaster of the Civil Services."

the purpose of carrying into effect the provisions of the Act 7 and 8 Geo. IV., cap. 68 'for the management and improvement of the Land Revenues of the Crown in Ireland, and for other purposes relating thereto' Ordered: That the Clerk of the Quit Rents at this office execute all orders relating to the duties of his Department that he may receive from the Commissioners of Woods and Forests. By the Board, W. Wardley "—Letter Book 2B, 44, 62 P.R.O. A similar order dated 18th Decr., 1827 directed the transfer of records. LB: 2B, 35, 37. It would appear, it may be added, that the control of the Auditor's records by the Commissioners of Woods and Forests was frequently recommended. Smythe in his report, cited above, states: "So convinced was the Vice-Treasurer of Ireland of the intimate relationship between the Auditor's Records and the duties of the Clerk of the Quit Rents and of those Records being what he termed an appurtenant to the office of the latter that on the 11th July, 1831, he recommended to the Lords of H.M. Treasury that their control and direction should be transferred to the Commissioners of Woods in order that both offices should be under the same management. The proposed transfer was also contemplated in 1860 and in a report made to you (Commrs. of Woods) from this office on 19 Jan., 1864, the objections made in 1831 were observed upon and it was stated that 'it would be for the public benefit that the Keeper's (of the Landed Estates Records) Office should be placed under your control'." The recommendations thus made were not approved.

Some Previous Publications

Besides the edition of a Book of Survey and Distribution for Westmeath, printed from a volume in the Surveyor-General's collection, there have been publications from other series. The appendix to vol. I of the History and Antiquities of Kilkenny by the Revd. Wm. Healy, P.P. (1893) purports to represent the Book of Survey and Distribution for that county as "copied from the original MS. preserved in the Record Office, Dublin, by the Author." While the names of the old and new proprietors are stated neither the Down Survey reference numbers nor any particulars of instruments of title are given in Father Healy's book. With the issue of the Cork Historical and Arch. Society Journal, July-December, 1932 (vol. xxxvii), was begun the publication of a Book of Survey and Distribution for that county "copied from the MS, volume in Library of R.I.A. by Anne Waters"; this belongs to the set "composed by Thomas Taylor" described above.

Students may be reminded that since the Auditor-General's series had contained a more complete account of the final distribution of land under the Acts of Settlement, Commission of Grace, etc., than other sets, including the Headfort series in the P.R.O. (56th Report p. 307) the Quit Rent Office duplicate of the Auditor's books, described at the beginning of this introduction, should always be consulted.

In addition to the various series already mentioned, yet another set of Books of Survey and Distribution formerly existed amongst the muniments at Kilkenny Castle; according to a letter from the Revd. J. Graves to Sir John Gilbert, printed at p. 295 of the latter's *Life*, by R. M. Gilbert, this set was abstracted between the years 1830 and 1848.

* * * * * *

For topographical and genealogical research the Books of Survey and Distribution are of the utmost importance. Representing, as already stated, abstracts made before the fire of 1711 of the Strafford Civil and Down Surveys they have preserved for every Irish county vital particulars of place-names, phonetically expressed, as recorded over the period 1636–60. The loss which otherwise would have

been sustained through the destruction of the surveys mentioned has thus been considerably mitigated. It has been pointed out that the well-known Down Survey maps, available to investigators since 1908, are unintelligible without the corresponding Books of Survey and Distribution; in this connection attention may be drawn to the fact that so far back as 1812 the publication of the latter was recommended in one of the Record Commission's Reports (Vol. I, p. 414). In conjunction with the Down Survey, as superimposed on the Ordnance Survey six-inch maps, the Books of Survey and Distribution provide exceptional material for toponymical studies.

In the specification, county by county, of the names of proprietors of land prior and subsequent to the Commonwealth settlement, the genealogist is provided with details of the losses no less than the gains of countless families. Here emerges the land of Ireland as it was held three centuries ago by Gaels and Gaelicised Normans, by Normans "The Old English," by "The New English" of the Elizabethan and of the later plantations and settlements. The Books of Survey and Distribution frequently provide the addresses of landholders and always the parishes in which their possessions were located, details which should prove of much help in genealogical research.

In another respect, that of statistical enquiry, these Books also provide material worthy of investigation. Hardinge, according to Prendergast, used them for the purpose of a section of the Appendix (E) to his paper on Surveys in Ireland. The relative section (pp. 100-4) is entitled "Table exhibiting the number of Irish Plantation Acres, Profitable and Unprofitable, Admeasured as Forfeited in each Barony." There is, however, a wide measure of disagreement between this "Table" and the "Particular of the Contents of the Baronys admeasured by Dr. Petty" printed at p. 137 of Larcom's edition of the History of the Down Survey. For example the latter shows for Dublin the total area admeasured as forfeited in that county to have been 73,894 acres plantation measures, whereas Hardinge states it to have been 64,931 acres of the same measure—a difference of close on 9,000 acres. The explanation in this, as in other instances, would appear to be that Hardinge deducted the acreages restored to former proprietors under the Acts of Settlement and Explanation from the total of the acreages originally admeasured as forfeited.

xxxii Introduction

The Books of Survey and Distribution should also help to determine another statistical problem, that is as to the number of Catholic landowners in 1641. Petty's figure of 3,000 is challenged by Professor Butler in his "Confiscation in Irish History" (pp. 156-7) where he states that "we are warranted in assuming that for the whole island the number

.... was at least 8,000 and may have been as many as 10,000 or even 12,000." It is thought that the careful examination, county by county, of the Books of Survey and Distribution should resolve this problem as likewise that of the total acreage forfeited (1641) and estimated by Hardinge at 1,973,769 plantation acres.

The foregoing is a reprint of the general introduction which appeared in the Roscommon and Mayo volumes. A reference it contains on p. vii, col. 1, par. 2 to the headings of the columns refers to the texts for these counties.

Likewise regarding a footnote (12) on p. viii, The Civil Survey, vol. x. Miscellanea, containing descriptions of barony boundaries, should be consulted.

ROBERT C. SIMINGTON.

INTRODUCTION TO VOL. III

ABBREVIATIONS

C.C.: The Compossicion Booke of Conought, ed. A. M. Freeman.

H.G.: History of Galway, ed. J. Hardiman.

I.C.: R. O'Flaherty's Iar-Connaught, ed. J. Hardiman.

Index of Townlands: Census of Ireland, 1901, and General Topographical Index, consisting of an Alphabetical Index to the townlands of Ireland. I.R.C. vol. iii: The 15th Report of the Irish Record Commission (1821-23).

P.R.O.I.: Public Record Office, Ireland.

Q.R.O.: Quit Rent Office.

Book of S. & D.: Book of Survey and Distribution.

T.C.: The Tribes and Customs of Hy Many, ed. J. O'Donovan.

References to the Galway Book of Survey and Distribution denote the pagination of the P.R.O.I. manuscript which is indicated in the text.

The present text, for the greater part, has been derived from the Survey made in 1636 in connection with the projected plantation of Connacht (1635–38) and known as Strafford's Survey. It consisted of books made up in baronies, bound in parchment, and similar in format to the volumes of the Civil Survey of some twenty years later. This Survey expressed the bounds, meares, names and "by-names" of the quarters, plowlands, cartrons and other denominations of lands, including "trines," in the respective baronies and parishes of the proposed plantation; likewise the names of the owners or proprietors supplemented by a microscopic description of the soil of each denomination of land. Jurors testified, parish by parish, to the veracity of the particulars set out which comprise the present text.

The Survey also consisted of barony and parish maps described as entire and perfect, these expressing also the qualities of the land whether arable, pasture, meadow, wood or bog. The evidence of this Survey being the source of the present series, happily, has survived, and has already been explained at length in the Roscommon and Mayo volumes.²

The significance of the columnar headings, at the top of each page, has been indicated at pp. vii and viii of the first introduction here, where the suggestion is made that these headings were designed in later years to express solely the distribution of confiscated lands as authorized by the Acts of Settlement and Explanation (14 & 15 Ch. II and 17 and 18 Ch. II); furthermore that they appeared in only nine of the twenty volumes of the Q.R.O. series, these including Roscommon and Mayo but not Galway. For the comprehension of the text these have accordingly been inserted and are similar to those in the manuscript for the two counties mentioned.

The textual heading of the second column in the Roscommon volume specifies a particular year: "Proprietors Names: Anno 1641." It is found necessary to explain the reason for this year having been so given. The date assigned by law for the determination of liability to confiscation was in the first instance the 23rd October 1641.* Confiscation was to be effective, without any office or inquisition found, and it was to apply to the estates of all persons in rebellion on that date. The Commonwealth government followed this precedent but extended the period of liability from the 1st October, 1641, to the 1st March, 1650.4 Hence the appearance of "1641"—the legal year—in relevant documents, notably the Civil Survey 1654–56 and the Roscommon Book of S. & D. published by the Commission. But a civil survey

¹ Petty's History of the Down Survey: ed. Larcom, pp. 55-57.

² Books of Survey and Distribution, Vol. I. Co. Roscommon. Vol. II Co. Mayo. S.O. for Ir. Mss. Commission.

^{3 17} Car. I, caps. 34 & 36.

Firth & Rait, Acts and Ord. of the Interregnum, p. 602, vol. II,

of Connacht and Clare was not included in the original scheme and its absence when the transplantation machinery was set in motion impelled the commissioners in charge of this project to submit to government certain proposals to which the following reply was received: "That instead of granting commissions to prove possession in 1641, all surveys that were formerly taken on oath and by juries should be conclusive and binding to all parties as to quantity, value and possession;" it was scarcely necessary to add "as at 1641." The surveys referred to were those taken by Strafford in 1636 and it was considered, no doubt, that the brief interval-it could have been even less than five years-did not warrant the issue of further commissions for determining possessions. In these circumstances, and in the light of the Roscommon precedent, the introduction of an unauthorized and, so to speak, "illegal" year could not be sustained in this or in any other text of the series.

Furthermore, as to the suggestion of including the Headfort Survey material, of which presently, it will have been noted that every page and barony of the present text was certified; it is of a semi-legal nature; to introduce another uncertified and incomplete text no matter how valuable and interesting is a suggestion that could not be entertained, to say nothing of adding more columns to the existing nine columnar dimensions of the volumes!

The frequent annotations in the present text indicative of collation with measurers' books and maps, likewise characteristic of the Roscommon and Mayo volumes, could have been made at the period of the survey, but it is thought that they were more likely the outcome of close scrutiny for some particular purpose at a later date or dates. There is evidence, which will be referred to later, that the survey was consulted by "Connaught purchasers," while the discovery of "concealed lands" was not only directed by the Act of Settlement, but Essex, in a letter to Ranelagh of 12 January, 1674-5, stated that most of such lands were in Connacht and that many people were offering to make discoveries.7 It may well have been that it was about this time the Strafford survey was subjected to close examination and for another particular reason—the issue of the long overdue Connacht Certificates which did not materialize until 1676 and

which have been explained at page xvi. "Connaught purchasers" and "discoverers" will again have to be referred to, but for the discussion of the text as a whole, and its present arrangement, the territorial units within which it was framed must first claim attention.

It should, however, be stated forthwith that in the absence of both Strafford and Down Survey maps, the Commission decided to include with this volume an alternative source in the map of Galway county derived from Petty's Hiberniae Delineatio, commonly called Petty's Atlas, the first edition of which appeared in 1683; the second edition not earlier than 1719 was dedicated to the Earl of Shelburne. The accompanying map is from the former edition, barony boundaries, parish names and those of most places in the Book of S. & D. being there exhibited. Petty had full access to the Strafford maps and books and it is to be inferred that the Connacht sections of his Atlas were compiled from these. For the study of the present text the map will be found a useful adjunct.

The Commission has also made available through the good office of the National Library three further maps of Petty, dated 1657, of the Liberties of Galway and Athenry and of 'Loughrea Town and Townland Parish of Loughreagh.' The two former derive from the Q.R.O. collection, now in the P.R.O.I., and are accompanied by terriers descriptive—on civil survey lines—of persons and places, thus supplementing considerably the present text; the Loughrea parish map we owe to the courtesy of Dr. T. D. O'Farrell, who very kindly allowed the certified copy obtained from the P.R.O.I. by his father, in 1918, to be photographed. With specially prepared index sheet these maps and terriers have been superimposed on the six-inch O.S. maps, now lodged in the National Library, where photostat copies may be obtained at a moderate charge. The superimposition, including index sheet, has been made by Mr. Robert Johnston, formerly of the Ordnance Survey.

The references in the present volume to the Galway Liberties occur at pp. 72, 73 and 243 of the printed text; to those of Athenry at p. 327; the parish of Loughrea is likewise returned at p. 330 of the printed text.

The text in correspondence with the original volume is divided into two parts, the first containing eight baronies, representing vol. ix in the Quit Rent Office series, and the second, vol. x, nine baronies. In territorial returns

Dunlop: Ireland Under the Commonwealth, vol. II, Doc. 716.

^{• 14 &}amp; 15 Ch. II, Sec. 10.

⁷ H.M.C. 8th Report, Ormond MSS. (App. pt. II, p. 2).

of this wide range—approximately a million and a half acres, statute, are represented—it is an advantage to find some measure of territorial sequence regarding the contiguity of the extensive units surveyed, particularly when these are the constituents of some notable or historic region. This is happily the circumstance in Part I with regard to Iar Connacht where the texts of the territories forming Conmaicne Mara and Partraighe follow close on each other, with one exception; this is the intrusion between the baronies of Ross and Moycullen of that of Kiltartan, a member of the group of baronies forming what was known as the "Clanrickarde country." There is a further agreeable feature in Part I in so far as it includes the barony of Clare-another limb of Clanrickardewhich means that in conjunction with Moycullen, the lands and the owners, old and new, on both the eastern and western shores of Loch Corrib and its islands, may readily be perceived. Indeed, this also applies to the northern and southern boundaries of Orbsen, the venerable name of the lake, through the medium of other baronies.

For some reason which is not apparent, the barony of Ballynahinch with which the text opens is returned in two sections of Part I, two parishes being included in each, the first containing Moyrus (p. 1) and Omey (p. 8) and the second the parishes of Ballynakill (p. 23) and Ballindown (p. 31). It is known from one of the early documents relating to the division of Connacht that Ballynahinch barony contained the "two Connemaras." Hardiman (I.C. p. 92) has noted that for a long period the barony was divided into two half-baronies which were separated by the Owenglin river falling into the harbour of Ardbear. If the purpose of the text was to represent this division, then we should expect to find the alignment of Ballynakill and Omey to the north, and Moyrus and Ballindown in the south. Hardiman, no doubt, had authority to support his statement, but he does not quote it; it is certainly not confirmed by documents reciting the creation of Connacht baronies. In these picturesque and mountainous regions, parishes were of great extent, Moyrus containing over one hundred thousand statute acres, and it is not unlikely that the compilers of the Book of S. & D. followed the order of the parishes as they appeared in the measurers' or other books of the original survey. It is interesting to find the "Twelve Mountains" or "Twelve Pins" of Bunnabeola returned on p. 3 (Part I) with the names of their owners before and after confiscation.

Similarly, the text for the barony of Ross is divided. It first appears (p. 14) between the two sections of Ballynahinch and is resumed (p. 39) immediately after the barony of Arran. Part of historic Cong in Ross appears at p. 20; the remainder was published in the Commission's volume for Mayo (p. 40) in this series.

Hy Many is entered in Part II, though Part I includes a stepping-stone by its inclusion of former O'Kelly territory represented by the barony of Kilconnell. The text provides baronial proximity in its sequence of the northern regions of Ballymoe and Tiaquin, though to a limited extent, for here again division occurs, the latter barony being returned in divided sections at pages 18 and 170; Longford and Leitrim beside, respectively, the Shannon and Lough Derg, are adjoining baronies and happily they appear in this order—as likewise, to the south of the county, do Athenry and Loughrea. Geographically, Dunkellin barony, lying south, is remote from Killian in the east, though in the text they follow on one another; similarly Dunmore barony in the north appears between baronies located in the east and south of the county. Thus while there are examples of proximity of territorial regions in the arrangement of the text, it cannot be said to have been the governing consideration of the compilers.

A preliminary reference also to parishes and indexes may be made here.

In the modern arrangement many parishes extend into two baronies, some into three, and at least one into four. For guidance, a list (Appendix B.) of all such parishes has been compiled, and it is recommended, for reasons to be given later, that this list should always be consulted in addition to the parochial tables of contents preceding each barony. The latter were made for official use and are not part of the original text. A general index (Appendix A) will be found at the end of this introduction.

The textual indexes of lands preceding Parts I and II are based on the distinct pagination of the respective sections. The page at the opening of the text in Part II, though blank in the original, is numbered I.

Unaccountably, the names of the proprietors in 1641 are not forthcoming for the whole barony of Ballymoe, nor for part of Tiaquin, both in Part II. The absence of this important feature is mitigated, however, by the survival in the Carew MSS, of a valuable document,

though some years earlier in date, which is enlightening in this connection. It may be said to constitute a book of the Gaelic territorial distribution of Connacht and Clare in the year 1574 and thus calls for particular notice.

The creation of a barony was an event of the utmost significance and importance. It implied surrender, compromise, and the acceptance for the purpose of an imposed administration of a new topographical nomenclature for the old and living names of divisions and subdivisions of ancient units of Gaelic government; and, much more and much deeper, the required abandonment of Irish ways and customs and the introduction of the feudal system. It took the administrations of successive lord deputies, aided by an avenging sword, to create a Connacht barony.⁸

What has yet, however, to be conclusively determined is whether when the western province was first divided into the counties of Connacht and Roscommon baronial divisions had been created; according to Hardiman names of sheriffs were to be found in records as far back as Henry III (H.G. p. 99). Sir Henry Sydney when reporting to the Privy Council his division of 'Connaught,' 28 April, 1576, does not refer to any pre-existing baronial arrangement.9 It could well be that a document of the year 1574 was enclosed by Sydney in his report; this presents the names of baronies "now appointed" without reference to any such pre-existing divisions. On the contrary, the introductory statement to this division as it affected the proposed county of Galway refers to it as containing the countries of "Clanrickard, Imany by west the Suck, Syllanchy, Jeher Conaght, Clanconway and Cerkomoe." These were to be divided into fifteen baronies but this plan did not materialise until 1585, the year of the Composition. It is this document to which it is desired to call attention and of which only one complete section has to our knowledge been published, but this happily is for the county Galway, and will be found in the first volume of the Journal of the Galway Archaeological and Historical Society, pp. 110-123. The baronies of Clare, Moycullen and Ross were printed by Hardiman (I.C. pp. 25, 44, 148)'

Its importance in relation to the present text, particularly the baronies of Ballymoe and Tiaquin, may be gathered from a brief synopsis. For each proposed barony there is a specification in the first column of the names of the Irish countries of which it was to be formed, the names of the respective chieftains or overlords, the length and breadth of the proposed barony and the number of ploughlands; then follow names of parishes and finally in the third and fourth columns the names of the "Gentlemen" and likewise the names of their castles. It is from this document I have taken particulars which will bridge in some measure, I hope, the gaps for the freeholders in the two baronies specified. 10 Hardiman, it may be added, held this source of exceptional importance: "Much of the topographical information contained in this document could not be procured elsewhere at the present day." With the exception he mentions in his reference to Movcullen, "all the castles are now in ruins." (I.C. p. 252)

Neither Ross nor Clonmacnowen baronies are included in this division for the reason that the former had been allocated to Mayo, and the latter, being then but a subdivision of Moycarn (Roscommon) had not as yet received baronial definition. As we have seen in the Mayo Book of S. & D. (p. xxxiii), Ross was restored to Galway by the lord deputy Fitzwilliam. We get a glimpse of the over-lord of this region, adjoining the western shores

^{8&}quot; The baronies appear to have been formed successively in consequence of the submissions of the Irish chiefs or captains who ruled over them, the territory of each constituting a barony. This may, in some measure, account for the extreme inequality of size between those divisions of subordinate jurisdiction and the manner in which parts of many of them are intermixed among each other." Groves: Census Returns of 1821.

Ocal. Carew State Papers, p. 48.

¹⁰ Carew MSS., vol. 611; Galway Arch. and Hist. Soc. Journal, vol. 1, p. 122. The Baronie of Doughshghty Kelly and Corkomoe (Now Tiaquin) . . . Melaghlen and Tege O Kelly chiefe in the same; Gentlemen and Castles: Melaghlin O'Kelly of Teaqwyn; Conor Mc Wm Mcpson and Shane his brother, Qwarownleane; Hubert Oconchanon, Kiltullagh; Brene Oconchanon, Newtowne; Conogher O Kelly, Newcastle; Melaghlin Mc an Abbe, Fedane; Hugh O Kelly, Mollaghee; MacWalter, Cleghlyn; Hugh McEdmude Reigh, Cladagh; John fitzEdmud, Laghvally; John McEgan, Parke; Thomas fitzJohn, Clonekvile; Oconcanon, Kolowe; Teige Mc Wm O Kelly, Molloghmore; Coll McEdmund, Cloyneoran; Omanyn, Mynlagh; Melaghlen Mc an Abb, Garavale; Dermot Omanyn, Cloyncoryn; Donell O Kelly, Keyle Clogher; Donogh Grany, Kynclohy; Melaghlin McConor, Moynvea; Ullig Lynch, Garrandaragh; Conogher McShean en Asse, Nabarte; Melaghlin mc en Abb, Dangenyerik; Edmud McMelaghlin, Bearnegarik; Edmud McMelaghlin, Ilande. Parishes: Vicars of Moyllagh, Apbert, Clurkene, Kilchosna, Kilcrerin, Killoscobe, Knockmoy, Killowan, Killosallan.

Baronie of Beallamoe conteyning Clanconway . . . MacDavy and Hubert boy McDavy cheife in the same.

Gentlemen and Castles: MacDavy of Beallamoe and of Dunumayne; Hubert boy McDavy of Glynske and of Krega; MacDavy of Liscrisighane and of Cloghane Kellebig and of Kilorvayne; Tibbot Uiligs sons of Castletogher; James Osknegin of Kilveignata and MacKeggen of Cloghtrintynode. Parishes: Vicars of Cloynebuine, Kilcruane, Kilveignate, Boyonaghe, Templetogher, Ballynakille, Donomayne.

of Lough Mask, in a letter to Walsingham in 1585 by John Browne the well-known map-maker: "Since I sent to your Honour the platts [maps or plans] of Athenry and Galway I have bestowed some time to describe the county Mayo. . . . Neither have I been in the barony of Ross. . . . Yet Sir Moro-ne-doe [Sir Murrogh na dtuadh O Flaherty] doth hold it from Mac William and taketh it as part of his county. He, while Sir Nicholas Malby lived, would not come to him nor would suffer no officer to come in his country; but Sir Richard Bingham doth keep another course with him . . ." 11

It is necessary here to correct a statement made by Colonel J. P. Nolan, M.P., who presented to the Galway Archaelogical and Historical Society a copy of the 1574 "Division." In an extremely brief note of introduction he states: "The date of the annexed list is 1574... Hardiman dubs it a 1585 list and refers it to the Titus Manuscripts. I could not discover the list in the Titus Manuscripts, British Museum, but found it in the Carew Mss. of Lambeth Palace. In his Iar-Connaught, Hardiman has published three baronies only ... The supposed 1585 and this 1574 list are identical and are not two independent enumerations." 12

This is incorrect. In the catalogue of Manuscripts in the Cottonian collection, Titus B, XIII p. 555 there is the following entry: "154. A division of the province of Connaught into counties and baronies with notes of castles thereon 1586 (399)." This document, of which the Director of the National Library has kindly provided a photostat, proves conclusively that there were two distinct documents. The descriptions of both are similar save that in the 1586 return only "such special castles as are worth the writing" are described. On collation with the 1574 division it is found that for example the castle of "Carbery McEgan and the Judges of Dunery" were not within this category; nor had the author any time for parishes, none of which are specified. Otherwise in format there is substantial agreement between the two texts. In the left-hand corner of the later text there is this note: "Richard Bingham Chiefe (? Comr. and Govr.) in Conoght (? for whom) this was written."

Hardiman, it is true, gave the wrong reference, but this slip was doubtless due to the identity of the titles of both documents.

It may well be enquired why the Judges of Dun Doighre (now Duniry) should have been eliminated in the Bingham document. The present text is strongly suggestive of the decline in fortune which had befallen the historic residence from whence had come the celebrated Leabhar Breac or Speckled Book of the Mac Egans, now preserved in the R.I.A. O'Donovan records that in his time traces of the ruins of their house, which tradition said was a college, were still pointed out.18 At page 73 (Part II) of the present text, within the barony of Leitrim and parish of Duniry, at the denomination of Tamplebannogh appears the name "Patrick Mc Kegan" recte Mac Egan, as the proprietor in 1641 of 3 ths of a cartron! While there is no reference to a house or college, the adjoining denomination is "Ballineskull," which is rendered Ballyscully in the Index of Townlands! It will be observed that a double confiscation was suffered at Tamplebannogh after 1641 and after 1689. "Donerie" had long been the estate of the earls of Clanrickard; it also adjoins these lands.

Here we may illustrate the importance of the 1574 document where our text is deficient. There, another residence of the Mac Egans is indicated at "Parke" in the barony of Tiaquin, north-east of Tuam; this was also eliminated by Bingham; all our text shows at p. 20 (Part II) is that it was confiscated in the interests of "Connaught purchasers" whose names are specified.

The present text indicates a further Mac Egan estate at p. 283 (Part II) parish of Kilteskill, barony of Loughrea, to which particular attention is called. The entry is "Mellaghlin oge McChosney Mc Brehoone" whose lands are rendered "Ballegnockan." This apparently has been equated in the Index of Townlands as "Ballyknock." I suggest that a transposition of syllables was made here at some time, and that the correct form should be Ballyknockegan. Cosney, as O Donovan shows, was a first name in the Ormond Branch."

In the hope that the whole of the 1574 document may be published, and in the knowledge that land in those days followed the castles—there are approximately 270 returned for Galway county alone—no more need be said by way of recommendation. But it may be noted here that in Clare barony there were 33, in Moycullen 20, and in Ballynahinch 7, the greatest numbers being located

¹¹ Jrnl. Galway A. & H. S. vol. V, p. 147.

¹² Op. cit. vol. 1, p. 109.

¹³ Tribes and Customs of Hy Many, p. 169.

¹¹ Op. cit. p. 168-9.

in the eastern and southern sections of the county. The links with the present text may well therefore be expected to be numerous, and I may mention two before leaving this valuable document. In Ballynahinch "Donell Ecowga" (O Flaherty) "gentleman," is shown as the proprietor of the castle of "Bonowyn" (Bunowen).15 In our present text (p. 31, part I) "Murrogh O Flaherty, esquire, and his mother" appear as the owners with the added information that on this quarter there stood a "Castle, a Church and a little mill." A transplanter from Westmeath became the new proprietor. Though this castle too was eliminated by Bingham, it is the first of the castles to be met in our text. In Movcullen there was another O Flaherty castle which the 1574 document (p. 115) shows to have been held by Rory O Flaherty and whom the editor states was the grandfather of the author of Ogygia. Though also eliminated by Bingham, it is interesting to find this reference (p. 119-Part I) in the Book of S. & D: "Leater and Mallan . . . with divers parcels of arable digged with spades with a little castle in reasonable repair and a new house with stone walls." It was possessed in 1641 by Ervan (? Urumhan) O Flaherty, later becoming the estate of a Galway transplanter, "Stephen Lynch."

A final word concerning the provenance of the 1574 document—I suggest that it is a copy or abstract of the "Books of Division" believed no longer to be extant, kept by Sir Edward Fitton, a former president of Connacht, and referred to in Walsingham's instructions to Malby (I.C. p. 304).

* * *

In the protracted negotiations for the division of the province, "submission" was the obstacle throughout Connacht. There had been Sydney's eloquence, when he thundered to the chieftains that the very root and origin of their ruin was the uncertain grant and unstable possession of their lands, Bingham's cruelty for which he was brought to trial and imprisonment, and lastly Sir John Perrott's benevolence which led to the conclusion of the "Composition of Connaught" in 1585 (I.C. p. 299). The skilful manner in which the baronies were defined in the Indentures, which read more like treaties than deeds, is reflected in the association of overlords with freeholders,

and both as parties, with Church and State, signifying a unifying agreement and recognition as to their respective landed interests, the "consideration," for the promises made by the State, being the abolition "of all Irish authorities, jurisdictions and customs." The baronies were defined thus:

The territory of the O Flaherties called Ireconoght is divided into four baronies, Moycullen, Ballynahinch, Ross, and Aran " (C.C. p.54).

The territory of Imany called O Kellyes country is divided into five principal baronies. Athlone (Co. Roscommon), Kilconnell, Tiaquin, Kilian and Moycarn (Co. Galway and Roscommon).

The territory of Clanrickard is divided into six principal baronies, Loughrea, Kiltartan, Clare, Dunkellin, Athenry and Leitrim.

And so on for the rest of the county, the particulars being given in the Commission's volume.

These "Indentures" prepared the way for the titles—unenrolled, it has been said, at the instance of Sir Charles Coote—of most of the persons returned in the '1641' column of the Book of S. & D., and which may be consulted in the Calendar of Patent Rolls, James I. They have therefore an important bearing on the present text not only in regard to their definition of its baronies, but, negatively, in respect of lands which such documents did not include. These matters call for a brief notice here.

Before the Composition could become effective, Connacht had first to be pacified. It was followed by a rebellion and it has only to be stated that, while there were many O Flaherties parties to their particular Indenture, not one of them executed it save Sir Morrogh (C.C. p. 54). Later, Sir Morrogh himself joined in the rebellion and having suffered great losses, surrendered; he was pardoned on his promise to make peace—which he did. For his action in this he received a prodigious grant of lands throughout the new baronies representing Iar-Connacht. It is dated 12 January, 1587-8; (Elizabethan Fiants, 5121). "This was an extensive grant or in the language of the day 'a sweeping one' for Sir Morrogh had no territorial rights whatever beyond his paternal inheritance of Gnomore. But such grants were common in Ireland. Many extraordinary incidents of the kind are recorded particularly in the 16th and 17th centuries." (I.C. p. 395).

It may be recalled that in the 'Indenture of Ireconnaught' the prospective grantees of the Crown were to hold their lands by knight's service of the Queen's castle of Arkyne (Aircin) in the great island of Arran. Here in 1565 the O'Flaherties had supplanted the O'Briens who had for

¹⁵ Jrnl. Galway A. & H. S., p. 116.

many centuries possessed the isles. Before this, however, from about 1561, the Elizabethan Fiants show that the Crown was tip-toeing into Arran with either leases of land of ruined churches or to enable the wardens of Galway to send godly ministers to preach the Gospel. Some years after the Composition the isles were given to John Rawson, who in an enrolled instrument dated 5th June, 1594, is called "an industrious discoverer of lands for the Queen." (I.C. p. 78). This Rawson, whom the Fiants indicate to have been a soldier, was joined with one Henry Deane, gentleman, in a twenty-one years lease, 16 February, 1504, of numerous lands in Galway and other counties; the lands so leased are described as those "of traitors, of persons attainted or slain in rebellion" and of lands of religious houses such as Annaghdown abbey in the barony of Moycullen. It is added: "All the premises were concealed and detained from the Oueen's hands until by the industry and at the cost of the lessees they were found to belong to her" (Eliz. Fiants, 5865).

Such sources should therefore be collated and it may be noted that while the foregoing Fiant refers to abbey lands in Moycullen barony, the present text at Clare barony (pp. 180-9) sets out numerous lands described as "Revenues of the Abbey of Annaghdowne." The links between the present text and the discoveries of concealed lands not included in the Indentures of Composition should provide material for an interesting thesis.

* * *

It is an unusual experience to find in the Books of S. & D. the same parish returned in two different counties, and in two different baronies, derived from different sources at different periods. The text provides an example of this, but first, regard must be had to the boundaries of Galway county which were defined in 1607, over twenty vears after the Composition. Of the Inquisition an abstract is printed (H.G. p. 99) from which are learned the reasons for including the barony of Ross within the Galway county boundaries. At the original shiring. Ross had been included in Mayo, but upon consideration that the territory was subject "to the cutting and spending of the O Flaherties upon whom the Joyes (who inhabited the barony) depended " and to the fact that it was some times doubly charged as part of either county, it was united and joined to Galway. In parenthesis a considerable part of Ross barony was re-transferred to Mayo under the Local Government Act of 1898. (For further transfers and changes in Galway boundaries see my note at end of Appendix B.) It is at the end of the Inquisition and at the end of the meare of the county the dualistic parish is included: "and so reteyneing the stream, it goeth under the middle arche of the middle bridge of Ballinasloe, and from thence with the course of the stream it falleth into the Sheanon, and going out of the same into the river of Brossnagh (there are two Brossnaghs, thro which meareth Sir John McCoghlans country, on that side from the barony of Longford, and the other which falleth between Ormond and the south side of the barony of Longford into the Sheanon) and so from the Brossnagh of Macoglan's country to Bungowlane, and so to Meanaghbegg where wee began." And so defined, the bounds of Galway county extended east of the Shannon including the parish of Lusmagh later to be assigned to the barony of Garrycastle, King's county (Offaly). Here the inquisitors were adhering to the traditional boundaries of the territory of a former ruling family—the O'Maddens of Siol Anmachadha (Silanchia), equated with the barony of Longford, which appears at p. 26 (Part II) of the present text. This explains the inclusion at pp. 58-61 of the parish of Lusmagh, derived from the Strafford Survey. Since the same parish is included in the Book of S. & D. for King's county (Offaly) derived from the Civil Survey of 1654-56, material for collation is available.

The inquisition of 1607 did not pass unchallenged in regard to lands which the earl of Thomond claimed as belonging to Clare county. These were "Ballynrowand. Kilbratry and Ballyshannoyhe" which will be found specified here at pp. 101, 103 and 104 (Part II) in the barony of Leitrim. The inquisitors, however, were adamant, maintaining "that being beyond the memory of man, these lands were held by the earls of Clanrickarde. and by them set for rent to the Clanshides, a sept of the MacNamaras who upon discontent, came thither to dwell." In this last connection reference should be made to p. 105 (Part II.) of the present text where Donnell McConMara is returned as joint owner with Redmond Bourke of lands which it will be noted were "past in the county of Clare," by a different name, after the Restoration, to the Earl of Ossory. Close to this entry is that of the name of Shane McMickenn and on p. 97 "Clan Mc Shaene proprietor" is shown in respect of a great mountain.

Hubbert Mc Shane Bourke appears in the vicinity (p. 100 Part II). Other areas in controversy as to county location are indicated by the present text, as for example, at p. 62 (Part I).

* * :

Lusmagh, in the barony of Longford (p. 26, Part II) leads to earlier documents closely relevant to the present text in relation to the territory of Hy Many, published by the Commission. First it may be recalled that this barony was accorded a distinct Indenture at the time of the Composition; it differed from other indentures in so far as while it specified the alias "Shellminghy" (Sylanchia) for Longford barony, the usual family or personal ascription is wanting in the body of the Indenture, viz., "O Madden's country," though the deed is so captioned. The first region there mentioned is Lusmagh. It has been considered that it was at this time, 1585, that what had survived (after the de Burgo acquisitions) of the ancient Hy Many had suffered a further reduction and limitation. 16 The references, however, to 'Omany' and 'Lusmach' in numerous Ormond deeds, printed in the first volume of the series published by the Irish Manuscripts Commission and edited by the late Professor Edmund Curtis, justify reconsideration of the matter. At the deed No. 259 Curtis gives this note: "In 1253 Sir Richard de Rupella had a grant of Omany or Hy Many, namely O'Kelly's country, one of the "Five Cantreds" of the King reserved by Henry III when the remaining twenty-five were given to Richard de Burgo. It consisted of something more than the baronies of Kilconnell and Clonmacnowen, county Galway and Movcarn, county Roscommon." This reference is given in respect of a deed dated between (1281-1285) and by which Philip de Rupella granted to Sir Theobald le Botiller and his heirs for ever "the cantred of Omany in Connacht"; Lusmagh, as a distinct entity, was also included, but what particular regions 'Omany' of this deed represented are not specified unless Curtis assumed they were the same as specified in his note. The document No. 420, dated April 7, 1308, to which particular attention is called is an "Indenture of military retainer and payment therefor made between Edmund le Botiller and Sir William son of William de Burgo." It contains this clause: "And it is agreed that Sir William shall assure to O'Madechan (O'Madden) his lease of the land of Lusmauth which he had from the same Edmund, unless by law or right he shall be expelled from the lease so granted to him, either by Sir Edmund or Sir William. This suggests an encroachment on what was left of Hy Many long before 1585 and representing approximately nine thousand statute acres. It also raises the question of further leases to O'Madden west of the Shannon, and may explain the reason for a separate Indenture of the barony of Longford and its exclusion from that of Hy Many. In fairness to O'Donovan, who thought the disjointing had taken place in 1585, it need scarcely be recalled that the Ormond deeds were not available to him in the convenient form the Commission has presented them to students of to-day. In his Tribes and Customs he has provided the ancient boundaries with a map.

* *

The view expressed in one or other of my introductions to the Civil Survey (1654-56) that parishes were then utilized documentarily as civil units for the first time must be reviewed in the light of the Strafford documentations; a reservation may then have been made as regards Connacht and Clare, however true it was regarding the rest of the country. Indeed the employment of the parish would seem to have entered the official mind much earlier still and of which we have evidence in the 1574 document of 'division' to which reference has already been made. Collation with that document has shown that in some instances there is close agreement between it and the present text, but in others considerable disparity. For example, seven of the nine parishes of Ballymoe barony of the Book of S. & D. are returned in the 1574 list; one of the two missing, Dunmore, is however, returned in the adjoining barony of the same name; the other, Drumatemple, may have been returned in the adjoining county of Roscommon for which the text is not at the moment available. In Clare barony, however, there is considerable difference, only a third of the parishes set out in the Book of S. & D. being returned.

A feature of the parochial specifications of the present text is the "controversies" which are recorded in regard to the location of lands. The three parishes of Lackagh, Kilmoylan, and Annaghdown, for example, "made claim" to lands returned at p. 168 (Part I). In the same barony Clare, at p. 171 there is half a parish left, as it were, in

¹⁶ O'Donovan, Tribes and Customs, cited p. 17.

the air: "Grange 6 Quarters being abbey lands of the abbey of Knockmoy. These 6 quarters are counted half a parish by itself." The name 'Grange' is significant of Cistercian interests, and we leave it at that. Other instances illustrative of the text may be noticed. At p. 63 (Part II) parish of Tynagh, Longford barony, there is this note: "Clonepreisk and Gortenery being of the parish of Dunery and measured in this book"—presumably that of the measurer for the parish of Tynagh. These lands form the modern part parish of Duniry in Longford barony, the remainder of the parish being in that of Leitrim, but the introductory list of parishes, provided by the text, to Longford barony, makes no reference to any part of the parish of Duniry being contained in the barony.

It will be observed in the text for Dunkellin barony (p. 108, Part II) that numerous lands are reported to belong not only to other parishes, but to other baronies, notably to Loughrea, Kiltartan and Athenry; these are adjoining baronies on the east and south of Dunkellin whose barony limits may not have been too clearly defined or understood. For example, at p. 135, Part II, parish of Kilchreest, Dunkellin, there is this reference: "Ballingarry 2 quarters, vizt. Cloghmoyle 1 quarter, and Gortroe 1 quarter—one of these quarters is in the parish of Kilconwickny in the half barony of Loughreagh." Ballingarry is included in the modern parish of Kilconickny, barony of Loughrea; reference to a map will show that Kilchreest was a border-line parish.

There are, however, instances where no such guidance is afforded, or if it is, to a very limited extent. In the Index of Townlands the parish of Killererin is shown to extend into four baronies—Ballymoe, Clare, Dunmore and Tiaquin. This parish (Killereran in the text) appears at p. 121 (Part I), barony of Clare, and save for one reference would appear to have then been regarded as wholly within that barony; at "Dangenoghter" (p. 127) there is this note: "Controversie cast up in Longford plot in the parish of Moylay." Quaere Moylough. Dangan Oughter is the name of a modern townland in the parish of Killererin, barony of Tiaquin.

These references or annotations are so numerous that a list of the modern parishes situated in two or more baronies has been compiled and is appended to this introductory matter; this should afford a guide to baronies of the text in which constituents of parishes may be found, though not distinguished by a relevant caption—Appendix B. A consolidated alphabetical index of the clearly specified parishes is also added—Appendix A.

Some other items of parochial interest, illustrative of the text, may be noticed very briefly. On p. 29 of Ballynahinch barony: "A parcel of Glebeland whereon standeth the ruinous parish church of Ballinekille"; Kiltartan barony p. 59, at the lands of Beagh, "All good arable containing the parish church"; Kilconnell barony, p. 223, "Fohinagh . . . whereof stands the parish church." Erasmus Spillman (? Spelman) was the proprietor after the Restoration-all the foregoing are in Part I. In Part II, p. 253, parish of Athenry, "Carroward: Church land whereof the 2 churches stand"; p. 240. Kilrekill parish-"Coolcorchie of the parish of the Abby of Gormagan." Returning to Part I, there is a reference on p. 187 to "the ruinous walls of a little old chapel" at Caroontemple, in the parish of Annaghdown, and also at p. 191 to "the ruinous walls of a decayed chapel within which some burials have been lately made" and which stood on a small parcel of glebe.

All the properties where the foregoing were located were in lay hands in 1641 and later.

* * *

The last of the territorial units calling for reference is the "Denomination" or townland. It is at this unit will be learned that the text commands or invites a wider audience than that composed of historians, genealogists or philologists. The very land itself is here, and what is said of each of the thousands of denominations should prove as informative and interesting to the agricultural scientist and the expert in afforestation as to the intelligent farmer who may find confirmation of age-long tradition in his family. Such descriptions, not unfamiliar in Part I, as "all rocky stony pasture and arable in some places intermixt, & whereof is stones and rocks merely unprofitable, 2 may be allowed profitable " or land for "the most part bush and good shrubby pasture" to "good arable land" and land "good for pasturable sheep," with the striking sub-divisions segregating the unprofitable from the profitable, all recall the similar features presented in the volumes of the Civil Survey of 1654-56 for other counties. The record of the existing woods-the "great woods" the "tall woods" the "oak woods" is valuable. and their description will be found in many baronies.¹⁷ In view of the order given some years later by the Commonwealth government in 1656, to stop the "disposure" of wood for making of pipe-staves, barrel-staves and hogshead-staves, one reason for the desire to acquire land in Galway is explained.¹⁸ Likewise mills are reported in both parts of the text and a tucking-mill in Clare barony.¹⁹ Unexpected observations, too, will be met and in the descriptions of the mountains it is observed in one instance that it was "without any dwelling."

It is at this unit, too, we find the old land-measures—the quarter and the cartron. As regards trines, this ancient land-measure enters into numerous place-names in the baronies of Moycullen and Clare (Part I) and in the baronies of Ballymoe, Dunkellin and Tiaquin (Part II). This land-measure—instances of its equation will be found in the Mayo Book of S. & D.—does not appear in either Reeves, or in Larcom's Carew Ms. 20 The latter states: "In Connoght all land-measures are called quarters and cartrons, a quarter containing 4 cartrons, every cartron 30 acres," Reeves wrote that in Connacht "the prevailing distribution was into townlands of vague import; quarters the fourth part of the former, cartron the fourth of a quarter . . ."

While the lands in the present text are expressed in both quarters and cartrons, the admeasured acreages vary so frequently as to render equations impossible. Knox gives this explanation: "The quarter of 120 acres was at this time (Composition of Connacht, 1585) an uncertain quantity, a measure of value, not of actual acreage. Estates or denominations of land were estimated as containing so many quarters, meaning that their arable and pasture were equal in value to so many quarters of 120 acres of standard land." 21 There is indeed an example in the present text where the land was "esteemed to be a quarter." It may also be noted that at the time of the Composition it was recommended in regard to the assessment of rent that in particular instances 4 quarters should be treated as one quarter of 120 acres owing to the poverty of the country.

O'Donovan points out "that there are few if any townlands now so extensive as the ancient Irish bally-betaghs, thirty of which made a triocha chead, or 120 quarters, and that the denominations of land in modern times called townlands are generally quarters of the ancient ballybetaghs." ²² On the basis of four quarters comprising a ballybetagh, as here indicated, the present text describes some denominations as consisting of "4 Quarters," as for example, "Poblemunterfahy" at p. 284 (Part II). Through the technique of superimposition some Galway ballybetaghs should be capable of determination.

In his notice of ancient Irish townlands, written for Sir William Petty's Atlas, the Rev. John Keogh, author of the Irish Herbal, having admitted his inability to provide an acreable equation for the quarter continues: "I have also busied myself... to enquire what town or general denomination each quarter belonged to... but there in I could not meet with satisfaction, it being a thing forfotten since the days of yore..." 22

The memory was better in Galway, as evidenced by the present text. In Clare barony (Part I, pp. 122-130) numerous denominations of one quarter each are recorded as "belonging to" either the "Town of Ballenderge," the "Town of Dangen" or the "Town of Ballenagh." Thus remnants of ancient territorial distribution have been preserved in this Book of S. & D.

* *

Though not in the same category of territorial distribution, lands belonging to abbeys constitute another striking feature of the townland unit. In Clare barony, for example, will be found specified the respective individual denominations recited as the former possessions of the following abbeys, thus named: Trinity (Tuam), Knockmoy, Kilnamannagh, Clare and Annaghdown; at the last named, which we have already indicated in another connection, the lands are described "as parcels of the revenue of the Abbathy." An abbey of St. Francis comes into view at "Ilandbraher at the mouth of the Lough"—Corrib (p. 108), while a possession of Cong—"Islandacrunny" emerges in Ballynahinch (p. 30). It will be found, however, that frequently a denomination is simply

¹⁷ See pp. (of text) 64, 65, 78 (Part I) and 84, 85, 89, 161, 185, 210, 243-4 (Part II).

¹⁸ Dunlop: op. cit., Doc. 785, vol. II.

See pp. (of text) 119, 162, 170, 192, 195 (Part I) and 27, 87, 88 (Part II).
 Proc. R. I. A., vol. VII, pt. XIV, p. 47 and Report, Board of Works (1847).

²¹ Knox: History of Mayo, p. 319.

¹² The Gen. Tr. and Customs Hy-Fiachrach: p. 453.

¹³ Printed by O'Donovan, op. cit., p. 453.

described as "Abbeyland" without ascription to any particular religious house. Thus while in Dunmore barony, the abbey of that name is given (p. 213, Part II) in respect of certain possessions, there are numerous "Abbey Lands" just described as such, without allocation to previous ownership. The text, on the whole, therefore, should be found helpful in determining the estates of religious houses.

In this connection material which is available for collation with our text will be found in the Calendar of Patent Rolls, James I. For another important reason it is necessary to refer to the grant there printed, to Richard earl of Clanrickard in 1610. At p. 178 begins a list of lands of former specified religious houses, thirteen in all. For the most part, the houses are described in the patent, each being introduced either as "the late priory," "monastery" or "friary." Some are more definitely particularized as "the monastery of St. John the Baptist in Tuam," the "abbey of St. Francis in Portumna," the "Carmelite friary of Balliloghreagh".

First it may be noted that the volume of Extents of Irish Monastic Possessions, 1540-41, published by the Manuscripts Commission, does not include Galway, and consequently the description of the premises conveyed to the earl of Clanrickarde is of importance. We quote two examples:

"The late monastery or friary of Balleclare, with the site, church, and church-yard, 6 cottages and gardens, 24 acres arrable, common of pasture for 24 cows on the commons yearly, and a waste water-mill in Ballenclare; rent £1:5:4." One other illustration of the details: "The Carmelite friary of Balliloghreogh with the site, church, church-yard, 7 cottages, 3 gardens and 5 acres arable in Loghreogh—a chief rent of 12 pence out of a house in the tenure of Thomas Colman, out of James Font's house, 2 shillings out of another house of Thomas Colman, 12 pence."

Unfortunately, there is no introduction to the Calendar of Patent Rolls, James I—one could still be written by way of postcript—or we might have learned the particular source from which the foregoing details were derived. Elsewhere in the patent the earl is given all advowsons and rights of patronage of all rectories, vicarages, chapels and prebends in the territories of Clanrickard and Dunkellin "which had belonged to King Henry VIII or were in the King's gift"; he was also granted a rent

of 13/4 out of every quarter of land in Dunkellin "excepting those quarters reserved to Queen Elizabeth and the lords spiritual by the Composition." Obviously the patent was framed in the light of the records of the Religious Revolution, and of the Composition of 1585, and I suggest that the particulars of which two examples have been quoted are reproductions of the monastic "extents" or other inquisitions taken at the time. The similarity in the descriptions of the possessions to those of the monastic "extents," printed in the Commission's volume, suggest this source, and that the position is retrospective as to the premises at the date of the patent.

* * *

The territorial units of this Book of S. & D. having thus been very briefly noticed, we may, before passing to the final phases, glance at the inter-racial progress and recession over the centuries so concisely reported by a Vice-President of Connacht, Sir Oliver St. John in his description of the province in 1614.24 Between 1216 and 1272 had been conquered, he tells us, the O'Heynes, and the O'Shaughnessys towards Thomond, the O'Kellies, O'Maddens and O'Connors towards the east, and some places as far and beyond the river of Suck. "From thence they carried [John and Richard de Burgo] their conquest onward . . . leaving on their left hand the O'Flaherties, the O'Mayles and the Joyes by reason of the strength and desertness of their countries. All this conquested land Richard de Burgo held as a sovereign lordship. allotting great portions of land to those that assisted him in his conquest which ever since have continued in their posterity. . . . The residue he retained to himself." Having described the O'Connors, the O'Connor Dun, and O'Connor Roe, as "ancient English lords," who had preserved for themselves the residue of Connacht, he proceeds to review, or rather to point out, the existing conditions of various families: "The O'Heynes were almost utterly banished; the O'Shaughnessys remain a rich and able family; the O'Maddens retain a vast country near the Shannon called Syllanchie, where they continue but a weak and poor fanily; the O'Kellies retained a large country called Imanny from within 15 miles of Galway to the Shannon and still possess the most part of it; the O'Flaherties retained the country

²⁴ Cal. Carew MSS. (1603-24), p. 292.

of Eyre Connaught west from Galway along the bay of Galway to the sea." The significance of this description is indicated by the introduction of the naval advantages of Galway bay and the naming of the many fords of the Shannon "needful to be known in times of trouble and rebellion"—calamities indeed which were not so many years ahead.

* * *

The introduction (pp. v-xxxii), which is a reprint of that appearing in the first volume of this series, explains the origin and purpose of the Books of S. & D. as a whole; it summarizes the legislation authorizing their compilation and indicates the various sources from which the texts were derived. For most counties these consisted of the Civil and Down Surveys plus the instruments of title of the grantees coming in under or confirmed by the Acts of Settlement and Explanation, the enactments of William III and Anne. The distribution or right-hand side of the text includes the names of persons or institutions representative of this legislation who may be classified broadly in the present text as confirmed Commonwealth proprietors, persons restored, transplanters, "Connaught purchasers," discoverers, grantees of the Crown, notably the Duke of York, and purchasers from the Trustees of Forfeited estates 1703.

It need scarcely be recalled that Connacht and Clare had been disjointed from the rest of the country as reserved areas by Commonwealth laws. The well-known Act of August, 1652, began by excepting from pardon for either life or estate prominent persons who had proved disagreeable to the existing government. The Galway offenders were Ulick Bourke, earl of Clanrickarde, [Francis] Bermingham, baron of Athenry, Geoffrey Brown, and Patrick Darcy—these two well-known lawyers—Anthony Brabazon of Ballinasloe, Murrogh ne Mart O'Flaherty Redmond Bourk of Kilcernan, and Thomas Bourk of Anbally.

Many interesting documents and letters concerning the foregoing will be found in the Cal. of MSS., Ormonde New Series, vol. I. (1902). Clanrickarde, whose father had been created baron of Imany by Charles I, had acted as lord lieutenant of Ireland since 1650; like Ormond he, too, left the country, receiving a pass for this purpose in 1652.

Arrangements for the transplantation project occupied the next few years. Order followed upon order appointing commissioners and setting up courts for the hearing of claims and deciding qualifications. Those having right to favour and mercy were to transport themselves into Connacht and Clare before the 1st May, 1654. It was provided that proprietors of lands within that province and county should have due recompense in other lands. within these parts, for the value of lands assigned out of their estates to transplanters. 25 Interrogatories for the examination of witnesses regarding the conduct of landowners during the war were provided.26 Sir Charles Coote's offer to prove delinquency against "most of the persons" who had any considerable estates in Connacht was accepted.27 To guide the commissioners at Loughrea an abstract of surveys was delivered to them. 28 The Lord President of Connacht, Sir Charles Coote, demanded in 1657 that the original Strafford survey should be sent to enable him to "pass a patent" of lands which he had bought from transplanters; 29 he was no doubt among the first of the "Connaught Purchasers."

The accommodation of transplanters from other provinces and counties was on a baronial basis. With the exception of Aran, all the Galway baronies were assigned in 1656 for the reception of "inhabitants" from other places. For "inhabitants" of Ulster, exclusive of those from Down and Antrim, the baronies of Tiaquin, Moycullen, Ross and Ballynahinch were provided, exclusive of what was reserved by the line of the sea; to the "inhabitants" of Cork and Wexford fell the baronies of Clare, Dunkellin and Kiltartan, the line of the sea being again reserved; to those of Kilkenny, Westmeath, Longford, King's county and Tipperary was allotted the barony of Ballymoe; for the "inhabitants" of Carlow, Waterford and Limerick was provided the baronies of Loughrea, Leitrim, Dunmore, Kilconnell and Athenry; finally those of Louth and Wicklow were assigned the baronies of Killian, Clonmacnowen and Longford, excepting and reserving what was "in the line." 30

²⁵ Gardiner : Eng. Hist. Review (Octr. 1899).

²⁶ Prendergast: King's Inns Colln., Vol. I, p. 698.

²⁷ Idem, p. 3

²⁸ Dunlop: op. cit. Doc. 446.

²⁹ Prendergast: Supra, vol. II, p. 421.

³⁰ Dunlop: op. cit., Doc. 786.

Hence in our present text, on the distribution side, will be found such names as Geoghegan, Wall, Bellew, Power, Netterville and so on.

The importance of the creation of baronies and the uses to which they could be applied, is thus exemplified; this is an outstanding item in their history.

It was to the "Council for the Affairs of Ireland" that the foregoing division was addressed, 12 February 1656, by its authors: Hardress Waller, Charles Coote, Robert King, William Jephson and Hierome Sankey who may be described, for the sake of brevity, as the "Concentration commissioners." ³¹ They also then announced that the county of Sligo, part of the county of Mayo, the county of Leitrim and all lands within three miles of the sea and the Shannon had been reserved for disposal otherwise. The immediate distinguished prospective recipients of lands adjoining the two latter were Lord Henry Cromwell, Sir Charles Coote and "Doctor Seele for Dublin College."

To the reservations should be added so far as persons from beyond the Shannon were concerned, the considerable acreages decreed to the Galway landowners who had also become "transplanters," as likewise those of other counties within the ringed region. A well-known summary of their decrees is published in H. M. C. Reports, Ormonde MSS. vol. II, pp. 114-76 (1899) under the title "An Accompt of Lands set out to the Transplanted Irish in Connaught." It is a certified document at the hands of Thomas Eliot, Deputy-Surveyor-General, and includes the statement that upon search of the "Books of final settlements" it had been found that the lands set to the transplanted Irish in Connacht contained 717,000 Irish acres of 1,161,544 English acres. The acres decreed to transplanters within Connacht and Clare are included in this, a circumstance which historical statisticians should note. In this "Account" the county of origin, if not a fuller address, usually follows the name of the transplanter; three other items are furnished: "Date of decree: date of Final Settlement and the number of Acres decreed"; the years are 1656 and 1657.

The alphabetical arrangement of this return permits convenient perception as to how the Galway land-owners fared. Taking "B," some 366 decrees were issued to persons whose names began with this letter; of these 155 were in favour of Galway persons, and of this number

107 were in the names of Bourke and Burke. Thus, under this one letter alone, over 42% of the decrees were in favour of Galway claimants.

Furthermore, it was something more than cartrons or half-cartrons some of them obtained, thus Sir Ulick Bourke of Glinsk was decreed 3,630 acres, Sir Richard Blake 8,919 acres, Sir Thomas Blake 5,967 acres, Dominick Bodkin, 2093 acres. Elsewhere in this document Sir Dermod O'Shaughnessy is shown to have received 2871 acres, Roger O'Flaherty 1038 and John Lynch FitzJeffrey 2,491 acres.

Numerous decrees to Darcys included one of 3,291 acres to James Darcy of Kiltullagh and another to Patrick Darcy of the same place. The latter was presumably the distinguished advocate and the seventh son of James [Riveagh] Darcy, a former chief magistrate of Galway who died in 1603; his son James, also a barrister-at-law, settled the family estate on his first cousin James Darcy of "Killtolla" (I.C. p. 11). Patrick Darcy was not only Ormond's family lawyer, but also adviser to Ormonde's secretary, afterwards Sir George Lane, later Secretary at War, Clerk to the Star Chamber and Keeper of the Records in Bermingham Tower. One of Patrick Darcy's last contributions to government, before the arrival of Cromwell, was his recommendation to Lane of persons to whom should be granted the exercise of martial law: Lord Clanrickarde, Sir Roger O'Shaughnessy, Sir Ulick Burke and Sir Richard Blake. 32

The name Darcy, it may be added, is also rendered in the present text Dorcy, Dorsey and Dorssey; it will be found under these forms in the barony of Clare (p. 133 and 144, Part I). In his *Irish Families* (p. 111) Dr. Edward McLysaght states: "It has been proved by O'Donovan that the Darcys who became one of the Tribes of Galway were of true Gaelic stock, being descended from the O'Dorceys of Partry, co. Mayo." MacLysaght adds that the name was a corruption of the Gaelic O Dorchaidhe, first anglicised O'Dorsey.

A denomination of Kiltullagh "called Garriduffe" appears at p. 234 (Part II) barony of Athenry; this place was in the possession of "Donnell McSwinie" as at 1641, but James Darcy appears as the owner post 1660.

An interesting feature of the "Accompt" referred to, suggestive of the vicissitudes of wars and of mortgagors

³¹ Idem, Doc. 786.

³² Cal. MSS., Ormonde, N.S. vol. I, p. 127.

and mortgagees, is the number of Galway persons described as "merchants" to whom lands were decreed, connoting, of course, that all of them were already estated people. In this category Alderman Bodkin had two decrees for nearly 3,000 acres; likewise John French Fitz Stephen obtained 2,209 acres. Alderman and burgesses of the Corporation likewise obtained considerable acreages—Alderman Edmond Kirwan 3,544, and Alderman James Reagh Darcy, 2157.

It would seem indeed that representatives of most Galway families had assembled in Loughrea and Athlone in those far-off days—O'Heynes, McEgans, O'Kellys, O'Lees and MacSweeneys, but for the most part the areas decreed to them were small and in one instance as low as 4 acres.

The names of the lands so decreed were not specified in the "Accompt" nor indeed the baronies in which they were located. These particulars are, however, available from another source, namely a set of Distribution books, bearing the endorsement "Strafford Survey" in the Headfort collection, now in the P.R.O., Dublin. These books, which also relate to the counties Clare, Roscommon and Mayo, have already been extensively noticed in the first two volumes of this series; in format they are similar to the present text, except in respect of one feature of much interest. This is headed "To whom set out by final settlement." Collation of the names returned in this column with those of the "Accompt" prominently, if nor originally, established that such names were those of the transplanters to whom lands had been set out, in "final settlement" by the Loughrea commissioners on the basis of the decrees of the Court of Athlone.

In some respects these Headfort books are incomplete and, in other, represent a mere abstract; the comprehensive descriptions, for example, given by the present text in regard to each denomination of land are wanting, the mere names of the townlands being specified. This uncertified compilation it is believed was at the hands of Thomas Taylor, ancestor of the Lords Headfort, who, it will be recalled, composed by the direction of the Earl of Essex the set now in the R.I.A. for the remaining twenty-eight counties. Authority for the compilation has not been found though it was comprehended by the Essex direction. We owe this set, it is thought, to the zeal of Thomas Taylor in the discovery of concealed lands, and it is not unlikely that his Transplanters' column

was designed for the purpose of collation with the Restoration distribution.

Patient research should be illuminating as to what actually transpired in Galway county at the time. It will be recalled that in the baronial allotments no provision was made for the Connacht landowners. Were the landowners who had obtained decrees allowed to remain on their own estates or were they removed to other baronies or parishes? Instances we have examined show that some of them retained considerable portions of their estates, Sir Richard Blake, for example, and likewise James Darcy. Decrees in such instances revive the memory of the Elizabethan "Pardons" which did not necessarily imply that the recipient had been judged guilty of crime, but which had an indemnifying effect after a period of upheaval. But there are so many of these cases lending themselves to interesting investigation that we are apt to lose sight of the fate of the real transplanter who had to travel many miles to cross the Galway

By way of contrast the particulars given in the Headfort books in respect of transplanters from beyond the Shannon may briefly be noticed. Here, the names representative of one of the other provinces, or counties, is usually fairly obvious. For example, Edmond Fitzgerald is shown to have been decreed in 1656 lands of "Murtagh ne Mart O'Flahertie" and of "Dermod Mc Owen Mc Dermod O'Flaherty" in the parish of Moyrus, Ballynahinch, This was Edmond Fitzgerald of Ballymallow (Ballymaloe) of Imokilly, co. Cork, who had been given 1500 acres. His name does not appear in the present text by virtue of the fact that he was one of the persons whom a section of the Restoration Act of Settlement directed to be restored, withour further proof, to his Cork estate. He was succeeded in his temporary Galway property by Sir Thomas Meredith and "Dublin College." But the framers of the section, in this instance, had not reckoned with discoverers who had provided a dramatic sequel while this transplanter was in Galway. They had found a flaw in Fitzgerald's title which achieved the distinction of receiving recognition in a section (133) of the Act of Explanation: "And whereas the right reverend father in God, Edward lord bishop of Cork, Cloyne and Ross, and Sir William Flower, knight, have been at great pains and charges in discovering of his Majestie's title to the premises, as well precedent to the forfeiture by the late rebellion as by reason and upon the account of the said rebellion. . . ." The clause then directed the issue to these gentlemen of a lease for 31 years "saving to Edmund Fitzgerald all such right and title as he had to his estate on the 21st October, 1641."

An item of outstanding interest must conclude our references to the historic entries in the Headfort book for Galway; it is the specification of the lands decreed to the Lieutenant and Governor-General of Ireland, Henry Cromwell. Though not mentioned in the "Accompt," as one would scarcely expect to find him, nevertheless Henry Cromwell's decree is set out in the column of "Final Settlements" for transplanters under the year 1656. The estate given to him was so far as Galway was concerned, located in Longford barony and comprehended numerous lands in the following parishes: Tiranascragh, Lickmolassy, Meelick and Clonfert, Excluding unprofitable land, the area granted amounted to 4,864 acres. The confiscated estates involved included properties of the O'Maddens, O'Horans, Coghlans and of the Earl of Clanrickarde. Henry Cromwell had likewise set out to him for his own and his father's arrears, 8,000 acres in Meath and a like quantity around Nenagh, Co. Tipperary. Elaborate arrangements were made at the Restoration for the protection of this estate and included a provision (sec. 224) in the Act of Settlement whereby all these lands were settled on several persons, namely Sir William Russell, Dr. Jonathan Goddard, a physician to the Cromwell family, and John Russell. Annexed to Cromwell's petition to the King, prefaced by his acquiescence in the Restoration, was a certificate that the lands he possessed in Ireland were in satisfaction of £12,000 in debentures.32 Henry Cromwell had not been treated as a regicide; he had close friends in Ormonde and, in, above all other supporters, Sir William Petty. Lord Lansdowne, whose books are models of frankness, relates in his Southwell Letters (p. 329) that Petty had been early connected with Henry Cromwell as his physician and "later on he was instrumental in preserving for Cromwell's family the lands which they had obtained in Ireland. There is amongst the manuscripts [at Bowood] a power of attorney given by Cromwell to Petty in 1661." Though offered Portumna house and park until his death, Henry Cromwell this declined "in deference to Lord Clanrickarde's better

Apart, thus, from his personal association with Galway, Lord Henry Cromwell will always be remembered, notably by educationists, for the historic exemption, during his regime at Dublin Castle, of certain persons from transplantation to Connacht: "Order concerning Popish Schoolmasters to be transplanted into Connaught. The Council take into consideration that such persons corrupt the youth of this nation with popish principles. Such Schoolmasters are to be secured, and put on board of such ship as is bound for the islands of Barbadoes." ¹⁶

* * *

The sale of lands decreed to "Connaught Purchasers" is the subject of section 50 of the Act of Settlement. This directs that the lands so purchased by persons known as "Connaught Purchasers" whose names are specified should be confirmed unto them, their heirs and assigns. Many of these names appear frequently in the present text and are given here by way of explanation of their presence: Charles (Coote) earl of Mountrath-provostmarshall of Connacht and former chief commissioner for the transplantation proceedings, John, Lord Kingston, Richard, Lord Coote, baron of Coloony, Carey Dillon, Sir George Bingham, Sir Oliver St. George, Sir John Cole, Sir James Shaen, major Arthur Gore, Sir George St. George, Sir James Cuffe, John Eyres, Henry Waddington, Captain Robert Parks, Captain Robert Morgan and Captain Owen Lloyd.

But the Catalogue of Reports and Schedules addressed to the Restoration Court of Claims (Ir. Rec. Comm., vol. II) shows that more persons than those named in the Act claimed Galway lands as Connaught purchasers:

service." ³⁴ His English estate was purchased, it has been stated, out of the proceeds of the sale of his Irish lands and in this connection it is observed that his successors in proprietorship over the parishes we have specified included the earls of Cork and Arran (pp. 31, 33 et seq. Part II, of the present text). ²⁵

³⁴ Idem, p. 363.

^{35 &}quot;To him (Lord Henry Cromwell) came the prince of all the land grabbers in Irish history, Boyle Earl of Cork. and Orrery and proposed a deal . . . In 1659 Boyle bought Lord Henry Cromwell's interest . . . Boyle held his purchase on the Restoration on terms and under conditions set out in great detail in a Privy Seal and Patent of 6th January, 1678." Gleeson: The Last Lords of Ormond, p. 161.

²⁶ Dunlop, op. cit. Docs. 293, 630 and Rep. Decrees formerly in P.R.O.

³² R. W. Ramsey: Henry Cromwell, p. 360.

Nathaniel Hurd, Henry Ivers, William Knight, Thomas L'Estrange, Francis Matthews, Erasmus Spellman, Michael Stanley, Hector Vaughan, Henry and John Whaley. One of the new proprietors of Galway liberties (Part II, p. 133) bore this last name.

It will also help, by specifying them, to explain the presence of many more names in the present text; these come within the category of "Discoverers" and are drawn from the same Catalogue: Francis Foster, Samuel Foxon, Anthony French, George French, Carey Dillon—also a 'Purchaser'—Samuel Bull and Roger Jones. Bull was active in this capacity in other counties, but as regards Galway he worked in harness with Roger Jones as their patent indicates.

Thus was Connacht reserved for the Irish nation! It is little wonder that the Concentration Commissioners reported that the baronial arrangement for transplanters had broken down owing to the fact that the land available was exhausted.37 Those who had been given Commonwealth decrees had to wait twenty long years in the wilderness of insecure titles and in the midst of ferreting Bulls and their species. No statement could be more explicit on the subject than that of Essex in 1676 when he appointed a Commission to examine the position in Connacht.38 The Commissioners for executing the Acts of Settlement, he pointed out, had not by virtue of their commission, adjudicated on any of the claims of the transplanters, or to the settlement of their estates, excepting only the interests of such Protestants who before the 1st September, 1663, had purchased lands in Connacht or Clare; estates which were not so purchased remained subject to doubt and uncertainty whereby the improvements of the lands were hindered. Furthermore, continued the Lord Lieutenant, the transplanted persons who had been again dispossessed by virtue of the restoration of former owners had not been reprised as was intended by virtue of the King's declaration of November, 1660.

A classical example of this non-reprisal misfortune was the case of Patrick French of Monivea. This transplanter has already been noticed elsewhere, ³⁹ but a word of clarification is here necessary. The denomination of "Monevahan," parish and barony of Athenry, appears

In July, 1656, Patrick French FitzRobert and Evelyn Browne "widow of the said Robert French" were removed from Monivea to the lands of Granard in the same parish of Athenry (p. 245); the decree was for 787 acres. but this may have included 'unprofitable' land. These lands were part of the Clanrickarde estate which, in due course, were restored to the earl, this involving the dispossession of Patrick French for the second time. In 1667, Matthias, the 8th Lord Trimleston was restored to his "capital house" in Dublin county, and to his lands in Meath, which were in possession of Captain Pepper, either as a soldier or an adventurer, but who could not be compelled to give up the estate until he was reprised in equally valuable property. In this connection, it is significant that in 1677 Robert, the ninth baron Trimleston was granted Monivea and other lands in Galway (I.R.C. vol. III, p. 242). The period, therefore, within which "Patrick French and his wife and daughters wandered about houseless until Lord Trimleston died at Monivea on 17th September, 1667" may have been of longer duration than that stated by Prendergast.

Attention may here be called to the fact that a parish of Monivea is not specified by the present text, but from investigations it has been found that lands at the time of the Strafford Survey, forming the parish of Athenry, later comprised those of Monivea; the first denomination at the beginning of the parish (p. 243, Part II) is "Abbot" a likely mistaken rendering of "Abbert" a former name of Monivea. The modern location of this parish is within the baronies of Clare, Kilconnell and Tiaquin.

As directed by Essex, a Commission was established and during the years 1676-7 issued to some 580 persons adjudications known as "Connaught Certificates." Except what may be contained in official papers or are the subject of reference in exceptional works such as MacLysaght's Short Study of a Transplanted Family, to the Irish Record Commissioners, indexes, confined to names of persons and lands, unfortunately unconsolidated, represent all that has survived of the "Connaught Certificates." But here the Galway names are easily detected, Gael and Norman, the latter easily preponderating; even so, and even if

at p. 251 (Part II) where Robert French is shown as proprietor in 1641, and Lord Trimleston, a transplanter from Meath, as his successor.

³⁷ Idem., Doc. 846.

³⁸ H.MC. Ormond MSS., vol. II, p. 348.

³⁹ Prendergast: The Cromwellian Settlement, p. 152.

⁴⁰ E. MacLysaght: Short Study of a Transplanted Family.

their allotments represented the crumbs exemplified by the present text, it is good historically and otherwise to see the names O'Heyne, O'Kelly, MacEgan, O'Madden, O'Mannin and others who had survived as landowners not only the sword, but the "Connaught Purchaser" and the "discoverer," as well the beneficiaries of the grace and favour of the Commonwealth and the Crown alike. These "Certificates," or what is left of them, are therefore an important guide to the present text, being, in most instances, the source of title as well for the many Bourkes and Burkes, Blakes and Bodkins, Lynchs and Kirwans, Martins and Skerretts who figure so prominently on the distribution side of the text.

* *

Reserved from the jurisdiction of the Essex Connacht Commission of 1676 were such lands as had already been disposed of by the commissioners for executing the Acts of Settlement and Explanation. Regard will be had to what has already been stated at p. xiv et seq under the caption of "Restoration Instruments of Title." Here we will refer to the "Decrees of Innocence" and to some particular grants issued under the Acts.

First, however, it is desirable to refer to the figures given by Hardinge in his well-known paper on Surveys in Ireland as to the acreages profitable and unprofitable "admeasured as forfeited" in each of the Galway baronies. 41 The basis of his calculations for the counties of other provinces was no doubt the Down Survey maps and terriers which clearly distinguished the forfeited lands and their acreages. But not so the Strafford maps which made no such distinction, comprehending all lands within each barony and parish. When preparing for publication the Roscommon volume in this series, I totalled the acreages in these categories and found almost complete agreement with the figures given by Hardinge for each barony. This indicated that his source was the same as mine, and that in reality his calculation represented the total of the land content in each of the various baronies. He felt warranted, no doubt, in the assumption that the whole of each of the Connaught and Clare counties had been forfeited by virtue of the allocation of the province and county for the future habitation of the Irish nation.

The usual sources consulted for particulars of Decrees of Innocence issued by the commissioners appointed to execute the Act of Settlement are the 15th Report of the Irish Record Commission (p. 523), the Abstract of the Decrees printed in the 19th Report of Dep. Keeper P.R.O.I. (App. p. 41), and the Ferguson collection in the P.R.O.I. When introducing his 19th Report, the Keeper of the State Papers, Sir J. Bernard Burke, stated: "The time for restoring all Innocents, and making reprisals was limited to the 22nd August, 1663 and they spent the time they say in restoring Innocents who took out no decrees in Connaught, but those who took out decrees had as yet no opportunity of being heard, and many of them, as the Commissioners suggest, might prove innocent, some having been, as appears by the King's Declaration of 30 November, 1660, transplanted into Connaught merely for their religion . . ." Sir Bernard was quoting mainly from a source at present not available, namely "Lib. M" in the series of volumes containing Act of Settlement documents of which there is an account in Analecta Hibernica No. 16. It was from the same volume "Lib. M" that the Abstract of Decrees was printed. But for Galway there is a further, if less well-known source for these decrees in the P.R.O. Dublin. It will be found in the Headfort collection bearing the endorsement "Countie Galway-Innocents" and consisting, though unnumbered of 44 large folio pages. At the end there is an unsigned

In the circumstances this was perhaps a pardonable assumption. But, as we have seen, it did not work out that way. Galway proprietors having compromised or complicated the project by obtaining decrees, and in some instances, for their own lands. In the sense we have indicated, Hardinge's figures may be correct for some baronies, but certainly not for all. Take Ross, for example, where he gives 3,010 acres as representing the profitable acres and 14,565 as unprofitable, the correct figures here are respectively 9,336 and 41,199. As we have already stated Ross barony is returned in two sections, the omission of one of which most likely led to this error. Ballynahinch is another example of probable confusion following on the division of the text; here the correct acreage in regard to profitable lands would appear to be 10,777, not 20,937 acres, and for unprofitable 94,807 and not 121,959 acres. There is, however, complete agreement with regard to the small barony of Arran.

⁴¹ Trans. R.I.A., vol. XXIV, p. 103.

certificate in these words: "Upon comparing the particulars in the before-mentioned Booke contained with the Roll of Innocents and other records in the office of His Majesty's Auditor-General, it appears that the respective persons before named stand charged for the several lands before expressed differing in some few particulars which are supplied with alias names pursuant to order of the Lords Justices and Councill." A similar return for county Clare, bearing the same certificate is signed "Ri: Chappell, Deputy-Auditor"; from internal evidence the period of origin of these unbound books is likely 1670-80.

Within baronies, heavily annotated, the "Galway Book of Innocents" is the most comprehensive source we have on the subject. The pages are ruled in five columns, the first three being headed: Denominations: No. of Irish acres plantation: Sums to be paid; the remaining columns are utilized for observations. Above the lands in the first column are written, in a large hand, the names of the Innocents to whom they respectively were restored.

The observations are of much help; thus, in determining the approximate date of this document there is a note in explaining a deletion: "This (denomination) confirmed also to Richard Dillon by certificate of the late commissioners for settling transplanted persons and charged there." (This would be 1676–7). A total of twenty-one persons are shown to have received decrees; they are given here in the order of their appearance:

Richard Dillon Dennis Madden Thomas Lynch Redmond Bourke Oliver Martin and Myles Bourke Henry Bourke his mother Teffrey Browne Peter, John, Patrick and Magdalen Martin Robert Blake Sir Thomas Blake Hugh King Henry Bourke Earl and Marchioness Francis Coghlan Clanrickarde John Daly Garrett Moore M. L. Donnellan Col. John Kelly Francis Browne Sir Dermot O'Shaughnessy

The titles of the foregoing were obviously closely scrutinised, the rulings showing that some of the lands claimed had already been granted to other persons. In respect of the immensity of estate, Richard, earl of Clanrickard, who had succeeded his cousin Ulick, the 5th earl, was the greatest, as might well be expected, of the claimants.

His claims extended into 16 of the 17 baronies of the county -Arran being the only exception-comprehending an area in the region of well over 100,000 acres plantation measure, profitable land. His list is introduced by this foreword: "Earl of Clanrickard: The whole denominations and superiorities of the territories of Clanrickard and all knight services and tenures in the said territories excepting the Church land." The actual acreage in respect of which he received a decree of innocence would not be easy to determine without a prolonged investigation; lands, or parts of lands, which were claimed are shown to have been "past" to other persons, their names and acreages being specified; on the other hand some lands claimed by several "Innocents" are shown to have been decreed to the earl. It is such particulars render this document of value.

With regard to the revisions thus shown, there is this to be said. The King's Declaration restoring Clanrickard was made on the 30 November, 1660; Clanrickarde's patent is dated 8 April, 1662; the Act of Settlement was passed on the 27th September, 1662; Clanrickarde's Decree of Innocence was given on the 1st August, 1663! There is the further fact that the patent of 1662 was in a substantial measure similar to the patent of 2 July 1611 given by James I to an earlier Richard, the 4th Earl, "surnamed of Kinsale" 42 and who had been advanced to the earldom of St. Albans. Though in the instances examined the present text agrees with the rulings of the Book of Innocents, both texts should always be collated in cases of difficulty as well with the patent of 1662, of which happily there is a certified translation in the P.R.O. Dublin. This occupies over 90 pages of brief-size paper, though it should be mentioned that the same names are recorded in both patents of persons who were killed in rebellion, attainted of high treason or hanged by virtue of which Clanrickarde derived additions to his possessions. It may be noted that Richard of Kinsale, and baron of Imany, who received the grant from James I, died in 1635; his successor, Ulick, the 5th earl, dying without issue in 1657, the earldom was conferred on his first cousin Richard to whom the patent of 1662 was granted. In the

⁴² So in Burke's Peerage and Baronage (1850); he followed presumably the Memoirs and Letters of the 5th earl, pubd. in 1757, whose editor, the 12th earl, provided the following explanation: "Richard of Kinsale... made a Knight banneret in the field of battle... his lordship killing no less than twenty Irish rebels with his own hand and crying out to spare no rebel."

State Papers 1669-70 under date "About 1661" will be found an interesting document entitled "Reasons for restoring the Earl of Clanrickarde." One passage may here be quoted: "The late Marquis was so firm in his loyalty and kept those around him so loyal that the King's distressed subjects came to him from all parts of Ireland whom he protected and maintained, the law having its course and effect as peaceably in the said county (Galway) all the time of the rebellion as it hath at the present day..." Hence the terms of the veritable palatine patent of 1662 constituting, it may be said, the Clanrickardes a local royal family.

A further Clanrickarde grant was made in 1679 and will be found in I.R.C. vol. III, p. 263.

There are, however, features of the Clanrickarde patents which though relevant to the parishes of our text were not within the scope of the Book of S. & D.—impropriations and tithes. Strafford's zeal in the former connection is well known and there is evidence that he had intimate knowledge of the Clanrickarde acquisitions: "I am informed," he wrote to Laud, archbishop of Canterbury, "that my lord of Clanrickarde hath engrossed as many parsonages and vicarages as he hath mortgaged for £4,080 rent; but in Faith have at him, . . . and all the rest of the Ravens; if I spare a man among them, let no man ever spare me." 44 Laud replied that he had read his letter to the King "who bids you be sure your ground be good and then spare none." 45

Had Strafford lived, he would have seen his ambition realized with regard to Galway and expressed in a letter to Secretary Coke sometime before he imprisoned the famous jury. This excerpt is from his letter dated 14 July, 1635: "... howbeit there is much muttering that we

shall meet with opposition in the county Galway and as if the earl of Clanrickard, or at least his servants, were very averse from the Plantation. Indeed whether it be so or no, I know not, but I could wish that county would stand out; for I am well assured that it shall turn to his Majesty's advantage if they do. For certain it is a country which lies out at a corner by itself, and all the inhabitants wholly natives and papists, hardly an Englishman amongst them, whom they kept out with all the industry in the world; and therefore it would be of great security that they were thoroughly lined with English indeed . . ." How prophetic that word "lined"! What Strafford desired materialized, as we have seen, some twenty years later.

The Ferguson collection relating to Decrees of Innocence will be found useful on the genealogical side and in respect of the Clanrickarde impropriations of which a list is given drawn from the patent of 1662. What purport to be extracts from the decrees are sometimes given in conjunction with the name of the claimant. Thus at the names of Oliver Martin of Dungory, Co. Galway, and his mother Maggin (Maggine) French, there is this brief pedigree: "That his grandfather Oliver Martin, senior of Kinvarra, had certain lands in Co. Galway. That claimant is his grandson and heir viz., son and heir of Richard Martin, only son of said Oliver. That said Richard Martin had a lease of half the rectories of Killrenane, Co. Mayo." There is another Martin entry in this collection in respect of "Peter Martin and his son Patrick" and the further note "Richard Martin of Dublin and his daughter Magdalen. That Richard Martin had lands in Co. Galway, Mayo and Sligo." In the "Abstract" of the 19th Report (p. 59) this decree is entered thus: "Peter, John and Patrick Martin and Magdeline, children of Richard."

The very first name on the distribution side of the present text is "Richard Martin" a name which, the index to this volume will show, appears on many pages. But first we have to recall what has been stated at p. xv that persons who had obtained decrees of innocence were not obliged to take out new patents because they were not to begin any new title from the Crown, but were remitted to their old title to such lands as they had been decreed. Nevertheless new patents in some instances were taken out as, for example, in the case of the earl of Clanrickard; another instance is that of the Martin family which calls for some observations.

⁴⁸ Except light and air, the patent grants dominion to Clanrickarde over all things appertaining to the lands he claimed even though not mentioned in the grant. "Also all territories, castles, mills, houses, edifices, gardens, orchards, commons, moors, marshes as well sweet as salt, woods, underwoods, fisheries, fishing pools, weirs, lands covered with water, tithes of sheaves of corn of wheat and hay, wool, flax, hemp, and lambs and of all titheable things, oblations, glebe lands, . . . minerals, quarries, rents, reversions . . works of tenants, farms, fee farms . . wardships or appertaining chattels, waifs, strays, goods and chattels of felons, and fugitives, suicides, outlaws and those put in exigent, native men and women and villeins . . wrecks of the sea, fairs, markets, tolls, customs . . . emoluments and hereditaments of ours whatsoever situate in or within the aforesaid territories . . . whether of record or not of record."

⁴⁴ Letters and Despatches of Thomas, Earl of Strafford, vol. I, p. 299.

⁴⁵ Idem, p. 329.

In the Headfort "Book of Innocents" the Martins are shown to have claimed lands in Kiltartan, Dunkellin and Kilconnell baronies; at certain lands in the latter barony, claimed by the children of Richard Martin, there is the note "Past to Richard Martin." This is confirmed by the Act of Settlement grant given to Richard Martin in August 1677 (vol. III, p. 245). Other lands claimed by Richard's father. Oliver, were decreed to the earl of Clanrickarde as evidenced by the present text (Funchinbeg, p. 49, Part I). While, however, Richard Martin does not appear to have sought a decree of innocence in his own name, he nevertheless succeeded in obtaining and retaining lands in no less than nine Galway baronies! Happily he is identified by the text, in so far as his profession is concerned, and where on p. 177 (Part II) he is described as a "Lawyer," and where likewise it is shown that he suffered a forfeiture. But what he lost on the roundabouts he certainly gained on the swings, having obtained four patents under the Acts of Settlement!

Hardiman tells us that he was commonly called "Nimble Dick," and that he was one of the most remarkable men of his day. We may take it that he was the author of the claims of the other "Innocent" members of his family, the hand of a lawyer being obvious in their specification.

The first glimpse we get of Richard Martin is in The Memoirs and Letters of Ulick, Marquis of Clanrickarde, where he appears as a reporter of the proceedings at Kilkenny in 1642. In a letter to the marquis of the 2nd December he emphasises his "obstinate refusal" to take the oath of association, to accept a place on the Supreme Council, or to concur in any act that might decline his Majesty's service, but had, at the same time, taken care to make copies of all documents that came his way and which he transmitted to his lordship whose own neutrality, incidentally, was one of bewilderment to his aristocratic co-religionists of the day. Again, Richard Martin makes a brief appearance on the stage of Professor Donovan O'Sullivan's delightful book. Old Galway, successfully planning with Patrick Darcy, twin lawyers, the capture of arms and ammunition for the defence of Galway town from a ship in the bay.46 We shall meet him later in his final and superb act of adroitness. More solemn matters claim attention first.

* * *

Church lands in the Books of S. & D. are usually dis-

tinguished by a cross over the letters "AB" or "B"

The present text falls within five dioceses: Tuam, Clonfert, Elphin, Kilmacduagh and Killaloe, Tuam, excepting Clonmacnowen, is represented in seven of the eight baronies of Part I, and, excepting Longford, in eight of the nine baronies of Part II. The diocesan division of the baronies may perhaps be most conveniently referred to thus: Tuam shares Kiltartan and Clare baronies with Kilmacduagh diocese: Kilconnell barony with the dioceses of Clonfert and Elphin: Ballymoe barony with Elphin: Tiaquin barony with Clonfert and Elphin: Dunkellin with Kilmacduagh and Clonfert dioceses: Leitrim barony with Clonfert, Killaloe and Kilmacduagh: Killian barony with Elphin: Athenry with Clonfert diocese and finally Loughrea with Kilmacduagh and Clonfert dioceses. The five baronies of Ballynahinch Ross, Arran, Movcullen and Dunmore were wholly within Tuam diocese, likewise Longford barony was wholly within Clonfert; Clonmacnowen fell within Clonfert, and Elphin dioceses.

A distinguishing feature of the text is that lands, described as "Abbey Lands" are indicated much more frequently than "Church" lands and one is apt to infer that in earlier times the hierarchy had been poorly endowed. In the Calendar of Patent Rolls, James I, there is an undated petition from William (Daniel), the protestant archbishop, to the King (p. 25) praying to be put into possession of lands belonging to the See which it had been deprived of during times of war, and which were withheld from him by the present occupiers. This was returned on the 25 May 1613, to the lish Privy Council, with a direction to restore to the archbishop the lands which rightfully belonged to him. In his petition the archbishop stated that his predecessors had been seized in right of his see of two hundred quarters of land lying within Galway and

signifying archbishop or bishop as the case may be. During the Commonwealth regime, particular instructions were issued that such lands were only to be leased, these with Crown lands being reserved for the State's use. ⁴⁷ On the Restoration, by section 102 of the Act of Settlement, ecclesiastical persons who had been dispossessed "through the fury and violence of the late times" were forthwith to be restored.

⁴⁶ M. Donovan O'Sullivan: Old Galway, p. 240.

⁴⁷ Dunlop: op cit., Doc. 804.

other counties; "that these lands had been, and at the time were the whole possessions allotted to that see for the maintenance of the archbishop."

This is the language of the proceedings of 1585 and recalls Hardiman's statement (I.C. p. 309) that almost all the ecclesiastical lands of Connacht were held under the Indentures of Composition. No immediate result followed but when the plantation of Connacht (Chas. I) was later projected. the archbishop and suffragen bishops again petitioned the King.48 They submitted that the greater part of their lands was in the hands of "the natives" who challenged the inheritance to themselves and allowed the church only a small chiefry; they appealed for the restoration of such lands as had got into the hands of their farmers partly under colour of abbey-lands and partly as the escheats of rebels, who were found by inquest to have died seized of them although they were only tenants of the bishop. They asked for a commission calling to account all their tenants, who had lands at very low rents, under long leases, granted by their predecessors, and to constrain them to take out new leases in order that the bishops might maintain themselves with their own lands, without their quarter episcopals, or commendams; likewise that all impropriators should be called on to produce their patents. According to Ware, quoted by Erck. * commissions were accordingly issued and inquisitions taken from which it appeared that many fee farms formerly made by the bishops had been forfeited by rebellion, or the proprietors' titles found defective in law; that such lands were seized and restored to the respective bishops on the condition that they resigned the quarta pars to the inferior clergy. While the bishops of Elphin and Killala agreed to this condition, the bishop of Clonfert and Kilmacduagh did not. The archbishop of Tuam agreed to it, but his resignation, forwarded to Dublin, miscarried coinciding with the outbreak of the wars begun in 1641.

In his modestly entitled book "The Parish of Ballinasloe"—it is largely a diocesan history—the Rev. Patrick K. Egan has given enlightening examples of the conditions referred to in the foregoing petitions: 50 "Long before the Reformation, local magnates had been moving in on

church land, perhaps first as tenants, but later retaining by prescription the rents due to the Church. The situation existed all over the diocese of Clonfert and Sean na Maighe O'Kelly was one of those involved. . . . Whatever the Catholic bishops might have succeeded in obtaining from the Irish occupiers, the Reform bishops could hope to receive nothing." ⁵¹ In this strikingly objective study, Father Egan illustrates how the intricacies of the law were defeated by alienation. By this "process" all the lands of the bishopric" were alienated "as the best way of preventing any Englishman from taking the See"; considerable abstractions by Sir Richard Blake and Sir Henry Lynch are indicated. ⁵²

Confusion as to Church lands proper must also be considered in the light of the ignorance of surveyors and lawyers as to what these really were and which prevailed for many years after the vesting in the Crown of the lands of religious houses. It was subsequently found that when large grants were made by the Crown to various lay proprietors, in many cases the ancient patrimony of the bishoprics themselves had been unintentionally granted away, the Church being left almost totally unendowed. A close examination of the grants to impropriators is therefore always desirable in the first instance as to the origin of possessions. The position, however, was remedied by royal grants in the reigns of James I and Charles I to the extent that Bramhall, in 1638, was able to send an account to Laud of the prosperous state of the Church of Ireland and of the lands, rents and revenues as had been gained "out of the hands of unjust usurpers." 53

Collation of the present text with the Indenture of Iar-Connacht is confirmative of the absence of any Church lands in the baronies of Ballynahinch, Ross, Moycullen and Aran. There are, however, small exceptions as at p. 7 (Part I) where two small islands—one of them far in the sea, with a chapel, all rocks and stones—are returned in the possession of the See of Tuam in 1641, but as the property of Richard Martin after the Restoration; again at p. 29 where the confiscation of a glebe is illustrated and where stood the ruinous parish church of "Ballyinekille"; finally, on p. 39, the Archbishop of Tuam is

⁴⁸ Erck-Ecclesiastical Register of Ireland, pp. 222-3.

⁴⁹ Idem. D. 223.

^{*} The Parish of Ballinasloe: Clonmore & Reynolds, Dublin.

⁵¹ Idem, p. 47.

⁵² Idem, p. 64.

⁵³ E. P. Shirley: Papers relating to Church of Ireland. 1631-39, & App. Estd. Ch. Com. (1868) p. 166.

returned as the proprietor of two townlands in 1641, one of which he lost to a John Browne.

Attention may also be called to the importance of consulting the inquisitions, as these may be found to specify lands which are not included in the accompanying Indentures of Composition. For example, in the Office of Clanrickard (p. 50) it is stated that the following lands "bore rent" to the bishop of Kilmacduagh—Ballibranagane, Clonnaswoy and Moa. These lands are not specified in the Indenture; they will be found, however, on pages 48 and 49 of the present text, barony of Kiltartan, where it will be noted the existence of a glebe is recorded.

In the present text evidence of difficulty in determining ecclesiastical proprietorship or interest is present in some instances. At "Killcluny" (Part I, p. 216) appears merely the letter B with a cross above it, in the second column. The area of 142 acres is shown to have experienced a double distribution, that is to say 132 acres were disposed to a transplanter, the Countess of Fingal, 10 acres to Frederick Trench and the whole 142 acres to William Brabazon. Trench's grant contained two savings, one in favour of the Bishop of Clonfert and the other in favour of William Brabazon; likewise the Fingal patent in favour of the bishop's right. There was no saving in Brabazon's giant (vol. III, p. 278).

This is an interesting case. While an inquisition of June, 29, 1626, had found that the bishop of Clonfert was entitled to a fourth part of the great tithes of numerous vicarages and to an annual rent from the tithes of "Killclowny," the lands thereof are not specified as being in his possession. An explanation is forthcoming. By a demise in 1585, Stephen, bishop of Clonfert, leased to Martin Lynch FitzPeter of Galway, merchant, all his manors, lands, tithes, spiritual and temporal, including the lands of Killcloony for 61 years at a rent of £4:5:1. A memorandum on the deed was to the effect that on the 20th June, 1598, Alderman James Dorsie of Galway required the original deed to be enrolled. By inquisition of 7th November 1604 Anthony Brabazon was found to hold of the Bishop of Clonfert Killcloony and other lands "by what right the jurors knew not".54

The Brabazon title thus begun was established in respect of the entire denomination by a grant from the Crown in 1684 (vol. III, p. 278). Brabazon, O'Kelly and other

inquisitions constitute a useful Appendix to Father Egan's erudite book on Ballinasloe parish.

It is little wonder therefore that at the time of the Strafford Survey uncertainty prevailed in respect of certain lands. A similar instance is present on p. 18 (Part II), but the explanation may have a different origin. Here, it is the barony of Tiaquin, and again, simply the letter B, with a cross, appearing on the distribution side, in respect of the lands of "Killkerrin"; it is an added hiatus that the names of the proprietors in 1641 are wanting at this section of the barony. But the difficulty here may have arisen from the fact that three dioceses entered into the barony of Tiaquin—Tuam, Clonfert and Elphin; since Kilkerrin was one of the eight parishes of the first, it is thought that this should have been the unspecified name.

While within the barony of Killian Church lands are not found returned, the lands of the Archbishop of Tuam, and the Bishops of Clonfert and Elphin are specified in most of the baronies of Part II where also will be noted textual observations of ecclesiastical interest at different items. The sign \angle after the name of a bishop has been found to indicate augmentation lands granted after the Restoration for his better maintenance. It may be added that the Ecclesiastical Revenue and Patronage Report of 1835 will be found helpful in cases where the identification of lands proves difficult.

* * *

The legislation authorizing the confiscation and sales of the estates of the adherents of James II has been noticed at p. xix. Some further observations are called for here in regard to the recording by the text of the sales by the Trustees of the Forfeited Estates (1703). In all there were some 14 purchasers of the small area of 13,000 acres or thereabouts, excluding unprofitable land. Dr. J. G. Simms in his penetrating book⁵⁵ explains that 78 claims were admitted under the articles of Galway. The claimants included Blakes, Bodkins, Kirwans and others. "Between them the successful claimants owned a large part of the county, and the articles were of great importance in maintaining the influence of the old-established Galway families." In most instances the names of the Protestant

⁵⁴ Erck: op. cit., pp. 244 and 246.

⁵⁵ J. G. Simms: The Williamite Confiscation in Ireland, p. 72.

purchasers are given in the present text, the sign or marking \otimes indicating the title to be that of a Trustees conveyance. By way of guidance, they may be given here:

Robert Shaw Sir William Scawen
Rev. John Trench John Drury
Frederick Trench Robert Mason
George Gore Henry Persse

John Burke Hollow Sword-blade company

Bryan Kelly Edward Crow John Eyre Edward Wilson

Frequently the acreages purchased are not specified and indeed in at least two instances, the names of the purchasers have not been given. It should be recalled that the Books of S. & D. were compiled to register an earlier landed settlement, but that their format provided the opportunity, which was availed of more fully in some instances, of recording for official purposes subsequent confiscations.

The largest of the Galway estates sold was that of the Duke of York-James II. Under two grants from his brother Charles II, he obtained in 1669 numerous lands in Galway containing in all, and excluding unprofitable land, 6,552 acres. The baronies named in the patents are Athenry, Kilconnell, Loughrea, Dunkellin, Leitrim and Kiltartan. Of this acreage, Sir William Scawen, a London merchant, purchased with the debentures he had received for clothing Colonel Churchill's regiment, 4729 acres profitable land. Dr. Simms also tells us in this connection (p. 155) that the Annesley manuscripts contain particulars of the cancelled debentures. Scawen's conveyance reserved a chiefry to the Bishop of Clonfert and to the earl of Clanrickard and included in addition close on 2,000 acres in mountain and bog. Other parts of the Duke of York's estate were purchased as to 508 acres, profitable, by Robert Shaw, Town Clerk of Galway and as to 592 acres by Henry Persse of Roxborough, co. Galway.

The conveyance to Shaw specifies that the premises were "in Brittingate—liberties of Athenry." The liberties are briefly specified in the present text (p. 261-Part II) under the name "Athenree and Townplace," but as in the instance of Galway the lands comprising the liberties are not set out. Hence Shaw's purchase is not recorded. It has already been stated that a Down Survey tracing of the map of the liberties of Athenry showing "Brittingate"

is in the P.R.O.I., which has been superimposed on the six-inch O.S. map. With its terrier, it may be recalled, photostats may now be obtained in the National Library. Shaw at this time also purchased "in trust for the Queen" an old castle in Lombard Street (I.R.C. vol. III, p. 396).

Again, at p. 135 (Part I) a purchaser's name is wanting in respect of the Duke of York's lands in the parish of Kilmoylan, Clare barony; Sir William Scawen's name should have appeared here (I.R.C. vol. III, p. 358); at pages 119 and 240 (Part II) estates of the Duke of York are also returned, but the purchaser's name believed to be Scawen is not given.

At pages 8, 10 and 13 of Part II (Ballymoe barony) the name of Richard Fenner, also rendered Tenner, appears as the purchaser; according to the conveyance, however, Bryan Kelly of Ballyfornan, co. Roscommon, was the purchaser (I.R.C. vol. III, p. 382). The lands are stated to have been the estate of Lawrence Kelly, attainted. Richard Fenner purchased some houses in Galway, one called the "Globe," the estate of Francis Plowden, attainted (I.R.C. vol. III, p. 393).

It has also to be pointed out that the name of the purchaser of lands on pp. 2 and 212-15 (Part II) should be John and not James Bourke; it has to be enquired, indeed, whether this name should not also appear at the denomination of Leaghually (? Levally), p. 199, Part II. John Bourke should also appear where the name James Power is given on p. 213, Part II (I.R.C. vol. III, p. 382).

Attention is also called to a wrong location in the Trustees Conveyance to James Lewis of lands which are stated to be in the barony of Ballymoe, co. Galway (vol. III, p. 370). Reference to p. 54 of the Roscommon Book of S. & D. in this series, will show that the lands belonged to that county; the barony name being common to both counties is no doubt the explanation of the error which misled Simms in his lists forming Appendix B of his book. Again in this connection there is an exceptional omission in the Conveyance to John Drury of Dublin (vol. III, p. 388) in so far as the name of the person attainted is not stated. The lands in question are returned in the barony of Leitrim (p. 72-74, Part II) where the name of the purchaser is incorrectly rendered "Dury." The purchaser's name appears in each instance opposite to that of Walter Dalton. Drury also purchased lands in Meath (I.R.C. vol. III, p. 357) which Simms returns.

Reference has already been made (p. xx) to the mapped surveys of these forfeited estates and which, prior to 1922, were located in the P.R.O. Dublin. Happily, for Galway, an extensive collection has survived and is preserved in the British Museum. They are described in the Catalogue of Maps relating to Ireland, thus: "Plans of estates and lands in the county of Galway, forfeited in the year 1688, being apparently part of the surveys formed in 1701, pursuant to an Act II and 12 Wm. III to prevent the further growth of Poperv. They are known by the name of the "Trustees Survey" and are formed on a scale of 40 perches to an inch and divided into square inches by lines engraved on copper plates. The lands were sold in the year 1702. The greater portion of these surveys are preserved in the Auditor-General's office at Dublin. An oblong folio volume containing the following plans each If. gin. X If. 5in."

The volume includes 27 maps of Lord Bophin's estate. identified in a footnote to the above description as John Bourke, or de Burgh, created by James II, 2 April 1689 (after his abdication) Baron de Burgh of Bophin or Boffin an island adjacent to the Co. Galway, and who afterwards succeeded his brother as ninth earl of Clanrickarde. In his efforts to recover the Clanrickarde estates, Bophin found his greatest obstacle in the fact that they had been granted to the Earl of Albermarle. 56 Hardinge suggests this to have been under date of May 31, 1696. The ultimate result is well-known. A private Act (I Anne c. 39) reversing Bophin's outlawry was secured, the price being £25,000 and the bringing up of his children as Protestants. The maps indicating the preparations being made in connection with the confiscation of the estate, are therefore of much historic interest. Rectories, tithes and glebes forfeited by the attainder of Lord Bophin are the subject of two Trustees Conveyances (I.R.C. vol. III, pp. 368 and 372).

Here also are maps of the Duke of York's estate in Galway, called "the private estate"; likewise of James Lally's estate in the parish of Tuam, Dunmore barony; of James Martin's and William Tuite's estates; of numerous lands, estate not specified in Dunkellin barony; of "Brittoungate quarter" to which reference has already been made: of William Talbot's and Thomas Arthur's estates in Tiaquin, Dunkellin and Loughrea baronies.

This valuable volume also includes a coloured plan, on

vellum, of part of the barony of Dunmore, drawn in 1659

Director of the National Library, Dublin, it is hoped that in due course they will be superimposed on the O.S. sheets and made available to students.

Within the series of documents of this period containing remarkable conditions was the grant to Richard Martin of July 5, 1608. After the abdication of James II, he joined, or as it has been said, was obliged to join the Irish army of that prince in which he was appointed a captain. On the defeat of James II Martin submitted to William's government and obtained a pardon. He then petitioned for confirmation of the thousands of acres which "with great care, pains and industry" he had obtained under the Acts of Settlement and Explanation and to which we have already referred (I.C. pp. 418-19). Notwithstanding the strong protest of the Irish Commons that a dangerous proceeding was involved, by virtue of the great extent of the estate, and of its situation on the sea-coast, "Nimble Dick" received his patent. 57 The conditions of the grant were very far removed, indeed, from those imposed on Bophin—they were the building of a town at Clare, near Oughterard, fourteen miles north of Galway, which would be a hive of trade and a thriving source of employment. The town, it is scarcely necessary to add, was never built, but the explanation may be that Richard Martin had not been recouped for the "hatfull of guineas" which he had been obliged to pay for his expenses in England.

The County of the town of Galway came into existence in 1610. By two King's letters, under sign manual and privy seal dated June 1661, "Galway ancient natives" and "Galway gentlemen" were to be restored. 58 For the final arbitrament of these royal directions the Crown Rental of 1706, in the P.R.O. Dublin, should be consulted. This rental, which was completed in 1707, includes besides the city and liberties of Galway, many baronial units of

by Thomas Taylor, showing the estate of Edward Roberts: also a coloured plan of parts of the baronies of Longford and Leitrim, likewise drawn by Thomas Taylor. Since all these maps have been photostated by the

⁵⁶ Simms, op. cit. p. 70.

⁵⁷ Simms, op. cit., p. 78.

⁴⁸ App. 32nd Report, D.K.P.R., pp. 214, 215. (Carte papers).

the county; it was compiled on a new basis differing from previous rentals by the substitution of districts for counties. There are 33 stoutly-bound volumes in the series, that for Galway being numbered 17, this representing the Q.R.O. arrangement. Here are specified in tabular form, first the names of the Crown tenants, then the denominations of land and their acreages and finally the rents payable to the Crown in both Irish and British currencies, the conversion being certified in 1827. The rents are in three categories: Quit, Crown and Composition. The first arose under the Acts of Settlement and Explanation having been reserved under the grants made of the forfeited lands: the Crown rents, for the most part, are linked with the religious revolution being the reservations to the crown in the grants made of the lands belonging to the various houses, and representing the rents formerly paid to the abbots and priors, a sequence of much historical interest; finally, the Composition rents, being the reservations under the Indentures of 1585. Thus, three outstanding periods in the history of the country are united and represented, constituting these rentals as very likely the most remarkable ever to have been compiled; in origin, the King's rentals they are documents of the greatest importance. They also include returns of "Plus acres" or "Plus lands" these signifying that the whole of a denomination had not been granted, the undistributed portions being so designated. Numerous instances of these will be found in the present text. Waste or unprofitable lands which were not distributed under the Acts were called "Undisposed lands" and are so distinguished in these Rentals. At p. 102 (Part I) in the present text, sums described as "Old Pennyrent" are recorded; these may represent the early compositions of Malby's time.

A feature of the Galway Rent Roll to which particular attention may be called is in the section specifying the rents payable in respect of the numerous properties of the town itself. In regard to this, and of course to other sections, it may be recalled that the Court of Exchequer when directing the formation of a new rental, stated that it should be compiled from the original patents, decrees and from other material in the books of the Auditor-General's office. Since abstracts of most patents given under the Act of Settlement are printed in the 15th Report of the Irish Record Commission, and therefore easily determinable, and since the grants of Galway town fall

within these, the retrospective dating of the text is to the dates of such patents—broadly between 1666 and 1676; patents of earlier and later dates may there also be indicated.

It has been stated that walled towns and corporations were reserved for the satisfaction of the arrears of pay of officers who had served the King before 1649. By section 31 of the Act of Settlement it was directed that a valuation of such houses should be made at eight years purchase. Re-surveys were also to be made where previous surveys were found to be defective. Instead, however, of selling the houses, as originally designed, another scheme was adopted, that of turning the "Securities" into lots for which certificates and patents were subsequently issued to trustees. Patents to these have been abstracted in the Galway Rent Roll.

The reference to "previous surveys" will be noted, as one for Galway certainly existed. It has been printed by Hardiman in his *History of Galway*, App. VII, p. xxxvi. This survey is dated 1657 and was made for the purpose of a scheme by virtue of which the inhabitants of Gloucester were to be compensated for the losses they had sustained during a siege by the royal forces. These were estimated at £10,000 and a valuation at six years purchase was directed to be made of lands and premises including the forfeited houses of Galway and liberties as would amount to that sum.

I think it unlikely that this valuation was adopted at the Restoration since the new rate, as we have seen, was to be at eight years purchase. But we may first glance at the particulars given in the Rent Roll; Tenants Names; Denominations; No. of Acres; Yearly Rent. The first entry records the names of four persons described as "Trustees" obviously of the '49 officers. What they were granted comes next: 'Tenant of a part of a house, a backside, and thatcht house backward in the north side of High street, William Shaw possessor, John Lynch FitzRichard proprietor. Value £18:19:0." Numerous premises in similar terms follow. Collation with the abstract of the patent, in this instance, shows exact agreement, except for the names of the possessor and the proprietor which are not specified.

The survey of 1637 in Hardiman is returned under four headings: Houses etc.; Proprietors in 1640 Irish Papists; Proprietors in 1657, English Protestants; Yearly value, if to be let for years. Collation here is not easy and in the

instances examined the names of persons given in the Rent Roll as "possessors" were not found in the 1657 survey. The main obstacle to satisfactory identification here is the fact that the latter does not specify the names of streets or lanes which are given in all the Rent Roll entries."

* * *

The existence alone of the photo-lithographic map of 17th century Galway reproduced in 1905 by the Galway Archaeological and Historical Society. 60 with which indeed should be coupled the Notes by the Rev. J. McErlean S.J., should arouse interest in the publication of the immediate particulars contained in the Rent Roll concerning the houses of the city of the Tribes. Hardiman associated with the proposals of 1651 to offer Galway and Limerick cities to the Duke of Lorraine, as security for a loan of \$20,000 for the King's service, the preparation of a map of the town of Galway "which after the Restoration (when the ancient inhabitants were restored) was blazoned and described by the Rev. Henry Joyce then warden." The historian of Galway adds that the map was later elegantly engraved, at the expense of the Corporation, a circumstance which the editor of the Galway Journal (vol. IV, p. 42) characterizes as "absolutely incredible" in the circumstances.

I venture to suggest that this very beautiful pictorial map of Galway town, with its three striking effigies of the King, was in reality the reply made by the inhabitants to the two Royal letters of Charles II which we have indicated above, and whose gratitude, and indeed history, were expressed on the map in the warmest verse of which a flowing translation was provided by Hardiman. I give one sample:

"Our city's thine, which pictured here you see,
Ourselves and ours, we consecrate to thee
To thy forefathers, mighty prince and you
We've given our city, 'selves and children too
Our flower of youth encreasing fast as thine
And true to thee their rights and wealth resign."

Though Hardiman did not give his authority for the statement that this map was paid for by the Galway corporation, one may suggest that in the light of this and other seductive protestations of loyalty, and of the atmosphere of intrigue and political somersaulting of the time, it is not inconceivable that the ex-Puritan and pro-Restoration Corporation considered it a good investment—a coat-of-arms-edged security—to pay under the counter, putting it crudely, for this attractive map. Whatever its origin may have been, the Lorraine affair culminated with the Earl of Clanrickarde calling the treaty envoys—Lord Taaffe, Sir Nicholas Plunkett and the distinguished lawyer, Geoffrey Browne—traitors, and the Duke of Lorraine applying the same epithet to Clanrickarde.

It is remarkable, however, that the name of the architect or draughtsman who made this map is not forthcoming and it should be recorded somewhere. In design it is akin to Continental cartography of the period. In earlier and later periods Galway did not lack mapmakers, and those for the Elizabethan period, by John Browne of the Neale, have been listed by Dunlop in the English Historical Review, vol. 20, and by Hardiman in vol. xiv of the Transactions of the Royal Irish Academy. It is inconceivable that the division of Connacht and Clare into counties and baronies, and for that matter the Composition of 1585, were not given cartographical expression and we suggest that the large undated map in T.C.D. (39×30) is connected with either of these events. It shows the counties and baronies, the principal towns, rivers, woods, mountains and noted places. If it was made by John Browne, as we believe it to have been, it must have been before 1589, the year of his death.

In the British Museum there are several plans for Galway by Anthony Blake and numerous coloured plans of the city by a French artist; these, however, belong to a period thirty years later in date to the pictorial representation.

⁵⁰ Two other examples from the Rent Roll may be given: "John Burniston, Richard Barry and John Gay, Trustees: Part of a House, a yard, a garden, another garden, two houses backwards, a backside in little Gate Street East side, now or late in the possession of Edward Stubbers and returned the propriety of Dominick Browne" (p. 49).

[&]quot;Oliver Lambert esq., Trustee: A house, a yard, a garden and another garden, two houses backwards and backside in Little Gate Street east side now or late in possession of Edward Stubbers and returned the propriety of Sir Dominick Browne' (p. 49 dorso).

See Valuation printed by Hardiman, pp. xxxvii, and xl for houses of which Ensign Edward Stubbers was proprietor,

⁴⁰ Vol. IV, pp. 5, 41, 133.

⁶¹ Cf. Cal. MSS. Ormonde New Series, vol. I, and Memoirs and Letters of Ulick, Marquis of Clanrickarde (1757).

Somewhere in the *Decline and Fall* Gibbon observes that we wish to discover our ancestors, but to discover them possessed of ample fortunes, adorned with honourable titles and holding an eminent rank in the class of hereditary nobles. The expression of such sentiments is surely to be found in this remarkable pictorial map of Galway. But to the people of Ireland in general, Gibbon's sentiments can scarcely be said to apply. They wish to discover their namesakes as missionaries, as eminent practitioners in law and medicine, as poets and men of learning and culture, thus giving evidence of the innate imprimatur of a truly professional race.

The Book of Survey and Distribution suggests a long-range telescope revealing in the crevices or on the face of its structure, the names of persons or places which in their turn recall a rich heritage of distinction; it is also a window for the historian who may have the inclination to discover the hidden relationship of the possession of broad Irish acres to the advancement of the interests of the head landlord in those far-off days.

As indicated, in the course of this note, much material is available to students including the extensive Ordnance Survey collections relating to Galway, notably the fine series of bound volumes in the R. I. A. In conjunction with the collection of Antiquarian Letters it will be recalled that extensive and valuable notes on these by M. Redington have been printed in the Journal of the Galway Archaeological and Historical Society, running from vol. VI through subsequent issues; some excerpts from the Galway Book of S. & D. were also published, including the Parish of Oranmore, Dunkellin barony (vol. viii, p. 14). Father Egan in his History of Ballinasloe has also drawn on the Book of S. & D. for relevant material. In vol. xi of the Journal, Galway Corporation's manuscripts are the subject of a communication by Rev. J. Rabbitte, S.J.; the Eyre manuscripts have also been examined by Dr. Marguerite Haves McCoy whose scholarly and painstaking report is printed in vol. xx (1942-43).

Indeed the volumes of the Journal must be consulted for knowledge of the brilliant assemblage of material,

under very many heads relative to the history of Galway town and county at the hands of distinguished scholars.

* *

The latest addition to sources of unusual interest for the period 1666-90 is Collectanea Hibernica No. 3.

* *

I am indebted to the Rev. Patrick K. Egan for the following equations of the old Irish territorial divisions with the modern baronies:

"THE ANCIENT DIVISIONS OF THE COUNTY GALWAY.

I. IAR CONNACHT: that part of County Galway west of Loughs Corrib and Mask, comprising the whole of Conmaicne Mara (co-extensive with the baronies of Ballynahinch and Moycullen) and that part of Partraighe an tSléibhe which later became the half-barony of Ross.

It included:

- A. Conmaicne Mara—the territory west of Lough Corrib, originally inhabited by the Conmaicne and co-extensive with the baronies of Ballynahinch and Moycullen:
 - I. The western portion, co-extensive with the barony of Ballynahinch, remained with the Conmaicne, whose chief was O'Caidhla, until occupied by the O'Flahertys after the eleventh century.
 - 2. South Connemara, from Galway to Lettermore, lying between Lough Corrib (Loch Oirbsen) and Galway Bay (Loch Lurgan), called Tír Dá Loch and co-extensive with the barony of Moycullen was wrested from the Conmaicne at an early date by the Dalcassian Dealbhna and became known as Dealbhna Feadha Thíre dá Loch. The Dealbhna Feadha divided into two groups:

⁶² As for example at pages 78 and 79 "Hugh O'Flaherty's heirs" and at p. 82 "Roger Flaherty" recall respectively the last chief of his race and his son Roderick O Flaherty, author of Ogygia, etc. As a transplanter Roderick received a decree from Government and later a "Connaught Certificate" under the name "Flahertie." "I live," he wrote, a banished man within the bounds of my native soil, a spectator of others enriched by my birthright"; thus feelingly he describes the loss of his patrimony "through a long line of ancestors" (I.C. p. 70 and Ogygia, p. 180). Again

the medical family of O'Lee of Moyaskragh—rendered O'Lyne and O'Leine—pages 58 and 62, chiefs in their own right and hereditary physicians; the territorial name survived in the village of Moyascragh in the townland of Pollagh, par. Killanin. The R.I.A. Catalogue of Medical Treatises includes the "Book of the O'Lees" or "of Hy Brasil"—atributed to year 1434—and O'Longan's translation of its section on diseases of the eyes. It may be observed that this has been quoted in a recent lecture on "Opthalmology in Ireland," by Dr. Somerville-Large.

- (a). Gnó Mór, whose chief was Mac Conraoi, comprising the half-barony of Moycullen (v. Onomasticon Goedelicum), i.e. the parishes of Kilcummin and Killannin.
- (b). Gnó Beag, comprising the remainder of the barony, i.e. the parishes of Moycullen and Rahoon.

The whole of Dealbhna Deadha Thíre dá Loch was also later occupied by the O'Flahertys.

B. Partraighe an tSléibhe, which extended from Croaghpatrick to Lough Corrib; was bounded on the east by Loughs Corrib and Mask, on the south by Conmaicne Mara and on the north by Umhall, the O'Malley country. That part of it in County Galway, between Loughs Corrib and Mask and extending westward to Killary harbour, was later occupied by the O'Flahertys and under them in the thirteenth century by the Joyces, from whom it became known as Duthaidh Seoigheach—Joyce's Country. It comprised the half-barony of Ross.

Iar Connacht also contained Ára—the Isles of Arran—the half-barony of the Isles of Arran (The Composition Booke of Conought).

- II. Muintir Murchadha: O'Flaherty's country before the eleventh century. It extended from the southern boundary of the barony of Kilmaine in County Mayo southwards to Clarenbridge, and from Lough Corrib and the river of Galway eastwards to Cnoc Muaidhe (Knockmoy) and Athenry. It was bounded on the north by Conmaicne Cuile Toladh and Conmaicne Cinéil Dubháin, on the east by Hy Many (Cnoc Muaidhe and the ford of Athenry) and on the south by Aidhne. It comprised:
 - (a). the barony of Clare.
 - (b). in the barony of Dunkellin the parishes of Oranmore and Ballynacourty and parts of the parishes of Claregalway and Athenry.
 - (c). In the barony of Athenry part of the parish of Athenry.

Principal cantreds therein:

 Magh Seola: Ui Briúin Seola als. Ui Briúin als. Muinter Murchadha. The north-western half of the barony of Clare.

- 2. Ui Briuin Ratha: The south-eastern half of the barony of Clare.
- 3. Machaire Riabhach: Between Knockdoe (parish of Claregalway) and Lough Corrib.
- 4. Clann Feargaile: The parishes of St. Nicholas's, Claregalway and Roscam.
- III. UI FIACHRACH AIDHNE: From Clarenbridge southward to the borders of County Clare, and from Slieve Aughty and the borders of Hy Many westward to the Burren mountains and Galway Bay. It was bounded on the north by Muinter Murchadha, on the north-east by Hy Many, on the east by Echtge, on the south by Thomond and on the west by the Burren mountains and Galway Bay.

It contained the barony of Kiltartan and the barony of Dunkellin south of the parishes of Ballynacourty and Athenry, except the parishes of Kilconieran and Lickerrig which were in Hy Many.

Sub-territories of Aidhne were:

- I. Coill Ua bhFiachrach—O'Heyne's country. The north-western part of Kiltartan barony.
- 2. Cinel Aodha na hEchtghe—O'Shaughnessy's country. The south-eastern part of Kiltartan barony.
- IV. ECHTGHE: The parishes of Kilthomas, Killenan, Killinadeema and part of Iserkelly, which with Loughrea and Kilconickny, formed the barony of Loughrea.
- V. CONMAICNE CINÉIL DUBHÁIN, als. CONMAICNE DÚNA MÓIR: The barony of Dunmore, less the eastern part of Clonbern parish which was in Corca Mogha. Later de Bermingham's country.
- VI. CLANN CONMHAIGH: The half-barony of Ballymoe.
- VII. Corca Mogha: The parish of Kilkerrin in Tiaquin barony and the eastern part of Clonbern in Dunmore barony. Clann Conmhaigh and Corca Mogha were later Mac David's country.
- VIII. Sodhain: The barony of Tiaquin (less the parish of Kilkerrin) and possibly that portion of the barony of Athenry (the parish of Monivea and part of the parish of Athenry) which was outside Maonmagh.

- IX. CRUMTHAN: extended from Mount Talbot to Mount Bellew and from Creggs to Castleblakeney. It contained the barony of Killian (less that part of the parish of Taghboy in County Galway) and the parish of Killasolan in Kilconnell barony.
- X. CALADH: The half-barony of Clanmacnowen and the barony of Kilconnell, but not the parishes of Grange and Killimordaly, which were in Maonmagh. The territory of Clann maicne Eoghain, which extended also east of the river Suck, became first the barony of Moycarn and later the half-barony of Clanmacnowen in County Galway and the half-barony of Moycarn in County Roscommon.
- XI. Sfol Anmchadha: O'Madden's country, the barony of Longford, bordering the rivers Suck and Shannon from Clontuskert Abbey southwards to Lough Derg. but with one parish, Lusmagh, east of the Shannon.
- XII. MAONMAGH: extended from Sodhain to Cinél Fheichín, i.e. from the southern boundary of the barony of Tiaquin to the Owenaganny river (the northern boundary of the parish of Ballynakill), and from Cather Cinn Mhaonmhuidhe to Ceann Mhaonmhuidhe, i.e. from the western border of Lickerrig parish to the eastern border of Duniry parish. It included parts of the baronies of Leitrim, Loughrea, Dunkellin, Athenry and Kilconnell.
- XIII. CINÉL FHEICHÍN: The parish of Ballynakill, which with Muinter Maelfhinnáin and the parishes of Clonrush and Inishcaltra formed the southern part of Leitrim barony.
- XIV. MUINTER MAELEHINNÁIN appears to have included parts of the parishes of Tynagh and Duniry.

UI MAINE (HY MANY) varied in extent at different periods. At the period of its greatest expansion the river

Shannon formed its eastern boundary from Clúain Tuaiscirt na Sinna above Lough Ree to Túaim Gréine in County Clare, but it also included the parish of Lusmagh east of the Shannon. The southern boundary was the river Grían to Lough Graney, the western boundary Hy Fiachrach Aidhne northward to Seefin. The boundary ran northward still and to the east of Athenry, taking in Sodhain; then north-eastward to include Corca Mogha and part of Clann Conmhaighe with all the territories in the east of County Galway. It reached the Suck at Ballymoe and ran eastward across County Roscommon to reach Clúain Tuaiscirt na Sinna again."

The text was transcribed by the late Mr. O. H. Richardson of the Q. R. O., formerly of the Ordnance Survey; his copy formed part of a series presented to the National Library and was kindly made available by the Director for the purpose of the present volume.

Mr. Breandán Mac Giolla Choille, Keeper of State Papers, has collated the proofs of the text with the P.R.O.I. manuscript and has also prepared the index of persons.

* *

To the characteristic vigilance of the Chairman, Dr. Edward MacLysaght, I am indebted for pointing out stylistic infelicities and inconsistencies throughout this long introduction which he was kind enough to read in typescript. My thanks are also due to the Director and personnel of the National Library, to the Deputy-Keeper, Miss Margaret Griffith, and the staff of the P.R.O. for many courtesies and facilities; likewise to the Secretary of the Commission, Miss Eileen Brereton, for her unfailing response to many enquiries incidental to the production of this volume from the initial to the final stages.

ROBERT C. SIMINGTON.

MARKINGS IN BOOKS OF SURVEY AND DISTRIBUTION

- # Certificate and Patent Act of Settlement
- Certificate of Court of Claims or Certificate Adventurers and Soldiers or Transplanters
- W Decrees of Innocence: Decrees Courts of Claims
- Commission of Grace 14 March 36 Charles II-21 April 1 James II.
- W° Composition Rent (Connaught)
- ⊗ Trustees Sale 1688 Forfeitures: sold 1701-1703
- 4 Quaere: Left to law.

LIST OF ABBREVIATIONS

foresaid)
Office
fice
ice
vey and
fic

NOTE ON ORDNANCE SURVEY MAPS

The Map of Galway from *Hiberniae Delincatio*, commonly called Petty's Atlas, 1683, showing the boundaries of baronies with parish and place-names at the period of the text, Charles II, accompanying this volume is provided for the use of the historical student interested in the contemporaneous geographical expressions of these historic divisions and the topography of the county as a whole.

Down Survey maps (1655/58) of the Liberties of Galway and Athenry and of Loughrea Town have been superimposed on O.S. Sheets, of which photostats may be obtained at the National Library, Dublin.

The map of the county has been reproduced by the Ordnance Survey. The following Ordnance Survey maps and plans will, in varying ways, be also of use:—

County Index Maps to the 6-inch Sheets—showing Barony and Parish boundaries (scales ranging from 1½ miles to 3 miles to 1 inch)—Price 10/-.

- 1: 253440—4 miles to 1 inch (In sheets 18" x 12")—

 (a) In five colours—paper flat 2/6, folded and covered 3/-; linen backed flat, 3/-, folded and covered 3/6.

 (b) In two colours—paper flat 2/6.
- 1: 126720—½ inch to 1 mile (In sheets 27" x 18")—
 Published in coloured, layered form.
 Prices—paper flat 3/-, paper folded and covered 3/6; linen backed folded and covered 8/3, linen backed flat 7/9.
- i: 63360—I inch to I mile (In sheets 18" x 12")—
 In 5 colours—paper flat 1/6, paper folded and covered 2/6; linen backed flat, 2/6, linen backed folded and covered 3/-.
 In outline (with contours)—paper flat 3/-.

Combined sheets of the coloured Edition in sheet sizes greater than 18" x 12" are available at prices ranging from 2/- paper flat to 3/6 linen back folded and covered.

Published by Counties

I: 2500—25.344 inches to I mile (In sheets 36" x 24")—popularly known as 25 inch plans.

These plans show all classes of detail and the area of each enclosure is given in statute acres and decimals of an acre. Price Io/- per full plan, and 6/- per part plan.

1: 10560—6 inches to 1 mile (In sheets 36" x 24").

These sheets show all detail as in the case of the 1: 2500 (25.344 inch) plans, except that the area of townlands only are given in statute acres, roods and perches. Price 10/- per sheet and 6/- per part sheet.

All Ordnance Survey Publications may be purchased from the Ordnance Survey Office, Phoenix Park, Dublin, or from their Agents in the principal cities and towns in Ireland, or through any Bookseller or Stationer.

APPENDIX A INDEX OF PARISHES

(The names of baronies are given within brackets; the page numbers are those of the printed text)

A	1002						Page
			1	Page	Donerye. See Doniry.		1 480
Abbaylmoslymovy (Tiaguin)			Pt. II		Dowras. See Kinvarradoorus.		
Abbeyknockmoy (Tiaquin)	• • •	###E		1000	Drommuckrooe. See Drumacoo.		
Addergools (Dunmors)		D+	TT 202	184	Drumacoo (Dunkellin)	Pt. II	232
Addergoole (Dunmore)			II 293 Pt. I	298	Drumatemple (Ballymoe)	"	168
Ahascragh (Kilconnell)	*:9	• •	Ft. I	144	Dunamon (Ballymoe)		164
Annaghdown (Clare)		1878	D4 TT	108	Duniry (Leitrim)	"	208
Ardrahan (Dunkellin)			Pt. II Pt. I	247	Dunmore (Ballymoe)		171
Arran alias Killany (Arran)	2.0			37	,, (Dunmore) Pt. II	291, 2	
Athenry (Athenry)	*(*)	• •	Pt. II	317	,, (2 4.1.1.1.1.1.1.1.1.1.1.1.1.1.1.1.1.1.1.1	. 491, 2	195 0
Athleague (Killian)	150000	(*19)	D4 T	263	F		
Aughrim (Kilconnell)	186771	10.00	Pt. I	141	F.		
223					Fahy (Longford)	Pt. II	179
В.					Fohanagh (Kilconnell)	Pt. I	134
Ballindown (Ballynahinch)			Pt. I	34			
Ballinekill. See Ballynakill.				- 2	G.		
Ballymacward (Tiaquin)			Pt. II	272	Grange (Kilconnell)	Pt. I	137
Ballynacourty (Dunkellin)	14/14/		,,	231			13/
Ballynakill (Ballymoe)	**		,,	166	I.		
,, (Ballynahinch)			Pt. I	29			
" (Leitrim)	(4)4)		Pt. II	214	Inishcaltra (Leitrim)	Pt. II	224
" (Killian)			,,	258	Isertkelly (Loughrea)	2)	333
Beagh (Kiltartan)			Pt. I	50			
Belclare Tuam (Clare)			,,,	117	K.		
Boyounagh (Ballymoe)	3 9 / 9 .	**	Pt. II	165	Kilbeacanty (Kiltartan)	Pt. I	53
	312				Kilbegnet (Ballymoe)	Pt. II	164
C.					Kilbennan (Dunmore)		307
Claus (Claus)	4		Pt. I	TOF	Kilbynon. See Kilbennan.	"	301
O1 1 /D 11	1818	1979	Pt. II	105	Kilchreest (Dunkellin)	,,	244
trot	***	*:*		1/5	Kilcloony (Clonmacnowen)	Pt. I	128
Clonfert (pt.) (Kilconnell)	7878	5*5*	Pt. I	174	Kilcolgan (Dunkellin)	Pt. II	254
CT (T)	• •	***	Pt. II	189	Kilconickny (Loughrea)	"	335
	• •	272		SOTO SE	Kilconierin (Dunkellin)	,,	237
Clonkeen (Tiaquin) Clonkinecarrole: See Clonkee			"	275	Kilconla (Dunmore)	,,	304
O1 1 /T :1 1 1			Pt. II	222	Kilconnell (Kilconnell)	Pt. I	138
Clontusk (Leitrim) Clontuskert (Clonmacnowen)	1.5.3	**	Pt. I	126	Kilcooly (Leitrim)	Pt. II	
(Longford)		• • •	Pt. II	194	Kilcoonagh (Clare)	Pt. I	97
	11000	*.*	1 1, 11	1000	Kilgerrill (Clonmacnowen)	,,	131
	• •		Pt. I	27	Kilkerrin (Tiaquin)	Pt. II	174
Cummer (Clare)	(* /*.	***	T C. T	115	Kilkilvery (Clare)	Pt. I	96
					Killaan (Kilconnell)		147
D.					Killallaghtan (Clonmacnowen)	"	122
Donaghpatrick (Clare)			Pt. I	100	Killannin (Moycullen)		58, 83
Donanaghta (Longford)			Pt. II		Killcroane (Ballymoe)	Pt. II	
				20			-01


				Page		L.				
Kilcummin (Moycullen)			Pt. I 5							Page
Killeany (Clare)	5/6		,,	99	Lackagh (Clare)		1.		Pt. I	103
Killeely (Dunkellin)			Pt. II	229	Leitrim (Leitrim)				Pt. II	210
Killeeneen (Dunkellin)	15.52		,,	228	Lickerrig (Dunkellin)					239
Killeenadeema (Loughrea)		* . *	11	334	Lickmolassy (Longford)				"	182
Killeenavarra (Dunkellin)	* *:		,,	252	Liskeeiry (Dunmore)			28/2	,,	300
Killererin (Clare)			Pt. I	86	Loughrea (Loughrea)		4.4		,,	330
Killeroran (Killian)	4.6		II 261		Lusmagh (Longford)				,,	199
Killian (Killian)			Pt. II	S .					11	-99
Killimor. See Killimordaly.			2	-5-		M				
Killimorbologue (Longford)		10.0	Pt. II	202		M.				
Killimordaly (Kilconnell)			Pt. I	135	Meelick (Longford)			* *	Pt. II	188
Killinan (Loughrea)			Pt. II	330	Moycullen (Moycullen)		* * -	• •	Pt. I	77
Killinny (Kiltartan)			Pt. I	46	Moylough (Tiaquin)		• •		Pt. II	268
Killmacouth. See Kilmacdua				-	Moyrish. See Moyrus.					
Killogilleen (Dunkellin)			Pt. II	234	Moyrus (Ballynahinch)			***	Pt. I	14
Killora (Dunkellin)			,,	246						
Killoran (Longford)	**	4.0	99	187		0.				
Killoscobe (Tiaquin)	. 4	5.5	,,	282	Omey (Ballynahinch)				Pt. I	18
Killosolan (Tiaquin)			,,	279	Oranmore (Dunkellin)			10. E.	Pt. II	241
Killower (Clare)			Pt. I	93	(2 4440		***	31,75//		~
Killtormer (Longford)			Pt. II	196		R.				
Killursa (Clare)	5+35		Pt. I 9			K.			221 / 122	
Killvery. See Killursa.				17 93	Rahoon (Moycullen)		20.00	***	Pt. I	73
Killyhigney. See Killeeneen.					Ross (Ross)		*(*)	(# ±)	Pt. I 2	3, 38
Killymor. See Killimorbologu	ie.									
Kilmacduagh (Kiltartan)	34 49		Pt. I	47		S.				
Kilmalinoge (Longford)			Pt. II	180	Stradbally (Dunkellin)				Pt. II	256
Kilmeen (Leitrim)		14.0	**	213	(2 distribution)		2000	77.5.5		450
Kilmoylan (Clare)			Pt. I	90	6	T.				
Kilnamannagh (Clare)		1	Pt. I 100			1.			200 11 70000	760
Kilquan (Longford)			Pt. II	178	Teaghboy (Killian)			• •	Pt. II	260
Kilreekill (Athenry)			Pt. II	314	Templetogher (Ballymoe)			. 1 5 1	**	168
Kiltartan (Kiltartan)	4.4	1/2772	Pt. I	48	Tiranascragh (Longford)			* *	,,	181
Kilteskill (Leitrim)	**		Pt. II	211	Tuam (Dunmore)		**	**	"	286
" (Loughrea)	14 41	5000	Pt. II	339	Tynagh (Longford)		14.40		,,	201
Kilthomas (Loughrea)			,,	340	Tynagh (Leitrim)		4.0	• •	"	206
Kiltullagh (Athenry)			"	312						
Kilviconta. See Kilbeacanty.		10.4%	,,	J		U.				
Kinvarradoorus (Kiltartan)			Pt. I	44	Umma. See Omey.					
Kinvarro. See previous entry		1000000		17	oma, oco omoj.					
Knockmoy. See Abbeyknock									R.C	S
									11.0	


APPENDIX B PARISHES IN TWO OR MORE BARONIES

(Census of Townlands and General Topographical Index, 1901).

Parish	BARONY	Parish	BARONY
Abbeygormacan	{Leitrim Longford	Duniry	{Leitrim Longford
Abbeyknockmoy	{Clare Tiaquin	Dunmore	{Ballymoe Dunmore
Ahascragh	Clonmacnowen Kilconnell Killian	Fohanagh	{Clonmacnowen Kilconnell
Ardrahan	Dunkellin Kiltartan Laurahara	Grange	Kilconnell Loughrea
V V	Loughrea Athenry	Inishcaltra (Leitrim bar. Part II)	Now Leitrim and Co. Clare
Athenry	Clare Dunkellin	Kilbarron	Leitrim Ormond Lr. Co. Tipperary
Aughrim	{Clonmacnowen Kilconnell	Kilchreest	∫Dunkellin Loughrea
Ballymacward	Kilconnell Tiaquin	Kilconickny	Athenry Dunkellin
Ballynakill	Ballymoe (Galway and Roscommon)	Ricollicking	Loughrea
Boyounagh	{Ballymoe Tiaquin	Kilconierin	$egin{cases} {\rm Athenry} \\ {\rm Dunkellin} \\ {\rm Loughrea} \end{cases}$
Claregalway (Clare)	{Clare Dunkellin	Kilgerrill	{Clonmacnowen Kilconnell
Clontuskert	${f Clonmacnowen} \ {f Longford}$	Killaan	Kilconnell Loughrea
Cong	Ross Kilmaine, Mayo	Killallaghtan	∫Clonmacnowen Kilconnell
Drumatemple	{Ballymoe ditto Roscommon	Killererin	Balymoe Clare
Dunamon	{Ballymoe ditto Roscommon	MIGGETH	Dunmore Tiaquin

Parish	BARONY		
	Atheny	PARISH	BARONY
Killimordaly	Kilconnell Tiaquin	Rahoon and islands	${f Galway} \ {f Moycullen}$
Killinan	{Dunkellin Loughrea	Ross	{Ross-Galway and Mayo
Killogilleen	{Dunkellin Loughrea	Taghboy	
Killoran	Clonmacnowen Leitrim Longford	Tuam	{ Ballymoe Clare Dunmore
Kilmeen	Leitrim Loughrea	Tynagh	{Leitrim Longford
Kilteskill	{Leitrim Loughrea	of parishes an of legislation	terations in the baronial locations d townlands were made in pursuance from 1831 to the Local Government
Kilthomas	{Kiltartan Loughrea	Kilreekill for Athenry to L	of 1898. The whole parish of example was transferred from eitrim barony. Particulars of these ined from the Director, Ordnance
Kiltullagh	{Athenry Kilconnell	Survey, Phoe or part parish	nix Park, Dublin. Likewise, whole es were transferred to other counties Dunamon, formerly in Ballymoe,
Lickerrig	Athenry Dunkellin Loughrea	was annexed Roscommon. transfer of the barony, conta	to the barony of the same name in A more striking instance is the e whole parish of Clonrush, Leitrim ining close on 12,000 acres, to the
Monivea	{Clare Kilconnell Tiaquin	to this county belonging to to county Ma	Inishcaltra parish was also annexed with islands in Lough Derg formerly Kilbarron parish. Transfer of lands tyo was also made; on the other as to county Galway would appear
Moylough	{Killian Tiaquin	to be included of Ballinasloe, of Creagh, w	I in that part of the Urban District east of the river Suck, in the parish ith the exception of a very small
Oranmore and islands	{Dunkellin Co. of town of Galway	townland call	R. C. S.







COUNTY OF GALWAY

Baronies 1

Part I					PART II				
				PAGE					PAGE
BALLINEHINCE (BALI	YNAHI	INCH)		13, 29	BELLAMOE (BALLYM	IOE) ½ 1	BARONY	*.*	163
ROSSE ½ BARONY	4.4	**	* *	23, 38	TEAQUIN (TIAQUIN)	**	**	173	, 267
ARRAN ½ BARONY	***	• •	••	37	LONGFORD) ,	177
KILTARTON		**		43	LEITRIM ½ BARONY	**	***	**	205
MUCKULLIN (MOYCU)	LLEN)	(*:*)	1906	57	DUNKELLIN			• •	227
CLARE	••		• •	85	KILLYAN (KILLIAN)	½ BAR	ONY		257
CLONMONOWNE (CLON		OWEN) ARONY		121	DUNMORE	***	**	(A. 4)	285
	2				ATHENREE (ATHENI	RY) 1 B	ARONY	25 >	311
KILLCONNELL		••		133	LOUGHREAGH & BAH	RONY	1474		329


¹The baronies in Part I are contained in volume 9 and those in Part II in volume 10 of the Quit Rent office series of books of Survey and Distribution in the Public Record office. All tables of contents in this volume have been added to the text.

...

COUNTY of GALWAY

Part I

					PAG
	BALLINEHINCE	••	• • 5	**	13, 2
	ROSSE ½ BARONY		••		23, 3
	ARRAN 1 BARONY	**	••	».	3
Baronies of	KILTARTON			**	4.
	MUCKULLIN	**		••	5
	CLARE	20.00	cara:	19040	8
	CLONMONOWNE & B	SARONY	••	**	12
	KILLCONNELL		**		13



An Alphabet of part of ye County of Galway¹

PART I

BALLINEHINGE BARO	KILLCONNELL	Ballyamintan 58	Bodkelene 197	Carrowhekin
[also Ross & baro. & Arran]	21.000.000.000.000	Balamophod)	Balladunellie 200	Carrowkillie 21
**************************************	Attymanmore }225	Beaghe >59	Ballaghbane 202	Carrownacarga
A	Attymanbegg	Behe	Begery 202	Carrowgarue J
27	Ardnegnoe 233	Barnard ., 60	Ballaghcarde 203	Candughell
Arbera 4	Attydermott 234	Bolboy 60	The state of the s	Cossekillarie 24
Allice 5	Annabegg 238	Ballygegaine 61	The second secon	Carvocullin
Arkinny 7	Ahaskragh 242	Banasragh 64	CLONMCNOWNE	Cloohaderdaowen >28
Aetmorerieragh II		Ballakillin 65	To 11 1	Cloonecrech
Athagoodan	And the second section with the second	Ballylock ,. 66	Ballylyoge 205	Cleggin
Ackerisbeg }12	BALLINEHINCE BARO	Ballydergan66:68	Bracklone 206	Conge }30
A slaven and	[& Ross ½ Bar°]	Ballyhardigan 66	Balledonallan 206	Curragh
Assistant		Dellegellery	Balledonallan West 207	Creageacorcron 34
1 114	В	7 11 11 >00	Ballamabilly 208	Carroccale
111		D-Harakand Ca	Bearneboy }209	235
Andrews	Byrh I	Dellandinon	Danienciogn	
220	Begagh 2	7.11 / 1	Ballentobber 210	
4 1 1 1 1 1 1 1 1 1 1 1 1 1 1 1 1 1 1 1	Benabeale	Ballyturrin j	Ballendolahan 212	
	Belanahince } 3		Ballynow 214	
1.4	Beananang	Mercennic	Back 216	
Alebrack 31	Ballenahinch 4	MUCKULLIN		
Ardaland 35	Ballynumgan 5	71.0		Cartronbeg 41
Ardagh }36	Bearnenoran 8	Bogh Cony }72	KILLCONNELL	Cangarrow }41
777777777	Beartrough			
Arran Ile 37	T 11 1 2 9	Ballinnany 72: 76	[Ballenclogh 209]	Crumlyn
	77 -17	Boltegrane 73	Ballynabannaba 222	Cappanaholty }42
		Boffy 76	Ballydoogane 223	Cappanaholt J
KILLTARTAN	Bonavanmuck 14	Ballmanykillegeille 76	Bog in Controversy 223	
	Behannagh 16	Beaneorran 81	Bracklone 224	
Arvaladuffe 60	Barkromlin 16	Baslick 85	Benbegg 227	* automobile to the
Ardvinegogie	Brynan 17	Bleannor 81	Barneboy	KILLTARTAN
Amagh 61	Bonnaveskan 18	Bunnagippane 87	Ballintubber 3231	
Ardmylowan 62	Ballymaglanhy	Batlick 94	Barnenemeshane 233	Corboy 48
Ardgossane 66:67	Brendrum >20	Bunknock 94: 95	Belleghteragh 236:237	Caranemadra 49
Anabrack 68	Ballymaguine	Bellagh 101	Ballenehowen 236	Claumian
The state of the s	Ballynekill23:28	Boylestrean 102	Rallyborgana	0 11
	Banoage }25	and the second s	Bunnawaue 241	C
MUCKULLIN	Barre \(\frac{1}{2} \)		Dunia du Company	Comment
Muckullin	Barre 5 ²³ Bonoune 31	Ballemallgorm 112:114	Duna water in the state of the	Carconagh
10.0	Bonoune 31			Carconagh }51
Ath Cone 57	Bonoune 31 Balleloy 31:33	Ballemallgorm 112:114	С	Carconagh
Ath Cone 57 Aghnower 77	Bonoune		С	Carconagh
Ath Cone	Bonoune	Ballemallgorm 112:114	C Ballinehince	Carconagh
Ath Cone	Bonoune	Ballemallgorm . 112:114 CLARE Ballencooe	С	Carconagh 51 Cappobeg
Ath Cone	Bonoune	CLARE Ballencooe Ballenagh	C Ballinehince [& Ross ½ bar°]	Carconagh
Ath Cone	Bonoune 31 Balleloy 31:33 Ballylemy 32 Ballenlooby 33 Ballymackannole 34 Ballymackanoola 35 Ballicare 35	Ballemallgorm 112:114 CLARE Ballencooe } 128 Ballenagh } 128	C Ballinehince [& Ross ½ bar°] Clunely I	Carconagh
Ath Cone 57 Aghnower 77 Aghnanower 77 Attyfinen 77 Ardnassellagh 79 Ardirryneglearragh 94 Annagh 97 98: 107	Bonoune 31 Balleloy 31:33 Ballylemy 32 Ballenlooby 33 Ballymackannole 34 Ballymackanoola 35 Ballicare 35 Ballynonagh	Ballemallgorm 112:114 CLARE Ballencooe } 128 Ballenagh } 128 Blenadoranighter } 129	C BALLINEHINCE [& Ross ½ bar°] Clunely t Collovoynish t	Carconagh
Ath Cone 57 Aghnower 77 Aghnanower 77: 79 Attyfinen 77 Ardnassellagh 79 Ardirryneglearragh 94 Annagh 97: 98: 107 Attieshoan 101	Barre	CLARE Ballenallgorm 112:114 CLARE Ballencooe } 128 Ballenagh } 129 Blenadoranighter } 129 Bullan 138	C BALLINEHINCE [& Ross ½ bar°] Clunely I Collovoynish I Casell 2	Carconagh 51
Ath Cone 57 Aghnower 77 Aghnanower 77 Attyfinen 77 Ardnassellagh 79 Ardirryneglearragh 94 Annagh 97 98: 107	Barre Bonoune Bonoune Balleloy Balleloy Ballylemy Ballylemy Ballymackannole Ballymackannole Ballymackanola	CLARE Ballenallgorm . 112:114 CLARE Ballencooe	C BALLINEHINCE [& Ross ½ bar°]	Carconagh
Ath Cone 57 Aghnower 77 Aghnanower 77: 79 Attyfinen 77 Ardnassellagh 79 Ardirryneglearragh 94 Annagh 97: 98: 107 Attieshoan 101	Bonoune 31 Balleloy 31:33 Ballylemy 32 Ballenoby 33 Ballymackannole 34 Ballymackannole 35 Ballynackannole 36 Ballynacka	CLARE Ballenallgorm . 112:114 CLARE Ballencooe	C BALLINEHINCE [& Ross ½ bar°] Clunely I Collovoynish I Casell 2	Carconagh 51
Ath Cone 57 Aghnower 77 Aghnanower 77 Attyfinen 77 Ardnassellagh 79 Ardirryneglearragh 94 Annagh 97 Attieshoan 101 Alencloon 102	Bonoune 31 Balleloy 31:33 Ballylemy 32 Ballenlooby 33 Ballymackannole 34 Ballymackanoola 35 Ballymackanoola 35 Ballynagh 39 Ballyvian 39 Ballindullagh 39 Banuban 340	CLARE CLARE CLARE CLARE	C BALLINEHINCE [& Ross ½ bar°] Clunely	Carconagh
Ath Cone 57 Aghnower 77 Aghnanower 77: 79 Attyfinen 77 Ardnassellagh 79 Ardirryneglearragh 94 Annagh 97: 98: 107 Attieshoan 101	Bonoune 31 Balleloy 31:33 Ballylemy 32 Ballenlooby 33 Ballymackannole 34 Ballymackannole 35 Ballicare 35 Ballynonagh 39 Ballyvian 39 Ballindullagh 39 Banuban 30 Barerumlyn 42	Clare Clar	C BALLINEHINCE [& Ross ½ bar°] Clunely	Carconagh
Ath Cone 57 Aghnower 77 Aghnanower 77: 79 Attyfinen 77 Ardnassellagh 79 Ardirryneglearragh 94 Annagh 97: 98: 107 Attieshoan 101 Alencloon 102	Barre Bonoune Bonoune Balleloy Balleloy Ballylemy Ballylemy Ballynackannole Ballymackannole Ballymackanoola Ballicare Ballynonagh Ballyvian Ballindullagh Banuban Bohan Barrumlyn Barcrumlyn Barcrumlyn Barrumlyn 42	Clare Clare Ballenallgorm 112:114	C BALLINEHINCE & Ross ½ bar°	Carconagh
Ath Cone	Bonoune 31 Balleloy 31:33 Ballylemy 32 Ballenlooby 33 Ballymackannole 34 Ballymackannole 35 Ballicare 35 Ballynonagh 39 Ballyvian 39 Ballindullagh 39 Banuban 30 Barerumlyn 42	Clare Clar	C BALLINEHINCE [& Ross ½ bar°] Clunely I Collovoynish I Casell 2 Coolnacarter 3 Clonbege 4 Crosterore 4	Carconagh
Ath Cone	Barre Bonoune Bonoune Balleloy Balleloy Ballylemy Ballylemy Ballynackannole Ballymackannole Ballymackanoola Ballicare Ballynonagh Ballyvian Ballindullagh Banuban Bohan Barrumlyn Barcrumlyn Barcrumlyn Barrumlyn 42	Clare Clar	C BALLINEHINCE & Ross ½ bar°	Carconagh
Ath Cone	Bonoune 31 Balleloy 31:33 Ballylemy 32 Ballenlooby 33 Ballynackannole 34 Ballymackanoola 35 Ballicare 35 Ballynonagh 39 Ballyvian 39 Ballindullagh 39 Banuban 30 Barerumlyn 42 Bollnemuck 45	Clare Clar	C BALLINEHINCE [& Ross ½ bar°] Clunely	Carconagh Carncullin State Sta
Ath Cone	Barre	Ballemallgorm 112:114 CLARE Ballencooe } 128 Ballenagh } 129 Blenadoranighter } 129 Bullan 138 Ballyclasse 151 Ballyculgan 154 Ballyculgan 154 Ballyculgan 154 Ballyculgan 154 Ballyculgan 155 Ballahene 158	C BALLINEHINCE & Ross ½ bar°	Carconagh
Ath Cone 57 Aghnower 77 Aghnanower 77 Attyfinen 77 Ardnassellagh 79 Andirryneglearragh 94 Annagh 97 Attieshoan 101 Alencloon 102 CLARE Ardigowle 133 Ardnasaddan 135 Annagh {136 Ardskea 139	Bonoune 31 Balleloy 31:33 Ballylemy 32 Ballenoby 33 Ballymackannole 34 Ballymackannole 35 Ballymackannole 35 Ballynackannole 35 Ballynackannole 36 Ballynackannole 36 Ballynackannole 37 Ballynacka	Ballemallgorm 112:114 CLARE Ballencooe } 128 Ballenagh } 129 Blenadoranighter } 129 Bullan 138 Ballyclasse 151 Ballyculgan 154 Ballyculgan 154 Ballyculgan 154 Ballyculgan 154 Ballyculgan 155 Ballahene 158	C BALLINEHINCE & Ross ½ bar°	Carconagh S1 Cappobeg Cappobeg Cappamore S1 : 67 : 71 Carrarernan S2 Carronlissy S4 Carrowcurra Cappavarna S5 Crannan Coole Cregnahill S6 Carkir Carrobone S7 Caroknock Castletowne S7 Clouncart Clouncart Clounbrack Carown S8 Carown S6 Carown S6 Carown S7 Carown S8 Caromacrush Carown S6 Caromacrush Carown S6 Caromacrush Carown S6 Caromacrush Carown
Ath Cone	Bonoune 31 Balleloy 31:33 Ballylemy 32 Ballenlooby 33 Ballymackannole 34 Ballymackanoola 35 Ballymackanoola 35 Ballynonagh 39 Ballyvian 39 Ballindullagh 39 Banuban 30 Barerumlyn 42 Barerumlyn 42 Bollnemuck 45 KILLTARTAN Ballybranningan 349	Clare Clar	C BALLINEHINCE & Ross ½ bar°	Carconagh Carncullin S1 Cappobeg Cappobeg Cappamore S1:67:71 Carrarernan S2 Carronlissy S4 Carrowcurra Cappavarna Cappavarna Cappavarna Carlonan Coole Cregnahill S6 Carkir Carrobone S7 Caroknock S7 Castletowne S7 Clouncart Clounbrack Carown Carown Cargan S9 S9 S9 S9 S9 S9 S9 S
Ath Cone 57 Aghnower 77 Aghnanower 77 Attyfinen 77 Ardnassellagh 79 Ardirryneglearragh 94 Annagh 97 Attieshoan 101 Alencloon 102 CLARE Ardigowle 133 Ardnasaddan 135 Annagh {136 Ardskea 139 Annabally 142 Ackine 146	Bonoune 31 Balleloy 31:33 Ballylemy 32 Ballenlooby 33 Ballymackannole 34 Ballymackanoola 35 Ballymackanoola 35 Ballynagh 39 Ballyvian 39 Ballicare 35 Ballyvian 40 Banuban 40 Barerumlyn 42 Barerumlyn 42 Bollnemuck 45 KILLTARTAN Ballybranningan 349 Bathincarro 349	Clare Clar	C BALLINEHINCE & Ross ½ bar°	Carconagh S1 S1
Ath Cone 57 Aghnower 77 Aghnanower 77 Aghnanower 77 Attyfinen 77 Ardnassellagh 79 Ardirryneglearragh 94 Annagh 97: 98: 107 Attieshoan 101 Alencloon 102 CLARE Ardigowle 133 Ardnasaddan 135 Annagh {136 186 Ardskea 139 Annabally 142 Ackine 146 Ardenten 147	Bonoune 31 Balleloy 31:33 Ballylemy 32 Ballenoby 33 Ballymackannole 34 Ballymackanola 35 Ballymackanola 35 Ballynonagh 39 Ballyvian 39 Ballindullagh 40 Banuban 40 Barerumlyn 42 Barcrumlyn 42 Barcrumlyn 42 Barcrumlyn 45 KILLTARTAN Ballybranningan 349 Ballygilligagh 51	CLARE CLAR	C Ballinehince [& Ross ½ bar°]	Carconagh Carncullin Standard Standa
Ath Cone	Bonoune 31 Balleloy 31:33 Ballylemy 32 Ballenlooby 33 Ballymackannole 34 Ballymackanoola 35 Ballymackanoola 35 Ballynonagh 39 Ballyvian 39 Ballyvian 40 Banuban 40 Barcrumlyn 42 Barcrumlyn 42 Bollnemuck 45 KILLTARTAN Ballybranningan 349 Ballygilligagh 351 Ballybuck 51	Clare Clar	C BALLINEHINCE & Ross ½ bar°	Carconagh Carncullin S1 Cappobeg Cappobeg Cappamore S1 : 67 : 71 Carrarernan S2 Carronlissy S4 Carrowcurra Cappavarna S5 Crannan Coole Cregnahill S6 Carkir Carrobone S7 Caroknock Castletowne S7 Clouncart Clounbrack Carown Carown Caragan Caragan Clounhae Caramarteen Carocule C60 Carocule C60
Ath Cone	Barre	Clare Clar	C BALLINEHINCE & Ross ½ bar°	Carconagh
Ath Cone 57 Aghnower 77 Aghnanower 77 Aghnanower 77 Attyfinen 77 Ardnassellagh 79 Ardirryneglearragh 94 Annagh 97: 98: 107 Attieshoan 101 Alencloon 102 CLARE Ardigowle 133 Ardnasaddan 135 Annagh {136 I86 Ardskea 139 Annabally 142 Ackine 146 Ardenten 147 Annaghkine 151 Annagkeene 151: 152 Adderdavane 163: 166	Barre Bonoune 31 Balleloy 31:33 Ballylemy 32 Ballenlooby 33 Ballymackannole 34 Ballymackanola 35 Ballymackanola 35 Ballynagh 39 Ballyvian 39 Ballyvian 39 Ballindullagh 40 Banuban 40 Barerumlyn 42 Barcrumlyn 42 Barcrumlyn 42 Barcrumlyn 42 Ballybranningan 45 KILLTARTAN Ballybranningan 349 Ballybranningan 349 Ballybranningan 351 Ballybranningan 352 Ballybranningan 352 Ballybranningan 353 Ballybranningan	Clare Clar	C BALLINEHINCE [& Ross ½ bar°]	Carconagh Carncullin S1 Cappobeg Cappobeg Cappamore S1:67:71 Carrarernan S2 Carronlissy S4 Carrowcurra Cappavarna S5 Crannan Coole Cregnahill S6 Carkir Carrobone S7 Carrobone S7 Castletowne S7 Clouncart Clounbrack Caronacrush Carown Cragan Cragan Caramarteen Caramarteen Carocule Carobosheda Crege Caronacrusf Caroundiffe Caramarteen Carocule Carobosheda Crege Caronacrusf Caromarteen Carocule Caromarteen Caromarteen
Ath Cone 57 Aghnower 77 Aghnanower 77 Aghnanower 77 Attyfinen 77 Ardnassellagh 79 Ardirryneglearragh 94 Annagh 97: 98: 107 Attieshoan 101 Alencloon 102 CLARE Ardigowle 133 Ardnasaddan 135 Annagh { 136 I86 Ardskea 139 Annabally 142 Ackine 146 Ardenten 147 Annaghkine 151: 151 Annagkeene 151: 152 Adderdavane 163: 166 Addardavore 165	Barrendry 31 Balleloy 31:33 Ballylemy 32 Ballenlooby 33 Ballylemy 33 Ballylemy 33 Ballylemy 33 Ballylemy 33 Ballymackannole 34 Ballymackanoola 35 Ballynackanoola 35 Ballynonagh 39 Ballyvian 39 Ballyvian 40 Banuban 40 Banuban 40 Barerumlyn 42 Barcrumlyn 42 Barcrumlyn 42 Barcrumlyn 42 Ballymackanoola 35 Ballybranningan 40 Ballybranningan 42 Ballybranningan 45 KILLTARTAN Ballybranningan 49 Ballybranningan 51 Ballymachakill 52 Ballynaghan 353 Ballymachakill 52 Ballynaghan 353	Clare Clar	C BALLINEHINCE [& Ross ½ bar°]	Carconagh Carncullin Standard Standa
Ath Cone	Barrer Bonoune Bonoune Balleloy Balleloy Balleloy Balleloy Ballylemy Ballymackannole Ballymackannole Ballymackannole Ballymackannole Ballynackannole Ballynackannole Ballynackannole Ballyvian Ballindullagh Banuban Bohan Barerumlyn Barerumlyn Barerumlyn Barerumlyn Ballymackannole Ballybanningan Ballybuck Ballymachakill	Clare Clar	C BALLINEHINCE & Ross ½ bar°	Carconagh Carncullin S1 Cappobeg Cappobeg Cappamore S1 : 67 : 71 Carrarernan S2 Carronlissy S4 Carrowcurra Cappavarna S5 Crannan Coole Cregnahill S6 Carkir Carrobone S7 Caroknock Castletowne S7 Clouncart Clounbrack Carown Cragan Carown Cragan Carown Cragan Carown Caramarteen Carcoule Carobosheda Crege Carnanduffe Caronrice Caronrice
Ath Cone	Bonoune 31 Balleloy 31:33 Ballylemy 32 Ballenlooby 33 Ballymackannole 34 Ballymackanola 35 Ballymackanola 35 Ballynonagh 39 Ballyvian 39 Ballindullagh 39 Banuban 40 Barerumlyn 42 Barerumlyn 42 Bollnemuck 45 KILLTARTAN Ballybranningan 349 Ballymachakill 52 Ballymachakill 53 Ballymachakill 52 Ballymachakill 52 Ballymachakill 53 Ballymachakill 54	Clare Clar	C BALLINEHINCE & Ross ½ bar°	Carconagh Carncullin S1 Cappobeg Cappobeg Cappamore S1 : 67 : 71 Carrarernan S2 Carronlissy S4 Carrowcurra Cappavarna S5 Crannan Coole Cregnahill S6 Carkir Carrobone S7 Caroknock Castletowne Clouncart Clounbrack Caromacrush Carown Cragan Cargan Caramarteen Caroule Caroule Caroundiffe Carouncie Caronorice Carreen Carreen Carreen Carreen Carreen Carreen Carternal Carreen Carreen Carternal Carreen Carreen Carternal Carreen Carreen Carreen Carternal Carreen Carreen Carreen Carternal Carreen Carreen Carreen Carternal Carreen Carree
Ath Cone	Bonoune 31 Balleloy 31:33 Ballylemy 32 Ballenlooby 33 Ballylemy 33 Ballylemy 33 Ballylemy 33 Ballylemy 33 Ballylemy 33 Ballymackannole 34 Ballymackanoola 35 Ballymackanoola 35 Ballynonagh 39 Ballyvian 39 Ballindullagh 40 Banuban 40 Barerumlyn 42 Barcrumlyn 42 Bollnemuck 45 KILLTARTAN Ballybranningan 44 Ballybranningan 45 Ballybuck 45 Ballymachakill 52 Ballymachakill 52 Ballymachakill 52 Ballymachakill 53 Ballymachakill 53 Ballymachakill 53 Ballymonean Ballymonean Ballymonean Ballymonean Ballyhida	Clare Clar	C BALLINEHINCE & Ross ½ bar°	Carconagh Carncullin S1 Cappobeg Cappobeg Cappamore S1 : 67 : 71 Carrarernan S2 Carronlissy S4 Carrowcurra Cappavarna Cappavarna Cappavarna Cappavarna Caranan Coole Cregnahill S6 Carrobone S7 Carrobone S7 Caroknock Carstletowne S7 Clouncart Clouncart Clouncart Clouncart Carown Caramarteen Caroune Caramarteen Caroune Caronorice Carreen Carraghmack Carraghma
Ath Cone	Barre	Clare Clar	C BALLINEHINCE & Ross ½ bar°	Carconagh
Ath Cone	Bonoune 31 Balleloy 31:33 Ballylemy 32 Ballenlooby 33 Ballymackannole 34 Ballymackanola 35 Ballymackanola 35 Ballymackanola 35 Ballynackanola 36 Ballynachan 39 Ballynick 40 Ballybranningan 42 Barcrumlyn 42 Barcrumlyn 42 Barcrumlyn 42 Barcrumlyn 42 Barcrumlyn 45 KILLTARTAN Ballybranningan 36 Ballybranningan 37 Ballybranningan 37 Ballybranningan 38 Ballybranningan 38 Ballybrannin	Clare Clar	C BALLINEHINCE & Ross ½ bar°	Carconagh Carncullin S1 Cappobeg Cappamore S1 : 67 : 71 Carrarernan S2 Carronlissy S4 Carrowcurra Cappavarna S5 Carnonan Coole Cregnahill S6 Carcobone S7 Caroknock Caroknock Caroknock Castletowne S7 Clouncart Clounbrack Carown Cragan Cragan Carown Cragan Carown Cragan Carowne Caramarteen Carcole Carobosheda Crege Carnanduffe Carnanduffe Carnanduffe Carnanduffe Carraghmack Maghane Carrings Carrings Carrings Carcole Carrings Carrings Carrings Carrings Carrings Carrings Carrings Carrings Carrings Carronorice Carrings Carrings Carrings Carronorice Carrings Carrings Carrings Carronorice Carrings Carrings Carrings Carronorice Carrings Carronorice Carrings Carrings
Ath Cone	Bonoune 31 Balleloy 31:33 Ballylemy 32 Ballenlooby 33 Ballymackannole 34 Ballymackanola 35 Ballymackanola 35 Ballynackanola 36 Ballynackanola 36 Ballynackanola 36 Ballynackanola 36 Banuban 39 Banuban 40 Banuban 42 Barcrumlyn 42 Barcrumlyn 42 Barcrumlyn 42 Bollnemuck 45 KILLTARTAN Ballybranningan 34 Ballybranningan 35 Ballybuck 351 Ballymachakill 52 Ballymachakill 52 Ballymachakill 52 Ballymachakill 52 Ballymachakill 52 Ballynachakill 52 Ballymachakill 53 Ballymachakill 52 Ballymachakill 52 Ballymachakill 52 Ballymachakill 52 Ballymachakill 53 Ballymachakill 52 Ballymachakill 52 Ballymachakill 52 Ballymachakill 52 Ballymachakill 52 Ballymachakill 53 Ballymachakill 54 Ballymachakill 53 Ballymachakill 52 Ballymachakill 53 Ballymachakill 54 Ballymachakill 54 Ballymachakill 55 Ballymachakill 55 Ballymachakill 52 Ballymachakill 52 Ballymachakill 52 Ballymachakill 53 Ballymachakill 52 Ballymachakill 53 Ballymachakill 52 Ballymachakill 53	Clare Clar	C BALLINEHINCE	Carconagh Carncullin Sti Cappobeg Cappobeg Cappamore Sti:67:71 Carrarernan Sti:67:71 Carrarernan Sti:67:71 Carrarernan Sti:67:71 Carronlissy Sti Sti Carrowcurra Sti Cappavarna Sti Carnanan Sti Carnanan Sti Sti Carcolone Sti Sti Carcolone Sti Sti Carcolone Sti Sti Carcolone Sti St
Ath Cone	Bonoune 31 Balleloy 31:33 Ballylemy 32 Ballenlooby 33 Ballymackannole 34 Ballymackanola 35 Ballymackanola 35 Ballynackanola 35 Ballynackanola 35 Ballynackanola 35 Ballynackanola 36 Ballynackanola 37 Ballynackanola 39 Ballynackanola 39 Ballynachan 39 Ballynachan 30 Barerumlyn 42 Barcrumlyn 42 Barcrumlyn 42 Bollnemuck 45 KILLTARTAN Ballybranningan 349 Ballybranningan 35 Ballymachakill 52 Ballynachakill 52 Ballynachakill 52 Ballynachakill 52 Ballynachakill 53 Ballymonean 36 Ballyhida 36 Ballynow 36 Ballymow 31 Ballymow 32 Ballymow 34 Bal	Clare Clar	C BALLINEHINCE	Carconagh S1 Carpobeg Cappobeg Cappamore S1 : 67 : 71 Carrarernan S2 Carronlissy S4 Carrowcurra Cappavarna S5 Crannan Coole Cregnahill S6 Carrobone S7 Carrobone S7 Caroknock Castletowne S7 Clouncart Clounbrack Caronacrush Carown Cragan Carown Cragan Carounae Carranahuffe Caronorice Carreen Carraghmack Maghane Carrings Caperilla Clouneen Caramae Carounae Carounae Carounae Carounae Carrings Caperilla Clouneen Carounae Carounae
Ath Cone	Bonoune 31 Balleloy 31:33 Ballylemy 32 Ballenlooby 33 Ballymackannole 34 Ballymackanola 35 Ballymackanola 35 Ballynackanola 35 Ballynachan 39 Ballynian 40 Banuban 40 Banuban 40 Barerumlyn 42 Barcrumlyn 42 Barcrumlyn 42 Barcrumlyn 42 Barcrumlyn 45 KILLTARTAN Ballybranningan 349 Ballybranningan 35 Ballybuck 351 Ballybuck 351 Ballynachakill 52 Ballynachakill 52 Ballynachakill 52 Ballynachakill 53 Ballynachakill 54 Ballynachakill 54 Ballynachakill 54 Ballynachakill 54 Ballynachakill 54 Ballynachakill 554 Ballynachakill 556	Clare Clar	C BALLINEHINCE	Carconagh Carncullin S1 Cappobeg Cappobeg Cappamore S1 : 67 : 71 Carrarernan S2 Carronlissy S4 Carrowcurra Cappavarna S5 Carnanan Coole Cregnahill S6 Carcobone S7 Caroknock Caroknock Caroknock Castletowne S7 Clouncart Clouncart Clounbrack Carown Cragan Cragan Cragan Carown Cragan Carowne Carowne Carowne Caroule Carobosheda Crege 61 : 63 : 64 Carnanduffe Carnanduffe Carnanduffe Carraghmack Maghane Carrings Caperilla Clouneen Cahirbroder S63 C63 C63 C64 Carrings Caperilla Clouneen Cahirbroder S63 C64 C64 C64 C65 C65
Ath Cone	Bonoune 31 Balleloy 31:33 Ballylemy 32 Ballenlooby 33 Ballymackannole 34 Ballymackanola 35 Ballymackanola 35 Ballymackanola 35 Ballynackanola 35 Ballynachan 39 Ballynachan 39 Barerumlyn 42 Barerumlyn 42 Barerumlyn 42 Barerumlyn 42 Barerumlyn 45 KILLTARTAN Ballybranningan 349 Ballybranningan 35 Ballybra	Clare Clar	C BALLINEHINCE	Carconagh 51 Carpobeg 51:67:71 Cappamore 51:67:71 Carrarernan 52 Carrowcurra 54 Carpowcurra 55 Carowcurra 55 Crannan 55 Crannan 56 Carkir 57 Caroknock 57 Caroknock 57 Clouncart 58 Caronacrush 58 Caronacrush 59 Clounhae 60 Caramarteen 60 Carocule 60 Caronocule 61:63:64 Carrannduffe 61:63:64 Carraghmack 61:63:64 Carraghmack 61:63:64 Carrings 62 Carrings 62 Carrings 62 Caperilla 63 Caperilla 60 Cahirbroder 66
Ath Cone	Bonoune 31 Balleloy 31:33 Ballylemy 32 Ballenlooby 33 Ballymackannole 34 Ballymackanoola 35 Ballymackanoola 35 Ballynackanoola 36 Ballynackanoola 36 Ballybranningan 40 Barcrumlyn 42 Bollnemuck 45 KILLTARTAN Ballybranningan 349 Ballybranningan 35 Ballybranningan 35 Ballymackakill 52 Ballymackakill 52 Ballymackakill 52 Ballymackakill 52 Ballymackakill 52 Ballymackakill 52 Ballymackakill 53 Ballymackakill 54 Ballymackakill 55 Ballymackakill 52 Ballymackakill 55 Bally	Clare Clar	C BALLINEHINCE	Carconagh 51 Carpobbeg 51:67:71 Cappamore 51:67:71 Carrarernan 52 Carrowcurra 54 Carpowcurra 55 Cappavarna 55 Crannan 56 Crachir 57 Carkir 57 Caroknock 57 Caroknock 57 Caroknock 58 Caronacrush 58 Caronacrush 59 Clounbrack 60 Carounacrush 60 <
Ath Cone	Bonoune 31 Balleloy 31:33 Ballylemy 32 Ballenlooby 33 Ballymackannole 34 Ballymackanola 35 Ballymackanola 35 Ballymackanola 35 Ballynackanola 35 Ballynachan 39 Ballynachan 39 Barerumlyn 42 Barerumlyn 42 Barerumlyn 42 Barerumlyn 42 Barerumlyn 45 KILLTARTAN Ballybranningan 349 Ballybranningan 35 Ballybra	Clare Clar	C BALLINEHINCE	Carconagh 51 Carpobeg 51:67:71 Cappamore 51:67:71 Carrarernan 52 Carrowcurra 54 Carpowcurra 55 Carowcurra 55 Crannan 55 Crannan 56 Carkir 57 Caroknock 57 Caroknock 57 Clouncart 58 Caronacrush 58 Caronacrush 59 Clounhae 60 Caramarteen 60 Carocule 60 Caronocule 61:63:64 Carrannduffe 61:63:64 Carraghmack 61:63:64 Carraghmack 61:63:64 Carrings 62 Carrings 62 Carrings 62 Caperilla 63 Caperilla 60 Cahirbroder 66

Clonkillteen				Authorities Annual Contractor
0 : 1:	Crevaghbane 131	Cair Morris 190	Caronaclogh 224	Drumym \\\\\\\\\\\\\\\\\\\\\\\\\\\\\\\\\
Carindrigan >68	Coolereagh 132	Craigglaishe	Caronareagh 224	Druimm 5
Carkendrigan	Cloncurry 133	Corkeangh [191	Caromore	Derelehane 42
0 11 1	Clundahamper \ 133	Clondreaugh	Carocoole	Drumdangen43:45
Controversy in Killtomas			Coolenapore	Drumdangenmore 44
			0	
parish 70:71	Croghbane 134:137	Cairgall 192		
Clonkillin \71	Carrowmore 134: 137: 162	Cloghoolnaghagh 194	Capnasrow	Drummyne 45
Corragh	Cappaghgarue 141	Cloghwoolnaghee 194	Cloneagh	Dowlitter 14:45:46
	Corbally 142	Cloughan	Calldroughbod 226	Derry 47
	Castlehacket 143	Curramore [195	Clonbenes 227	
Muckullin	Calldragh 143:153	Caragar	Corbane 228	
INCOMODDIN.		Carabeg	Crassemocrim 228	KILLTARTAN
Clarit sulares 22	A TOTAL OF THE PARTY OF THE PAR		Carrowmore 229:236	CONSTRUCTION OF THE PROPERTY O
Clogherlary 73	Caughermackinally 147			Dowras 48
Cloghernegone 74	Claughwally 147	Cahernaknafert	Carrowmoonagh 230	
Carrownegannagh 75	Carrownacroy 148	Caherepleen 197	Carrowmacknuttully 230	Dungorey 50
Carrowrore 75	Cabegtougher \149	Clumkeen	Carrowgowen 231	Drumon 51
Carrowandillare \ \76	Carrowmckibby 5	Caromary	Coreneeny 231	Derhallin 54
Carrowkinsleeny 5	Clarrin 150	Carnamoe	Carrowmeanagh 232	Dromett 56
Clooncomorryn 80	Carrokeele 153:161:163:175	Caraboy >198	Cappagh 233	Dellincallin 58
Carrollin 81	Carnahene 153:154:155	Carmard	Cullnemoregan 234	Downan 59
Cultonia			Calldragh 234	Drumlee 61
			C1	n
Commas	Carrowkeele 157:158	Carrownetullogh 200		
Commascroume }83	Carrynyard 158	Cahirhugh 201	Cultymurroghy 235	Dromskenan 64
Commaslicky	Carranargard 158	Carrownodane	Cullole	Dunneskenan J
Commasoreavy	Clownbeny 159	Carrowtowell }201	Corecorke 237	Drumbannell 66
Carrynagh \84	Carromore 159	Carrowbane	Castlegare 239	Drumconnagh67:71
Criggane	Clownanasse	Carroward	Cloonbannow 239	Derrykeele 71
Cloghernekeorna 86	Carrantampill [161	Carrowbeg	Correnarke 239	
Crognonion	2	0	Clonshee 239:240	
	Carronakilltrasse		0 1	MUCKULLIN
Cahirne 87	Carrowortonagh	Clonamore		MOCKOLLIN
Cahundolla 88	Cloone 163	Carrowneherick	Cunlaghard	D 110
Corre 89:90	Carrocloonlane ., 163	Carrowmarhinie \ 204	Clooncan >241	Derryvohilley 73
Cregg, 90:92	Cooleene 166	Cahirgarue 5	Cornamuckeallagh	Derrykeele 75
Carhuntobber \ 30	Carnahoone 167	Carrowreogh 196:203	Clunnecallis 242	Derrynea 75
Coorgarragh	Carrowbane 168		Clounegarre 243	Derryne 76
	0 .		Castelbinn 243:244	Dromnehone ,, 76
	0: 111	ALCOHOLD NO.	Cloneclonkan 243	Downish 79
Cleare 91:92	6	CLONMONOWNE		D 0-
Canrowre 92	Carronrean >168		The state of the s	Derrymore 85
Cangarraffe 95	Carrownonyn J	Coultymorogh \205	Clannagardan 245	Dirravanna 85
Cappaghnalarybany	Church Land 169:195	Cloonkeen }	Corralishine 246	Dirryneba
Carranmore >96	Carroncullyoy	01 1 1 1	Carrinloney 246	Dirreaghter \86
Carraduffe	Corleen > 169			Dirradda
Coolenecarty 97	Cockatone			Drymnyn 88
0 0	Cornasherin \ 170	Cappesegill 208	D	Dirryglinny 93
		Cornownoy 210		
Coshmemore 104				
	Carrowknockan 5	Clonekellis 211	BALLINEHINCE	Dirryhanck 94
Carboulle	Coolekerry 172	Clonekellis 211 Carrowcule 212	Ballinehince	Dirrudda
Carboulle }106	Coolekerry 172 Clare Abby 172:175	Carrowcule 212	Ballinehince [& Ross ½ bar°]	Dirrudda }95
Carboulle }106 Cludagh }	Coolekerry 172	Carrowcule 212 Crosconnell 212: 213	[& Ross ½ bar°]	Dirrudda Darradda Dirryherrybett Dirryherrybett
Carboulle }106 Cludagh }	Coolekerry 172 Clare Abby 172:175 Carreny 173	Carrowcule	[& Ross ½ bar°] Dereiregh 1	Dirrudda Darradda Dirryherrybett Drumnyfiny 95
Carboulle 106 Corculline 106 Cludagh 107	Coolekerry 172 Clare Abby 172:175 Carreny 173 Comon parcell 173	Carrowcule 212 Crosconnell 212: 213 Carrowmore 212 Carrowculebeg	[& Ross ½ bar°]	Dirrudda Darradda Dirryherrybett Drumnyfiny 95
Carboulle Corculline Cludagh Craghadooe Creaghdooe Creaghdooe Creaghdooe Creaghdooe Creaghdooe	Coolekerry 172 Clare Abby 172: 175 Carreny 173 Comon parcell 173 Common 174	Carrowcule 212 Crosconnell 212: 213 Carrowmore 212 Carrowculebeg 212 Clontoskert 213	[& Ross ½ bar°] Dereiregh 1	Dirrudda
Carboulle } 106 Corculline } 106 Cludagh } 107 Craghadooe } 107 Cliddagh }	Coolekerry 172 Clare Abby 172: 175 Carreny 173 Comon parcell 173 Common 174 Cargowne 175	Carrowcule	[& Ross ½ bar°] Dereiregh 1 Dullitter 2 Derevoriada 3	Dirrudda
Carboulle 106 Corculline 107 Clidagh 107 Creaghdooe 108 Cliddagh 108	Coolekerry 172 Clare Abby 173 Carreny 173 Comon parcell 173 Common 174 Cargowne 175 Cloonecaven 175: 176	Carrowcule	[& Ross ½ bar°] Dereiregh	Dirrudda Darradda Dirryherrybett Drumnyfiny Drumanyglogh Dunlabon Drumandare 98
Carboulle Corculline Cludagh Craghadooe Creaghdooe Cliddagh Clonduffe Carrymore Carrymore	Coolekerry 172 Clare Abby 173 : 175 Carreny 173 Comon parcell 173 Common 174 Cargowne 175 Cloonecaven 175 : 176 Carrowloughan 176	Carrowcule	[& Ross ½ bar°] Dereiregh	Dirrudda
Carboulle Corculline Cludagh Craghadooe Creaghdooe Cliddagh Clonduffe Carrymore Correbeg Clido	Coolekerry 172 Clare Abby 173 Carreny 173 Comon parcell 173 Common 174 Cargowne 175 Cloonecaven 175 Carrowloughan 176 Clangue 177	Carrowcule	[& Ross ½ bar°] Dereiregh 1 Dullitter 2 Derevoriada 3 Downe 8:9 Donnellreagh 9 Darisnanaue 14	Dirrudda Darradda Dirryherrybett Drumnyfiny Drumanyglogh Dunlabon Drumandare Drumnekille Dirrymeele 98 99
Carboulle Corculline Cludagh Craghadooe Cliddagh Clonduffe Carrymore Correbeg Cappaghmore	Coolekerry	Carrowcule 212 Crosconnell 212: 213 Carrowmore 212 Carrowculebeg 213 Clontoskert 213 Cappagh 215 Clonaslormagh 215 Clunscule 215 Calterehard 216	[& Ross ½ bar°] Dereiregh	Dirrudda Darradda Dirryherrybett Drumnyfiny Drumanyglogh Dunlabon Drumandare Drumnekille Dirrymeele Derrynicryry 95 97 98 98 98 99
Carboulle Corculline Cludagh Craghadooe Cliddagh Clonduffe Carrymore Correbeg Cappaghmore Corronolestrane	Coolekerry	Carrowcule	[& Ross ½ bar°] Dereiregh	Dirrudda Darradda Dirryherrybett Drumnyfiny Drumanyglogh Dunlabon Drumandare Drumnekille Dirrymeele Derrynicryry Dingan 95 97 98 98 98 99 99
Carboulle	Coolekerry	Carrowcule 212 Crosconnell 212: 213 Carrowmore 212 Carrowculebeg 213 Clontoskert 213 Cappagh 215 Clonaslormagh 215 Clunscule 215 Calterehard 216	[& Ross ½ bar°] Dereiregh	Dirrudda Darradda Dirryherrybett Drumnyfiny Drumanyglogh Dunlabon Drumandare Drumnekille Dirrymeele Derrynicryry Dingan Derrologhan 95 97 98 98 98 99 99 99 101 999
Carboulle	Coolekerry	Carrowcule 212 Crosconnell 212: 213 Carrowmore 212 Carrowculebeg 213 Clontoskert 213 Cappagh 5 Clonaslormagh 215 Cluragh 215 Clunscule 215 Calterehard 216 Charenaclusagh 217 Clunefane 217	[& Ross ½ bar°] Dereiregh I Dullitter 2 Derevoriada 3 Downe 8:9 Donnellreagh 9 Darisnanaue 14 Drumin 14:41:43 Deamindingan 14 Dirlaghan 15 Drummindiagh 15	Dirrudda
Carboulle	Coolekerry	Carrowcule 212 Crosconnell 212: 213 Carrowmore 212 Carrowculebeg 213 Clontoskert 213 Cappagh 215 Clonaslormagh 215 Curragh 215 Clunscule 215 Calterehard 216 Charenaclusagh 217 Clunefane 217 Caltreleagh 218	[& Ross ½ bar°] Dereiregh 1 Dullitter 2 Derevoriada 3 Downe 8:9 Donnellreagh 9 Darisnanaue 14 Drumin 14:41:43 Deamindingan 15 Drummindiagh 15 Derclehan 16	Dirrudda
Carboulle	Coolekerry	Carrowcule 212 Crosconnell 212: 213 Carrowmore 212 Carrowculebeg 213 Clontoskert 213 Cappagh 5 Clonaslormagh 215 Clurscule 215 Calterehard 216 Charenaclusagh 217 Clunefane 217 Caltreleagh 218 Carrowlumnagh 218	[& Ross ½ bar°] Dereiregh I Dullitter 2 Derevoriada 3 Downe 8:9 Donnellreagh 9 Darisnanaue 14 Drumin 14:41:43 Deamindingan 14 Dirlaghan 15 Drummindiagh 15	Dirrudda
Carboulle	Coolekerry	Carrowcule 212 Crosconnell 212: 213 Carrowmore 212 Carrowculebeg 213 Clontoskert 213 Cappagh 215 Clonaslormagh 215 Clunscule 215 Calterehard 216 Charenaclusagh 217 Clunefane 217 Caltreleagh 218 Carrowlumnagh 218 Currogh in Comon 219	[& Ross ½ bar°] Dereiregh 1 Dullitter 2 Derevoriada 3 Downe 8:9 Donnellreagh 9 Darisnanaue 14 Drumin 14:41:43 Deamindingan 14 Dirlaghan 15 Drummindiagh 15 Derclehan 16 Derien 18	Dirrudda
Carboulle	Coolekerry	Carrowcule 212 Crosconnell 212: 213 Carrowmore 212 Carrowculebeg 213 Clontoskert 213 Cappagh 215 Clonaslormagh 215 Clunscule 215 Calterehard 216 Charenaclusagh 217 Clunefane 217 Clunefane 218 Carrowlumnagh 218 Currogh in Comon 219 Caltraghleagh 220	[& Ross ½ bar°] Dereiregh	Dirrudda
Carboulle	Coolekerry	Carrowcule 212 Crosconnell 212: 213 Carrowmore 212 Carrowculebeg 213 Clontoskert 213 Cappagh 215 Clonaslormagh 215 Clunscule 215 Calterehard 216 Charenaclusagh 217 Clunefane 217 Caltreleagh 218 Carrowlumnagh 218 Currogh in Comon 219 Caltraghleagh 220 Clooining 220 C20 221	[& Ross ½ bar°] Dereiregh 1 Dullitter 2 Derevoriada 3 Downe 8:9 Donnellreagh 9 Darisnanaue 14 Drumin 14:41:43 Deamindingan 15 Dirlaghan 15 Drummindiagh 15 Derclehan 16 Derien 18 Derin 19:23 Dooraigh)	Dirrudda
Carboulle	Coolekerry	Carrowcule 212 Crosconnell 212: 213 Carrowmore 212 Carrowculebeg 213 Clontoskert 213 Cappagh 215 Clonaslormagh 215 Clunscule 215 Calterehard 216 Charenaclusagh 217 Clunefane 217 Clunefane 218 Carrowlumnagh 218 Currogh in Comon 219 Caltraghleagh 220	[& Ross ½ bar°] Dereiregh 1 Dullitter 2 Derevoriada 3 Downe 8:9 Donnellreagh 9 Darisnanaue 14 Drumin 14:41:43 Deamindingan 15 Dirlaghan 15 Drummindiagh 15 Derclehan 16 Derien 18 Derin 19:23 Dooraigh 10 Doaghty 21	Dirrudda
Carboulle 106 Corculline 106 Cludagh 107 Creaghadooe 107 Cliddagh 108 Clonduffe 108 Carrymore 110 Cappaghmore 111 Corronolestrane 112 Controversy 114 Cullragh 115 Callope 116 Carrownekill 118 Cancoolelum 119	Coolekerry	Carrowcule 212 Crosconnell 212: 213 Carrowmore 212 Carrowculebeg 213 Clontoskert 213 Cappagh 215 Clonaslormagh 215 Clunscule 215 Calterehard 216 Charenaclusagh 217 Clunefane 217 Caltreleagh 218 Carrowlumnagh 218 Currogh in Comon 219 Caltraghleagh 220 Clooining 220 C20 221	[& Ross ½ bar°] Dereiregh 1 Dullitter 2 Derevoriada 3 Downe 8:9 Donnellreagh 9 Darisnanaue 14 Drumin 14:41:43 Deamindingan 15 Drummindiagh 15 Drummindiagh 15 Derclehan 16 Derien 18 Derin 19:23 Dooraigh 21 Durus 21	Dirrudda
Carboulle	Coolekerry	Carrowcule 212 Crosconnell 212: 213 Carrowmore 212 Carrowculebeg 213 Clontoskert 213 Cappagh 215 Clonaslormagh 215 Clunscule 215 Calterehard 216 Charenaclusagh 217 Clunefane 217 Caltreleagh 218 Carrowlumnagh 218 Currogh in Comon 219 Caltraghleagh 220 Clooining 220 C20 221	[& Ross ½ bar°] Dereiregh 1 Dullitter 2 Derevoriada 3 Downe 8:9 Donnellreagh 9 Darisnanaue 14 Drumin 14:41:43 Deamindingan 15 Drummindiagh 15 Drummindiagh 15 Derclehan 16 Derien 18 Derin 19:23 Dooraigh 10 Doaghty 21 Dirrenchillin 26	Dirrudda
Carboulle	Coolekerry	Carrowcule 212 Crosconnell 212: 213 Carrowmore 212 Carrowculebeg 213 Clontoskert 213 Cappagh 215 Clonaslormagh 215 Curragh 215 Calterehard 216 Charenaclusagh 217 Clunefane 217 Caltreleagh 218 Carrowlumnagh 218 Currogh in Comon 219 Caltraghleagh 220 Clooining 220: 221 Cappagh 221	[& Ross ½ bar°] Dereiregh	Dirrudda
Carboulle .	Coolekerry	Carrowcule 212 Crosconnell 212: 213 Carrowmore 212 Carrowculebeg 213 Clontoskert 213 Cappagh 215 Clonaslormagh 215 Clunscule 215 Calterehard 216 Charenaclusagh 217 Clunefane 217 Caltreleagh 218 Carrowlumnagh 218 Currogh in Comon 219 Caltraghleagh 220 Clooining 220 C20 221	[& Ross ½ bar°] Dereiregh	Dirrudda
Carboulle	Coolekerry	Carrowcule 212 Crosconnell 212: 213 Carrowculebeg 212 Clontoskert 213 Cappagh 215 Clonaslormagh 215 Clunscule 215 Calterehard 216 Charenaclusagh 217 Clunefane 217 Caltreleagh 218 Carrowlumnagh 218 Currogh in Comon 219 Caltraghleagh 220 Clooining 220 Cappagh 221	[& Ross ½ bar°] Dereiregh 1 Dullitter 2 Derevoriada 3 Downe 8:9 Donnellreagh 9 Darisnanaue 14 Drumin 14:41:43 Deamindingan 15 Dirlaghan 15 Derummindiagh 15 Derclehan 16 Derien 19:23 Dooraigh 21 Doaghty 21 Dirrenchillin 26 Dawrus 21:26:27 Derrylahane 29 Dowhinan 32:35	Dirrudda
Carboulle	Coolekerry	Carrowcule 212 Crosconnell 212: 213 Carrowmore 212 Carrowculebeg 213 Clontoskert 213 Cappagh 215 Clonaslormagh 215 Curragh 215 Calterehard 216 Charenaclusagh 217 Clunefane 217 Caltreleagh 218 Carrowlumnagh 218 Currogh in Comon 219 Caltraghleagh 220 Clooining 220: 221 Cappagh 221	[& Ross ½ bar°] Dereiregh	Dirrudda
Carboulle	Coolekerry	Carrowcule 212 Crosconnell 212: 213 Carrowculebeg 212 Clontoskert 213 Cappagh 215 Clonaslormagh 215 Clunscule 215 Calterehard 216 Charenaclusagh 217 Clunefane 217 Clunefane 218 Carrowlumnagh 218 Currogh in Comon 219 Caltraghleagh 220 Clooining 220 Cappagh 221 KILLCONNELL	[& Ross ½ bar°] Dereiregh 1 Dullitter 2 Derevoriada 3 Downe 8:9 Donnellreagh 9 Darisnanaue 14 Drumin 14:41:43 Deamindingan 15 Dirlaghan 15 Derummindiagh 15 Derclehan 16 Derien 19:23 Dooraigh 21 Doaghty 21 Dirrenchillin 26 Dawrus 21:26:27 Derrylahane 29 Dowhinan 32:35	Dirrudda
Carboulle	Coolekerry	Carrowcule 212 Crosconnell 212: 213 Carrowmore 212 Carrowculebeg 213 Clontoskert 213 Cappagh 215 Clonaslormagh 215 Curragh 215 Calterehard 210 Charenaclusagh 217 Clunefane 217 Caltreleagh 218 Carrowlumnagh 218 Currogh in Comon 219 Caltraghleagh 220 Clooining 220 Cappagh 221 KILLCONNELL KILLCONNELL Cloonbrock Caltraghdunnane.	[& Ross ½ bar°] Dereiregh	Dirrudda
Carboulle	Coolekerry	Carrowcule 212 Crosconnell 212: 213 Carrowmore 212 Carrowculebeg 213 Clontoskert 213 Cappagh 215 Clonaslormagh 215 Clurragh 215 Calterehard 216 Charenaclusagh 217 Clunefane 217 Caltreleagh 218 Carrowlumnagh 218 Currogh in Comon 219 Caltraghleagh 220 Clooining 220 Cappagh 221 KILLCONNELL Cloonbrock Caltraghdunnane Cloonbiggine	[& Ross ½ bar°] Dereiregh	Dirrudda
Carboulle	Coolekerry	Carrowcule 212 Crosconnell 212: 213 Carrowmore 212 Carrowculebeg 213 Clontoskert 213 Cappagh 215 Clonaslormagh 215 Clurscule 215 Calterehard 216 Charenaclusagh 217 Clunefane 217 Caltreleagh 218 Carrowlumnagh 218 Currogh in Comon 219 Caltraghleagh 220 Clooining 220 Cappagh 221 KILLCONNELL Cloonbrock Caltraghdunnane Cloonbiggine Cloomackneion 222	[& Ross ½ bar°] Dereiregh	Dirrudda
Carboulle 106 Corculline 106 Cludagh 107 Creaghadooe 107 Cliddagh 108 Clonduffe 108 Carrymore 110 Cappaghmore 111 Corronolestrane 112 Controversy 114 Cullragh 115 Callope 116 Carrownekill 118 Cancoolelum 119 CLARE 121 Cooledurragh 121 Curruske 123 Carrowgeragh 123 Clowarboy 127 Carrowgownogh 128	Coolekerry	Carrowcule 212 Crosconnell 212: 213 Carrowculebeg 212 Clontoskert 213 Cappagh 215 Clonaslormagh 215 Clunscule 215 Calterehard 216 Charenaclusagh 217 Clunefane 217 Clurefane 218 Carrowlumnagh 218 Currogh in Comon 219 Caltraghleagh 220 Clooining 220 Cappagh 221 KILLCONNELL Cloonbrock Caltraghdunnane Cloonbiggine Cloonmackneion Cloonbrock Cooleranhagh	[& Ross ½ bar°] Dereiregh 1 Dullitter 2 Derevoriada 3 Downe 8:9 Donnellreagh 9 Darisnanaue 14 Drumin 14:41:43 Deamindingan 15 Dirlaghan 15 Derummindiagh 16 Derclehan 16 Derin 19:23 Dooraigh 21 Dorrenchillin 26 Dawrus 21:26:27 Derrylahane 29 Dowhinan 32:35 Donlahan 33 Doghan 35 Derrynacarragh 39 Dromouly 39:40 Dromgrassey 40	Dirrudda
Carboulle 106 Corculline 106 Cludagh 107 Creaghadooe 107 Cliddagh 108 Clonduffe 108 Carrymore 110 Carpaghmore 111 Corronolestrane 112 Controversy 114 Cullragh 115 Callope 1 Calloape 116 Carrownekill 118 Cancoolelum 119 CLARE Cooledurragh 121 Curruske 122 Carrowgeragh 123 Carrowgownogh 128 Castle Quarter 128:156	Coolekerry	Carrowcule 212 Crosconnell 212: 213 Carrowmore 212 Carrowculebeg 213 Clontoskert 213 Cappagh 215 Clonaslormagh 215 Clurragh 215 Cluscule 215 Calterehard 210 Charenaclusagh 217 Clunefane 218 Carrowlumnagh 218 Currogh 218 Currogh in Comon 219 Caltraghleagh 220 Clooining 220 Cappagh 221 KILLCONNELL KILLCONNELL Cloonbrock 221 Caltraghdunnane 222 Cloonbiggine 222 Cooleranhagh 222 Cobleragh 222	[& Ross ½ bar°] Dereiregh	Dirrudda
Carboulle 106 Corculline 106 Cludagh 107 Craghadooe 107 Cliddagh 108 Clonduffe 108 Carrymore 110 Carrymore 111 Correbeg 110 Cappaghmore 111 Corronolestrane 112 Controversy 114 Cullragh 115 Callope 3 Callope 3 Calliagh 116 Carrownekill 118 Cancoolelum 119 CLARE Cooledurragh Crevagh Curruske Carrowgeragh Curruske Carrowgeragh Clowarboy 123 Carrowgownogh 124 Castle Quarter 128:156 Clounluske Clounluske Clounluske Clounluske Carrowgownogh Carrowgownogh Carrowgownogh Carrowgownogh Carrowgownogh Carrowgownogh Carrowg	Coolekerry	Carrowcule 212 Crosconnell 212: 213 Carrowmore 212 Carrowculebeg 213 Clontoskert 213 Cappagh 215 Clonaslormagh 215 Clurragh 215 Cluscule 216 Calterehard 216 Charenaclusagh 217 Clunefane 217 Caltreleagh 218 Carrowlumnagh 218 Currogh in Comon 219 Caltraghleagh 220 Clooining 220: 221 Cappagh 221 KILLCONNELL Cloonbrock Caltraghdunnane Cloomackneion Cloomackneion Cloomackneion Cooleranhagh Cobleragh Carrowreogh Carro	[& Ross ½ bar°] Dereiregh	Dirrudda
Carboulle 106 Corculline 106 Cludagh 107 Creaghdooe 107 Cliddagh 108 Clonduffe 108 Carrymore 110 Cappaghmore 111 Corronolestrane 112 Controversy 114 Cullragh 115 Callope 115 Calliagh 116 Carrownekill 118 Cancoolelum 119 CLARE 121 Curruske 123 Carrowgeragh 123 Carrowgeragh 127 Carrowgownogh 128 Castle Quarter 128:156 Clounluske 130	Coolekerry	Carrowcule 212 Crosconnell 212: 213 Carrowmore 212 Carrowculebeg 213 Clontoskert 213 Cappagh 3 Clonaslormagh 215 Clunscule 215 Calterehard 216 Charenaclusagh 217 Clunefane 217 Caltreleagh 218 Carrowlumnagh 218 Currogh in Comon 219 Caltraghleagh 220 Clooining 220: 221 Cappagh 221 KILLCONNELL Cloonbrock Caltraghdunnane 221 Cloonmackneion 222 Cooleranhagh 222 Cobleragh 223: 224 Cloonetleue 223: 224	[& Ross ½ bar°] Dereiregh	Dirrudda
Carboulle 106 Corculline 106 Cludagh 107 Craghadooe 107 Cliddagh 108 Clonduffe 108 Carrymore 110 Carrymore 111 Correbeg 110 Cappaghmore 111 Corronolestrane 112 Controversy 114 Cullragh 115 Callope 3 Callope 3 Calliagh 116 Carrownekill 118 Cancoolelum 119 CLARE Cooledurragh Crevagh Curruske Carrowgeragh Curruske Carrowgeragh Clowarboy 123 Carrowgownogh 124 Castle Quarter 128:156 Clounluske Clounluske Clounluske Clounluske Carrowgownogh Carrowgownogh Carrowgownogh Carrowgownogh Carrowgownogh Carrowgownogh Carrowg	Coolekerry	Carrowcule 212 Crosconnell 212: 213 Carrowmore 212 Carrowculebeg 213 Clontoskert 213 Cappagh 215 Clonaslormagh 215 Clurragh 215 Cluscule 216 Calterehard 216 Charenaclusagh 217 Clunefane 217 Caltreleagh 218 Carrowlumnagh 218 Currogh in Comon 219 Caltraghleagh 220 Clooining 220: 221 Cappagh 221 KILLCONNELL Cloonbrock Caltraghdunnane Cloomackneion Cloomackneion Cloomackneion Cooleranhagh Cobleragh Carrowreogh Carro	[& Ross ½ bar°] Dereiregh	Dirrudda

AN ALPHABET OF PART OF THE COUNTY OF GALWAY

Accession con a contract of	B 1:1	Controclass	Grange 228	Insemckinnye Iland 75
Doonconnowmore 140:141 Derry 151	Funchinbeg 49 Flingistowne 54	Gortneglass 67	Grange 228 Garryport 230	Insemckinnye Hand 75 Innishgarran Hand 75
Derry 151 Donatrick 163	Flingistowne 54 Faronacrounv 57		Gowlans 230	Inishkasse Iland >79
Downpatrick 163	raionaciouny	Muckullin	Gortedegany 232	Innishmerolla Iland
Debra 167			Gleab Land 232 :242 : 243	Handfadda 79 Heine Hand 81
Derryneglass 181	Muckullin	Glananeloghfada 73	Garrynahane	
Dromgriffin 183	Talaha. 79	Garvally 74-76	Gortneponry >234	Inschane 81
Darrane 195	Faighy	Glannackmorine	Gortetarvane	Insemucktryer 82
77		Garravally 75	Gowla 240	Illaneknanagood 88
Carrier	Foagh 90 Finishgline 114	Gortnegroagh 78	Gortenegarke 242	Inshyoalegood 89
CLONMONOWN	r misngime	Gortnenarragh 78	Gortnecrosse 243	Insha 102
Derry 213		Gortmore	Gortevadere 243	Inushangtich 102
Direnwillon 218	CLARE	Glaunragh \85	Gorthage 244	Ilanabraher 108 Ilandnahonnow 118
Dongoogan 221	***************************************	Gortnecher	Gortmore J 244	7 1 1
	Farrentacuston 144	Gortaghateere 87 Gortreagh 88		Inish 119
	Feraghmore 149:150		BALLYNEHINCE	
KILLCONNELL	Farnalee 169	61 1	[also Ross and Arran]	2444
Doaklone 226	Farrengevennagh 192 Fodan 201	01	[also Ross and Arran]	CLARE
	Fodan 201		H	
		Glaungoulearagh 92 Gortnecassagh 93	n	Insequin 153
	CLONMCNOWNE	Gortnerahen 94	Hackreagh 9	Insequin 153 Iland 162
Doontinny 239		Gortreagh 94	Hackreagh 9	
	Farrownefreagh 218	Gortneshinnane 96	***************************************	
BALLINEHINCE		Gortdrissagh 98	KILLTARTAN	CLONMCNOWNE
[& Ross ½ bar°]	Vivinoviviv	Gortatleaue 102		
[W 1030 2 Oat]	KILLCONNELL	Gortnehelle 106	Marone	
E	Fohinagh 223	Gortboy 108:110	Muckullin	
	Farrenkilly 240	Gortnemony 113	Harrayana	KILLCONNELL
Evelagh 2			Harravane 97	
Eharick \ 5	4	0-		Iclagh 232
Erovellough	BALLYNEHINCE	CLARE	CLARE	Illagh 232
Ervellough 5	[also Ross and Arran]	C	CLARI	Inisklin 237
Ellanmasin 7	Committee and the committee of the commi	Garranoodle 121 Gourhen 124		Irvillaghoughtragh 238
Emloughmore 12	G		CLONMCNOWNE	Irvillagheghter 238
Emlaghbeg 12		Garrowcoyle 131 Garrancryan 134		
Emorky 22	Glenan I			The state of the s
Emloghowere 35	Glannard I		KILLCONNELL	BALLYNEHINCE
		Cortmalized		
	Garmannaghkill 2	Gordine 145	KILLCONNELL	
KILLTARTAN	Glaninagh 3	Gordine 149	KILLCONNELL	[also Ross and Arran]
Killtartan	Glaninagh 3 Gortloghan 8	Gordine	Ballynehince	[also Ross and Arran]
	Glaninagh 3 Gortloghan 8 Glanbrickin 8	Gordine	Ballynehince	
Killtartan Muckullin	Glaninagh 3 Gortloghan 8 Glanbrickin 8 Gortdronagh 9	Gordine		[also Ross and Arran]
Muckullin	Glaninagh 3 Gortloghan 8 Glanbrickin 8 Gortdronagh 9 Glann 10	Gordine . 149 Gortgarragh . 157 Gortcarr . 158 Gortnagh . 158 Gortanaba . 164:165	Ballynehince [also Ross and Arran]	[also Ross and Arran]
	Glaninagh 3 Gortloghan 8 Glanbrickin 8 Gortdronagh 9 Glann 10 Glankighan 14	Gordine . 149 Gortgarragh . 157 Gortcarr . 158 Gortnagh . 158 Gortanaba . 164 : 165 Gortduffe . 169	Ballynehince	[also Ross and Arran] K Knockanevodda } 1
Muckullin	Glaninagh 3 Gortloghan 8 Glanbrickin 8 Gortdronagh 9 Glann 10 Glankighan 14 Glantarke 15	Gordine . 149 Gortgarragh . 157 Gortcarr . 158 Gortnagh . 158 Gortanaba . 164 : 165 Gortduffe . 169	BALLYNEHINCE [also Ross and Arran] I	[also Ross and Arran] K Knockanevodda } Killkeran } Killtate }
Muckullin Eaghterard 90	Glaninagh 3 Gortloghan 8 Glanbrickin 8 Gortdronagh 9 Glann 10 Glankighan 14 Glantarke 15 Gouginie 18	Gordine . 149 Gortgarragh . 157 Gortcarr . 158 Gortnagh . 158 Gortanaba . 164 : 165 Gortduffe . 169 Gortfadda . 171	BALLYNEHINCE [also Ross and Arran] I Inishmiskry	[also Ross and Arran] K Knockanevodda } Killkeran } Killtate } Knockanegogh
Muckullin	Glaninagh 3 Gortloghan 8 Glanbrickin 8 Gortdronagh 9 Glaun 10 Glankighan 14 Glantarke 15 Gouginie 18 Gollan 19	Gordine 149 Gortgarragh 157 Gortcarr 158 Gortnagh 158 Gortanaba 164:165 Gortduffe 169 Gortfadda 171 Grange 171 Gortinpishy 184 Gortroa 184	BALLYNEHINCE [also Ross and Arran] I Inishmiskry I Innislackere 6	[also Ross and Arran] K Knockanevodda } Killkeran } Killtate } Knockanegogh }
Muckullin Eaghterard 90	Glaninagh 3 Gortloghan 8 Glanbrickin 8 Gortdronagh 9 Glann 10 Glankighan 14 Glantarke 15 Gouginie 18 Gollan 19	Gordine 149 Gortgarragh 157 Gortcarr 158 Gortnagh 158 Gortanaba 164:165 Gortduffe 169 Gortfadda 171 Grange 171 Gortinpishy 184 Gortroa 184 Graingebeg 186	BALLYNEHINCE [also Ross and Arran] I Inishmiskry I Innislackere 6 Inishlawer 7	[also Ross and Arran] K Knockanevodda } Killkeran } Killtate } Knockanegogh } Killine } Knocknegurveele }
Muckullin Eaghterard 90 Clare	Glaninagh 3 Gortloghan 8 Glanbrickin 8 Gortdronagh 9 Glann 10 Glankighan 14 Glantarke 15 Gouginie 18 Gollan 19 Gortnaclossagh 20	Gordine 149 Gortgarragh 157 Gortcarr 158 Gortnagh 158 Gortanaba 164:165 Gortduffe 169 Gortfadda 171 Grange 171 Gortinpishy 184 Gortroa 184 Graingebeg 186 Gortronnorbuy 188	BALLYNEHINCE [also Ross and Arran] I Inishmiskry	[also Ross and Arran] K Knockanevodda Killkeran Killtate Killtate Knockanegogh Killine Killine Killine Killine 4 Knocknegurveele Killeene 6
Muckullin Eaghterard 90 Clare	Glaninagh 3 Gortloghan 8 Glanbrickin 8 Gortdronagh 9 Glann 10 Glankighan 14 Glantarke 15 Gouginie 18 Gollan 19 Gortnaclossagh 20 Glancrawe 23 Glancarbedmore 24 Gortnefunshine 24	Gordine 149 Gortgarragh 157 Gortcarr 158 Gortnagh 158 Gortanaba 164:165 Gortduffe 169 Gortfadda 171 Grange 171 Gortinpishy 184 Gortroa 184 Graingebeg 186 Gortronnorbuy 188 Gortcoonnorby 188	BALLYNEHINCE [also Ross and Arran] I Inishmiskry I Innislackere 6 Inishlawer 7 Inishraermary 7 Innisdavy	[also Ross and Arran] K Knockanevodda Killkeran Killkate Killtate Knockanegogh Killine Arnockanegurveele 6 Killeene 6 Kille 9
Muckullin Eaghterard 90 Clare	Glaninagh 3 Gortloghan 8 Glanbrickin 8 Gortdronagh 9 Glann 10 Glankighan 14 Glantarke 15 Gouginie 18 Gollan 19 Gortnaclossagh 20 Glancrawe 23 Glancarbedmore 24 Gortnefunshine 24 Glancarbedbeg 25	Gordine 149 Gortgarragh 157 Gortcarr 158 Gortnagh 158 Gortanaba 164:165 Gortduffe 169 Gortfadda 171 Grange 171 Gortinpishy 184 Gortroa 184 Graingebeg 186 Gortronnorbuy 188 Gortyduffe 190	BALLYNEHINCE [also Ross and Arran] I Inishmiskry I Innislackere 6 Inishlawer 7 Inishraermary 7 Innisdavy	[also Ross and Arran] K Knockanevodda Killkeran Killtate Knockanegogh Killine Kinocknegurveele Killeene Kille Knockanvally
Muckullin Eaghterard 90 Clare Elagh 146	Glaninagh 3 Gortloghan 8 Glanbrickin 8 Gortdronagh 9 Glann 10 Glankighan 14 Glantarke 15 Gougnie 18 Gollan 19 Gortnaclossagh 20 Glancrawe 23 Glancarbedmore 24 Gortnefunshine 24 Glancarbedbeg 25 Garranebane 28	Gordine 149 Gortgarragh 157 Gortcarr 158 Gortnagh 158 Gortanaba 164:165 Gortduffe 169 Gortfadda 171 Grange 171 Gortinpishy 184 Gortroa 184 Graingebeg 186 Gortronnorbuy 188 Gortcoonnorby 188 Garryduffe 190 Gor gorgatt 190	BALLYNEHINCE [also Ross and Arran] I Inishmiskry I Innislackere 6 Inishlawer 7 Inishraermary 7 Innisdavy 7 Innishrobin 22	[also Ross and Arran] K Knockanevodda } Killkeran } Killtate } Kinockanegogh } Killine } Knocknegurveele 6 Kille 6 Kinockanvally } Knockavale } II
Muckullin Eaghterard 90 Clare Elagh 146 Clonmonowne	Glaninagh 3 Gortloghan 8 Glanbrickin 8 Gortdronagh 9 Glann 10 Glann 14 Glantarke 15 Gouginie 18 Gollan 19 Gortnaclossagh 20 Glancrawe 23 Glancarbedmore 24 Gortnefunshine 24 Glancarbedbeg 25 Garranebane 28 Garvebally 29	Gordine 149 Gortgarragh 157 Gortcarr 158 Gortnagh 158 Gortanaba 164:165 Gortduffe 169 Gortfadda 171 Grange 171 Gortinpishy 184 Gortroa 184 Graingebeg 186 Gortronnorbuy 188 Gortcoonnorby 188 Garryduffe 190 Gleab 191	BALLYNEHINCE [also Ross and Arran] I Inishmiskry I Innislackere 6 Inishlawer 7 Inishraermary 7 Innisdavy 1 Innisdurus 22 Inniskgeele 30	[also Ross and Arran] K Knockanevodda Killkeran Killtate Knockanegogh Killine Knockanegogh Killine Attack tilline Attack tilline Attack tilline Attack tilline Grant tilline
Muckullin Eaghterard 90 Clare Elagh 146	Glaninagh 3 Gortloghan 8 Glanbrickin 8 Gortdronagh 9 Glann 10 Glann 14 Glantarke 15 Gouginie 18 Gollan 19 Gortnaclossagh 20 Glancrawe 23 Glancarbedmore 24 Gortnefunshine 24 Glancarbedbeg 25 Garranebane 28 Garvebally 29 Great Iland 37	Gordine 149 Gortgarragh 157 Gortcarr 158 Gortnagh 158 Gortanaba 164:165 Gortduffe 169 Gortfadda 171 Grange 171 Gortinpishy 184 Gortroa 184 Graingebeg 186 Gortronnorbuy 188 Gortcoonnorby 188 Garryduffe 190 Gleab 191 Gortard 194	BALLYNEHINCE [also Ross and Arran] I Inishmiskry I Innislackere 6 Inishlawer 7 Inishraermary 7 Innisdavy 1 Innisdavy 22 Innisdavus 1 Iniskgeele 30 Iland Vrragh 31	[also Ross and Arran] K Knockanevodda Killkeran Killtate Knockanegogh Killine Kinocknegurveele Killeene Kille Knockanvally Knockavale Knockbrack Knocklegane
Muckullin Eaghterard 90 Clare Elagh 146 Clonmonowne Killconnell	Glaninagh 3 Gortloghan 8 Glanbrickin 8 Gortdronagh 9 Glann 10 Glankighan 14 Glantarke 15 Gouginie 18 Gollan 19 Gortnaclossagh 20 Glancarwe 23 Glancarbedmore 24 Gortnefunshine 24 Glancarbedbeg 25 Garranebane 28 Garvebally 29 Great Iland 37 Gortcoryne 39	Gordine 149 Gortgarragh 157 Gortcarr 158 Gortnagh 158 Gortanaba 164:165 Gortduffe 169 Gortfadda 171 Grange 171 Gortnoishy 184 Gortroa 184 Graingebeg 186 Gortronnorbuy 188 Gortcoonnorby 188 Garryduffe 190 Gort gorgatt 190 Gleab 191 Gortsheenneen 194	BALLYNEHINCE [also Ross and Arran] I Inishmiskry I Innislackere 6 Inishlawer 7 Inishraermary 7 Innisdavy 1 Innisdavy 1 Innisdurus 1 Iniskgeele 1 Ilanderunny 30 Iland Vrragh 31 Iland Cappull 31	[also Ross and Arran] K Killkeran Killtate Knockanegogh Killine Killeene Kille Knockanvally Knockavale Knocklegane Knocklegane Knockanekerish
Muckullin Eaghterard 90 Clare Elagh 146 Clonmonowne	Glaninagh 3 Gortloghan 8 Glanbrickin 8 Gortdronagh 9 Glann 10 Glankighan 14 Glantarke 15 Gouginie 18 Gollan 19 Gortnaclossagh 20 Glancrawe 23 Glancarbedmore 24 Gortnefunshine 24 Glancarbedbeg 25 Garranebane 28 Garvebally 29 Great Iland 37 Gortcoryne 39 Glantreige 40:41	Gordine 149 Gortgarragh 157 Gortcarr 158 Gortnagh 158 Gortanaba 164:165 Gortduffe 169 Gortdadda 171 Grange 171 Gortinpishy 184 Gortroa 184 Graingebeg 186 Gortronnorbuy 188 Gortcoonnorby 188 Garryduffe 190 Gordgorgatt 190 Gleab 191 Gortsheenneen 194 Glanora 202	BALLYNEHINCE	[also Ross and Arran]
Muckullin Eaghterard 90 Clare Elagh 146 Clonmenowne Killconnell	Glaninagh 3 Gortloghan 8 Glanbrickin 8 Gortdronagh 9 Glann 10 Glankighan 14 Glantarke 15 Gouginie 18 Gollan 19 Gortnaclossagh 20 Glancrawe 23 Glancarbedmore 24 Gortnefunshine 24 Glancarbedbeg 25 Garranebane 28 Garvebally 29 Great Iland 37 Gortcoryne 39 Glantreige 40:41 Gowlan 41	Gordine 149 Gortgarragh 157 Gortcarr 158 Gortnagh 158 Gortanaba 164:165 Gortduffe 169 Gortfadda 171 Grange 171 Gortnoishy 184 Gortroa 184 Graingebeg 186 Gortronnorbuy 188 Gortcoonnorby 188 Garryduffe 190 Gort gorgatt 190 Gleab 191 Gortsheenneen 194	BALLYNEHINCE	[also Ross and Arran]
Muckullin Eaghterard 90 Clare Elagh 146 Clonmenowne Killconnell F Ballinehince	Glaninagh 3 Gortloghan 8 Glanbrickin 8 Gortdronagh 9 Glann 10 Glann 14 Glantarke 15 Gouginie 18 Gollan 19 Gortnaclossagh 20 Glancrawe 23 Glancarbedmore 24 Gortnefunshine 24 Glancarbedbeg 25 Garranebane 28 Garvebally 29 Great Iland 37 Gortcoryne 39 Glantreige 40:41 Gowlan 41 Glancaghan 45	Gordine 149 Gortgarragh 157 Gortcarr 158 Gortnagh 158 Gortanaba 164:165 Gortduffe 169 Gortdadda 171 Grange 171 Gortinpishy 184 Gortroa 184 Graingebeg 186 Gortronnorbuy 188 Gortcoonnorby 188 Garryduffe 190 Gordgorgatt 190 Gleab 191 Gortsheenneen 194 Glanora 202	BALLYNEHINCE	[also Ross and Arran]
Muckullin Eaghterard 90 Clare Elagh 146 Clonmenowne Killconnell	Glaninagh 3 Gortloghan 8 Glanbrickin 8 Gortdronagh 9 Glaun 10 Glankighan 14 Glantarke 15 Gouginie 18 Gollan 19 Gortnaclossagh 20 Glancarwe 23 Glancarbedmore 24 Gortnefunshine 24 Glancarbedbeg 25 Garranebane 28 Garvebally 29 Great Iland 37 Gortcoryne 39 Glantreige 40:41 Gowlan 41 Glancaghan 45 Glansckaghan 45	Gordine 149 Gortgarragh 157 Gortcarr 158 Gortnagh 158 Gortanaba 164:165 Gortduffe 169 Gortfadda 171 Grange 171 Gortroa 184 Gortroa 186 Gortronnorbuy 188 Gortcoonnorby 188 Garryduffe 190 Gor gorgatt 190 Gleab 191 Gortsheenneen 194 Glanora 202 Garrane 202	BALLYNEHINCE	[also Ross and Arran]
Muckullin Eaghterard	Glaninagh 3 Gortloghan 8 Glanbrickin 8 Gortdronagh 9 Glann 10 Glankighan 14 Glantarke 15 Gouginie 18 Gollan 19 Gortnaclossagh 20 Glancrawe 23 Glancarbedmore 24 Gortnefunshine 24 Glancarbedbeg 25 Garranebane 28 Garvebally 29 Great Iland 37 Gortcoryne 39 Glantreige 40:41 Gowlan 41 Glansckaghan 45 Glankehan 45	Gordine 149 Gortgarragh 157 Gortcarr 158 Gortnagh 158 Gortanaba 164:165 Gortduffe 169 Gortdadda 171 Grange 171 Gortinpishy 184 Gortroa 184 Graingebeg 186 Gortronnorbuy 188 Gortcoonnorby 188 Garryduffe 190 Gordgorgatt 190 Gleab 191 Gortsheenneen 194 Glanora 202	BALLYNEHINCE	[also Ross and Arran]
Muckullin Eaghterard	Glaninagh 3 Gortloghan 8 Glanbrickin 8 Gortdronagh 9 Glann 10 Glankighan 14 Glantarke 15 Gouginie 18 Gollan 19 Gortnaclossagh 20 Glancrawe 23 Glancarbedmore 24 Gortnefunshine 24 Glancarbedbeg 25 Garranebane 28 Garvebally 29 Great Iland 37 Gortcoryne 39 Glantreige 40:41 Gowlan 41 Glansckaghan 45 Glankehan 345 Glankeaghan 345	Gordine	BALLYNEHINCE	[also Ross and Arran]
MUCKULLIN Eaghterard	Glaninagh 3 Gortloghan 8 Glanbrickin 8 Gortdronagh 9 Glann 10 Glankighan 14 Glantarke 15 Gouginie 18 Gollan 19 Gortnaclossagh 20 Glancarwe 23 Glancarbedmore 24 Gortnefunshine 24 Glancarbedbeg 25 Garranebane 28 Garvebally 29 Great Iland 37 Gortcoryne 39 Glantreige 40:41 Gowlan 41 Glancaghan 45 Glankehan 36 Glankeaghan 45 Glankeaghan 47	Gordine	BALLYNEHINCE	[also Ross and Arran]
MUCKULLIN Eaghterard	Glaninagh 3 Gortloghan 8 Glanbrickin 8 Gortdronagh 9 Glann 10 Glankighan 14 Glantarke 15 Gouginie 18 Gollan 19 Gortnaclossagh 20 Glancrawe 23 Glancarbedmore 24 Gortnefunshine 24 Glancarbedbeg 25 Garranebane 28 Garvebally 29 Great Iland 37 Gortcoryne 39 Glantreige 40:41 Gowlan 41 Glansckaghan 45 Glankehan 345 Glankeaghan 345	Gordine	BALLYNEHINCE [also Ross and Arran] I Inishmiskry	[also Ross and Arran]
Muckullin Eaghterard	Glaninagh 3 Gortloghan 8 Glanbrickin 8 Gortdronagh 9 Glann 10 Glankighan 14 Glantarke 15 Gouginie 18 Gollan 19 Gortnaclossagh 20 Glancarwe 23 Glancarbedmore 24 Gortnefunshine 24 Glancarbedbeg 25 Garranebane 28 Garvebally 29 Great Iland 37 Gortcoryne 39 Glantreige 40:41 Gowlan 41 Glancaghan 45 Glankehan 36 Glankeaghan 45 Glankeaghan 47	Gordine	BALLYNEHINCE	[also Ross and Arran]
Muckullin Eaghterard	Glaninagh 3 Gortloghan 8 Glanbrickin 8 Gortdronagh 9 Glann 10 Glankighan 14 Glantarke 15 Gouginie 18 Gollan 19 Gortnaclossagh 20 Glancarwe 23 Glancarbedmore 24 Gortnefunshine 24 Glancarbedbeg 25 Garranebane 28 Garvebally 29 Great Iland 37 Gortcoryne 39 Glantreige 40:41 Gowlan 41 Glancaghan 45 Glankehan 36 Glankeaghan 45 Glankeaghan 47	Gordine	BALLYNEHINCE [also Ross and Arran] I Inishmiskry	[also Ross and Arran]
MUCKULLIN Eaghterard	Glaninagh 3 Gortloghan 8 Glanbrickin 8 Gortdronagh 9 Glann 10 Glankighan 14 Glantarke 15 Gouginie 18 Gollan 19 Gortnaclossagh 20 Glancarwe 23 Glancarbedmore 24 Gortnefunshine 24 Glancarbedbeg 25 Garranebane 28 Garvebally 29 Great Iland 37 Gortcoryne 39 Glantreige 40:41 Gowlan 41 Glancaghan 45 Glansckaghan 45 Glankehan 45 Glankeaghan 47 Glansella 47	Gordine 149 Gortgarragh 157 Gortcarr 158 Gortnagh 158 Gortanaba 164:165 Gortduffe 169 Gortfadda 171 Grange 171 Gortnoa 184 Gortroa 186 Gortroa 188 Gortconnorbuy 188 Gortconnorby 188 Garryduffe 190 Gortgorgatt 190 Gleab 191 Gortsheenneen 194 Glanora 202 Garrane 202 CLONMenowne CLONMenowne CLONMenowne CLONMenowne CLONMenowne Gortenevolin 206 Glandagordon 208 Gortenevolin 208 Gortesteor 210<	BALLYNEHINCE	[also Ross and Arran]
MUCKULLIN Eaghterard	Glaninagh 3 Gortloghan 8 Glanbrickin 8 Gortdronagh 9 Glann 10 Glankighan 14 Glantarke 15 Gouginie 18 Gollan 19 Gortnaclossagh 20 Glancrawe 23 Glancarbedmore 24 Gortnefunshine 24 Glancarbedbeg 25 Garranebane 28 Garvebally 29 Great Iland 37 Gortcoryne 39 Glantreige 40:41 Gowlan 41 Glansckaghan 45 Glankeaghan 45 Glankeaghan 47 Glansella 47	Gordine 149 Gortgarragh 157 Gortcarr 158 Gortnagh 158 Gortanaba 164:165 Gortduffe 169 Gortduffe 169 Gortfadda 171 Grange 171 Gortinpishy 184 Gortroa 184 Graingebeg 186 Gortronorbuy 188 Gortcoonnorby 188 Garryduffe 190 Gort gorgatt 190 Gortard 194 Gortsheenneen 194 Glanora 202 Garrane 202 CLONM*NOWNE Gortenevolin 208 Gortnesunsheogh 210 Gortekarne 213 Gortekarne 213 Granshagh 215	Table Tabl	[also Ross and Arran]
Muckullin Eaghterard	Glaninagh 3 Gortloghan 8 Glanbrickin 8 Gortdronagh 9 Glann 10 Glankighan 14 Glantarke 15 Gouginie 18 Gollan 19 Gortnaclossagh 20 Glancawe 23 Glancarbedmore 24 Gortnefunshine 24 Glancarbedbeg 25 Garranebane 28 Garvebally 29 Great Iland 37 Gortcoryne 39 Glantreige 40:41 Gowlan 41 Glansckaghan 45 Glankehan 45 Glankeaghan 47 Glansella 47 KILLTARTAN Gortenshegory 58	Gordine 149 Gortgarragh 157 Gortcarr 158 Gortnagh 158 Gortnagh 164 Gortanaba 164:165 Gortduffe 169 Gortduffe 169 Gortdadda 171 Grange 171 Gortinpishy 184 Gortroa 184 Graingebeg 186 Gortronorbuy 188 Gortcoonnorby 188 Garryduffe 190 Gort gorgatt 190 Gort gorgatt 190 Gort gorgatt 194 Gortsheenneen 194 Glanora 202 Garrane 202 CLONM*NOWNE CLONM*NOWNE CL	BALLYNEHINCE	[also Ross and Arran]
MUCKULLIN Eaghterard	Glaninagh 3 Gortloghan 8 Glanbrickin 8 Gortdronagh 9 Glann 10 Glankighan 14 Glantarke 15 Gouginie 18 Gollan 19 Gortnaclossagh 20 Glancarwe 23 Glancarbedmore 24 Gortnefunshine 24 Glancarbedbeg 25 Garranebane 28 Garvebally 29 Great Iland 37 Gortcoryne 39 Glantreige 40:41 Gowlan 41 Glancaghan 45 Glankeaghan 45 Glankeaghan 45 Glankeaghan 47 KILLTARTAN KILLTARTAN Gortglernan 59	Gordine 149 Gortgarragh 157 Gortcarr 158 Gortnagh 158 Gortanaba 164:165 Gortduffe 169 Gortfadda 171 Grange 171 Gortnoa 184 Gortroa 184 Graingebeg 186 Gortrona 188 Gortconnorbuy 188 Garryduffe 190 Gorfgorgatt 190 Gortgorgatt 194 Gortard 194 Glanora 202 Garrane 202 CLONM*NOWNE CLONM*OWNE CLONM*OWNE CLONM*OWNE Gortenevolin 206 Glandagordon 208 Gortenehone 208 Gortesususheogh 210 Gortekarne 213 Granshagh 215	Table Tabl	[also Ross and Arran]
Muckullin Eaghterard	Glaninagh 3 Gortloghan 8 Glanbrickin 8 Gortdronagh 9 Glann 10 Glankighan 14 Glantarke 15 Gouginie 18 Gollan 19 Gortnaclossagh 20 Glancarwe 23 Glancarbedmore 24 Gortnefunshine 24 Glancarbedbeg 25 Garranebane 28 Garvebally 29 Great Iland 37 Gortcoryne 39 Glantreige 40:41 Gowlan 41 Glancaghan 45 Glankehan 45 Glankehan 45 Glankella 47 KILLTARTAN KILLTARTAN Gortfarrell 51 Gortogan 59 Gortogan 60	Gordine 149 Gortgarragh 157 Gortcarr 158 Gortnagh 158 Gortnagh 164 Gortanaba 164:165 Gortduffe 169 Gortduffe 169 Gortdadda 171 Grange 171 Gortinpishy 184 Gortroa 184 Graingebeg 186 Gortronorbuy 188 Gortcoonnorby 188 Garryduffe 190 Gort gorgatt 190 Gort gorgatt 190 Gort gorgatt 194 Gortsheenneen 194 Glanora 202 Garrane 202 CLONM*NOWNE CLONM*NOWNE CL	Table Tabl	[also Ross and Arran]
Muckullin Go	Glaninagh 3 Gortloghan 8 Glanbrickin 8 Gortdronagh 9 Glann 10 Glankighan 14 Glantarke 15 Gouginie 18 Gollan 19 Gortnaclossagh 20 Glancarwe 23 Glancarbedmore 24 Gortnefunshine 24 Glancarbedbeg 25 Garranebane 28 Garvebally 29 Great Iland 37 Gortcoryne 39 Glantreige 40:41 Gowlan 41 Glansckaghan 45 Glankehan 45 Glankeaghan 47 Glansella 47 KILLTARTAN Kill Gortenshegory 58 Gortogan 60 Gortivogher 61	Gordine 149 Gortgarragh 157 Gortcarr 158 Gortnagh 158 Gortnagh 158 Gortanaba 164:165 Gortduffe 169 Gortduffe 169 Gortfadda 171 Grange 171 Gortnage 184 Gortroa 184 Graingebeg 186 Gortrona 188 Gortconnorby 188 Garryduffe 190 Gort gorgatt 190 Gortgrand 194 Gortand 194 Glanora 202 Garrane 202 CLONM®NOWNE CLONM®NOWNE CLONM®NOWNE	Table Tabl	[also Ross and Arran]
Muckullin Eaghterard	Glaninagh 3 Gortloghan 8 Glanbrickin 8 Gortdronagh 9 Glann 10 Glankighan 14 Glantarke 15 Gouginie 18 Gollan 19 Gortnaclossagh 20 Glancarwe 23 Glancarbedmore 24 Gortnefunshine 24 Garranebane 28 Garvebally 29 Great Iland 37 Gortcoryne 39 Glantreige 40:41 Gowlan 41 Glansckaghan 45 Glansckaghan 45 Glansella 47 KILLTARTAN KILLTARTAN Gortogan Gortogan 60 Gortiyogher 61 Gortmigoe 64	Gordine 149 Gortgarragh 157 Gortcarr 158 Gortnagh 158 Gortnagh 164 Gortanaba 164:165 Gortduffe 169 Gortduffe 169 Gortdadda 171 Grange 171 Gortinpishy 184 Gortroa 184 Graingebeg 186 Gortronorbuy 188 Gortcoonnorby 188 Garryduffe 190 Gort gorgatt 190 Gort gorgatt 190 Gort gorgatt 194 Gortsheenneen 194 Glanora 202 Garrane 202 CLONM*NOWNE CLONM*NOWNE CL	Table Tabl	[also Ross and Arran]
Muckullin Go Go Go Go Go Go Go G	Glaninagh 3 Gortloghan 8 Glanbrickin 8 Gortdronagh 9 Glann 10 Glankighan 14 Glantarke 15 Gouginie 18 Gollan 19 Gortnaclossagh 20 Glancarwe 23 Glancarbedmore 24 Gortnefunshine 24 Glancarbedbeg 25 Garranebane 28 Garvebally 29 Great Iland 37 Gortcoryne 39 Glantreige 40:41 Gowlan 41 Glancaghan 45 Glankehan 45 Glankeaghan 47 Glansella 47 KILLTARTAN KILLTARTAN Gortglernan 59 Gortogan 60 Gorttogan 60 Gorttogher 61 Gortmigoe 64	Gordine	BALLYNEHINCE	The state of the
Muckullin 90	Glaninagh 3 Gortloghan 8 Glanbrickin 8 Gortdronagh 9 Glann 10 Glankighan 14 Glantarke 15 Gouginie 18 Gollan 19 Gortnaclossagh 20 Glancarwe 23 Glancarbedmore 24 Gortnefunshine 24 Garranebane 28 Garvebally 29 Great Iland 37 Gortcoryne 39 Glantreige 40:41 Gowlan 41 Glansckaghan 45 Glansckaghan 45 Glansella 47 KILLTARTAN KILLTARTAN Gortogan Gortogan 60 Gortiyogher 61 Gortmigoe 64	Gordine 149 Gortgarragh 157 Gortcarr 158 Gortnagh 158 Gortnagh 158 Gortanaba 164:165 Gortduffe 169 Gortduffe 169 Gortfadda 171 Grange 171 Gortnage 184 Gortroa 184 Graingebeg 186 Gortrona 188 Gortconnorby 188 Garryduffe 190 Gort gorgatt 190 Gortgrand 194 Gortand 194 Glanora 202 Garrane 202 CLONM®NOWNE CLONM®NOWNE CLONM®NOWNE	Table Tabl	[also Ross and Arran]

Kintary		77 11 11	Trilleameden and	Muckullin	Lissetrim 208
Killings	KILLTARTAN			MOCKOLLIN	Lisduffe 209
Killerow 48 Kancekderre	All the second s	77 1 1 1			Lismacely 209
Richard Social Records 15			Killcreen 239	Litterfire 72:74	
Rapagin 170 Rapagin 17	TE 1911	Knockcaleoge 118		7 11 11	
Killmaroran		Knapagh 119			Lisacapell 217 Laughbowen 217
Kinchanger 53					Lisnacasley 221
Marting Mart	Killmacouth 53				
Killmanner 50 Killmore 122 Ballinging 50 Killmore 122 Ballinging 50 Killmore 122 Ballinging 50 Killmore 134 Galo Russ & Arrau Language 50 Lanner			111100110111011	7:17	
Kellin		CLARE			
Robins					KILLCONNELL
Rocckandrous		TZ:IIm one	BALLINEHINCE		
Robert Gallway 100 Loghicharabeg Repared 1 Loghicharabeg Loghi				Littercrew 93	
Keyracells			[also Ross & Affan]	TH 11 CONT	
Killydene			Ť		Timeseant
Killerunger			L		Tieles II Dec
Killerunper			T		Tauchanhuana
Killevords			7 111	Leatergunget 115	Lismoneedan 231
Killeding			T		Land Arrable 232
Keule Killediry 154 155 Lishoughter 3 Least Leas	WE'TH 11		Y district		
Mockrugh 69	7/	Killkillury 154:155	Lishoughter 3		
Muckulin					
MUCKULIN	Knockrough 69				Tichowan
Muckullin				20000	* * * * * * * * * * * * * * * * * * * *
Muckullin					Tarlamentalia ()
Keillroe	Secretary Co.		T 111 1 1		Lickarrow
Keilroe 72	Muckullin				Lecarrowentroyan 245
Killrong			W. VIII CO.	0	
Knockanevine 73	Keillroe 72	Killmolan 168	Loghanna	CLARE	
Killyerrile					
Killibry 75			T 144	Tiedarry 121	BALLYNEHINCE
Killedagamoge Killedamogamoge Killedamogamoge Killedamogamoge Killedamogamoge Killedamogamogamogamogamogamogamogamogamogamog	~~				[& Ross & barony]
Killorane					
Killogeile 76 Killtarmen 181 Longarro 12 Large 162 Moyreish Killconeagh Killco	Tr	TZIV			M
Killeckmodane Killeckmodane Killeckmodane Killechynagh 184			+ 0.00		Morroich
Killroneagh	TZ:111				37
Killroane 76 : 77 Killcale 189 Lambay 13 Lambay 14 Lam					
Rilloneaghter Rilloneaghte					26 2 2 2
Killorineoughter Loughter Loughte	77 1 111		T	T 1:- 0	
Killola	TZ'11		Y inches		
Killogfadda	TZ:11-11-		Lough Corbe 22		
Knockbraghane		Trin	T ALL THE STATE OF		
Rinckbane	Knockbraghane				
Rillanyn St Killanyn S	220000000000000000000000000000000000000	Killcally 204			35
Knock					
Killbrickan	77 1			7 7	
Clonwood		0.000	Loghane 36		
Knockaskibbole 87	T71 4-#-	CLONMONOWN		Lissintagortmore 183	
Knockbanebeg 88 : 93	Knockaskibbole 87		Legterrenin 47		
Killcummyn	Knockbanebeg 88:93	Killaghmore 210:208	Litterfinne 47		Monenbeg 34 Manemore 34
Killcullaghane S9	Knockbanemore 89:93				Mungah 36
Killcumonyn	YE1111 11 1	Killaime 211			Mamalanga 36
Kinckapreeghane					Mahana 40
Keildragoule . 96 Killeene 218 Keilenehallounnagh . 97 Killowrebeg . 219 Kill . 98 Killownemon Leagh . 49 Killownemon . 98 Killownemon . 220 Killownemon . 50 Loughcurro . 50	Knockapreeghane 04	Killcluny 216	KILLTARTAN	Lismule 197	
Keilenehallounnagh . 97 Killowrebeg . 219 Lissinduffe . 48 Lefalakeele . 201: 202 Kill . 98 Killownemon Leagh . 49 Knocknegrough . 98 Killowlagh . 220 Loughcurro . 50	TT 11 1				Maumtrasna 46:47
Kill 98 Killownemon		Killowreber 210	Lissinduffe 48	Lefalakeele 201:202	
Knocknegrough	Kill 98	Tre 141	Leagh 49		
	77'111	werth 1 1	Loughcurro 50		
	Killine IOI	www.	Lissitunny 56		KILLTARTAN
Knockhecarragn 57				CLONMONOWN	Manielescho
The contract of the contract o		,			
Knocknabrock 104 Lurgey 61: 68: 70 Moigh				A CONTRACTOR OF THE PARTY OF TH	Moight
Killagola 106 Killconnell Lough Coultro 64 Lurgabughter 205	Killagola 106	KILLCONNELL	T 1 0 11	Lurgabughter 205	
Killbrolahan 106 Lahardan 68 Lurga 205	Killbrolahan 106		Lahardan 68	Lurga 205	
Killelogan 109 Lismoyle 69 Liscalane	72'11 11	72'11			36
Killcalle Killymor 224 Lurgebane Lackagh 206 Muckullin Killeane Killconnellabby 232 Lisinleagh 70 Lackanimy	7531	1			MUCKULLIN
	771111 1 1	The state of the s			Myaskeragh 72:80
, , , , , , , , , , , , , , , , , , ,					

Myny	Oghy Iland	Poney	Row	Shannaghere 12 Seaghmore 15 Sramgawna 17 Seaghredmund 17 Shannacurraghan 19 Shanaharaghane 24 Sligagh 28 Shyane 29 Shanballyard 30 Shanalagh 33 Sarahmore 41 Slewpartry 47
CLARE Mallgort	Ower	Fallis } Pasture in Controversy } Controversy }	Raherme	Sillingarboy
Maze 185 Monyhoghan 203 CLONM®NOWNE Mackneigh 214 Killconnell	Ommonbeg	Ballinehince [recte Ross] Q Quilliaugh 18 Killtartan	Rushin	Sollyhermor 72 Sanownasaggart Shaneweeige Shannaghollatan Seycon Selleherbeg Sleavereavoge Shannavane Shannavaghee
Muneveene 229 Meadow in Contro: 223 Moate 234 Moote 242 [Ross ½ Barony] Magherintampull 47	KILLCONNELL Onnaghtecloany 226 BALLYNEHINCE [& Ross \frac{1}{2} Barony]	Muckullin Clare Clonmenowne	Raphoy 160 Rosseran 161 Rahennah 165 Rahengallan 165 Roanemore 172 Rinnaghard 180 Rathcoone 189 Ramore 196 Rossinie 200	Shannavaghee 96 Shannavagha 96 Shannavallycormuck 98 Sorsey 101:105:107:116 Shanvoffolaharty 105 Shanvofflarte 105 Sleandaneny 112 Sleaveaneny 113:114:115 Shanfrohog 114 Shannagarran 116 Spidell 116 Shanagaran 117
Ballynehince [also Ross & Arran] N Killtartan	P Polcaple 24 Pollenecurky 43 KILLTARTAN	KILLCONNELL BALLINEHINCE [AND ROSS]	Roan 207 Reaghall 209 Royle 213 KILLCONNELL	CLARE Skehannagh
Muckullin Clare Clonmonowne	Pollaveigh 50 Pollokerry 60 Muckullin	Roscroe	Ragholly 228 Ruveleas 236 Raglasse 244 Ballinehince [and Ross]	Shankill
KILLCONNELL Newcastle 234 BALLYNEHINCE [also Ross & Arran] O Omullgram Hand 5	Portcarry	Ruderin 14 Ragh 17 Rosreagh 23:27 Runmoyle 24:25:27 Rossynelee 24 Rosleage 26 Rynemoyle 27 Ruoillan Iland 27 Rosse 29:39 Rosney 39 Roshine 39 Rinderry 43	S Slewkiroggy Shannacurragh I Sheanbeenen Sydogh 6 Sindaagh Shivindilly Shannarogy Sinnanagh I I I I I I I I I	Sylyhane

AN ALPHABET OF PART OF THE COUNTY OF GALWAY

BALLYNEHINCE [AND ROSS]	Turlagh 41 Turikillogh 42	Tullekeanbeg 09 Towremekean 109	Tobberreighan 203 Turloghbeg 203	KILLTARTAN
T		Tullytreanbeg 110 Terny 118		Unche 55
Tannaghmore 3 Tombeala 4	Killtartan	Tourninish }	CLONM°NOWNE	Muckullin
Towerskehin 8	Tamneagh 48	Tragh Hanmore J	Thorinard 206	
Tullavohine 8 Towrein 9	Trolick 49	0	Toregh 206 Tormore 207	CLARE
Turbort Iland 13	Tirmamnore 53	CLARE	Tristaan 207	(F2300000)
Towrelagagh 15	Tirmanbeg 53		Tuam Cattrin 214	A MARIO SECURIO DE POSTO DE SECURIO DE POSTO DEPOSTO DE POSTO DE P
Tawnatell 16 Termekille 17	Turlogh 55: 59 Tollanagon 59	Togher 132	Tomoghter 216	CLONMCNOWNE
Termekille 17 Tawnalin 19	Turlarallin 59	1760		
Toberbroge 20	Tyraghan 64	Turlogh 137:143 199	KILLCONNELL	Vochery 214
Tumbrune 20	Tyrelaghe 64	Tawnagh 142:196	AMODOGIANDED	W
Tumninan 21 Tumsnaue 22	12	Tullrush 142:196	Tormon 224	KILLCONNELL
Tuorin Icoony 23	***************************************	Trinbane 145	Truste 230 Tottes 236	
Tullegihy 25	Muckullin	Tobbercrossan 146	Tottes 236 Tworne 244	Urwonga 240
Tuorynnae [*recte 26] 27* Tullaghmore 27	Tonelegish 73	Theraghmore 150 Tomgarrane 184	2,132,13	
Tullaghbeg 27	Tonelegish	Tonamaze 185		
Tinemore 28	Tornor 76	Tarman 190	Ballinehince	W
Treany 29	Torlaghomo 78 Tullybreda 86	Tonnygarrane 193 Treaneoughter 198	[U -], V	
Tuoryne 29 Truskye 34	Tullybreda 86 Tullyedmund 87	Trenelare 198	[0 1],	X
Tawnilla	Tullybroda 88	Threneaghter 199	Urrasebegg 5	
Tawnyla 41	Trynegarraffe 88	Trynecroy 200	Ummae 12 Umgee 25	Y
Tuorlagagh	Teernekilly 95	Tolgerie 200	Umgee 25	

					PAGE
	MOYRISH (MOYI	RUS)	**	••	14
Ballinahince barony	UMMA (OMEY)	**	•.*		18
containing the parishes of	BALLYNEKILL	•.•			29
at .	BALLENDOON	**		.#*#*	33
Rosse ½ barony	∫ROSSE¹		••	4	23, 38
containing the parishes of	CONGE (part) ²	*.*	(* .*)	**	27
Arran ½ barony	ARRAN³ Alias				
containing the parishes of	KILLANY	••	••	••	37

¹ Cf., present parishes of Ross, Ballinchalla and Ballinrobe in Census of 1901; as to transfer of lands from these parishes to Co. Mayo, see introductory notes p. xxxiii.

² Remainder of Cong parish in Kilmaine baro., Co. Mayo.

³ Cf., modern parishes of Inisheer, Inishmaan and Inishmore.

County Galway: Moyrish Parish: Ballinehince Barony

No. of Refer- ence in ye Alpha- bett	Proprietors Names Anno: 1641	Denominations	Number of Acres unpro- fitable	Numbr. of Acres pro- ffitable	No. of profittable Acres disposed of on ye Acts	To whom soe disposed wth their Title whether by Decree, Certificate or Patent, References to ye Record thereof	No. of ye Book or Roll & of ye Page or Skin	No. of ye pfittable Acres remaining undisposed
97	Thomas M ^c Redmund Joyce and Murrogh M ^c Dow O Flaharty equall	Slewkiroggy ½ Quarter of Mountain 1/25th pt profitable Cont A parcell of Rocky Mountaine 1/40th pt profitable Cont	}7117000	284,.000	{ 180000	Richard Martin ≰ Dublin College ∠ Maw Thompson		р. 1
95	Ferdinando Follin	Dereiregh ½ a Car 1/20th pt profitable containing Laughavoye ½ a Cartron 1/20th profitable Shanackenonule ½ a Car 1/20th pro. A parcell of Mountaine called Glenan 1/20th pt profitable containing	367800	193000	193000	Sr Thomas Merridith∠		
		Byrh & Inishmiskry		005000	005000			
		Glannarud Knockanevodda and Shannacourragh		010,.0,.00	010000	Richard Martin #		
		Cluneley 1 Cartron		010000	010000			
96 B	Murrough Mc Art o Flahorty Esqc.	Killkeran I Quarter Kiltate ½ a Quarter Litterapeperom I Cartron Lecame I Car All rough Mountaine I/20th pt profitable containing A parcell of Stony Arrable whereof † pt profitable Cont	4143000	218000	2330,.00	Sr Thomas Merridith∠		
88 B	Jeffry Martin	Collovoynish I qur of pasturable Mountaine I/16th pt profitable containing A parcell of Arrable Cont	600000	040000	068,.000	Sr Thomas Meredith∠		
89	Jeffry Martin Keadagh Fallon { equall	Dullitter i Cartron being rough Mountain i/20th pt profitable containing	465000	024000	024000 017000 007000	Dr. Seele for Dublin College∠ Thomas Knight∠ Richard Martin ‡		p. 2
ž		Moyreish 2 quars Rough & Stony Mountaine 1/20th pt profitable	4582000	241000	7			
B C D		Cont A parcell of Arrable Cont Another peell of Arrable Cont Wast bog containing		020000 016000	069000	Richard Martin # AB of Tuam 2q ²⁵		
90	Rory o Flaharty & Jeffry Martin equall	Begagh ½ a Cartron being rough Mountaine 1/20th pt profitable Cont	046000	002.,0,.00	002000	Sr Thomas Merridith 4		
94	Idem	Evelagh I Cartron rough Mountaine I/20th pt profitable containing	463000	024000	024000	Richard Martin ≠ Walter Blake ≠		
93 B C	Murragh o Flaharty	Lehanagh ½ a quar of Mountain 1/20th pt profitable containing A parcell of pasturable wood containing ½ profitable Another parcell of wood ½ profitable containing	438000 028000 015000	023000	049000	}Richard Martin≠		

15

County Galway : Moyrish Parish : Ballinehince Barony

No. of Reference n ye Alpha- bett	Proprietors Names Anno: 1641	Denominations	Number of Acres unpro- fitable	Numbr. of Acres pro- fitable	No. of profittable Acres disposed of on ye Acts	To whom soe disposed with their Title whether by Decree, Certificate or Patent, References to ye Record thereof	No. of ye Book or Roll & of ye Page or Skin	No. of ye pfittable Acres remaining undisposed
74 B C D	Murragh o Flaharty	Cashell r quarter of Mountaine 1/20th pt profitable containing A parcell of Arrable Cont	009000	012000 012000 030000 043000	2010.,00	John Browne ≠		*
73 B C	Murragh o Flaharty	Garmannaghkill ½ q ^r Mountain } 1/20th pt pro. Cont A pcell of woody arrable Cont A pcell of wood & Arrable ¾ pts profitable Cont	20100,.00	106000 056000 028000	125000	John Browne ≠ Dr Thomas Seele ←	-	
98	Murragh o Flaharty	Tannaghmore I Car Lishoughter 3 pts of a Cartron pasturable Mountaine 1/20th pt pro. containing A parcell of Arrable Cont	980000	054000	0580,.00	D ^z . Thomas Seele &c∠		p. 3
99 B C E D	Murragh o Flaharty	Derevoriada & Coolnacarter 3 Cart. Mountaine 1/20th pt profitable containing	169200 56700	089000 005000 014000 003000 012000	1230.,00	Dr. Thomas Seele &c∠		
70	Murragh o Flaharty	Lishotra p Estimacon 3 Cartrons The 12 Mountains called Bena-)		0200,.00	020000	Richard Martin ≠		
В	{	beale belonging to Belanahince 1/40th pt profitable containing A parcell of Arrable Cont	5797000	14900	263000	Maw. Thompson & John Hawes ∠		
72 B	Idem {	Glaninagh I Car Mountain pasture \ I/I6th pt profitable containing \} A parcell of Arrable Cont	396000	026000	036000	Richard Martin ≠		
71	Earle of Clanrickard {	Beananang one Cartron Mountaine }	396000	026000	} 026000	Earle Clanrickard 1 Car		
60 B	Murragh o Flaharty and Edmund o Flaharty equal!	Arbera 2 Quartrs Mountain pasture 1/20th pt profitable containing A parcell of wood & Arrable Three parcells of wood pasture the pt profitable containing Three pcells of Arrable Cont	2222000	1163,.00 0160,.00 0191,.00 1060,.00 258000	192000	James Darcey ≠ Edward Geoghegan ≠		P- 4

Co. Galway : Moyrish Parish : Ballinehince Barony

No. of Refer- ence in ye Alpha- bett	Proprietors Names Anno: 1641	Denominations .	Number of Acres unpro- ffitable	Numbr. of Acres pro- ffittable	No. of profittable Acres disposed of on ye Acts	To whom soe disposed wth their Title whether by Decree, Certificate or Patent, References to ye Record thereof	No, of ye Book or Roll & of ye Page or Skin	No. of ye pfittable Acres remaining undisposed
61 B C	Murragh o Flaharty	Ballenahinch I Quar of rough mountain 1/20th pt. profitable Cont A parcell of Arrable Cont A parcell of wood & pasture 1/2 profitable Containing	2713000	143000 051000 010000	204000	Sr Thomas Merredith∠		
69	Idem	Clonbege 1 a Cartron Mountain 1/20th pt prof Containing A pcell of wood Cont	152000	008000	011000	Maw. Thompson & John Hawes∠		
68	Evavon McHugh boy	Tombeala of a Car. rough Mountain 1/20th pt profitable Containing	299000	015000	015000	Sir Thomas Merredith		
67	Murragh o Flaherty	{ Crosterore I Cartron Mountain } I/20th pt pro Containing }	677000	035000	035000	Sr Thomas Merredith∠		
		Knockanegogh i Car Killine ½ a Quart [†] Knocknegurveele ½ a Cartron		028000	028000 020000	Richard Martin #		
62 B C D	Connor Oge o Downe	Marwie 3 Cartrons Mount ⁿ 1/16th pt. pro. Cont		196000 033000 028000 0700.00 327000	212000 086000 019000 010000	Richard Martin ‡ Thomas Lynch ‡ Edward Geoghegan ‡		
63	Murragh o Flaharty	Urrasebegg I qu' Litter Veark ½ a qu' Ehariknock Cartron Sheanbeenon I Cartron						p ·.;
	*	Allice I Cartron Erouellough I Car of Ballynumgan Mountain pasture 1/20th pt profitable Cont	2625000	140000	030000	Richard Martin ≠ Thomas Lynch ≠		
В		A parcell of woody Arrable Containing A parcell of Stony Arrable 4ths profitable Containing	034000	003000	060000	Edward Browne ≠		
66	Murragh o Flaharty	Finshine 3 Cartrons rough pasture 1/16th part profitable containing A parcell of Arrable Cont A parcell of Arrable Cont	418000	028000 031000 017000	076000	Walter Blake ≄ John Hawes∠		
				076000	-			
75 B	Murragh o Flaharty	Roscro i Cartron & Littercanshee i Car rough Mountain i/20th part profitable containing A parcell called Carme part of	1089000	057000		Dishard Medical		
	Littercanitha 1/20th part profit-	}	059000	- 059000	Richard Martin #			

Co. Galway : Moyrish Parish : Ballinhince Barony

No. of Refer- ence in ye Alpha- bett	Proprietors Names Anno: 1641	Denominations	Number of Acres unpro- ffitable	Numbr. of Acres pro- fittable	No. of profittable Acres disposed of on ye Acts	To whom soe disposed wth their Title whether by Decree, Certificate or Patent, References to ye Record thereof	No. of ye Book or Roll & of ye Page or Skin	No. of ye pfittable Acres remaining undisposed
92	Idem {	A Rocky Island called Croagh and part of Ervellough 1/20th pt pro. containing	013000	001000	} 001000	Richard Martin \$\pm\$		
91	Idem {	Iland o Mulgram ightarron part of Litteroater Arrable and pasture ight part prof containing	012000	0040,.00	004000	Sr Thomas Merredith∠ John Hawes∠		*
76	Connor Oge o Downe {	Ilandoghby Arrable and pasture containing		020000	} 020000	John Browne ≱		
	Murragh o Flaharty	Innislackere r Car of pasture 1th pt profitable containing A parcell of Arrable Cont	029000	009000	028000	Walter Blake ≠		p. 6
78	Idem {	Litterdeharta 3 Car. & ½ a Cartron Mountain 1/20th pt profitable cont	749000	039000	} 039000	Richard Martin #		
77	Idem {	Fraighlane ½ a Car part of ye Quarter of Litterdeharta arrable containing		021000	} 021000	Richard Martin ≠		
83	Idem {	Killeene ½ a Cartron Mountain }	222000	012000	} 012000	Richard Martin ≠		
82	Roger o Flaharty {	Litterdesker ½ a Cartron Mountain } 1/30th pt profitable containing	069000	0030,.00	} 003000	ffrancis Mathewes 4		
84	Jeffry, Martin	Carme i Cartron and Sydogh i Cartron and § pt. of a Cartron pt. of ye Quarti of Finish i/2oth pt profitable containing	1122000	059000	059000	Richard Martin ≠		
86	Murragh Flaharty	Rasfillavollgan 1 a Cartron pt of Moyrish 1/20th pt. profitable cont	056000	003000	} 003000	ffran. Mathews 4		
85	Idem {	Rossincallew ½ Car a parcell of Mountain belonging to Moyrish 1/20th pt. profit Cont	038000	002000	003,.0,.00	Samuell Bull & Roger Jones∠ ffran. Mathewes∠		
79	Idem	Moyrish 2 qu ^{rs} one half. Car. being an Island in the Sea all arrable		414000	197000	Samuell Bull & Roger Jones 4		
В	1	A peell of Bogg 1/40th pt profitable containing	014000		217000	ffran Mathewes 4		
87	Jeffry Martin {	Finish 2 Cartrons and 3ds of a Cartron part of ye Quarter of Sindaagh 3 pts profitable cont	020000	062000	} 062000	Sam: Bull & Roger Jones∠		p. 7
80	Idem	Ellanmasin ½ a qur & ½ a Cartron being an Island in y° Sea Stony Arrable ¼th pt pro cont	006000	043000	} 043000	Thomas Knight∠		
64	Sea of Tuam	Crownacarro an Island far in ye Sea with a Chappell all rocks & Stones wast containing	012000	010000	010000	Richard Martin #		
	Sea of Tuam	Another wast Island called Crownakile containing	0070,.00	004000	} 004000	Richard Martin ≠		
	Murragh Na Mart O Flaherty	An Island called Inishtawer Stony Arrable 3 pts profitable cont	028000	094000	} 094000	Sr Thomas Merredith∠		

Co. Galway : Moyrish Parish : Ballinehince Barony

No. of Reference in ye Alpha- bett	Proprietors Names Anno: 1641	Denominations .	Number of Acres unpro- fitable	Numbr, of Acres pro- fittable	No. of profittable Acres disposed of on ye Acts	To whom soe disposed wth their Title whether by Decree, Certificate or Patent, References to ye Record thereof	No. of ye Book or Roll & of ye Page or Skin	No. of ye pfittable Acres remaining undisposed
		Creaghane 1 Car. and Cloonmeele		010000	} 010000			
		Inishraer Mary ½ Car. Arkniny pcell Shivindilly Largarcoth Shannarogy Littercran		020000	} 020000	Richard Martin #		

Co. Galway : Umma Parish : Ballinehince Barony

59	Murragh Na Mart O Flahartye	5	Bearnenoran ½ a Quarter Mountain \\ 1/20th pt. profitable containing	1215000	063000			р. 8
В	O Flanartye		A parcell of Arrable Cont		031000	066000	Richard Martin #	
		1			094000	028000	James Darcey ‡	
58	Edmund o Flaharty	{	Towerskehin i Car Loghanna i Cartron Crosslehanie ½ a Quar Rough Mountain i/20th pt	1812000	095000			
В			profitable containing		016000	111000	Thomas Cunny #	
					111000			
						J		
56	Lord of Clanrickard	{	A parcell of Mountaine called Loughannoughter belonging to Downe 1/20th pt pro Cont	095000	005000	0050,.00	Earle Clanrickard & CarW	
581	Thom Lynch Esq [†]	{	Carvoughall I Car Rough Mountain I/20th part profitable cont	168000	009000	009000	James Darcey ≄	
57	Murragh o Flaharty	٢	Tullavohine r Car. r/20th pt	105000	006000	1		
В	Edmund o Flaharty	1	profitable Cont S A parcell of wood ½ pro containing	003000	002000	008,.000	James Darcey \$	
		(008000			
571	Owen fitz Daniell o Flaharty		Gortloghan ½ a qur Arrable and pasture 1/16th pt profitable containing	095000	006000	} 006000		
51	Idem	*:*	Cloghwallie and Litterdine ½ a qu ^r }	395000	020000	} 020000	James Darcey ≠	
52	Edmund o Flaharty	1	Litternuse 1/20 pt profitable being all rough Moun-	297000	016000	1		
В		1	tain cont	168000	008,,0,,00	025000		
		(to it containing		024000			
55	Lord of Clanrickard	(Glanbrickin i Car. Mount pasture	216000	023200	7		
В		1	I/10th pro. Cont A parcell of Stony pasture ² / ₃ pts	009000	70.00	013 0 00	Earle Clanrickard 1 Car	
10		L	profitable cont	309.101.00	019000	> 043000	Land Claimenard I Cal	
					043000	J		
				II.	1			

Co. Galway: Umma Parish: Ballinehince Barony

No. of Refer- ence in ye Alpha- bett	Proprietors Names Anno: 1641	Denominations	Number of Acres unpro- fitable	Numbe, of Acres pro- ffitable	No, of profitable Acres disposed of on ye Acts	To whom soe disposed wth their Title whether by Decree, Certificate or Patent, References to ye Record thereof	No, of ye Book or Roll & of ye Page or Skin	No. of ye pfittable Acres remaining undisposed	
53 B C	Edmund Mc Meogh o Flahartye	Bearetrough 3 Cartrons Mountain pasture 1/10th pt pro Cont A parcell of Stony Arrable 3 pts profitable cont A parcell of pasturable Bog 1/15th profitable cont.	53700 03400 01700	059000 068000 001000	128000	James Darcey ≄			p. 9
50 B	Murrogh o Flaharty Esq ^r	Hackreagh I Quar rough Mountaine I/IO pt profitable containing A parcell of Arrable cont	153000	017000	039000	James Darcey≄			
49 B	Owen fitz Teige o Flahartye	Gortdronagh one Cartron and half 1/toth pt profitable containing A parcell of Arrable cont	108000	012000	051000	James Darcey #			
47	Edmund o Flaharty	Towrein 1 Cartron Littersmagh 1 Car 1/20th pt profitable cont A parcell of wood ½ pro containing	175000	009000	020000	James Darcey ♯ Richard Martin ♯			
48	Thom. Lynch	Belleck and Donnellreagh 3 Cartrons Arrable and pasture 1 profitable containing	090000	090000	} 090000	James Darcey ≉			
46	Lord of Clanrickard	Kille ½ a Quart of rough Mountain ½ profitable containing A parcell of Arrable cont	041000	042000	100000	Earle Clanrickard ½ q*W			
45 B	Idem	Downe rough Mountain ½ a Quarter 1/16th pt profitable Cont	152000	017000	040000	Earle Clanrickard ½ qrW			
44 B C	Donnell vade o Flahartye	Belleard I Car and half Car of Mow: Rough Mountain 1/10th pt. profitable containing A parcell of Arrable Cont A Controversie to N° 8 & N° 15 Cont Arrable	4810,.00	053000	083000	Sr Robert Holmes #		1	р. 10
54 B	Donnell o voyd o Flahartye	Sinnanagh i Car rough Mountain 1/10th pt. profitable cont A parcell of Arrable Cont	300000	083000	043000				
40½	Bryan Mc Murrogh o Flahartye	A parcell of Mountain called Loghtonaba belonging to Salarnath Mountain 1/12 pt profitable Cont	043000	004000	004000	S [‡] Robert Holmes ≱			

Co. Galway : Umma Parish : Ballinehince Barony

No. of Reference in ye Alpha- bett	Proprietors Names Anno: 1641	Denominations .	Number of Acres unpro- fitable	Numbr. of Acres pro- fittable	No. of profittable Acres disposed of on ye Acts	To whom see disposed wth their Title whether by Decree, Certificate or Patent, References to ye Record thereof	No. of ye Book or Roll & of ye Page or Skin	No. of ye pfittable Acres remaining undisposed
42	Daniell o voyd	Rowhore r Cartron pasturable Mountain r/r2th pt profitable with three Acres of Arrable containing	243000	022000	022000	Sr Robert Holmes ≠ Richard Martin ≠		
43	Hugh Mc Bryan O Toole and Tibbot Mc Bryan o Toole equalls	Glan I Cartron Mountain I/I2th pt profitable containing	143000	013000	} 013000	Sr Thomas Merridith L		
29	Bryan o Mc Murrogh o Flahartye	Cossaniteragh i Qu* Mountain pasture i/ioth pt profitable	387000	043000]			
В	1	A parcell of Arrable Stony ath pt profitable cont	116000	023000	066000	John Browne ∠		
28	Sea of Tuam	Muckerish ½ a Qur of Rocky Mountain ¼th pt profitable containing	104000	013000				
В		A parcell of Arrable and pasture the part prof containing	046000	015000	028000	James Darcey ≄		
30	Edmund o Flaharty Esq ^z	Knockanvally I qu ^I and Car. Mahoon I Car Arrable & pasture I/12th pt. profitable containing	1240,.00	. 125000	125000			р, тт
26	Thomas Lynch Esq ^r {	Aetmorerieragh i Car Arrable & good pasture containing		066000	66000			· · · · · · · · · · · · · · · · · · ·
27	Hugh Mc Bryan O Tooler [sic] Tibot Mc Bryan o Toole eight 1 Car	Knockavale i Car Mountain i/i2th pt profitable containing A parcell of Arrable Cont	040000	004000	029000	James Darcey ≉		
38	Bryan M ^c Murragh o Flaharty ½ a Car David M ^c platafe o Toole ¼ th of a Car phelim M ^c Turlogh o Toole ½ th of a Car	Callow I Cartron part of Oume rought Mount 1/10th part profitable containing	2500.,00	029000	027000			
411	Donnell o Voyd o Flahartye {	Loughanagappie ½ a Cartron Mount ⁿ 1/10th pt profitable cont	033.,000	003000	} 003000	Richard Martin ≠		
40 B C	Murrogh o bodie o Flahartye	Morninge and Sallernoth 3 Cart- rons of Mountain 1/12th pt profitable containing A parcell of Arrable cont A parcell of Arrable cont	189000	017000 005000 031000	053000	James Darcey ≠		
41 B	Bryan M ^c Morogh Flahartye	Caheigale and Knockbracke part of Oume containing Arrable A parcell of Mountain 1/12 pt profitable containing	052000	059000	032000	John Browne ≠ Edward Browne ≠		
39 B	Bryan M° Morogh Flahartye	Knocklegane and Athagoodan part of Sellernath 2 Cartrons Arrable containing	009000	076000	077000	Sr Thomas Merredith ∠		p. 12

Co. Galway: Umma Parish: Ballinhince Barony

No. of Refer- ence in ye Alpha- bett	Proprietors Names Anno: 1641	Denominations	Number of Acres unpro- ffitable	Numbr. of Acres pro- ffittable	No. of profittable Acres disposed of on ye Acts	To whom soe disposed wth their Title whether by Decree, Certificate or Patent, References to ye Record thereof	No. of ye Book or Roll & of ye Page or Skin	No. of ye pfittable Acres remaining undisposed
36 B C D	Murrogh o Na bullie	Longcarrow and Emloughmore \$\frac{2}{3}\$ Car. Arrable containing A parcell of heathy pasture 1/10th pt profitable cont A parcell of heathy pasture \$\frac{1}{2}\$ profitable containing A parcell of Arrable cont	005200	051000 000200 040200 011000	103000	James Darcey ≠		*
37	Edmund Mc Murrogh Fagrart o Flahartye	Ackerisbege Lardaduath Emlaghbege and Shannaghare 4 Car part of Sellernath Arrable containing A pcell of Mount ⁿ 1/12 pt profit Containing Wast Bog containing	124000	036000	048000	James Darcey ≄		
32	Murrogh & Edmund o Flaharty 5/7th pts {	Knockanekerish of Stony Mountain 1/10th pt profitable containing	216000	023000	025000	Earle Clanrickard W James Darcey Edward Browne		*
31	Began Mc Murrogh o Flaher- tye 3 Car & ½ a Car ¼th of a Car Phelim Mc Turlogh o Toole ¼ of a Car David Mc Killaduffe o Toole ¼th Dwauld o Toole ½ a Car- tron and Phelim Mc Pheagh o Toole ¼th of a Cartron	Umma 5 Cartrons Arrable & Stony pasture 1/4 pt profitable cont Memorandum That ye 1/4 Quarter of Lecarrow was measured within ye Gleab of Umma	192000	0640,.00	039000	James Darcey ♯ John Browne ♯		
33	Bryen M° Murrogh o Flahartye ½ a Car and ⅓ of a Car Dowallagh o Toole ⅓ of a Cartron Connor o Toole Owane o Toole ⅓ of a Car. John o Toole ½ a Cartron	Ackerasmore ½ a qur half Arrable ye other half Stony pasture whereof ¼ wast containing A parcell of Stony pasture ½ wast A parcell of Stony Mountain 1/16th pt profitable cont	015000 022200 047000	044000 022200 003000 069200	075000	James Darcey ≉		p. 13
34 B C	Edmund Mc Murrogh o Flahartye	part of Acrisbeg four Cartrons of Sillernath Arrable containing A parcell of Stony pasture ½ pt. profitable cont A parcell of heathy pasture 1/12th pt profitable cont	025000	035000 025000 006000	040000	Richard Martin ≠ Edward Browne ≠		
35 B C D	Owen Mc Donnell Roe o Flaharty	Rassdullen part of ye Towne of Sallernath I Car Arrable containing	010000	027000 001000 007000 011000	045000	James Darcey ≠ Edward Browne ≠		

Co. Galway: Umma Parish: Ballinhince Barony

No. of Refer- ence in ye Alpha- bett	Proprietors Names Anno: 1641	Denominations .	Number of Acres unpro- flitable	Numbr. of Acres pro- fittable	No. of profittable Acres disposed of on ye Acts	To whom soe disposed wth their Title whether by Decree, Certificate or Patent, References to ye Record thereof	No. of ye Book or Roll & of ye Page or Skin	No. of ye pfittable Acres remaining undisposed
B C D H		Iland in ye Sea not found in the plott Creelan als Arctittant Longbay Lambay Muckeough 4 Island ½ pro Muckeough Turbort an Island 1 Car	050000	050000	} 010000 050000 } 025000	John Browne ≠ Richard Martin ≠ Richard Martin ≠		

¹For the remainder of the barony of Ballynahinch see p. 29

ROSS 1 BARONY

Co. Galway: Rosse Parish¹: Ross ¹/₂ Barony

No. of Refer- ence in ye Alpha- bett	Proprietors Names Anno: 1641	Denominations	Number of Acres unpro- fitable	Numbr, of Acres pro- fittable	No. of profittable Acres disposed of on ye Acts	To whom see disposed wth their Title whether by Decree, Certificate or Patent, References to ye Record thereof	No. of ye Book or Roll & of ye Page or Skin	No. of ye pfittable Acres remaining undisposed
93	Murrogh o Dow o Flahartye 1 Car Thom Oge M° Red- mund Joyce Walter M° Edmund Joyce & Ed- mund M° Walter Joyce \(\frac{1}{2}\) a Car equall Shares Richard M° Edmund Choyce \(\frac{1}{2}\) a Cartron	Ruderin ½ a Quartr Knockillen ½ a Cartron Arrable & pasture 3 pts profitable containing	094000	1890,.00	189000	Dr Seele for Dublin College∠		p. 14
92	Murrogh Na Dow o Flahartye {	Darisnanane ½ a Quarter Arrable & pasture ½ profitable containing	052000	053000	} 053000			
91	Teige o Flaharty ½ a Qu ^r & ¾ of a Car Walter Me Edmund ¼ of ½ a Car	Drumin ½ a Quartr Deamindingon½ a Cartron Arrable & pasture½ profitable containing	192000	192000]	Dr Seele for Dublin College∠		
94	Walter Mc Edmund Joyce {	Castellie ½ a Cartron Rocky Arrable ¾ pro Con	041000	083000	} 083000			
95	Richard Mc Moyler Joyce ½ a Cartron Teige Öge o Flahartye ½ a Car	Glankighan r Cartron Rough Mountain r/20th profitable containing	279000	018000	} 018000	Sr James Cuffe∠		
90	Walter Mc Edmund Joyce	Bonavanmucke r Cartron Mountain pasture r/r2th pt profitable cont A peell of Arrable cont	160000	015000	045000	D ^r Seele for Dublin College∠		
96	Teige Oge o Flahartye 3 of a Car or Qu ⁷ Thomas Blake & Walter M ⁶ Ed- mund Choyce 3th of a Car	Capperorie & Moyter i Cartron Woody Mount 1/12th profitable Cont	217000	020,.000	020000	Sr James Cuffe		
89	Murrogh a Na Dow of Flahartye ½ a Car Thom Lynch ¼th of a Car the rest is Teige Oge fflaharties	Dowlitter ½ a Quartr Finane 3 Cartrons Capparory ½ a Car. Arrable and pasture ¼th pt pro. containing	402000	117000	117000	Acres Sett of on ye next side		
		A parcell of pasture wood profit- able A parcell of Rocky Mountain all wast containing	105000	054000	015000 015000 001000 141000	Sr. James Cuffe∠ Dr Scele for Dublin College∠ Edward Browne ≰		p. 15
97	Murrogh a Na Dow o	Mamtrasna i Car. and ½ a Cartron greasable Mountain i/16th prof.	468000	031000	00000	Sr James Cuffe∠		
В		A parcell of wast Mount ⁿ Cont.	498000	1	012000	Dr Seele for Dublin College∠		
		*		-031000	-]			147.
88B	Flahartye i Car & 3th of a Car Andrew Lynch 3ds	Cornalin r Cartron Towrelagagh r Car grasable Mardrumin Mountain		061000				
С	of a Car Thom Mo Edmund Joyce Lack Car and Lin of a Cartron	A parcell of Arrable cont		015000	076000			
98	Murrogh Na Dow	Litterlagagh I Car. grasable)				Dr Seele for Dublin College∠		
	{	Mountain 1/10th pt. profitable cont A parcell of Arrable cont	885000	059000				
		A parcell of Afrable cont		062.,000	062000			
				002.,000	-]			

Co. Galway: Rosse Parish: Rosse ½ Barony

No. of Refer- ence in ye Alpha- bett	Proprietors Names Anno: 1641	Denominations	Number of Acres unpro- flitable	Numbr. of Acres pro- fittable	No. of profittable Acres disposed of on ye Acts	To whom soe disposed wth their Title whether by Decree, Certificate or Patent, References to ye Record thereof	No. of ye Book or Roll & of ye Page or Skin	No. of ye pfittable Acres remaining undisposed
B C D	James Oge Darcye Murrough a Dow o Flahartye	Attagh Cartron Drilaghan I Cartron Seaghmore I Cartron Knockanhow I Car Drummindiagh I Car Carteranbegg I Car, pt of Glantarke grasable Mountain I/I5th pt profitable containing A parcell of Stony Arrable 3ths profitable containing A parcell of Mountain I/I5th profitable containing A parcell of Arrable cont A parcell of wast Bog cont	318ooo 056ooo 827ooo	023000 148000 006000	042000	Sr James Cuffe∠ John Hawes∠ Dr Seele for Dublin College∠		
E		Parcells of Islands an other Hand all Arrable containing		255000				
68 B	Murraghan Dow o Flahartye	Behannagh r Car. grasable Mountain r/r5 th profitable containing A parcell of Arrable and Wood pt processor containing	158000	011000	030000	Sr James Cuffe∠		p. 16
70	Sr Robert Lynch & of the whole and Sr Thom Blake & th of ye Same Quarte	Derclehan r Car Mountain r/r5 th part profitable containing	569000	042000	028000	Dr Seele for Dublin College∠ Plus		
71	Teige o Flahartye 1sth and 1/16th of the whole Quarter	Cappenahoult one Cartron of Mountain 1/15 th pt. pro. containing A parcell of Arrable cont	306000	022000	023113	Dr Seele for Dublin College∠ Plus		
72	Richard Mc Henry Joyce {	Taunatell I Cartron rough Mountain I/20th pt profitable containing	142000	007000	050000	Dr Seele for Dublin College∠		
73	{	Barkromlin r Car Mountain 1/15 th pt prof. containing A parcell of Arrable cont	175000	012000	014000	Dr Seele for Dublin College∠ Plus		
74	Moyler M° Rickard Joyce \$\frac{1}{3}\$ of a Car and \$I/0^{\text{th}}\$ pt of a Car and the \$I/0^{\text{th}}\$ pt of \$y^{\text{c}}\$ \frac{1}{3}\$ of a Cartron & \$\frac{1}{6}\$ pt of the other Cartron Richard oge Joyce \$\frac{2}{3}\$ pts of a Car Henry M° Fiagh Joyce \$\frac{1}{3}\$ of a Cartron Teige Oge o Flahartye \$I/12^{\text{th}}\$ pt of a Car. Andrew Lynch fitz William \$\frac{2}{4}\$ pts of a Cartron	Maine ½ a Quar ^r grasable Mountain with some pasturable wood 1/12 profitable containing A parcell of Arrable containing More by Distribucon	080,.0.,00	041000 039000 370000 450000	076000	John Browne ‡ Dr Seele for Dublin College∠ Maw Thompson∠		

Co. Galway: Rosse Parish: Rosse ½ Barony

No. of Reference in ye Alpha- bett	Proprietors Names Anno: 1641	Denominations	Number of Acres unpro- ffitable	Numbr. of Acres pro- fittable	No. of profittable Acres disposed of on ye Acts	To whom soe disposed wth their Title whether by Decree, Certificate or Patent, References to ye Record thereof	No. of ye Book or Roll & of ye Page or Skin	No. of ye pfittable Acres remaining undisposed
75 B C D E H G K	Nicholas Oge French 3 Cartrons 1/21th pt of ½ a Car Edmund M° Tibbott Joyce 10/12th pt of ½ a Car Moyler M° Richard Joyce ½th of ½ a Car and ¾ds of ½ of ½ of ½ a Car and 1/20th pt of ½ a Cartron Moyler M° Henry Joyce ⅓ of ½ of a Cartron	Termekille I Qur I/20th pt. prof. containing A parcell of Arrable cont A parcell of unprofitable Bog A parcell of Arrable cont A parcell of Arrable cont A parcell of Arrable cont A parcell of Mountain I/40th pt pro containing A parcell of unprofitable Bog containing A parcell of Mountain I/40 pt. profitable containing A parcell of Mountain in Common to No 78:77 and 75 I/40th pt. prof containing	1308000 158000 390000 064000 141000	069000 030000 003000 004000 010000	155000	Dr Seele for Dublin College∠		p. 17
76	Sr Thom Blake ½ a Car Tage Oge O Flahartye ½ a Car Rob¹ Mc Redmund Moyler Mc Murrogh & Thom Mc Killaduffe Joyce I Car and ½ of a Cartron equall sharears	Core ½ a Quarter Mountain 1/20 th } pt pro. containing	473000	025000	} 020000	John Browne ≄ Maw Thompson ∠		
77	Teige o Flahartye § of a Cartron Edm ^d Me Flagh o Choyce § of a Cartron	Oggull r Cartron pt of ye 1/2 Quarter Ragh mountain 1/20th pt profitable cont	460000	024100	} 024100	Dr Seele for Dublin College∠		
78	Moyler Mc Rickard Joyce {	Mamgaunagh i Cartron Srani- gawna Cartron Seagh Redmund i Car of Mountain i/16 pt. pro. cont	132700	089000	117000	John Browne∠		
85	Andrew Linch 5	Brinan I Quartr of Mountain pasture 1/16 pt. profitable cont	585000	040000	047000	John Browne ≠		
	}	A parcell of woody Arrable cont		037000	030,.000	John Hawes /-	,	
86	Murrogh a Na Dow o Flahartye	Funshinaugh ½ a Quart Mountain }	515000	034000	} 034000	Dr Seele for Dublin College∠		p. 18
83	Sr Robert Crestie {	Gouginie I Quar of Mountain pasture I/20th pt profitable cont A parcell of Arrable cont	1143000	060000	81000	Cressey Taseborrough 1 qe		
84	Earle of Clanrickard	Koylenamikan ½ a Quart* of Mountain pasture r/20th pt pro. cont	257000	014000	} 014000	Earle Clanrickard ½ qr Wo		
79	Sr Robt Crestie {	Derien I Cartron Mountain pas- ture I/20th profitable containing	264000	014000	} 014000	Cressey Taseborrough 1 Car		
82	Teige Oge o Flahartye 3½ Cartrons Morragh Na Dowe o Flahartye ½ Car.	Lee ½ a qu* Mountain pasture 1/roth pt pro. containing	311000	034000	014000	John Browne ≠ Maw Thompson ∠		

Co. Galway: Rosse Parish¹: Rosse ¹/₂ Barony

No, of Refer- ence in ye Alpha- bett	Proprietors Names Anno: 1641	Denominations 	Number of Acres unpro- ffitable	Numbr. of Acres pro- fittable	No. of profittable Acres disposed of on ye Acts	To whom soe disposed wth their Title whether by Decree, Certificate or Patent, References to ye Record thereof	No. of ye Book or Roll & of ye Page or Skin	No. of ye pfittable Acres remaining undisposed
80	Moyler M° Rickard buye Joyce & pt Waltr M° Edmund Grana Joyce & of a Car Rory o Flahartye & of a Car Shane M° Robin & pt of a Cartron	Collanebee r Cartron of rough Mountaine r/20th pt profitable containing	914000	048000	048000	Dr Seele for Dublin College∠		
81	Teige o Flahartye	Bonnaveskan r Car Mountain pasture r/20th pt profitable containing	741000	039000	039000	c		
103	Sr Thom Blake	Qilliaugh i Cartron Mountain pasture i/16th pt pro. cont	480000	032000	} 021113 017200	Dr Seele for Dublin College∠ Sr Thomas Blake∠		
02	Idem	Mountterone ½ Qur Mount n past }	530000	035000	023300	John Browne ≠		
В	{	A pcell of Stony Arrable & wood the pt pro. containing A parcell of Mountain 1/20th pt	096000	032000	044227	Dr Seele for Dublin College∠		
		prof containing }		071000	003000	Plus		
104	Rory Oge o fflahartye and Teige o Flahartye equall Sharers	Lenane 1 a Quar of Mountain pasture 1/20th pt profitable cont A parcell of pasture wood 1th pt profitable cont A parcell of woody Arrable 1th pt profitable cont A parcell of Arrable cont	1675000 007000 181000	088000 003000 060000 002000	153000			P
01	Murragh Na Dow o Flahartye	Gollan I Cartron Mountain pasture I/16th pt profitable containing	290000	019000	} 019000	Dr Seele for Dublin Colledge∠		
в С	James Oge Darcye	Tawnalin and Foahagh ½ qu² of Mountain pasture 1/16th pt profitable containing	970000	064200	082000			
99 B C	Sr Robert Crestie	Shannacarraghan ½ a Quartr of Mountain pasture r/r6th pt profitable containing . A parcell of Mountain r/40th pt profitable cont . A parcell of Arrable cont .	352000 228000	023200 005300 021000	050100	Sr Robt Cressey ½ qr		
105	Idem	Derin I Quartr Mountain I/Ioth pasturable I/2oth pt profitable cont A parcell of Arrable cont A parcell of Arrable cont A parcell of Arrable cont	2707000	142000 009000 120000 025000	296000	D ^r Seele for Dublin Colledge∠		

¹ For the remainder of the parish of Ross, see p. 38.

Co. Galway: part of ye Parish of Conge1 in the 1/2 Barony of Rosse

No. of Refer- ence in ye Alpha- bett	Proprietors Names Anno: 1641	Denominations	Number of Acres unpro- ffitable	Numbr. of Acres pro- fittable	No, of profittable Acres disposed of on ye Acts	To whom see disposed wth their Title whether by Decree, Certificate or Patent, References to ye Record thereof	No, of ye Book or Roll & of ye Page or Skin	No, of ye pfittable Acres remaining undisposed	1
36	Sr Thom Blake	Toberbroge i qur Killinlena i quar Ardnegee i quar Arrable & good pasture containing		330000	\[\begin{pmatrix} 200000 \\ 010000 \\ 120000 \\ 330000 \end{pmatrix} \]	Thomas Deane # Dominick Browne # Sr Thomas Blake #		,	p. 20
37	Ionuck Lynch	Ballymaglanhy i qur of Arrable and good pasture cont		095000	095000	Thomas Deane #	4		
38	Earle of Clanrickard	Carrowbane 1 Quar Arrable containing		014000	014000	Earle Clanrickard 1 qr Wo			
39	Sr Thom Blake	Ardane I qur of Arrable and }		175000	175000	John Darcey ≄			
40	Idem	Gortnaclossagh & Brendrum 2 qurs of Arrable & pasture cont		130000	{ 040000 09000	Thomas Deane ≠ Dr Seele for Dublin Colledge ∠			
41	Teige Oge o Flahartye	Cloonenamarue ½ a Qur of Arrable and pasture containing		039.,000	\$ 006000	John Darcey & Dominick Browne &			
42	Sr Robert Cressye	Clogher r qur inter-mixt with Rockes arrable & pasture 1th	024000	074000	074000	Cressey Taseborrough 1 qr			
43	Sr Thom Blake	pt wast cont Ballimaquine 1 qur Arrable &		040000	040000	John Darcey ♯			
44	Sr Robt Cressy ½ Ulicke { Bourke ½	Shrubby pasture containing Bonedisert i qur of Arrable & pasture cont		088000	{ 044000 }	Thomas Deane ≠			
45	Sr Thom Blake $\frac{1}{3}$ Richard Shoy $\frac{1}{3}$ Tage o Flahartye $\frac{1}{3}$	Capcorcog als Tumbrune 1 Qu ^r Arrable and pasture cont		124000	120000	Thomas Deane ‡ Dominick Browne ‡			
451	Sr Thom Blake	Kellcapcossan r qur of Arrable } & pasture cont		118.,000	118000	Sr Thomas Blake∠			
46	Earle of Clanrickard {	Carrowhekin r Qur of Arrable and pasture containing		110000	{ 110000 097000	Earle Clanrickard I qt W Sr Edward Ormesby			p. 21
47	Sr Thom Blake	Dooraigh 1 Quar Some decayed woods of Arrable & pasture cont		207000	207000	John Darcey ≠			
48	Idem {	Carrowkille i Qur 4th wast ye rest arrable & pasture containing	045000	137000	\ \ \ \ \ \ \ \ \ \ \ \ \ \ \ \ \ \ \	John Browne ≠ Dr Seele for Dublin Colledge ←			
49	Idem 5	Tumninan r qu' intermixt with arrable & pasture wth Mountain	077000	231000	\$ 077000	John Browne #			
	l	‡ pt wast ye rest prof containing	-77	231	154000	Dr Seele for Dublin Colledge∠			
50	Teige o Flahartye ½ C \$ of ¼ Richard Mc Henry ¼th and ¼ of ¼	Carownacarga I qur intermixt arrable and pasture wth mountain ½ wast the rest profitable containing	444000	444000	{ 338000 106000	Dr Seele for Dublin Colledge∠ John Browne			
51	Sr Robt Hussey	Durus 2 Quartrs intermixt with patches of Arrable and pasture & Mountain 3 wast ye rest profitable containing	408000	220000	220.,000	Sr Robert Cressey 2 qr			
52	Sr Robt Cressy	Doaghty 1 Quar Mountainous pasture 1/15th part profitable	661000	047000	1				
Α	}	A parcell of arrable and pasture		126000					
В		A parcell in controversy wast Mount 1/20th pt pro cont	028,.000	002000	175000	Cressey Taseborrough i qr			
				175000					

¹The remainder of Cong parish is in the barony of Kilmaine, Co. Mayo.

Co. Galway: Part of Conge Parish in the ½ Barony of Rosse

No. of Refer- ence in ye Alpha- bett	Proprietors Names Anno: 1641	Denominations .	Number of Acres unpro- fitable	Numbr. of Acres pro- fittable	No. of profittable Acres disposed of on ye Acts	To whom see disposed wth their Title whether by Decree, Certificate or Patent, References to ye Record thereof	No. of ye Book or Roll & of ye Page or Skin	No. of ye pfittable Acres remaining undisposed
53 A	Ea. of Clanrickard	Carrowgarue I Qur wast Mount ⁿ 1/15th pt pro. cont A pcell of arrable & past cont	577000	041000	106000	John Browne ≠ Earle Clanrickard r q ^r W ^o		
54	Earle of Clanrickard ‡ Edmund Shoy ‡	Emorky r qur mountain pasture r/10th pt profitable cont A parcell of Arrable and pasture containing A parcell of Arrable and pasture containing	428000	058000 033000 045000	034000	John Browne ≠ Earle Clanrickard 3 Car Wo		p. 22
55 A B	Sr Thom Blake	Tumsnaue r Quar mountain pasture it pt profitable containing A parcell of arrable cont A parcell of arrable and pasture containing	164000	024000	104000	John Browne ≠		
56	Sr Robt Cressye	Innisdavy an Iland in Lough Corbe belonging unto the 2 Qur of Durus being at ye Number (51) arrable and pasture containing		015000	015000			
57	Idem {	Innish Robin an Iland Lough Corbe belonging to the afore- said 2 Qurs of Durus arrable containing		0090.,00	009,.000	Cressey Teasborrough		
58	Earle of Clanrickard	Innisdurus an Iland in Lough Corbe belonging unto ye afore- said 2 Qu ^{rs} of Durus Arrable & pasture cont		061000	061000	Earle Clanrickard I qr Wo		
59	Sr Robt Cressye	Inishgeele an Iland I Cartron in Lough Corbe belonging unto ye 2 Qurs of Durus Shrubby pasture containing A parcell of arrable belonging to ye Same Cont		040000	060000	Cressey Taseborrough 1 Car		

Co. Galway: Ballynekill Parish: Ballinehince Barony¹

No. of Reter- ence in ye Alpha- bett	Proprietors Names Anno: 1641	Denominations	Number of Acres unpro- flitable	Numbr. of Acres pro- fitable	No. of profittable Acres disposed of on ye Acts	To whom soe disposed wth their Title whether by Decree, Certificate or Patent, References to ye Record thereof	No. of ye Book or Roll & of ye Page or Skin	No. of ye pfittable Acres remaining undisposed
100	Moyler Me Rickard Shoy ½ thereof and Murrogh Me Bryan o Fhaharty Esqr ½ thereof	Finishlagh I Car. part of the four Quarts of Ballynekill being pasturable Mountain I/16th part profitable containing	457000	030000	018000	Richard Martin ≠ John Hawes ∠		p. 23
101		One parcell of Rocky high wast Mountain belonging to Finishlagh No. 1 and to Literbrackan No. 6	914000					
103	Earle of Clanrickard ½ there- of and Edmund o Flahar- tye Esq ^r ½ thereof	Logetirne ² & Tuorin Icoony I Cartron & thereof belonging to ye Quart ² of Dawrus. N° 25 & ye other half being part of y° 2 Qu ² of Moyard containing of Mountain I/16th pt profitable	760000	051000	025200	Earle Clanrickard ½ Car W° Richard Martin ≠		
104 AB	Edmund o Flahartye Esq [‡] 3 pts thereof	Glancrawe r Qur containing two parcells of arrable		042000]			
C D	Rory o Flahartye {	Course Wood &c ½ pro A parcell of pasturable Mountain 1/10th pt prof containing	007000	007000 228000	277000	S [₹] Thomas Merredith ∠		
108 A B	Daniell M° Owen o Flahartye	Derryn ½ a Cartron part of Ros- reagh N° 26 Mountain 1/16 pt profitable cont A parcell of high steep Mountain 1/40th pt prof containing	131000	008000	012000	Dr Seele for Dublin Colledge∠		
102 B	Edmund o Flahartye Esq ^r	Litterbrackan I Car cont of arrable A parcell of pasturable Mountain 1/16th pt pro containing	549000	012000	048000	John Hawes∠		
106	Edmund o Flahartye Esqr	One parcell of Land called Lick- nevarne & Candughell part of ye 2 Qurs of Runmoyle being Boggy wet Mountain 1/16th pt prof containing	482000	032000	32000	D ^r Seele for Dublin Colledge∠		p. 24
abc abc de	Idem	Cossekillarie r qur 3 parcells of Arrable cont Two parcells of Course wood ½ wast cont A parcell of pasture Mountain r/r2th pt pro cont	044000	065000	293000	Sr Thomas Merridith ∠		
107 a b c	Idem ··	Keilemore Glancarbedmore Gort- nefunshine Rossynelee & Shana- haraghane 3 Car and ½ a Cartron f three parcells of Arrable		058000				
Ď E F		A parcell of course wood ½ wast containing Two parcells of pasturable Moun-	044200	044200	213000	James Darcey ≠		
G		tain 1/20th pt pro cont A parcell of Rocky Mountain 1/40th pt profitable cont	471000	012000	001200	Plus		
			1	214200	-]			

County Galway: Ballinekill Parish: Ballynehince Barony

No. of Refer- ence in ye Alpha- bett	Proprietors Names Anno: 1641	Denominations .	Number of Acres unpro- ffitable	Numbr. of Acres pro- fitable	No. of profittable Acres disposed of on ye Acts	To whom soe disposed wth their Title whether by Decree, Certificate or Patent, References to ye Record thereof	No. of ye Book or Roll & of ye Page or Skin	No. of ye pfittable Acres remaining undisposed
AB cd E	Donnell M° Owen o Flahartye	Polecaple I Qur two parcells of Course Arrable mixt with Heath and Rough pasture the pt wast cont Two parcells of pasturable Mountain I/I6th pt prof containing A parcell of wast high Mountain containing	019000 1322000 217000	059000	147000	Earle West Meath ≠		
B C D	Edmund o Flahartye Esqr	Littergisse I Qur one parcell of Arrable intermixt with heath and Rocky pasture whereof } pt wast containing A parcell of course wood ½ wast containing A parcell of pasturable Mountain I/16th pt pro cont A parcell of wast mountain	034000 015000 951000 898000	103000 015000 063000	181000	Earle West Meath ≠		p. 25
A B D	Idem	Glancarbedbeg I Car part of the 2 Qurs of Dawrus containing Arrable A parcell of pasturable Mountain I/16th pt profit containing Two parcells of wast Mountain More by Corke house book the Distribucon is mended	827000 277000	006000 055000 010000 061000[sic]	061000	Earle West Meath # Richard Martin #		
110	Connor Oge o Duan ½ thereof Edmund o Flahartye Esqr ¼th pt thereof Donnell M° Owen o Flahartye ½th pt thereof	Moyllyn r Cartron r parcell of Arrable cont A parcell of Mountain r/16th pt wast containing	323000	014000	035000			
117	Edmund o Flahartye Esqr 3 Car and 1th pt of a Car thereof and Jeffry Martin 5/6 pts of a Cartron	Banoage and Attyrowertie r qu ^r A parcell of arrable cont A parcell of pasturable Mountain 1/10th pt profit containing	894000	088000	088000	Earle West Meath #		
116	Edmund o Flahartye Esq ^r	Killkell half a Quar part of ye 2 Quartrs of Barre of past Mountain 1/10th pt pro cont	540000	060000	660000			
115 A B	Teige Kittagh o Flahartye	Litterfrack I Car part of the 2 Qurs of Dawrus a parcell of Arrable cont A parcell of pasturable mountain I/Ioth pt profit containing	270000	020000	049000			p. 26
114 В С	Rory o Flahartye	Dirrenchillyn and Tullegihy half a Quartr containing A parcell of Mountain 1/12 pt profitable cont a parcell of wast Mountain containing	758000	057000	057000	Earle West Meath #		

Co. Galway: Ballynekill Parish: Ballynehince Barony

(1	
No. of Refer- ence in ye Alpha- bett	Proprietors Names Anno: 1641	Denominations	Number of Acres unpro- fitable	Numbr. of Acres pro- flittable	No. of profittable Acres disposed of on ye Acts	To whom soe disposed with their Title whether by Decree, Certificate or Patent, References to ye Record thereof	No. of ye Book or Roll & of ye Page or Skin	No. of ye pfittable Acres remaining undisposed
AB C	Edmund o Flahartye Esq ^r	Tuorynnae ½ a Qur part of ye four Qurs of Runemoyle cont 2 parcells arrable A parcell of pasturable Mountain 1/10th pt profit containing	809000	037000	126000	Earle West Meath #		
118	Donnell Mc Owen o Flahartye	Umgee ½ a Quartr of pasturable \(\) Mountain 1/10th pt profitable \(\)	505000	056000	{ 056000 006000	Earle West Meath \$\pm\$ George ffrench \$\pm\$		
120 A B	Edmund o Flahartye Esqr {	Rossleage ½ a Qur containing Arrable a parcell of pasturable Mountain r/roth pt prof containing	114000	026000	038000	ffrancis Browne #		
121 A B	Edmund o Flahartye Esq ^r	Dawrus ½ a Qur Arrable intermixt with heath and Rockes ¾ pts profit cont a parcell of Mountain 1/10th pt pro cont	336000	006000	043000	Earle West Meath ≠		
122 A B	Edmund o Flahartye Esqr	Tullaghmore and Tullaghbegg I Qur and half Quartr pte of ye four Qurs of Rynemoyle Parcell of Arrable intermixt with heath 4th part wast containing A parcell of Mountain I/Ioth pt prof containing	054200 848000	163200 094000 257200	257200	Earle West Meath ≠ Marchioness Clanrickard ≠		p. 27
abc ef D	Edmund o Flahartye Esq ^r	Runemoyle 2 q ¹⁸ &c five parcells of arrable & intermixt with heath Bogg and Rocks ½ pt wast containing. A parcell of pasturable Mountain 1/20th pt pro. containing	063000	188000	245000	Earle West Meath \$\neq\$		
124	Edmund o Flahartye Esquire	The Iland of Ruo Illan part of the half Qur of Dawrus No 21 Arrable intermixt with good Dry heath cont		022000	022000			
125 A B	Earle of Clanrickard	Dawrus ½ a Qur intermixt with arrable and course pasture ¼ pt wast containing. A parcell of pasturable Mountain the pt profit cont	011,.000	034000	042000	Earle Clanrickard ½ qr Wo		v.
126 A B	{	Rossreagh 3 half Cartrons part of you two Moyard a parcell of Arrable containing A parcell of pasturable Mountain the profit containing	051000	031000	038000	ffran Browne \$		
119 B	Murrogh ne Mart o Flahartye Esq ^z	Moyard five Cartrons of Arrable and pasture cont A parcell of pasturable Mountain the pt profit containing	522000	093000	167000	Earle West Meath ≠		p. 28

County Galway: Ballinekill Parish: Ballinehince Barony

-					1		1	
No. of Refer- ence in ye Alpha- bett	Proprietors Names Anno: 1641	Denominations	Number of Acres unpro- fitable	Numbr. of Acres pro- ffittable	No. of profittable Acres disposed of on ye Acts	To whom see disposed wth their Title whether by Decree, Certificate or Patent, References to ye Record thereof	No. of ye Book or Roll & of ye Page or Skin	No. of ye pfittable Acres remaining undisposed
130	Edmund o Flahartye Esq ^r {	Corvocullin and Knocknerath half a Quartr of pasturable Moun- tain } pt profit containing	437000	064000	064000	Earle West Meath ≠ George ffrench ≠		
127	Donnell M° Owen o Flahartye	One half cartron peell of Arrable Land called Cloonaderdaowen part of ye half Quart of Rossreagh cont		015000	005000	Richard Martin ≠		
128	Edmund o Flahartye Esqr	reagh cont Sligagh r Cartron containing Arrable and good pasture		038000	038000	ffran Browne ‡		
129 A B	Idem	Garranebane r qr containing good heathy pasture intermixt with severall Small parcells of Arrable whereof the two wast sog cont	0410,.00	097000	097000			
132	Edmund o Flahartye Esq ^r \$\frac{2}{3}\$ pts thereof Donnell Mo Owen o Flahartye \$\frac{1}{3}\$ pt thereof	Cloonecrech & a Qur part of ye four Quars Ballinekill cont of Arrable and pasture		044000	044000	Earle West Meath #		
133	Edmund o Flahartye Esq ^r {	Tivemore r Cart part of ye four Qurs of Ballinekille of arrable intermixt wth heathy Course pasture the pasture to pastur	006,,0,,00	025000	025000			
134 A B	Edmund o Flaharty Esqr	Rosse and Derrylahane three Cartrons and half Cartron par- cell of Ballynekille cont of Arrable and pasture A parcell of dry heathy pasture 1 pt pro cont	083000	059000	087000			p. 29
136 A B	[Idem {	Mamffin and Ardkell 3 Cartrons and half a Car part of Balline-kille cont Arrable A parcell of Mountain 1th profitable	154000	023000	074000	Earle West Meath #		
135	Edmund o Flahartye Esq ^r † pt thereof Edm ^d M ^c Edm ^d o Flahartye † pts thereof	One Hand called Freegh Hand part of ye ½ Qur of Killkell containing of Arrable and pasture		019000	019000			*
137 A B	Jeffry Martin	Treany ½ a Quar pt of ye four Quartrs of Ballinekille Arrable containing A parcell of pastureable dry Mountain ½ pt pro cont	044000	047000	064000			
С	Gleabe	A parcell of Gleab Land whereon standeth the ruinous parish Church of Ballinekille containing of Arrable		003000	001000	George ffrench ≠		
131 A B	Edmund o Flahartye Esqr thereof and Jeffrey Martin half	Tuoryne ½ a Quar part of ye four Quartrs of Ballynekille Arrable containing A parcell of Mountain §th pt pro cont	318000	023000	069000	ffran Browne ≠		

Co. Galway : Ballynekill Parish : Ballinehince Barony

No. of Refer- ence in ye Alpha- bett	Proprietors Names Anno: 1641	Denominations	Number of Acres unpro- ffitable	Numbr. of Acres pro- ffitable	No. of profittable Acres disposed of on ye Acts	To whom soe disposed wth their Title whether by Decree, Certificate or Patent, References to ye Record thereof	No. of ye Book or Roll & of ye Page or Skin	No. of ye pfittable Acres remaining undisposed
139 A	Edmd Mc Edmund o Flahartye	Garvebally & Shyane ½ a qur Arrable cont A peell of Mount 1 % pro cont	493000	029000	059000	ffran Browne ≠		
138 A B	Edmund o Flahartye Esq ^r	Shanballyard 1 Car and ½ a Cartron part of the four Qurs of Cleggin Arrable cont A parcell of pasturable Mountain whereof ½ profitable cont	139000	099130	025130	ffran Browne #		p. 30
140 A B	Murrogh o Flahartye Esqr 1/10th pt thereof and Bryan Mc Murrogh o Flahartye 9 Cartrons or 9/10 pts thereof	Cleggin 2 qurs and ½ a qur Arrable cont A parcell of pasturable Mountain & dry heath ½ pt profitable A parcell of Mountain 1/12th profitable containing ••	460000	240000 153000 022000 415000	415000	John Browne ≠ Nicholas Bayly ≠		
141	Sr Robt Cressy knt	One Iland called Ilandacrunny belonging to the dissolved Monastery of Conge Arrable containing		035000	041000	Cressey Taseborrough : P.		

Co. Galway: Ballendoon Parish: Ballinehince Barony

1	Murrogh o Flahartye Esq ^r and his Mother	Bonoune I qur of Rocky and Stony past intermixt with Six acres of arrable of ye web Qur I/16 pt is profitable on this Qur there stands a Castle and a Church and a little Mill A parcell of Logh	221000	021000	021000	Edward Geoghegan ≄	p. 31
R R	Idem	Alebracke I qur all Rockes and Sand 1/14th pt profitable the rest wast containing. A parcell of Rocks over flowed by every tide wast containing Iland Virah a parcell of ye Qur of Balleloy belonging to No 3 Iland Cappull a small Rocky parcell being pt of ye Qur of Alebracke wast containing	259000 031000	020000	020000	Edward Geoghegan	1
3	Laughlin o Loy	Ballyloy I qur all Rocky course pasture intermixt with 2 acres of Arrable profitable of this Qur I/I6th pt Cheife Rent due Rory o filaharty out of this £ s Qur every year 23 4 Ster	174000	014000	015000	Edward Geoghegan ≠	
4	Murrogh o Flaharty Esqr and Jeffrey Martin	Knockananarged I Qur all Rocky pasture intermixt with one acre of arrable 1/14 pt profit to Murrogh o Flahartye Esqr 3 Cartrons and Jeffrey Martin I Car cont	128000	010000	010000	Edward Geoghegan ≠	

Co. Galway: Ballendoon Parish: Ballinehince Barony

No. of Refer- ence in ye Alpha- bett	Proprietors Names Anno: 1641	Denominations .	Number of Acres unpro- flitable	Numbr. of Acres pro- ffittable	No. of profittable Acres disposed of on ye Acts	To whom soe disposed wth their Title whether by Decree, Certificate or Patent, References to ye Record thereof	No. of ye Book or Roll & of ye Page or Skin	No. of ye pfittable Acres remaining undisposed
5	Dermot M° Maughan Carbrey M° Gilldouffe and others James o Doune Edmund M° Moyler Duffe	Dowhinan I qr to Dermot Mc Maughan 1 a Cartron & 1 of 1 a Car to Carbrey Mc Gillyduffe 2 of a Car and 2 pts of 1 a Cartron to James o Doune 1 a Car and the said James holds in Mortgage from Edmund Mc Moyler Duffe 1/10th pt of 3 Car. Carbrey Mc Gilliduffe holds yc rest of this Quartr in Mortgage from Edmund Mc Moyler Duffe all Rocky pasture mixt with 3 Cartrons of Arrable 1/16th pt profit containing Inishbare and three more Small Rocks about it belonging to No 5	199000	006000	016000	Edward Geoghegan ≠		p. 32
6	Murrogh o Flahartye Esq ^r and James Doone holds this Qua ^r equall propriet ^{rs}	Ballylemy I qur all Rocky pasture mixt with two acres of Arrable I/10th pt profit A parcell of Rocks wast of this Quarter Iland Tini a parcell of Rocky pasture of this Qur containing Iland kinnally A parcell of Rocky pasture part of this Quartr cont besides two little Small Rocks lying by them all of this Quarter Iland Emull a parcell of the Quartr of Dowhinan Rocky pasture part of N° 5	097000	012000 002000 004000 004000 005000	014000	Edward Geoghegan ≄ Richard Martin ≄		•
7	Connor o Donnee and Carbrey M ^c Gilleduffe	Donlahan I qur Connor o Done I Cart and Carbrey Mo Gilliduffe yo other 3 Car. all Rocks and Sand I/Ioth pt profit cont A parcell of Rocks overflowed by every tide meere wast cont Iland Inchman a parcell of Rocks part of yo Qur of Dowhinan being No 5. Inchecurra A parcell o Sandy pasture part of yo Qur of Dowhinan being No 5 containing Iland Dugg a Small parcell of Course pasture belonging to yo Qur of Ballilemie being No 6	086000	010000 005000 006000	010000	Edward Geoghegan ≄		p. 33
8	Edmund o Loy and Laughlin o Loy	Balliboy I quar Edmund o Loy I Cartron & 3 pts of a Car Laughlin o Loy 1 a Qur & Carbrey Mc Gilleduffe holds ye rest in Mortgage from Laughlin o Loy all Rocks and Sandy pasture mixt with I acre of Arrable I/10th pt pro cont	165000	018000	018000	ffran Browne ≠ Richard Martin ≠		
9	Edmund o Loy	Shanalaght a parcell of pasturable Bog belonging to yo Qur of Balliloy 1/16 pt profit the rest wast being pt of No 8	015000	001000	001000	Edward Geoghegan ≠		V SE
10	Laughlin o Loy	Ballenloobye A parcell of pastur- able Bog part of ye Qur of Ballyboy 1/16 pt profitable part of No 5		001000	001000			

County Galway: Ballendoon Parish: Ballinehince Barony

No. of Reference in ye Alphabett II Murrogh o Flaharty Esqt Rory o Flaharty Patrick firench Tibott Me Rory Roe Edward French Ebot Donnogh o Donne Murrogh o Donne Murrogh o Flaharty Patrick firench Tibott Me Rory Roe Edward French Ebot Donnogh o Donne Murrogh o Donne Murrogh o Flaharty Patrick firench Tibott Me Rory Roe Edward French Ebot Me Rory & Car and to Rory o Flahartye a Car Edward firench & Stony pasture intermixt with Six acres of Arrable being 1/16th pt profitable A parcell of Curragh part of this Qur 1/20th pt pro cont Numbr. of Acres unpro-fittable Acres disposed of on ye Acts Numbr. of Acres disposed of on ye Acts Numbr. of Acres disposed of on ye Acts No. of profittable Acres disposed with their Title whether by Decree, Certificate or Patent, References to ye Record thereof To whom soe disposed with their Title whether by Decree, Certificate or Patent, References to ye Record thereof No. of ye Page or Skin No. of ye Book or Roll & of ye Page or Skin No. of ye Book or Roll & of ye Page or Skin No. of ye Book or Roll & of ye Page or Skin No. of ye Book or Roll & of ye Page or Skin No. of ye Book or Roll & of ye Page or Skin No. of ye Book or Roll & of ye Page or Skin No. of ye Book or Roll & of ye Page or Skin No. of ye Book or Roll & of ye Page or Skin No. of ye Book or Roll & of ye Page or Skin No. of ye Book or Roll & of ye Page or Skin No. of ye Book or Roll & of ye Page or Skin No. of ye Book or Roll & of ye Page or Skin No. of ye Book or Roll & of ye Page or Skin No. of ye Book or Roll & of ye Page or Skin No. of ye Page or Skin No. of ye Book or Roll & or Roll & of ye Page or Skin No. of ye Page or Skin No. of ye Book or Roll &	pfittable naining osed p. 34
Rory o Flahartye Patrick firench Tibott Mc Rory Roe Edward French & Donnogh o Donne Rory o Flahartye 1 Car and to Rory o Flahartye 1 Car and to Rory o Flahartye 1 Car and to Rory o Flahartye 1 Car Mcrtgaged by Patrick 1 Car Andrews 1 Car Mcrtgaged by Patrick 1 Car Mcrtgaged by Patrick 1 Car Andrews 1 Car Mcrtgaged by Patrick 1 Car Andrews 1 Car Andrews 1 Car Mcrtgaged by Patrick 1 Car Andrews 1	p. 34
Murrogh o Flaharty Esq ^t James o Donne equall shares Creageacorcron A parcell of Rocky pasture intermixt with one Acre of Arrable being pt of yc Qur of Ballylemy 1/12th pt profit pt of No (9) Creageacorcron A parcell of Rocky pasture intermixt with one Acre of Arrable being pt of yc Qur of Ballylemy 1/12th pt profit pt of No (9)	
Murrogh o Flahartye Esq ^r	
Murrogh o Flahartye & Manenmore i Qur belonging to Murrogh o Flahartye 3 Car of it and i Car to Owen o Flahartye all Rocky and Sandy pasture in 1/16th pt profit the rest wast cont	
Loughhaffard having Island in it Cont 2 acres of Land to ye Qur of Ballymackannole	
Murrogh o Flahartye Esq ^r & his mother Ballymackanoola 2 qu ^{rs} all bogs and Rocks intermixt with 8 acres of Arrable 1/30th pt pro cont 75200 Gallymackanoola 2 qu ^{rs} all bogs and Rocks intermixt with 8 acres of Arrable 1/30th pt pro cont The description of the square of	p. 35
Donnogh o Doone & Emloghowere i qu ^r James o Doone ½ & Donnogh o Doone ye other half Jeffrey Martin & Thom Lynch holdeth in Mortgage ½ this Qu ^r from Donnogh o Doone all Bogs with Some Small Rocks i/2oth pt pro cont Donnogh o Doone & Doone ½ & Donnogh o Doone ye other half Jeffrey Martin & Thom Lynch holdeth in Mortgage ½ this Qu ^r from Donnogh o Doone all Bogs with Some Small Rocks i/2oth pt pro cont	
18 Andrew Darcey [Dowhinan als Doghan 1 qu* Bogs] 733000 038200] 032000 Edward Geoghegan *	1
and Rocks Save 3 acres of Arrable intermixt 1/20th pt 003000 Richard Martin: Iniskary 4	
profit the rest wast cont Inchdairy an Iland 1/12th pt pro 007020 000200 002000 Plus	
of this Qu ^r cont }	
Murrogh o Flahartye and Owen o Flahartye Murrogh o Flahartye Carrocoale i qur belonging to Murrogh o Flaharty Esqr 3 Car and i Car to Owen o Flaharty all wast Bog with Some Small Rocks i/20 pt pro cont Carrocoale i qur belonging to Murrogh o Flaharty Esqr 3 Car and i Car to Owen o Flaharty all wast Bog with Some Small Rocks i/20 pt pro cont O63200 O65000 Richard Martin #	
Ardaland an Hand pt of this Qur about three acres containing 003000 001200 Plus	

Co. Galway: Ballendoon Parish: Ballinehince Barony

No. of Refer- ence in ye Alpha- bett	Proprietors Names Anno 1641	Denominations	Number of Acres unpro- fitable	Numbr. of Acres pro- fittable	No. of profittable Acres disposed of on ye Acts	To whom soe disposed wth their Title whether by Decree, Certificate or Patent, References to ye Record thereof	No. of ye Book or Roll & of ye Page or Skin	No. of ye pfittable Acres remaining undisposed
20	Murrogh o Flaharty Esq ^r {	Ballileare a parcell of Bog belonging to yo Qur of Mononbeg pt of No 13 wast containing	199000	003000	003.,0.,00	Richard Martin #		
21	Idem {	Currassane a pcell of wast Bog belonging to ye Quarter of Monenmore belonging to No 4	133000	001000	001000	Edward Browne #		*
22	Murrogh o Flahartye Esqr	Mungah and Ardagh I qur to Murrogh o Flahartye in Mort- gage to with Andrew Browne & Connor Oge o Doone Mount ⁿ Land I/16th pt wast cont A parcell of underwood 1/2 pt profitable	018000	106000	116,.000	Edward Geoghegan ≠		p. 36
23	Idem	Mamalanga ardmore ½ Qu ^r Loghane & Crumpane 1 Qu ^r belonging to Murrogh o Flahar- tye in Mortgage to Jeffrey Martin 1 Car ½ qu ^r to Andrew Browne in Mortgage all Moun- tain Land 1/16 pt profit cont	506000	034000	034000	Anthony ffrench ≠		
24	Idem	Kieele I Qur in Mortgage to Andrew Browne Rocky pasture mixt with 12 Acres of Arrable I/Ioth pt profit containing	248000	027000	027000	Anthony ffrench \$		
25	Idem	Carrownentoygh I qur in Mortgage to Nicho Martin all Rocky Moorish pasture I/10th pt pro yo rest wast cont A parcell of Arrable of this Quartr cont	101000	011000	034000	Anthony ffrench ≠ Richard Martin ≠		

Co. Galway: Arran als Killany Parish: Arran 1 Barony

No. of Refer- ence n ye Alpha- bett	Proprietors Names Anno : 1641	Denominations	Number of Acres unpro- ffitable	Numbr. of Acres pro- fittable	No. of profittable Acres disposed of on ye Acts	To whom see disposed wth their Title whether by Decree, Certificate or Patent, References to ye Record thereof	No, of ye Book or Roll & of ye Page or Skin	No. of ye pfittable Acres remaining undisposed
ААВ	Sr Rob Linch	The Iles of Arran being the Great Island The 6 Quartrs of Killeny containing Arrable & good pasture Course Rocky pasture the pt profitable	576000	315000	153000 162000	Earle of Arran L		p. 37
A B		The 6 Quartrs of Oghall cont of Arrable and good pasture course Rocky pasture 1sth pt profitable	650000	226000	226000			
AA		The 6 Qurs of Killmurry containing of Arrable and good pasture A parcell of very Stony pasture 1/10th pt pro cont	470000	280000	3080,.00			
A B		The 6 Quartrs of Oghnought containing Arrable and pasture A parcell of Rocky pasture the pt pro cont. The middle Island called Inish-	603000	152000	} 214000	Earle of Arran∠		
A B	Sr Robuck Lynch	maine The 4 Quarters of Killcannon cont Arrable and pasture Rocky past 4th pt pro	314000	207000	} 258000		*	
A B		The 4 Quartrs of Liske containing Arrable and pasture A parcell of Rocky pasture the part profitable cont	3360,.00	144000	}			
		The Small East Island called Inishsure			129000	Earle Arran 4		p. 38
A	Sr Robuck Lynch	This Island contains 4 Qurs where- of a parcell of Arrable and good pasture containing The rest Rocky 18th pt profitable	587000	218,.000	089000	Plus		

Co. Galway: Rosse Parish1: Rosse 1 Barony

of fer- ice ye oha-	Proprietors Names Anno: 1641	Denominations .	Number of Acres unpro- fitable	Number. of Acres pro- fittable	No. of profittable Acres disposed of on ye Acts	To whom soe disposed wth their Title whether by Decree, Certificate or Patent, References to ye Record thereof	No. of ye Book or Roll & of ye Page or Sk n	No, of ye pfittable Acres remaining undisposed
	Earle of Clanrickard and }	Killbeg r qur cont	614000	226000	2260.,00	Earle Clanrickard 1 qr Wo		p. 3
		Rosse 2 Qurs						
	Arch Bpp of Tuam	Rossney als Roshine I quarter		180000	180000	♣ AB of Tuam 1 qr		
		Clagher in Rosney I Car		042000	042000	John Browne ≠		
	Thom Oge Mc Redmd Shoy & others	Knockrosse 2 Car		046000	046000			
	Arch Bp. of Tuam	in Cubboges 1th of a Car		009000	1			
	Moyler Mc Tibbot Mc Edmund Shoy ½ a Car ½ of 3 of a Car	in Rosshine		029000	031000	John Browne #		
	Moyler Mo Shane Sallagh Shoy 1/10 Car	in Roshine called Cubboges		006000	017000	Plus		
	Moyler Mc Shane Mc Wm)	in Rosse		004000				W
	Shoy \{ of \{ of a Car \}			048000				
	Sr Thom Blake	Ballynonagh 2 qrs Ballyvian 1 qur Ballindullagh part of the 4 Qur of Cloghbrack 1 qua	1012000	553000	179000 236000 004000 029000	S [‡] Thomas Blake ∠ Maur Lynch ≄ John Browne ≄		
	Murrogh Mc Brien o Flahar- tye Esq Hugh Mc Rory Mc Shoy	Cloghbrack al Gortcoryne 2 Car- trons }	149000	073000	} 122000 } 073000 } 035000	Moyler Bourke ≠ John Browne ≠		
	Sr Thom Blake	Car } Dromouly in Cloghbrack ½ Car	064000	032000	30000 014200	John Browne ≠ Maw Thompson ∠		
	Rickard Bourke Esqr	In Dromouly in Cloghbrack ½ a Car	037000	018000	} 018000	John Browne ≠		p. 4
	Teige o Flahartye Esqr	Dromgrassey ½ a qu ^r in Cloghbrack	035000	014000	ì			
	Richard Mc Rickd Mc Rory Shoy	Idem in Cloghbrack }	013000	005000				
	John Mc William Mc Allen Shoy ½ a Cartron	Ibm in Dromgrassy pt of Cloghbrack	045000	019000	075000	John Browne ≠		
	Andrew Linch fitz William	ibm in Cloghbrack ½ a Car	043000	018,.000	015000	Maw Thompson∠		
	Rickard Mc Moyler Mc Hugh	ibm in Cloghbrack called knock-	045000	019000				
	Shoy 5	willm ½ Čar }		075000				
	Murrogh Mc Bryen o Flahar- tye Esqr i Car and half	Corrliah ½ a Qur	129000	055000				
li li	Ulick Mc William of the Clanvicks & of & a Cartron	ibm in Corliah	029000	012000	073000	John Browne ≠ Maw Thompson ∠		
	Thom Mc Edmund Mc Colla Shoy 1 of 1 a Cartron	ibm in Corliah	010000	006000		F 3 - 3		
	one, and a cardon j			073000				

¹ See pp. 23-26 for remainder of Ross parish.

Co. Galway: Rosse Parish: Rosse ½ Barony

Proprietors Names Anno: 1641	Denominations	Number of Acres unpro- ffitable	Numbr. of Acres pro- fittable	No. of profittable Acres disposed of on ye Acts	To whom see disposed wth their Title whether by Decree, Certificate or Patent, References to ye Record thereof	No. of ye Book or Roll & of ye Page or Skin	No. of ye pfittable Acres remaining undisposed
Murrogh M ^c Brien o Flahartye	Glantreige 4 qurs Banuban als Bohan <i>ibm</i> in Bohan als Mahana ½ a Car	107000	0150,.00		Acres Sett of on ye next Side		
Thom Mc Edmund Mc Colla Shoy ½ a Car	ibm in Mahanna	107000	015000				
James Darcey ald	Drissaghane Srahmore Knockneha Dromdriaghta alias Droman- diaght Cartron begg Attagh 6 Cartrons	12210.,00	265000				p.
	Tawnilla als Tawnyla & Fough	1385000	081000				
Murrogh o Flahartye Esq ^r [Idem Idem	Tuorlagagh 1 Car Letterlagagh whereof the 1 Car tron is called Cangarrow 1 Car	515000 155000 885000	034000 036000 062000	556000	Dr Seele for Dublin Colledge∠		
Thom M° Edmund M° Rickard Shoy ½ of a Cartron	}In Carnalyn	117000	026000	042000	Sr James Cuffe∠		
Margret Ny Edm ^d McCarban ² th of Cartron	} ibm in Corrnalyn Turlagh & }	117000	027000				
Thom Mo Edmund Mo Rickard Shoy 2 Cartron	} Druimm						
Edm ^d M ^o Walter oge Shoy d of 1/2 a Car	In Druimmy	026.,000	006000				
Andrew Lynch fitz Wm 1 of a Cartron	} ibm in Druimm parcell	025000	004000				
Murrogh M ^c Brien o Flahar- ty Esq ^r ½ of ½ a Car	} ibm in Drumin	026000	006000		*		
Idem 1 Cartron	Gowlan in Glantreige	290000	019000		*		
			598000				
Sr Valentine Blake	Crumlyn I qu ^z ibm in Barcrumlyn	133000	017000	1			p.
James Darcey Alderman {	in Crumlyn qur ye Car called Turikillogh	152000	050000				
Rickard Bourke Esqr 5/6 of {	in Cappanaholtye	128000	015000				
Moyler Me Walter Me Rickard Shoy	in Barcrumlin in Cappanaholt part of Crumlin $\mathrm{qu}^{\mathtt{r}}$.	023000	002000				4
Rickard Mc Henry McRickard Shoy	in Barcrumlin Car in Derelehane parcell of Crumlyn qu ^r	026000	003000				
Sr Thom Blake 1 of a Cartron	in Derelehane Car pt of Crumlin qur	072000	005000	151000	John Browne ≠		
Moyler Mc Fiagh Mc Thom Shoy & of & of a Cartron	$\left.\begin{array}{cccc} \text{in Derelehan Car } p^t \text{ of Crumlin} \\ qu^r & \dots & \dots \end{array}\right\}$	107000	007000	151	Jour monte 4		
Teige M ^o Murrogh M ^o Teige o Flahartye Esq ^r 19/20 of ½ a Cartron	in Derelehan Car pt of Crumlin qr pcell	286000	019000		1 1		
Rickard Mc Rory Mc Shane Shoy 1/10 of a Car	in Cappanaholt Cartron part of Crumlin Quarter parcell	025000	003000				

Co. Galway: Rosse Parish: Rosse 1 Barony

Proprietors Names Anno: 1641	Denominations	Number of Acres unpro- fitable	Numbr. of Acres pro- flitable	No. of profittable Acres disposed of on ye Acts	To whom see disposed with their Title whether by Decree, Certificate or Patent, References to ye Record thereof	No. of ye Book or Roll & of ye Page or Skin	No. of ye pfittable Acres remaining undisposed
Sr. Thom Blake	Moniter Owen ½ a Quarter	604000	071000	}			
	Killbride 4 qurs						
Gilleduffe als Moyler Rickard Shoy 1 of Cartron		013000	024000				
Thom Oge Mc Redm Shoy ½ a Cartron	$\left\{\begin{array}{cccc} ibm & \text{in Rinderry & Knockelin} \\ \frac{1}{2} & \mathbf{q^r} & \dots & \dots \end{array}\right\}$	023000	048000				
Rickard Mc Redmund S	Shoy { ibm in Rinderry & Knockillin } part of Kilbride }	023000	047000				
Edmund Me Waitr Shoy 1 of a Car	Oge { ibm in Rinderry and Knockillin }	012000	024000				
Murragh M ^c Brien o Fla tye Esq ^r ½ a Cartro		023000	047000				
Edmund Mc Walter Shoy 1 of 1 a Cartro		012000	012000				
Rickard Mc Rory Mc I ard Shoy 4 of 1 a c	Rick-{ ibm in Drumdangen and Drumin .	. 012000	012000				
Edmund Mc Ulick Oge S	Shoy { ibm in Pollenecurky part of Kill- bride 4 qu ¹⁸ part of Drumdangen	020000	020000				
Rickard Reagh M° Ric Oge M° Rickard S 1 of 1 a Car	kard ibm in Drumdangen & Drumin Shoy	012000	012000				
Moyler Me Walter Me I ard Shoy 4 of 2 a C		012000	012000	}	Acres Sett off on ye following Side [p. 47]		
Thom Mc Donnogh 1/8	of $\frac{1}{2}$ $\begin{cases} ibm \text{ in Derrisnaw part of Killbride.} \end{cases}$. 012000	012000				
Rory Me Donnogh Me S Shoy & of & a Car		. 002000	002000				
Hugh Mc Rory Mc	Shoy { ibm in Derrisnawe	. 014000	014000				
Murrogh Mc Brien o Fl ty Esqr & of ½ a C	ahar-{ ibm in Derrisnaw	. 004.,0,.00	004000				1-1-1
Moyler Mc Shane Sa Shoy 1 of 1/2 a Car	allagh in Kilbride and in the 2 quart ⁷⁸ of Derrisnawe	007000	008000				
Ulick Mc Walter Mc I Shoy & of a Car	Henry { in Derrisnawe	007000	008000				
Moyler Mc Tibot Mc mund Shoy ½ a Car	Ed-{ in Derrisnawe	016000	015000				
Richard Bourk Esqr	in Moylin & Capparory in Kilbride	027000	002000				
Moyler Mc Tibot Mc mund Shoy 1 of a	Ed-{ in Capparory and Moylin	054000	005000				1
William Oge Me W Shoy 4 of 2 a Car	illiam ibm in Capparory and Moylin	0270,.00	003000				
Rickard Mc Moyler Mc Shoy ½ a Cartron	Cogy in Glancaghan	141000	008000				

Co. Galway: Rosse Parish: Rosse ½ Barony

Proprietors Names Anno: 1641	Denominations	Number of Acres unpro- ffitable	Numbr. of Acres pro- ffittable	No, of profittable Acres disposed of on ye Acts	To whom see disposed wth their Title whether by Decree, Certificate or Patent, References to ye Record thereof	No, of ye Book or Roll & of ye Page or Skin	No. of ye pfittable Acres remaining undisposed
Roger Duffe M° Rickard Brannagh ½ Car	{ n Glanskahan als Glankehan in Kilbride 4 qurs	140,,0,,00	008000)			
Rickard Mc Moyler Mc Hugh Shoy ½ a Car	in Moyl'n and Capparory part of Glankeaghan	110000	009000				* = 1V= =
Teige Mc Murrogh Mc Teige o Flahartye Esqr 2 Car- trons		124000	124000				
Edmund Grana Me Edmund Shoy 1 Cartron	Bolnemucke p ^t of Kilbride	165000	049000				
Teige o Flahartye Esq	{ in Capparory & Moylin part of Kilbride						
Thom M° Edmund M° Colla Shoy 2 of 2 of a Car	$\left\{\begin{array}{c} \text{in Dowlitter } \frac{1}{2} \ q^{\tau} \text{ Finine als Finone} \\ \text{3 Car & &} \end{array}\right\}$	037000	015000				
Cola Me Tibot Me Wm Shoy 1/7 of a Cartron		015,.000	006000				*
Rickard Mc Edmd Duffe Shoy 1/16 of a Cartron	in Dowlitter Finone and Capparory 5 Car & ½ Car.	006000	002000				
Moyler Oge Mc Moyler Mc Tibot Shoy 1/16th of a Cartron	ibm in Finine and Dowlitter	006000	0020,.00				p
John Mc Edmund Duffe Shoy 1/16 of a Cartron	in Finine & Dowlitter	006000	002000				
Murragh M ^o Brien o Flahar- tyc Esq ^r 1 Car	in Maumtrasna 1 Car and ½ Car	644000	021000		Acres Sett off on ye following Side 4		
Moyler Mc Shane Sallagh Shoy 1 & 1 of a Car	ibm in Finine Capparory & Dow-	030000	012000		[P·] 47		
Redmund Mc Edmd Mc Edmund Mc Ulick 1 & 1 Car	} ibm in Dowlitter	115000	0420,.00				
Thomas Lynch Esq ^r ¹ / ₄ of a	} ibm in Dowlitter	021000	0090,.00				
Richard Mc Henry Mc Hugh- boy O Durmudda 1 of a Car	ibm in Dowlitter pt of Kilbride	021000	009000				
Teige o Flahartye Esq ^r	ibm in Finane and Dowlitter	170000	059000				
Murrogh Mc Brien o Flahar- tye Esqr 1 and 1 of a Car	} ibm in Killmore & Finine pt of }	030000	012000				V
Edmund Ballagh Mc Moyler	} ibm in Maumstrasna in Kilbride	080000	002000				
Rick ^d M ^c Edm ^d Duffe Shoy † of ‡ of a Car	} ibm in Maumtrasna	0530.,00	002000				p.
John Mo Edmund Duffe Shoy 1/3 of 1/4 of a Car	} ibm in Maumtrasna	053000	0020,.00	720000	Dr Seele for Dublin Colledge ∠		
Walter Mc Rickard Shoy a	in Maumtrasna	008000	002000		×		
Moyler Mc Moyler Mc Tibot Shoy 9/5 of 1 of a Car	ibm in Maumtrasna	053000	002000				
			791000				

Co. Galway: Rosse Parish: Rosse 1 Barony

o. of efer- nce n ye lpha- bett	Proprietors Names Anno: 1641	Denominations	Number of Acres unpro- ffitable	Numbr. of Acres pro- ffitable	No. of profittable Acres disposed of on ye Acts	To whom soe disposed with their Title whether by Decree, Certificate or Patent, References to ye Record thereof	No. of ye Book or Roll & of ye Page or Skin	No. of ye pfittable Acres remaining undisposed
	Earle of Clanrickard .	Derry 1 Qur in Kilbride	194000	024000	024000	Earle Clanrickard 1 qr Wo		
	Morish Linch	Slewpartry 4 qurs (viz) Leggter- renin als Letterfinne i qur Gortmore i quartr Magherin- tampull qr and Glansalla quartr	2768000	095000	995000	Marcus Lynch by ye name of Ballinlenagh ∠		

Ex. p. W. H. Clk in ye Qt. Rts.

Kiltartan barony containing the parishes of

	DOWRAS & KINVARRO	>• •	••	4
The same of the same of	KILLINNYE	••	••	4.
	KILLMACOUTH (KILMACDUA	GH)	**	4
<	KILTARTAN	• •	••	4
	BEAGHE			4
	KILVICONTA (KILBEACANT)	Y)	***	5

Co. Galway: Dowras and Kinvarro Parishes: Kiltartan Barony

No. of Refer- ence in ye Alpha- bett	Proprietors Names Anno: 1641	Denominations .	Number of Acres unpro- ffitable	Numbr, of Acres pro- ffitable	No, of profittable Acres disposed of on ye Acts	To whom soe disposed wth their Title whether by Decree, Certificate or Patent, References to ye Record thereof	No, of ye Book or Roll & of ye Page or Skin	No. of ye pfittable Acres remaining undisposed
ī	Oliver Martin	Corboy a Quart together with four Small parcells of Land being no part of a Qur all Rocky Stony pasture and Arrable in Some places intermixt 4 whereof is Stones and Rocks meerly unprofitable 3 of the remainder may be allowed profitable and containes			172000	Coll Carey Dillon∠		p. 48
	Edmund Owen o Hene	Hath of this Qur a Car in two Severall places the one half where- of is profitable Land the other Stones and Rocky the profitable	172000	172000				
2	Connor O Hene fflanbay o Hene Owen Garbay o Hene each a Car Turlogh & Farro o Hene	Kinturly a Quar a fourth part Rocks and Stones 3 pts of the Rest may be accounted profitable & Cont	1290,.00	129000	129.,000	Coll Carey Dillon∠		
3	Flanboy o Hene	Lissinduffe a Car Rocky Stony past and arrable intermixt 3 may be profitable	014000	030,.000	3000	Coll Carey Dillon∠		
4	Oliver Martin	Dowras a Quar Stony Rocky pasture & whereof may we be profitable	060000	120000	} 120000	Coll Carey Dillon∠		
5.	Flanboy o Hane	Tamneagh a Car Stony bushy pasture not above half good pasture	025200	025200	} 025200	Coll Carey Dillon∠		
6 B	Oliver Martin Teige & Edmund o Hene hath a Cartron in this	Moinskrebo & Ballibranningan and a parcell of Land called Bathnicarro 3 qu ^{rs} for the most pt bush good Shruby pasture but very Rocky and Stony and noe water upon it A parcell said to be Gleab	41°00	538000	538000	Col Carey Dillon∠ Gleab Land		p. 4 9
				540000				
7	Lord of Clanrickard	Leagh & Rowhe very Rocky &c ½ profitable being 2 Quartrs	334000	334000	} 334000	Earle Clanrickard 2 qrs Wo		
8	Owen o Hene	Funchinmore a Qur of Rocky Stony pasture &c * profit	127000	256000	254000	Peeter Skerrett ≰ Richard Martin ≰		
9	Lord Clanmorris	Funchinbeg a Qu ^r in condition much like the former somewhat more stony and less bush wood	121000	242000	242000 242000 242000	Oliver Martin et als 4 Earle Clanrickard 1 qr W W m Shaw 4		
10	Oliver Martin	Trelick a Qu [‡] Stony Rocky pasture &c Arrable in Severall places intermixt ½ pt Stones ¾ of ye rest good pasture and arrable	1090,.00	220000	004000 050000 089000 077000	Richard Martin ≠ Oliver Martin ≠ Earle Mountrath ∠ Walter Blake ∠		
11	Oliver Martin 2 Car Owen & Edmund o Hene 2 Car	Moigh a Quart ^r Stony &c all good profitable		147000	} 147000	Earle Mountrath∠		
12	Oliver Martin	Caronomadra a Qur very full of hazell &c 2 pasture	125000	251000	} 251000	Oliver Martin ≠		
13	Oliver Martin	Clounley a Qur all very good pasture but Somewhat Stony	130000	130000	130000	Coll Carey Dillon∠ Sr Thomas Merredith &c		p. 50

Co. Galway : Kinyarro Parish : Kiltartan Barony

No. of Refer- ence in ye Alpha- bett	Proprietors Names Anno: 1641	Denominations	Number of Acres unpro- ffitable	Numbr, of Acres pro- fittable	No. of profittable Acres disposed of on ye Acts	To whom soe disposed wth their Title whether by Decree, Certificate or Patent, References to ye Record thereof	No. of ye Book or Roll & of ye Page or Skin	No. of ye pfittable Acres remaining undisposed
131	Oliver Martin and Owen M° Ray	Sillingarboy a Car very bushy &c	028000	057000	}			
A		A Small parcell of Gleab		002000	059000	Coll Carey Dillon∠		3
14	Lord of Clanrickard	Dungorey 3 Cartrons bushy &c }	069000	139000	} 139000	Earle Clanrickard 3 Car Wo		
15 A	Idem	Pollaveigh a Qu ^r all good pasture A Claime made by Oliver Martin as belonging to y ^e Qu ^r of Rahalbana		008000	167000	Earle Clanrickard 1 qr Wº	1)	
16	Oliver Martin 3 Car James Linch 1 Car	Rahalban a Qur for ye most good } past		140000	012,.000 012000 116000	James Mc°Cooge & Earle Mountrath \(\sum_{\text{Knight}} \)		
17	Oliver Martin	Carserall and Kilsuney 2 Qurs Stony &c	138000	420000	} 414000 006000	W ^m Tuite ≠ Richard Martin	431	William Shaw⊗
18	Hugh o Hene	Carcarney a Qur for the most part good Land		472000	} 246227 225113	W ^m Knight∠ S ^r Hen: Waddington∠		
19	Oliv [‡] Martin 3 Car & 3 fflan M° Edm ^d o hene ½ Car	Loughcurro a Qur 🛊 profitable	109000	219000	} 219000	Coll Carey Dillon ← Walter Taylor ←	*	

Co. Galway : Killinnye Parish : Kiltartan Barony

20	Farro o Hine	Balligilligagh a Cartron Stony arrable and pasture 3 profitable	022000	045000	045000	Countess Mountrath W	p. 51
21	Earle of St Albans	Ballibuck a Qur Stony Arrable &c }	080000	081000	081000	Earle Clanrickard 1 qr W•	
22	Farro o Hine &c	Carconagh of lik mixt arrable & pasture &c ½ profitable	156000	079000	001000 058000 020000	Marcus Joyce &c ≠ Earle Mountrath ← Earle Clanrickard 1 Car W	_ n
23	Lord of Clanmorris &c	Carncullin a Qur Arrable and Shr &c & profitable	257000	128000	124000	Earle Mountrath ← W ^m Shaw ≠ Earle Clanrickard I Car W ^o	
24	Oliver Martin &c	Cappobeg a Qur having Small plots &c 1 profitable	194000	065000	012000 016000 037000	Marcus Joyce et als ≄ W™ Shaw ≄ Earle Mountrath ∠	
25 A	Turlo o Hene &c	Cappomore a Qur Rocky &c 1th profit. A mount most midling wood	2600,,00	065000	065000	Earle Mountrath ∠	
26	Earle of St Albans	Cappamore another Qur &c 1 profit }	165000	042000	036000	Earle Mountrath	
A		is the Side of a Mount wood			0060,.00	Earle Clanrickard & Car W°	
27	Edmund o Hene &c Ea Clanrickard ½ q ^r	Drumon a Qur in part pasture &c } } } profitable }	363000	108000	008000	Earle Mountrath ≠ Earle Mountrath ≠ Plus	
				I			

Co. Galway : Killinny Parish : Kiltartan Barony

No. of Reier- ence in ye Alpha- bett	Proprietors Names Anno: 1641	Denominations	Number of Acres unpro- fitable	Numbr, of Acres pro- fittable	No. of profittable Acres disposed of on ye Acts	To whom soe disposed wth their Title whether by Decree, Certificate or Patent, References to ye Record thereof	No. of ye Book or Roll & of ye Page or Skin	No. of ye pfittable Acres remaining undisposed
28	Earle of St Albans	Gortfarrall one Qur Rocks &c	103000	034000	013000	Earle Mountrath ∠		*
A		A Cartron & profit	034.,0.,00	017000	038000	Earle Clanrickard 3 Car [*] _a W		
29	Robert Linch	Killinny 3 Quartrs good arrable & pasture &c 2 profitable	266000	188000	{ 188000 188000	Lord Trimbleston≠ Edw ^d L ^d Bipp Clonfert∠		p. 5 ²
30		Gleab good arrable		007000	007000	Gleab Land		
31	Nicholas Oge Linch	Knocknecorn a Qur good pasture	0710.,00	072000	\[\begin{pmatrix} 020000 \\ 020000 \\ 032000 \end{pmatrix} \]	Lord Trimblestowne ≠ Mary Hughes ≠ Sr George Bingham ∠		
32	Oliv ^I Martin &c	Shenghan a Qur good arrable &c	145000	119000	026.,0.,00 044.,0,00 050.,0,00	James M ^{cc} Cooge ⊄ Earle Mountrath∠ Walter Taylor∠		
			Co. Galwa	y : Killmacouth	Parish : Kiltarta	an Barony		
321	James Darcey Esqr	Killamoran a Qur Abby Land all arrable and pasture not above Six Acres wast but Somewhat Stony and containes	061000	159000	135,.000	Oliver Martin ♯ W™ Knight∠		
33	Jonack Burck ½ Car Hugh glas o haine ½ Cart challenged by William Shawnully the Said W ^m hath the rest	Carrarernan a Quartr Rocky and bushy &c 🖁 profitable	070000	140,.000	032000	Earle Mountrath∠ Walter Taylor∠		
34	Jonack Bourke Car ¼ Car Teige Reagh haine ½ Car W ^m Shawnully y ^e rest	Ballimachakill a Qur a great pt Rocks &c ½ profitable	071000	072000	072000	Walter Taylor∠		
35	William Shawnully 3½ Cart † of a Cart Jonack Burk † of a Car Henry o Hene ½ a Car and † Car Donogh o Hene † Car Owen Mc Teige Moyle o hene and Laghenre o hene 2 pts of a Cartron	Shragh and Ballinaghan a Qur	057,.000	1150.,00	054000 044000 008000 009000	Thomas Smith∠ Walter Taylor∠ George ffrench Walter Taylor∠		p. 53
35½ A B	James Darcey Esqr {	Rogh a Qur whereof is good arrable &c is meer Rocks 1/30 pfit	114000	110000	114.,000	ffran. ffoster #		
				114000				
36	William Shawnully	Ballimulpha ½ a Qu ^r arrable &c }	027000	056000	{ 056000	Walter Taylor ∠		
37 G A C B* D E	Bishop of Clonfert and Kill- macouth	Killmacouth 3 Quartr (viz) is arrable and good past is Rocks meerly wast is Rocky pasture is Bogg 1/10 profitable is heazell bushy past § profitable is Bog 1/15 profit & Cont	026000 041000 015000	317000 011000 004000 032000	364000	B of Clonfert 3 qrs		

^{*} There are two oblique strokes to the left of this letter. They may be the number eleven.

Co. Galway : Kilmacouth Parish : Kiltartan Barony

No. of Refer- ence in ye Alpha- bett	Proprietors Names Anno: 1641	Den o m nations	Number of Acres unpro- ffitable	Numbr. of Acres pro- fittable	No. of profittable Acres disposed of on ye Acts	To whom see disposed wth their Title whether by Decree, Certificate or Patent, References to ye Record thereof	No. of ye Book or Roll & of ye Page or Skin	No. of ye pfittable Acres remaining undisposed
38 B	Bpp of Clonfert and Kill-macouth	Tirmamnore and Tirmanbeg 3 Qurs belonging to the Bpp of Killmacouth good past is Bog belonging to the Same 1/10 profitable	017000	287000	289000	B of Clonfert 3 q ^{rs} Coll Garrett Moore∠		*
39 B	Sr Rogr o Shawnussy	Ballimonean a Town Land good arrable &c	010000	268000	270000	Sr Dermott ô Shaghnessy∠		
40	Sr Rogr o Shawnussy	Carronlissy and Seigh 2 Qur and good Arrable & not above 15 acres may be allowed wast	015000	138000	} 138000	Sr Dermott ô Shaghnessy∠		P 54
41 B	Idem	Ballisheda als Ballihida a Town Land a great Shrubby &c 3 profitable is Bog belonging to the Same 1/15 profitable	065000	198000	199000	Sr Dermott ô Shaghnussey∠		
42	Idem	Ballihine a Town Land all good arrable		293000	{ 293000 036000	Sr Dermott ô Shaghnussey 4 ffran. Browne 4		
43	Idem	Ballileman A Qur of the Town Land of Derhallin &c 3 profitable	042000	085000	85000	Sr Dermott ô Shaghnussey∠		
44 B	Idem		040000	221000	226000	Sr Dermott ô Shaghnussy ∠		
45	Hugh boy o Hene a Car William Shanussy ½ Car Walter Taylor ½ Car Jeffrey Blake ½ Car Donogh M° Byrne hene ½ Car Farro o Hene ½ Cartron Donogh o hene ½ Car	Carrocurra a Qur of Rocky bushy &c ½ profitable	124.,000	124000	104000	Arthur Upton∠ Walter Taylor & Car		
46	Sr Roger o Shawnussy this ½ Qur is in Killtartan pish	Unche ½ a Qur of the Town Land of Coole bushy § profitable	022000	044000	} 045000	Arthur Upton 4		p. 55
47	William Shawnussy the ½ Qur of Rateige Walter Taylor and George o hene owes Cappavarna	Cappavarna and Rateige may be accounted arrable		137000	\[\ \ \ \ \ \ \ \ \ \ \ \ \ \ \ \ \ \	Walter Blake∠ Walter Taylor ½ q ^r		
48	Oliver Martin a Cartron Hugh boy Oge o hene a Cartron Hugh boy o Bryne 3 Car Donogh o hene a Cartron Mylo Burke 1 a Car	Crannan 3½ Qurs and ½ a Cartron of mixt Land &c ¾ profitlabe	111000	335000	{ 335000 o37000	Edward Lord Bipp of Clonfert C		
481		The Turlogh under marke O most of it half the year under Water 1/20 profitable	218000	012000	}	Oliver Martin #		

Co. Galway : Kiltartan Parish : Kiltartan Barony

No. of Reference in ye Alpha- bett	Proprietors Names Anno: 1641	Denominations .	Number of Acres unpro- ffitable	Numbr. of Acres pro- fittable	No. of profittable Acres disposed of on ye Acts	To whom soe disposed with their Title whether by Decree, Certificate or Patent, References to ye Record thereof	No. of ye Book or Roll & of ye Page or Skin	No. of ye pfittable Acres remaining undisposed
49	Sr Roger o Shawnussy	The other 3 Qurs and in half of the Town Land of Coole Stony Rocky &c 3 profitable	097000	195000	} 194000 001000	Peeter Martin #		p . 56
50	Idem ,	The Town Land of Dromett contain the qurs though could not be distinguished Cregnahill in Knockatunagh Knockardagh Buresagh all good Land &c whereof 20 acres may be accounted wast	020000	320000	280000	Oliver Martin ≠ Peeter Martin		
51	William Shawnussy Edmund Oge Burke Saith he hath	Kiltartan a Qur all good arrable and pasture		144000	148.,000	Oliver Martin ≠		
В	§ of the 10th of this Quarter	Bog I/Ioth profitable Gleab all profitable	035000	003200	003000	Gleab Land		
				150200	J			
52	Richard Burke Esquire	Carkir 2 Qu ¹⁸ all good arrable &c		162.,0,.00	} 162.,0,.00	Earle Clanrickard 2 qrs Wo		
53	Richard Burke Lord of S ^t Albans a Car Jonack Burke 3 Car	Lissitunny a Qu [‡] all good arrable &c		065000	017000 032000 016000 024000	Redmond Magner ♯ Oliver Martin ♯ Sr Henry Lynch ♯ ffran. Browne ♯		
54 A B C	John Oge Burke 3 Cart Edmund Oge Burke a Cartron	Balliene a Qur whereof	017000	050000 002200 004000	037000	Redmond Magner # Alexand* Pigott L Coll Garrett Moore L		
55	Hugh Me Ward John Oge Burke	Shragh ½ Qu ^r all profitable		046000	} 046000	Oliver Martin ≠		P- 57
56 B	Lord of St Albans	The Town Land of Ballilee and the Qur of Carrobone and a Cartron adjoyning called Ballianeen all good arrable &c Bogg	009000	668000	637000	Earle Clanrickard 4 qrs & 1 Car Wo Oliver Martin Ballyaneene ‡ ffran. Davock et als ‡		
57	Idem	Lisneporey and Caroknock 2: Qurs all good arrable and pasture		075000	075000	Earle Clanrickard 2 qrs Wo		
58	Idem	Faronacrouny ½ a Qur all arrable		0460,.00	0460,.00	Earle Clanrickard ½ qr W°		
59	Idem	Runrush a Qu ^r all good arrable		053000	053000	Earle Clanrickard I qr Wo		*
60	The Same	A bog lying in Common to ye adjacent Lands (viz) unto Castletowne Runrush Farocrouny and Lisneporey &c ½ profitable	023000	023000	023000	Earle Clanrickard 1 Car		
61	The Same	. Castletowne all very good Land &c 3 Qurs and a half		213000	} 213000	Earle Clanrickard 3 qrs 1 Wo		
62	Sr Roger o Shawnussy .	Ballameen a Cartron all good arrable &c		026000	} 026000	Oliver Martin # ffran. Browne #		
В		Unprofitable	002000					

49

Co. Galway: Kiltartan Parish: Kiltartan Barony

No. of Reference in ye Alpha- bett	Proprietors Names Anno: 1641	Denominations	Number of Acres unpro- ffitable	Numbr. of Acres pro- ffittable	No, of profittable Acres disposed of on ye Acts	To whom see disposed wth their Title whether by Decree, Certificate or Patent, References to ye Record thereof	No. of ye Book or Roll & of ye Page or Skin	No, of ye pûttable Acres remaining undisposed
63 B	Sr Roger Shawnussy	Three Qu ^{rs} of the Town Land of Gortenshegory Rocky bushy &c } a profitable	105000	2110,.00	211000 0200.00 0010.00 115000	S ^r Dermott ô Shaghnussey∠ Thomas Littler ♯ Roger ô Shaghnessey ჶ Oliver Martin ჶ		p. 58
64	The Same	Balliamintan & Clouncart a Qur all good Land Arrable		051000	} 051000	Oliver Martin ≠		
65	The Same	Clounbrack and Caronacrush 2 } Qurs all good Land &c		157000	} 066000	Peeter Martin ≠ Roger ô Shaghnussey ≠		
66 B	The Same	The other 3 Qurs of the Towne Land of Dellincallin all good Land and profitable Pasturing Bog 1th profitable Added	006,.000	239000	246000	Roger ô Shaghnussey ≠		
				246000]			
67 B	The Same	The Qu [*] of the Towne Land of Gurtnshegory called Killma-condra &c all good arrable A parceli of Bogg belonging to the Same Wast	0080,.00	075000	075000	S [∓] Dermott ô Shaghnessy∠		

Co. Galway : Beaghe Parish : Kiltartan Barony

68	Roger o Shawnussy	Balamophod 4 Qu's and a half (viz) Lissemore and Kellin Carown and Strawley a Qu'Downan a Qu'Rowan & Gortglernan & Qu' &c profitable	104000	208000	209000	Roger ô Shaghnussey ‡	P- 59
BC		Is wast Bog is sbrubs } pfitable	or6ooo 004ooo	001000	002216	Sr John Bourke∠	
				209000			
69 A	The Same	Beaghe alias Behe whereof: A: is for the most part hazell &c 1 profit	240000	080000			
В		A Turlogh most of ye year under water All good arrable and pasture con-		120000	205000	Roger ô Shaghnessy 4	
		taining the parish Church &c }		205000			
70	The Same	Tollanagon a Qu ^r part of the Town Land of Tullamagon § profitable	034000	070000	002000	Roger ô Shaghnussey ≄	11)
71	The Same	Turlarattin a Qur of Rocky Stony &c ½ profit	038000	038000			
72		A Bog in Common to the adjacent Qure 1/10th profitable	032000	004000	042000	Walter Taylor 4	
73	Sr Rogr o Shawnussy Danli Cregan claims the ½ of this Qur called Clounhae	Cragan als Clounhae a Qur of ye Town of Clounha all profitable	010000	0700,.00	} 070000	Roger ô Shaghnussey ‡	

Co. Galway : Beaghe Parish : Kiltartan Barony

No. of Refer- ence in ye Alpha- bett	Proprietors Names Anno: 1641	Denominations :	Number of Acres unpro- fitable	Numbr, of Acres pro- titiable	No. of profittable Acres disposed of on ye Acis	To whom soe disposed wth their Title whether by Decree, Certificate or Patent, References to ye Record thereof	No, of ye Book or Roll & of ye Page or Skin	No. of ye pfittable Acres remaining undisposed
74	Sr Rogr Shawnussy	Pollokerry ½ a Qur all good Land		020000	{ 019000 001000	Bryan Kilkelly ≠ Richard Martin ≠		p. 60
75	The Same	Gortogan ½ a Qur of the Town of Clonha all good Land		021000	{ 021000	Bryan Kilkelly #		
76	The Same	Caramarteen a Qu [†] of the Town of Clonha bushy &c ½ wast	012000	036000	{ 036,.0,.00	Roger Shaghnessy #		
77	The Same	Carocule a Qur of the Town Land of Clonneha ye most part good pasture but in respect of Shrubby wood and Turlogh 20 acres may be accounted as wast	020,.000	051000	\[\ \ \ \ \ \ \ \ \ \ \ \ \ \ \ \ \ \	ffran floster ≄ Sr Dermott ô Shaghnussey∠		
78	The Same	Barnard a Qur of Tollemegan all arrable &c		058000	{ 058000 058000	ffran ffoster ♯ Sr Dermott ô Shaghnussey ᠘		
79	The Same	Arvaladuffe alias Ardvillegoghe 2 Qurs for the most part all good pasture Land &c	056,.000	122000	{ 122000	ffran floster ♯ Sr Dermott 6 Shaghnussey ᠘		
80	The Same			134000	\	ffran ffoster \$		
81	The Same	Carobesheda a Qur bushy and Course pasture scarce & pht	021000	044000	\[\begin{pmatrix} 002000 \\ 022000 \\ 020000 \end{pmatrix} \]	Roger ô Shaghnussey ♯ Arthur Upton ∠ Sr Dermott ô Shaghnussey ∠		
82		Raghe r Qur for the most part }		065000	065000	ffran ffoster 4		
83	S' Rog' Shawnussy	The Town Land of Drumlee belonging to ye Castle Feddane Rocky Land with Small long Bogs 1 wast	117000	236000				p. 61
AA		Are all Bogs for the most part reasonable pastur t profitable	077000	252000	252,.000	S ^r Dermott & Shaghnussey∠		
		These Lands of Drumlee are four Quarters Knockandrum one Qur Crege one Quartr Carnanduff one Qur Rathorp ½ Qur and Caronorice ½ Qur to which are added &c						
84	The Same	2 Qurs of the 3 Qurs of Rath named Lurgey and Amagh 3 profitable	086000	174000	\[\begin{pmatrix} 0500.00 \\ 022000 \\ 050000 \\ 147000 \end{pmatrix}	Rob¹ Masson ‡ Richard Martin et als ‡ Peirce Butler ‡ Maw: Thompson & John Hawes ∠		
85	The Same	Rathvilledown & Gortivoher 2 Qura of good arrable in part stony ; wast	019000	115000				
Α		is for ye most part stony &c ½ \ profitable	038000	038000	058000	John m° Nemarra ≄ Dermott Tully ≄		
В		is Bog ‡ profitable	004000	001,,0,,00	039000	Roger ô Shaghnussey #		
С		Is a Controversy bounding on Clare &c being Bog and pasture		004000				
D		is Bog ‡ profitable	012000	002000				
				160000				

Co. Galway : Beaghe Parish : Kiltartan Barony

No. of Refer- ence in ye Alpha- bett	Proprietors Names Anno: 1641	Denominations	Number of Acres unpro- fitable	Numbr. of Acres pro- fittable	No. of profittable Acres disposed of on ye Acts	To whom see disposed wth their Title whether by Decree, Certificate or Patent, References to ye Record thereof	No, of ye Book or Roll & of ye Page or Skin	No. of ye pfittable Acres remaining undisposed
86	The Same	Balligegaine 5 Qurs of Stony and Rocky &c # pfitable	332000	250000	{ 249000 } 0010.00 }	Peirce Butler #		
87	Sr Rogr Shawnussy	A Bogg	052000	036000	{ 036000	Peirce Butler #		p. 62
88	Maughin mc Dermott o Shawnussy	Knockgilregh ½ Quartr arrable and pasture ½ wast claimed by Sr Rogr o Shawnussy as part of Carreene	009,,0,,00	0460.,00		Peirce Butler ≠		
A		is very Rocky and pt Bog # pts \	056000	040000	085000	1.0000 2000 7		
		profit f		086000				
89	James Darcey Esq*	Carraghmack Maghane ½ a Qur of Course Land &c ½ wast	028000	086000				
A		is good woods &c 🛔 pfit	0360,.00	017300		Peirce Butler #		
В		is a Controversy with the County of Clare being part of y° Said woods	002000	001000	105000			
				104300	j	Roger & Shaghnussey #		
90	Sr Rogr o Shawnussy	Carreen als Carrings a Qur and \\\\\\\\\\\\\\\\\\\\\\\\\\\\\\\\\\\	193000	194000	017300 }	Peirce Butler by the Name of Drumbane ≠ Walter Taylor ∠		
91	The Same	Caperilla alias Keparcells 4 Qurs Course pasture &c ½ profitable	800000	801000	107000 173000 0460.00 107000	Roger ô Shaghnussey ‡ ffran ffoster ‡ Peeter Skerrett ‡ Hugh Daniell ‡ Roger Dwiggin ‡		
				*	027000 003000 2000.00 100000 026000 034000	Hugh M ^c Nemarra		
92	The Same	Ardmylowan a Town Land ½ wast	110000	0331000	1	Roger δ Shaghnussey ≠		
В		is Bog ½ profit	017000	002200				
С		is Shruby pasture ‡ profitable	013000	336000	3360,.00	ffran ffoster 4		p. 63
93	Sr Rogr Shawnussy	Lignegashe 3 Quarters may be accounted 2 profitable	056000	169000	169000	7-7-		
94	Owen M° Hugh o Shawnussy	Five Cartrons of the two Qurs of Clouneen all arrable		114000	}			
A	Claimed by Sr Rogr Shawnussy	A Small Bog & pfit	002,.2,.00	000,.2,.00	-	ffran ffoster ≠ Richard Martin ≠		
95	William Me Shan Shawnussy claimed by Sr Rogr	Two Cartrons of ye two Qurs of Clouneen good Stony arable		042000	132000 014000 014000	Roger & Shaghnussey #		
A		is pasture Bog and Rocky Moun- tain 1/10 profitable	055000	006000	038000			
В		Another Cartron of the Said Clouneen of good arrable &c		011000				
		one Cartron of Clouncen		059000				

Co. Galway: Beaghe Parish: Kiltartan Barony

No. of Refer- ence in ye Alpha- bett	Proprietors Names Anno: 1641	Denominations	Number of Acres unpro- ffitable	Numbr. of Acres pro- fittable	No. of profittable Acres disposed of on ye Acts	To whom soe disposed wth their Title whether by Decree, Certificate or Patent, References to ye Record thereof	No. of ye Book or Roll & of ye Page or Skin	No. of ye pfittable Acres remaining undisposed
96	Owen Mc Hugh o Shaw- nussy claimed by Sr Rogr Shawnussy	Cahirbroder a Qur of the Town Land of Lisnegash all profitable		072000				
В		Part of the Turlogh ½ the year underwater		019000	091000	ffran ffoster ≄		
97	Sr Rogr Shawnussy	A wast Bog twixt Crege Cahirbro-	027000		J,			
98	Sr Rogr Shawnussy	der & Lignegashe The 3½ Quartrs of Crege called by the names of Sicahan Banasragh Gortmigo and the ½ Qur of Keartahalla &c 30 acres may be allowed wast	030000	251000	251000	Roger ô Shaghnussey ‡		p.
99	The Same	A half of a Qur and a 5th of a Qur of the 3 Qurs of Droneskenan bushy &c ½ profitable	030000	030,.0,.00	30000	Roger ô Shaghnussey ‡		
100	The Same	A great Bog lying in Common to Crege and the 3 Quarters of Dromskenan ith profitable	067000	010000	00000.00	Roger ô Shaghnussey ≄		
101	The Same	A Quartr and a half and \$th parts of a Quartr the other part of the 3 Quarters of Drunneskenan \$ profitable	038000	116000	116000	Roger ô Shaghnussey 4		•
102	The Same	Coultro }	550000		001000	Roger ô Shaghnussey 4		
A		is Island § pfitable		001000	}			
103 A	The Same	Tyraghan als Tyrelaghe 2 Qurs is good pfit Land		164000	001000	Roger ô Shaghnussey 4		
В		is Bog &c hth profit	173000	025000	188000			
AA BB C D	Patrick Darcy Esq	Ballakillin 2 Quart ¹⁸ whereof is profitable Land is Tall woods and good store of Small Soplin Timber Is Mountain &c 1/10th profitable Bogg Curro &c ½ profitable	1570.,00	159000 125000 017 200 020000	047000 035000 057000 050000 066000 046000 020000	Edmund Bourke # Nicholas Brenan # Lawrence Keateing # W ** Butler # Bryen o Bryen # Charles Shaghnessey # Shane Shaghnessey #		p. 65
			Co. Galway	: Kilviconta Par	rish : Kiltartan Ba	arony		
A B C D	S [‡] Roger Shawnussy	Gurtocarnan alias Killifene I Quartr arrable and Stony ½ profitable	352000 069000 567000 024000	134000 039000 027000 014000 043000 002000	059000	Oliver Martin ≠ Roger ô Shaghnessey ≠		

Co. Galway : Kilviconta Parish : Kiltartan Barony


No. of Refer- ence 1 ye lpha- bett	Proprietors Names Anno: 1641	Denominations	Number of Acres unpro- ffitable	Numbr. of Acres pro- fittable	No. of profittable Acres disposed of on ye Acts	To whom soe disposed wth their Title whether by Decree, Certificate or Patent, References to ye Record thereof	No. of ye Book or Roll & of ye Page or Skin	No. of ye pfittable Acres remaining undisposed
106	Sr Rogr Shawnussy	The other ½ Quart of Killifene some good arrable ½ profitable	039000	040000	} 040,.0,.00	Arthur Upton ∠		p. 66
107 A	Richard Burke fitz William	Ballinturrin 3 Quarters called Drumbannell Cranhow & Ballilocke with Some Bog &c 1 profitable	061000	181000	040000	Peeter Martin ≉		
A B C		is the Broken walls of a House &c is Bog betwixt this Land and the Lands of Ballydergan &c 1/12 profitable	038000	004,,0,.00	185000	Earle Clanrickard 3 qrs W°		
108 A B	Earle of Clanrickard	Kilcrumper a Quart [†] Arrable and } pasture is good underwood and Stony } pfitable Is Mountain & Curragh and Some }	042000	025000	054200	Earle Clanrickard 1 qr W°		
ь		part wood 1/12 profitable	097000	054200	034200	Easte Claimokaid 1 q- "		
109	The Same	Ballyhardigan 3 Qurs arrable and good pasture mixt with Bog &c 4 wast to this belongs ye Mountain No (141)	059000	180,,0,.00	180000	Earle Clanrickard 3 qrs Wo		
110	Daniell Shawnussy claimed by Sr Rogr Shawnussy	Rossane 5 Car of the Town of Ardgossane good Land &c 1/18th wast	007000	135000	\[\begin{pmatrix} 028000 \\ 062000 \\ 045000 \\ 045000 \end{pmatrix}	Richard Martin ‡ Oliver Martin ‡ Donnell Oge Shaghnussey ‡		
111	William Shawnusy		008000	034000	034000	Oliver Martin #		p. 67
112	Donogh Mc Oresly	pasture \(\frac{1}{8} \) wast \(\) \[\text{Rakerin 2 Qu\$^{18} of arrable & \(\text{2} \) past mixt &c \(\) \[196000	{ 137000 019000 040000	Ulick mc Edmd Bourke # Oliver Martin Daniell Gegan #		
113	Sr Rogr Shawnussy	Kilostice 2 Qurs and 1 Cart of ye Towne Land of Argossan namely Kilostice a Qur and a Car Keue a Quartr all good Land		131000	131000	Roger Oge Shaghnussey ≉		
1131	The Same	Gortstagan a Qu ^z all good Land		046000	046000	Oliver Martin ≠		
114	William Shawnussy claimed by Sr Rogr Shawnussy	Cappomore 3 Cartrons of the Town of Argossan of good Arrable &c ½ a Cart in Sr Rogr Shawnussys possession		064000	064000	Roger ô Shaghnussy ≰		*
115	Sr Rogr Shawnussy	Drumconnagh a Cartron & ½ of } good Land &c ½ wast	005000	0260,.00	l)	*		
116	W ^m Shawnussy claimed by Sr Rogr Shawnussy	Drumconnagh a Car. good Land	004000	023000	049000	Oliver Martin ≠		
117	Teige o Tagh a Qur and 5/9 of a Quartr	Clounmanagan 2 Qurs very full of Rocks &c 3 profitable	095100	189000	{ 019000 172000	John Browne ≠ Teige ô ffahy ≠		
A	Moyler Burke and John o Tagh ½ Cart	is A Stone House building & }						
118	Lord Clanrickard	Gortneglasse a gneeve of the Said Clonmanigan Rocks &c \ \frac{1}{2} \ \ \text{wast} \}	007000	014000	014000	Earle Clanrickard I Gneeve Wo		

Co. Galway : Kilviconta Parish : Kiltartan Barony

No. of Refer- ence in ye Alpha- bett	Proprietors Names Anno: 1641	Denominations	Number of Acres unpro- ffitable	Numbr, of Acres pro- fitable	No. of profittable Acres disposed of on ye Acts	To whom see disposed wth their Title whether by Decree Certificate or Patent, References to ye Record thereof	No. of ye Book or Roll & of ye Page or Skin	No. of ye plittable Acres remaining undisposed
119	The Same	Clounbeg a Gneeve of the sd Land of Clonmanigan Rocks &c & wast	003000	020000	} 020000	Earle Clanrickard I Gneeve Wo		p. 68
120	Lord Clanrickard Sr Rogr Shawnussy in o Fagh Teige o Fagh Mayler Burke Jonack Burke Murto Fagh Commonage	A Bog betwixt Ballecallow and Clounmonegan 1/18th pfit	241,.0,.00	014000	014000	Gerald Dillon #		
121	Daniell Shawnussy	Clonkilteen a Cart of good Arrable and pasture		021000	} 021000	Oliver Martin #		
122	Lord Clanrickard	Carindrigan a Cart of Arrable and Course pasture		014000	} 014000	Earle Clanrickard 1 Car W		
123	Donogh McOnelly Lc Clan- rickard Edmund Oge Burke Commonage	A Bog betwixt Raherme Anabrack Balliconell and Carkendrigan	062000					
1231	Edmund Oge Burke Ellick Burk John Burk fitz Thomas Richard Burke Sr Rogr Shawnussy Ed- mund Burke Lord Clan- rickard Commonage	A Bog betwixt Balliconell Lurgey and Ballidargan	043000			V-		
124	Edmund Oge Burke	Lehardan a parcell of Mountain with many groves &c 1/10 pfit	239000	033000	} 033000	Gerrald Dillon 4		
125	Edmund Oge Burke	Balliconnell 5 Cartrons good } Arrable &c		106000	} 106000	Danieli Cahell #		
126 A	Lord Clanrick	Anaghbrack a Qu* mixt wth Rocks and Bog and part thereof &c \frac{1}{2} wast is a Little Bog	028000	057000	057000	Earle Clanrickard 1 qr W°		
127	Lord of Clanrickard Tibot Burke Commonage	Bogg 1/12th profitable belonging to those Lands together with Inchumbuy and Lismoyle	1036000	094000	94000	Earle Clanrickard 🛊 qr W		p. 69
128	Tybott Burke	Inchumbuy a Cartron of good profitable Land		051000	} 051000	Earle Clanrickard ≠ W°		
129	Lord Clanrickard	. Lismoyle a Cart all profitable &c		0170,.00	} 017000	Earle Clanrickard 1 Car W°		
130	John Burke fitz Thomas	Knockballiconnell all profitable &c one Cartron		013000	} 013000	Daniell Cahell #		
131	Lord Clanrickard Rog* Shawnussy each half	Callooraderry a Qur of mixt Land \ Somewhat wett past 1th wast	009000	068000	035,.000	Oliver Martin \$\psi\$ Earle Clanrickard \$\frac{1}{2} q^r W^0\$		
132	S* Rog* Shawnussy .	. Ballicahard is a Qur of good Land	009000	058000)			50
133	Teige o Fagh	Seven 18 parts of another Qur of Ballicahard good Arrable and		023200	015000	Oliver Martin 4		
134	Jonack Burke Murto & Shane o Fah	pasture		036000				· ·
135	Jonack Burk 3 Car Moyler Burke 3 of a Cartron Sr	Knockrough a Qur all profitable		064,,0.,00		*		
A	Rog* Shawnussy 1/16 Cart Rory o Shawnussy 3/16 Cartron	Is very good Land and Said to be in Kiltomas Parish	5H	051000				
B	Cartion	is deep Curragh 1/12th pfit . is Stony wood Land mixt with	018300	001100	145000	Oliver Martin ≠		
		Mountain 1 profitable	CT X	145100				0

Co. Galway : Kilviconta Parish : Kiltartan Barony

No, of Refer- ence in ye Alpha- bett	Proprietors Names Anno 1641	Denominations	Number of Acres unpro- fitable	Numbr. of Acres pro- flittable	No. of profittable Acres disposed of on ye Acts	To whom soe disposed with their Title whether by Decree, Certificate or Patent, References to ye Record thereof	No. of ye Book or Roll & of ye Page or Skin	No. of ye pfittable Acres remaining undisposed	
136 A	Elick Burke	Lurgey is a Qur of good Land with Small Bog but Little wast S Is good Mountain &c & profitable	045000	060000	066000	Cap⁴ Peeter Purefoy ∠			p. 70
137	Teig & Murto o Fagh ½ Qur Tybott Burke ½ a Quartr	Lurgebane alias Lisinleagh a Quarter good arrable and pasture		044000	019000	Robert Martin # Thomas Bourke # Oliver Martin #			
138	Teig o Fagh Murto Fagh Tybott Burke	A mountain belonging to the former Qur 1/12 profitable		055000	005000	Thomas Bourke #			
139	John Burk fitz Thom: a Qur and gas Richard Burk a Qur and neer a Cart Sr Rogr Shawnussy a Cart	Lisbreene a Town Land of pasture and Stony Arrable mixt with Mountain & wast	036000	0100 0 0 sic	144000	Thomas Bourke #			
A	and ½ Edmund Burk neer 3 Cartrons	Is Stony heathy and in pt Currow	028000	014000	027300	Oliver Martin ≠			
		‡ profit		194000	008000	Richard Martin ≠			4
140	John Burk Richard Burke Sr Roger Shawnussy Ed- mund Burke	Mountain of Lisbreene Course pasture with Bog 1/18 profitable In this part of the Mountain Some part of the Town of Balliconell have Share as is	686000	040000	025000	Murtagh ffaghy Æ Earle Clanrickard ¶ q² W°			
A		exprest in particular Is controversy wth the Parish of Killtonas	661000	038000					
141	Lord Clanrickard	Balleardigan Mountain a Rough heathy pasture &c 1/12 profitable this parcell of Mountain belongs to the 3 Qu ¹⁸ of Balleardigan exprest in No (109)	292000	026000	044000	Earle Clanrickard W			p. 71
A		Is underwood yo Land Stony &c	056000	018000					
142 A	Daniell Shawnussy § William Shawnussy § but claimed	Derrykeele is good underwood with Some Small Timber &c	134000	026000	7				
С	by Sr Rogr Shawnussy	Is Mountain 1/10 pfit	111000	013.,0,.00	076000	John Morgan∠			
D		More profitable A Controversy with the Parish of Killtomas 1/12 profitable	185000	020000				A	
		These two parcells of Wood &c doe belong to Rossane at N° 110 and Clonkilin at N° 121 (viz) % thereof and the other 3° pt to Corragh and Capamore and Drumconagh at N° 114 and 116							
143	Richard Burke fitz William	The Mountain of Balliturrin wth many Small groves of underwood &c 1/10 profitable This Mountain belongs to N° 107	327000	036000	} 036000	Earle Clanrickard ≠ W			
		Exp. W: H: Clk in ye Qt Rts							



Barony of Muckullin

containing the parishes of

CONTRACTOR OF STREET	KILLANINE a		}	••	64	58
The special of	KILLCUMYN	(part)		.,	• •	63
*	RAHON	**	N.E.S.E.		••	72
	MUCKULLIN	1•.• .	••	••		77
	KILLANNIN	(part)			**	82

No. of Reference in ye Alpha- bett	Proprietors Names Anno: 1641	Denominations	Number of Acres unpro- ffitable	Numbr. of Acres pro- flittable	No. of profittable Acres disposed of on ye Acts	To whom see disposed wth their Title whether by Decree, Certificate or Patent, References to ye Record thereof	No, of ye Book or Roll & of ye Page or Skin	No. of ye pfittable Acres remaining undisposed
117	Earle of Clanrickard	Bogh Cony r qur Mountain of ye Town Land of Myaskereagh 1/15th pt profitable containing	552000	039000	} 039000	Earle Clanrickard I qr Wo		p. 72
118 A B	Idem	Bolosky 1 qur of the Town Land of Mayaskereagh mountain 1/20 pt profit containing Two parcells of wood cont	2336000	124000	023000	Sam Bull and Roger Jones∠ Andrew Blake		
		To Edmund o Lyne I Car Mortugh o Lyne 1/3 pt of a Car Daniell Mo Rory o Lyne 2/3 pts of a Car Laughlin o Lyne I Car Stephen Lynch 1/3 pts of a Car and Robt Martin 1/3 pt of a Car						
116 A B	Idem {	Keillroe I qur of ye Town Land of Owerr Mountain I/I5th pt pro. containg Rocky ground 1th pt profitable	559000	042000	082000	Earle Clanrickard 1 qr W		
115 A B	{	Sellyhermor I qur of the Town Land of Ballinnany Mount I/12 pt profit contain Rocky ground 1 pt pro	2134000	194000	242000	Oliver Martin ≠		
		To Thirlogh Mc Edmund 11/12 pts of a Cartron To Owen Oge Mc Owen 1 of a Cartron To Walter Mc Bryen 5/24th of a Cartron To Dermot glass Mc Hubert 1 a Car To Hugh Mc Owen 1 of a Car To Connor Mc Rory 1/18 pt of a Qur and yc 1/24 of a Car To Robt Martin wth severall others the 1/10th of a Car						
III	Thomas Lynch	Mountain 1/20th pt profitable Common to Severall lying distant containing in the whole two Quartrs and one Car and ½ Car as followeth First Sanownasaggart and Boltegrane 1 Car belonging to N° 29	1260000	0660,.00	} 030000	Sam Bull and Roger Jones 4		P- 73
	Bryan and Roger o Flahartye	Knockanevine ½ a Car belonging to N° 30 containing	630000	033000	036000	Nicholas Bourke Sam Bull and Roger Jones Nicholas Bourke ✓		
	Henry Blake	Shanonveige ½ a Cartron belonging to N° 27 Tonelegish ½ a Car belonging to N° 29 Shannaghollatan A parcell	630000 630000 630000 1260000 630000	033000 033,.000 0050.00 033000 067000 033000	005000	Richard Martin ≠ Roger Jones ← Nicholas Bourke ≠ Richard Martin ≠		
				204000	007000	Maw. Thompson∠		

¹ For other part of Killannin, see p. 83. For other part of Kilcummin, see p. 63.

No. of Refer- ence in ye Alpha- bett	Proprietors Names Anno: 1641	Denominations	Number of Acres unpro- fitable	Numbr. of Acres pro- fittable	No. of profittable Acres disdosed of on ye Acts	To whom soe disposed wth their Title whether by Decree, Certificate or Patent, References to ye Record thereof	No. of ye Book or Roll & of ye Page or Skin	No. of ye pfittable Acres remaining undisposed
	Richard Martin	Litterfirr \$ of a Cartron belonging to No 39 Glananeloghfadda belonging to No (37) Seycon I Car belonging to No 18 Derry-vohilley I Car belonging to No 19	4620000	243000	\[\begin{pmatrix}	Maw. Thompson∠ Nicholas Bourke ‡		74. A
	James Oge Darcey	Litterfirr & pt of a Cartron belonging to No 39	210000	011000	} 011000	50 7 / 50 × 6 6/		P∙ 74
	William M° Shane	Litterfirr & of a Cartron belonging to N° 39	210000	011000	} 011000	Nicholas Bourke ≠		=
	Nicholas More Lynch	Cloghernegone I Cartron belonging to N° 35	1261000	066000	} 066000	John Hawes∠		
114	Thom Lynch Gent	Myny I qur of the Town Land of Inverane of Mountain I/I3th part profitable cont Two parcells of Rocky ground } † pt pro cont	289000	020200	040000	Walter Blake ≉		
A B	Idem {	Selleherbegg I quart [†] of ye Town Lands of Roscahell belonging to the pish of Killcomyn of Moun- tain I/15th pt pro cont Rocky ground ½ pt profitable	943000	067000	110000			*
112	Idem	Moyrish I Qur of the Towne Land of Roscahell mountain I/20th pt profitable	2183000	115000	} 115000	Walter Blake ≠		
108	Idem	Rossavile 2 qrs of the Towne Land of Garvally belonging to the Parish of Killcomyn Mountain 1/15 pt profit cont	1640000	117000	} 117000			
109	Robert Martin Gent	Derrykeele I Car of the Qur of Killgerrile Mountain 1/20th pt profit containing	701000	034000	} 036000	Walter Blake #		p. 75
110	Jeffrey Blake	Glannackmorrine 1 Qur and ½ a Cartron of the Town Land of Garravally belonging to the Parish of Killcomyn Mountain 1/15 pt pro cont	1417000	101000	\begin{cases} 052000 \\ 049000 \end{cases}	Walter Blake ♯ Richard Martin ♯		X.
107	Dominick French Gent	Derrynea I Cart of the Town Land of Ath Cone Mountain 1/20 pt profitable	475000	025000	} 025000	Walter Blake #		
105	Earle of Clanrickard	Carrownegannagh i Qut of half ye Towne Land of Killecine Mountain 1/15th part pro con- taining	1022,,0,.00	073000	073000	Earle Clanrickard ½ qr Wo		
106	Me Teige Beagh Cahell &c	Carrowroe ½ a Qur being of ye Towne Land of Killinie belonging to ye pish of Killcomyn Mountain 1/20th pt pro cont	1492000	079000	083.,0.,00	George Stanton ≉		÷
		The Iland of Inse Mc kinnye lying within the Sea with two more little Islands 1/16 pt pro	055000	004000				

No. of Refer- ence in ye Alpha- bett	Proprietors Names Anno: 1641	Denominations	Number of Acres unpro- ffitable	Numbr. of Acres pro- fittable	No. of profittable Acres disposed of on ye Acts	To whom see disposed wth their Title whether by Decree, Certificate or Patent, References to ye Record thereof	No. of ye Book or Roll & of ye Page or Skin	No. of ye pfittable Acres remaining undisposed
104	Patrick French	Carrowroe other ½ Qur being of ye Town Land of Killeinie whereof Patrick French 1 Car and a½ and ½ a Car whereof in Mortgage from Cahell by Moyler me Rory ye other ½ Car belonging to ye pish of Killcomyn Mountn 1/20 pt profit containing	633.,000	033000	0310,.00	George Stanton ≠ George ffrench ≠		
119	Walter Lynch	Oggale r qur Mountain of the Towne Land of Garvally belonging to the Parish of Killcomyn 1 pt profitable containing	570000	199000	\[\begin{pmatrix} 045000 \\ 154000 \end{pmatrix}	Roger Jones ← Richard Martin ≄		p. 76
120	Stephen Lynch	Boffy I Cartron of the Town Land of Rath Cone Mountain 1/15th pt profitable	173000	012000	{ 012000 012000	Robert Martin # Peeter Kerwan #		
121 A B C	Robert Martin	Four Quartrs & three Car first Killdagamoge I Qur of the Town Land of Ballynany Knockanarrin I Qur of ye Town Land of Ballynany Killegeille Qur of the Qur of Killogeill Carrowandillare I Qur of ye Towne Land of Ballynany Carrowkinsleeny I qur Derryne Tornor I Car of the Qur of Killeckmodane of Mountain I/15th pt pro containing Arrable with Some Shrub by pasture descriptions Boggy ground I/10th pt profitable	1496000	139300	223000	Issedorus Lynch ≠ Richard Martin ≠		
		containing		323000				
127	Robert Martin	Dromnehone 3 Car of ye Towne Land of Rath Cone Arrable containing		039000	39000	Robert Martin ≠		
129	Nich ⁸ Lynch Doct ⁷ Michael Moore Lynch	Killroneagh 3½ Car of the ½ Towne Land of Killrone whereof I Car belonging to Nich* Linch Doctr & y* other ½ Car to Michaell More Linch wood & Rocky ground wth Some Spotts of Arrable among ½ pt wast con-	019000	038000		Acres Sett of on yo next Side		
128	Walter Linch	taining Killroneaghter ½ Quartr of ye Town Land of Killrone wood and Shrubby ground ½ pt profitable cont	032000	009000	008000	Robert Martin # Plus		P• 77
				047000				
7	Earle of Clanrickd	A Bogg containing Movy I Qur of the Towne Land	030000		3			
U	Land of Champar.	of Aghnower Arrable belonging by to ye Parish of Killcomyn cont		068000	68000	Earle Clanrickard 1 qe Wo		
7	Idem	Knockgillery I Qur of ye Towne Land of Aghnanower belonging to ye Parish of Killcomyn Arrable cont		025000				
		An other peece of Arrable lying distant belonging to N° 23 containing	003000	016000 009000 002000	052000	Earle Clanrickard 1 qr W°		

No. of Reference in ye Alpha- bett	Proprietors Names Anno: 1641	Denominations	Number of Acres unpro- fitable	Numbr, of Acres pro- flittable	No. of profittable Acres disposed of on ye Acts	To whom soe disposed wth their Title whether by Decree, Certificate or Patent, References to ye Record thereof	No, of ye Book or Roll & of ye Page or Skin	No. of ye pfittable Acres remaining undisposed
4	Idem	Attyfinen r Qur of ye Town Land of Aghnanower belonging to ye Parish of Killcomyn Arrable and Shrubby ground intermixt the pt wast containing	026000	052000	052000	Earle Clanrickard 1 qr		
5	Idem	Killroneoughter of the ½ Towne Land of Killrone belonging to ye Parish of Killcomyn wood and Shrubby ground ¼ pt pro cont	036000	0120,.00	012000	Earle Clanrickard ½ q ^r W ^o S ^r George Bingham∠		
126	Earle of Clanrickard	Killolla 3½ Cart of the Towne Land of Torlaghomo Rocky and woody ground with Some Spotts of Arrable intermixt ½ pt wast cont	038000	077000	\[\begin{pmatrix} 077000 \\ 077000 \end{pmatrix}	Rob¹ Martin ≠ Peeter Kirwan ≠		p. 78
130	Jeffrey Blake Gent	Killogfadda 3½ Cartrons of the Towne Land of Torlaghomoe wood ½ pt pro	030000	0140,.00	014000	Rob¹ Martin ≰		
125	Robert Martin Gent	Killogfadda and Killolla	022,.000	022000	023000	Peeter Kirwan ≠ Rob ^t Martin ≠		
124	Stephen Martin Gent	Gortnegrough and Gortnenarragh 3 of the Town Land of Tur- laghomoe wood and Rocky ground with Some spotts of Arrable intermixt 1/2 pt profit- able cont	110,.0.,00	055000	055000	Peeter Kirwan ≠ Rob¹ Martin ≠		
132 A B C	O Flahartye and Rog ^r o Flahartye	Knockbraghane 3½ Cartrons of the Towne Land of Torlaghomoe Shrubby and Arcable intermixt ½ profitable Arrable containing	037000	037200	083000	Rob ^t Martin ≠ Plus	2	
		*		067300				
131		A wast Bogg cont		016200				
2 A	Earle of Clanrickard .	. Ardnassellagh ::: Qur of the Town Land of Aghnanower be- longing to ye Parish of Kill- comyn Arrable and Shrubby	007000	069300				p. 79
B C		ground 1/10th wast containing \\ Wast Bog containing \\ Arrable and Shrubby ground intermixt \{ \} part wast containing \\	017000	030000	114000	Earle Clanrickard 1 qr W°		
				114000	-\}			
		Three Islands ye Iland of Inish- garran Inishkasse and the Iland of Inish McRolla belonging to Ardnesellagh containing		014000	014000	Earle Clanrickard 1 Car Wº		
133		Wast Bog containing	087000				1	

No. of Refer- ence in ye Alpha- bett	Proprietors Names Anno: 1641	Denominations	Number of Acres unpro- fitable	Numbr. of Acres pro- fittable	No. of profittable Acres disposed of on ye Acts	To whom soe disposed wth their Title whether by Decree, Certificate or Patent, References to ye Record thereof	No. of ye Book or Roll & of ye Page or Skin	No. of ye pfittable Acres remaining undisposed
1	Daniell M ^o Murrogh o Fla- hartye 3 Car and the other Car to Bryan o Flahartye	Knockbane I Qur of the Towne Land of Knock of the Parish of Killcomyn of wood and	086000	029000	029000			
ВС	and Rogr o Flahartye	Rocky ground 1 pt pro cont Wast Bog containing Shrubby ground 1 pt pro Arrable & Shrubby ground	040000	014000	014000	Robert Martin #		
D		intermixt ½ pt wast whereof Dan ¹¹ o Flahartye hath 3 Car Bryan o Flahartye & Rog ^r o Flahartye y ^e other Car containing	015000	046000	046000	Sr George Bingham∠		
		Two Hands belonging to yo Qur of Knockbane (viz) Downish & Handfadda Shrubby ground in Controversy		007000	004000	Richard Martin ≠ Rob¹ Martin ≠		
		between Knockbane & Ardne- sellagh & wast cont More by Distribucon pfit	010000	022000	022000 041000 165000	Rob [‡] Martin ≠ Rob [‡] Martin ≠ S [‡] Thomas Merridith ←		
				165000				
123 A	Nich® More Lynch	Roscahell 7 Car of ye Towne Land of Roscahell of Arrable and gragy ground intermixt 1/2 profit cont	108000	108.,0,,00	166000	Rob‡ Martin ≠		p. 80
		Arrable Land cont		058000		Nob. Martin 4		
				166000	.[]			
122	Bryan o Flahartye and Rogr o Flahartye	Clooneomorryn 3½ Cartrons of the Towne Land of Roscahell Shrubby arrable intermixt ½ pt wast containing	013000	0260,.00	026000	Rob [‡] Martin ≠		e e
134	Robert Martin	Rosse 3 Cartrons of the Town Land of Rosscahell whereof Bryan o Flaharty and Roger o Flaharty claimeth 1 Car to be but in Mortgage arrable with Some Shrubby ground on the Same 1/10th pt wast containing	0070.,00	066.,0.,00	065000	Rob ^t Martin ≄ S ^r George Bingham∠		
135 A	Idem	Myaskeragh 2 qurs of ye Towne Land of Myakeragh wood & Rocky ground 1 pt pro con-	468.,0.,00	117000	026000 }	Rob ^t Martin ≠		
В		taining Arrable Rocky & Shrubby ground	085300	171100	228000	Andrew Blake ≠		
		intermixt } pt wast containing ∫		288100			1	
		whereof Edmund o Leine hath ½ qr Robert Martin ¾ of a Car Mortogh o Leine ¾ pts of a Car Daniell Mc Rory o Leine 1 Car and ¼ pt of a Cartron Laughlin o Leine ½ a Qur Stephen Linch 1 Car ¼ pt of a Cartron				*		
136	Robert Martin	Killanyn 3 Car of the Towne Land of Corrollin Shrubby Arrable & Rocky ground intermixt \(\frac{1}{2}\) pt wast whereof Mr Rob' Martin 1 Cart and \(\frac{1}{2}\) a Car and \(\frac{1}{2}\) pt of a Car William Mc Shane \(\frac{2}{2}\) pts of a Car Edm\(^d\) Mo Davy \(\frac{1}{2}\) a Cartron	071000	143000	143000	Robert Martin #		p. 8
137		A Bogg 1/40 pt profit	899000	023000	2 023000	Rob [‡] Martin ≰		

No. of Refer- ence in ye Alpha- bett	Proprietors Names Anno: 1641	Denominations	Number of Acres unpro- ffitable	Numbr. of Acres pro- fittable	No. of profittable Acres disposed of on ye Acts	To whom soe disposed wth their Title whether by Decree, Certificate or Patent, References to ye Record thereof	No. of ye Book or Roll & of ye Page or Skin	No. of ye pfittable Acres remaining undisposed
138 A B C D E	Stephen Martin Gent	Carrowmor Knock I qu ¹ of y ^e Town Land of Knock of Rocky and woody ground with some Spotts of Arrable intermixt ½ pt pro. cont Wood & Rocky ground ½ pt profitable Heathy pasture ½ pt pro Arrable & Shrubby ½ pt wast Arrable Land cont More by Distribucon	323000 043000 036000 009000	108000 043000 012000 020000 023000 001000	194000	Rob [‡] Martin ≠ S [‡] George Bingham ∠		*
139	Stephen Martin Gent	Bleaneorran 2 qurs of ys Towne Land of Knock wood with Some Spotts of Arrable among it \frac{1}{3} pt pro. cont \dots Heath pasture \frac{1}{4} part profitable cont \dots Iland of Ileine with another little Iland of Insckeine being of the 2 Qurs of Bleannorran containing \dots	320000	207000 146000 010000	148000	Rob¹ Martin ≠		
140 A B C	Earle of Clanrickard	Ower 3 Quartrs of the Towne Land of Ower Rocky and wood ground ½ profitable cont Two peeces Arrable cont Wast Bogg cont	181000	182000	320000	Earle Clanrickard 3 qrs Wo		p. 82
16	Flaharty	Bog lying in the Parish Killcumyn containing The Iland of Insemucktryer lying within Lough Carb being 1 Qu² all arrable and of ye Parish of Killcumin	1470.,00	1120.,00	}	Sr George Bingham∠		
		*	Co. Galway:	Part of Killeumy	n Parish : Muck	ullin Barony		
97	Patrick ffrench	Littercalla I Qur Mortgaged to Patrick French from divers proprietrs all pasturable Mountain whereof 1/15 th part profitable containing	531000	038000	038000	Sr Thomas Merridith ∠		, X
96	Earle of Clanrickard	Littermore adderrana I qur lying distant in Severall parts first thereof is the part adjoyning to Littercalla containing	5920,.00	042.,1,.00				p. 83
		The other part is an Iland	136000	0100,.00				
		The third is a part adjoyning to ye Qur of Littermacooe all pasturable mountain ground r/15 th pt profitable	541000	038300	100000	Earle Claurickard 1 qr Wo		
		Two little Hands near adjoyning to ye first part of this Quartr cont		1000,.00				

Co. Galway: Part of Killeumyn Parish: Muckullin Barony

No. of Reference in ye Alpha- bett	Proprietors Names Anno: 1641	Denominations	Number of Acres unpro- ffitable	Numbr. of Acres pro- fittable	No. of profittable Acres disposed of on ye Acts	To whom soe disposed wth their Title whether by Decree, Certificate or Patent, References to ye Record thereof	No. of ye Book or Roll & of ye Page or Skin	No. of ye pfittable Acres remaining undisposed
87	Stephen Martin	Littermacooe i Qur all mountain ground 1/20th pt pro. cont	2100000	110000	} 110,.000	Sr Thomas Merredith ∠		
86		Commas 3 Car one Car whereof called Commascroume of ye Qur of Oaghterard one half of ye Said Commascroume belonging to Nicholas More Linch and ye other half to Bryan o Flahartye & others Commas Licky 1 Car of the said 3 Car the half whereof belongeth to Bryan o Flaharty & Rory o Flaharty in Moyny ye other half Cartron of Commas Licky belongeth to Mahoon Leah Robt Martin and Errivan Me Gillyduffe Commas-oreavy 1 Car of ye 3 Car belonging to Gillyduffe Me Shanock half and the other half to Niche More Linch being all Mountain 1/20 pt profitable cont	1704000	090000	090000	Sr Tho. Merredith \angle		p. 84
95	Erivan o Flahartye Mc Kugh	Corrynagh 3½ Cartrons of Mountain 1/15 pt pro cont Two Ilands of ye Same 1/15 pt profitable Two parcells of Arrable and pasture containing	620000	045000 006000 012000	063000	Sr Tho Merridith as p ^{te} of Rossmuck ∠		
94	Idem {	Killbrickan I qr all mountain \ 1/15th pt pro containing \ Four Ilands belonging to this Qur \ 1/15th pro cont	952000	068000	075000	Sr Tho. Merridith ut Supra L		
91	Idem	Criggane ½ a Car all Mountain & Boggy ground 1/25 th pt profitable containing	1123,.000	047000	047000	Sr Tho. Merredith ut Supra L		
90		A peece of Mountain in controversy between ye ½ Cartron of Criggane ye ½ Qur of Sleavereavoge & that half Qur of Owrid belonging to Rory Mc Moyny o Flahartye & Bryan o Flahartye 1/25th pt pro. containing	058000	003000	003000	Richard Martin ≠		
92	Murrogh Mo Rory o Flaharty	Gortmore ½ a qur of ye Qur of Glaunragh all Mountain 1/20th pt pro. containing	1729000	091,.0,.00	091000	Sr Tho. Merridith as p ^{te} of Glanglass ∠ Nicho. Bourke ≠		p. 85
93	Syralagh o Flahartye	Derrimore I Car of Mountain 1/20 th prof	2710,.00	014000	029000	Sr Tho. Merredith ut Supra ∠ Nicho. Bourke		
84	Rory M° Teige o Soolyvan and Murrogh M° Teige o Soolyvan	Knockadaffe i Car of ye Qur of Glaunragh one half belonging to Rory & ye other to Murrogh being Mountain 1/20 pt profit.	969000	051000	051,,000	Maw. Thompson & John Hawes	4	

Co. Galway: Part of Killeumyn Parish: Muckullin Barony

No. of Reference in ye Alpha- bett	Proprietors Names Anno: 1841	Denominations	Number of Acres unpro- ffitable	Numbr, of Acres pro- ffittable	No, of profittable Acres disposed of on ye Acts	To whom see disposed wth their Title whether by Decree, Certificate or Patent, References to ye Record thereof	No. of ye Book or Roll & of ye Page or Skin	No. of ye pfittable Acres remaining undisposed
85	Robert Martin	Dirravanna ‡ of a Qur all Mountain }	627000	033000	033000	Sr Tho. Merridith ∠		
79		A peece of Mountain in controversy between the Qur of Littermore-O-Donnell and the Car of Baslick and Car of Gortnecher 1/20 th pt profitable cont	098000	011000	011000	Nicholas Bourke ≠		
78		Littermore-O-Donnell I Qur 1 pt whereof belongeth to Feogh Mc Rory Mc Donnogh 1 pt to Edmund Mc Rory Mc Donnogh 1 pt to Dan ¹¹ Mc Rory McDonnogh 1 pt. to Murragh Mc Rory McDonnogh 2 pt. to Murragh Mc Rory Mc Donnogh 3 pt. to Murragh Mc Rory Mc Donnogh 6 we other 1 pt to Rory Oge Mc Owen McDonnogh of Mount ⁿ 1/20 pt profit Two peeces of wood and Arrable	2698000	142000	159000	S [‡] Tho. Merridith \angle		
		cont }		159000				
76	Murragh Mc Bryan o Fla-	Logganymmy 1 Cartron all Mount-	950000	050000	010000	Maw. Thompson 4		p. 86
	hartye	ain 1/20 pt pro containing			5 014000	Nicholas Bourke #		
77	Daniell o Flahartye M ^c Mur- ragh and Rob ^t Martin	Two Cartrons of Mountain (viz) Formoyle and ye half Cart of Dirryneba belonging to Daniell o Flahartye and the ½ Car of Mukynagh belonging to Robert Martin being Mountain belong- ing to the ½ Qur of Tullybreda 1/20 pt pro cont	1207000	063000	063000	Walter Blake ≠ Maw. Thompson ∠		
70		Mountain belonging to severall Lands containing Littererew- rorar ½ Car Cloghernekeorna I Car and Logganeferune I Car belonging to the Earle of Clan- rickard and of ye 3 Qurs of Maghery Dirreaghter I Car be- longing to Petr Darcey and the Qur of Portcarry Croskymalin I Cartron belonging to Robert Martin and of the Qur of Rath all high Course Mountain with-	3002000	158000	096000	Earle Clanrickard 2 Car & ½ W Richard Martin ≠		
		out any dwelling on ye Same				y the second		
69	Earle of Clanrickard	Dirradda ½ a Qur all mountain 1/12 pt profit containing	775000	070000	} 070000	Earle Clanrickard ½ qr Wo		A.
34 A	Jeffrey Blake ſ	Rushin I qur of Mountain 1/12 pt	642000	058000	7			0_
B	}	profitable containing Wood and Arrable 1 pt wast containing	022000	069000	167000	Walter Blake #		p. 87
С		Moorish pasture 1 pt wast containing	020000	040000	}			
		, , , ,		167000				
33	Earle of Clanrickard and Robert Martin	Bunnagippane I Cartron belonging to Robert Martin & of the 3 Car of Rath Shannaree ½ a Car belonging to the Earle of Clanrickard and ye other 3 Qurs of Maghery all mountain I/I2th pt profit containing	383000	0370,.00	37000	Walter Blake ≠ Earle Clanrickard ½ Car W°		

Co. Galway: Part of Killeumyn Parish: Muckullin Barony

o. of tefer- ence n ye lpha- bett	Proprietors Names Anno: 1641	Denominations	Number of Acres unpro- ffitable	Numbr. of Acres pro- fittable	No. of profittable Acres disposed of on ye Acts	To whom soe disposed wth their Title whether by Decree, Certificate or Patent, References to ye Record thereof	No. of ye Book or Roll & of ye Page or Skin	No. of ye pfittable Acres remaining undisposed
3 ² A B C D	Earle of Clanrickd	Gortaghateere ½ Qur of Mountain 1/10 pt profit cont	016000	151000 020000 018000 008000	197000	Earle Clanrickard ½ qur Wo		
A B C	Idem	The 3 Qurs of Maghery (viz) the Qur of Knockaskibbole the Qur of Cahirn and the Qur of Tully Edmund Mountain 1/10th pt pro cont Wood and Heath intermixt 1/2 pt pro cont Three peeces of Heath 1/10th pt profitable Two peeces of Arrable and pasture cont	221000	024000 019000 079000 085000	207000	Earle Clanrickard 3 qu ^{rs} W ^o		
II	Daniell Mo Murragh o Fla- hartye	Tullybrodra 2 Car of Arrable & past cont } Two peeces of Heath and Bog 1/10th pt profit cont	049000	064000	070000	Rob ^t Martin ≠		p.
IO A B	Robert Martin	Rath 3 Cart and Trynegarraffe 2 Car of Arrable and Heath intermixt 1 pt wast containing Two parcells of Heath and Bog 1/10th pt prof cont	008000	035000	038.,000	Rob ^t Martin ≠		
9 A B	Nicho More Linch	Carhundolla 3 Car of Arrable & pasture containing A peece of Heath 1/10 th pt profitable cont	0400,.00	047000	052000	Rob [‡] Martin ≠ Peeter Kirwan ≠		
8	Robert Martin	Drymnyn one Car being Arrable and pasture 1/10 th pt wast cont	001000	017000	} 017000	Rob ^t Martin ≠		
15	Earle of Clanrick ^d	Gortreagh 3 Car all arrable with Some Craggie ground 1 pt wast containing	024000	062000	} 062000	Earle Clanrickard 3 Car W ^o		
17	Daniell Mc Murragh o Fla- hartye	Knockbanebegg I Car and half Arrable and pasture cont		025000	025000	Sr George Bingham ∠		
18	Petr Darcey	Portcarry 3 Car all Arrable and past containing An Iland Loghcarrib being I Car called Ilianeknanagood pasturable		043000	058000	Sr George Bingham ∠		
19	Murragh o Flaharty M° Rory	Gortullaghane ‡ pts of a Cartron all arrable containing . An Iland in Loghcarrip being ‡ pt of a Cart called Inshyoalegood pa		009000	0190,.00	Sr George Bingham ∠		Р
20	John Me Donogh	Knockbanemore 3 of a Car arrable and pasture		011000	} 011000	Donnogh Kelly ∠		

Co. Galway: Part of Killeumyn Parish: Muckullin Barony

No. of Refer- ence in ye Alpha- bett	Proprietors Names Anno: 1641	Denominations	Number of Acres unpro- ffitable	Numbr. of Acres pro- fittable	No. of profittable Acres disposed of on ye Acts	To whom soe disposed wth their Title whether by Decree, Certificate or Patent, References to ye Record thereof	No. of ye Book or Roll & of ye Page or Skin	No. of ye pfittable Acres remaining undisposed
22	Daniell Me Rory o Flahartye Me Shoyagh	Killcummyn † part of a Quart ¹ all arrable with Some Craggy ground among † pt wast containing	004000	018000	012000	Richard Martin # ffran. ffoster } q^r Prot. Donnogh Kelly		
14	Robert Martin	Killcummyn & pt of a Qur all arrable and Shrubby pasture intermixt & pt wast containing	003000	012000	010000	Sr George Bingham ∠ Donnogh Kelly ∠		•
23	Daniell Mc Murragh o Fla- hartye	Killcummyn & pts of a Qur Arrable and pasture cont		012000	014000	Donnogh Kelly ∠ Sr George Bingham ∠		
				014000				
4		Gleab Land Arrable		006000	006000	Gleab Land		
241/2		A Bogg abutting on the Lands of Portcarry 3 Car Killtullaghane 4 of a Car Killcumin 1 pt of a Cartron Knockbanemore 4 of a Car and the Lands of Corre 3 Cartrons 1/20 th pt of the Said Bog profitable containing	145000	008000	008000	Sr George Bingham 4		
26	Thomas Linch	Corre 2 Cart and 1 pt of a Cartron		031000	1			p. 90
		arrable and pasture ∫ 4 Ilands in Loghcurrip containing		018000				
				049000	0490,.00	Donnogh Kelly 4		
25	Murragh Mc Bryan o Fla- harty	Corre } pts of a Car all arrable and pasture containing		012000	} 005000	Donnogh Kelly ∠ Sr George Bingham ∠		
30	Murragh Mc Bryan o Fla- harty and Fran Foster	Cregg I Quartr 3½ Cartrons where- of belongeth to Murragh Mc			055000	Donnogh Kelly ∠		
		Bryan o Flaharty and the other & Cartron to Francis ffoster all Arrable & pasture cont		073000	009000	Richard Martin & ffra. ffoster Pro.		
29	E. Clanrickard	Carhuntobber I Qur all arrable and pasture containing		026000	} 0260,.00	Earle Clanrickard I qr Wo		
28 A B	Idem	Foagh I Qur of Arrable and pasture containing A peece of Heath and Bog I/Ioth pt pro. cont	012,.0,.00	044000	046000	Earle Clanrickard 1 qr W°		
С		Another peece of Heath 1 pt	004000	046000	-			
27	Robert Martin	Coorgarragh 3 pts of a Quartr all arrable and pasture containing		033000	\ \ \ \ \ \ \ \ \ \ \ \ \ \ \ \ \ \ \	Donnogh Kelly∠ Sr George Bingham∠		X.
40	Idem	Eaghterard 3 Cartrons arrable		019000)			
40 A B		and pasture containing Heath } pt profit. containing	005000	002000	021000	Donnogh Kelly∠		
				021000				
39	Murragh Reagh o ffealan	Carhumannagh 3 Car 2 1 whereof			1)			p. 91
39 A	and Dan ¹¹ o Flahartye Me Murragh	belongeth to Murragh Reagh o Flahartye & the other ½ Cartron to Dan ¹¹ o Flahartye		018000	019000	Donnogh Kelly∠		£. 9.
		Mc Murragh arrable & pasture cont			0020,.00	Sr George Bingham∠		
В		Heath } pt profit cont	010000	003000				
		P. Committee of the com		021000				

Co. Galway: Part of Killcumyn Parish: Muckullin Barony

No. of Refer- ence in ye Alpha- bett	Proprietors Names Anno: 1641	Denominations	Number of Acres unpro- ffitable	Numbr. of Acres pro- fittable	No. of profittable Acres disposed of on ye Acts	To whom soe disposed wth their Title whether by Decree, Certificate or Patent, References to ye Record thereof	No. of ye Book or Roll & of ye Page or Skin	No. of ye pfittable Acres remaining undisposed
38 A		Oaghterard 3 Car 1½ whereof belongeth to Robert Martin and Hugh boy M° Redmund M° Donnogh ½ pts of a Cartron belongeth to Robert Martin and Moyler Mc Donnogh y° rest of y° 3 Car being ¾ of a Car doth belong to Bryan o Flahartye Owen M° Connor M° Donnogh Edmund M° Hugh Rory M° Teige Daniell M° Rory o Flahartye Murragh o Flahartye M° Bryan and Divers others of Arrable and pasture containing Heathy pasture ½ pt profitable	023000		044000	Donnogh Kelly∠ Sr George Bingham∠		
	cont		045000					
35½		A peece of Arrable and pasture in Common to the Qur of Cleare containing		004000	004000	Richard Martin ≠		
35	Murragh Mc Bryan o Fla-	Clare } pt of a Qur arrable & \		011000)			p.
27	Rory Mc Dermod ½ & ye	pasture cont ∫ Clare $\frac{1}{8}$ pt of ye Said Quartr		014000	034000	Donnogh Kelly∠ Rich ⁴ Martin ≄		
37 37	other ½ to Dermod o Connor Murragh M° Rory o Fla-	arrable and pasture cont. Clare ye other ½ pt of a Qur afore-		014000	}	Rich Martin 4		
	hartye			039000				
31 A B	Earle of Clanrickard	Canrowre I qur of arrable & pasture cont Arrable & Heath intermixt & pt wast cont Mountain I/IO pt profit	003000	026000	054000	Earle Clanrickard 1 qr W°		
13		A Bogg belonging to the 3 Quarters of Maghery the Qur of Canroure the Qur of Cregg the \$ pts of Killcumonin belonging to Daniell o Flahartye the \$ pt of Killcumin belonging to Robert Martin and the Quar of Gortreagh the 1/25 pt of the Said Bog pro containing	270000	012000	012000	Richard Martin &		
66 A B	Earle of Clanrick	Glangoule Owen I Qur Arrable and pasture cont Heathy and Moorish pasture † pt pro. cont	138000	011.,000	039000	Earle Clanrickard 1 qr Wo		
68 A B C	Idem	Glaungoullearagh 1 qr arrable & pasture cont Wood ½ profitable cont Two peeces of mountain 1/12 pt profitable cont	016000 161000	020000 017000 014000	051000	Earle Clanrickard I qr Wo		

Co. Galway: Part of Killeumyn Parish: Muckullin Barony

MOYCULLEN BARONY

No. of Refer- ence in ye Alpha- bett	Proprietors Names Anno: 1641	Denominations	Number of Acres unpro- fitable	Numbr. of Acres pro- flittable	No. of profittable Acres disposed of on ye Acts	To whom see disposed wth their Title whether by Decree, Certificate or Patent, References to ye Record thereof	No. of ye Book or Roll & of ye Page or Skin	No. of ye pfittable Acres remaining undisposed
67	Daniell M ^c Murragh o Fla- hartye John M ^c Donnogh Dan ⁱⁱ M ^c Rory o Fla- hartye M ^c Shoyragh Robert Martin	Littercrew % pts of a Qur being arrable and woody ground ½ whereof doth belong to Knockbanebegg & Knockbanemore and the other ½ Qur to the Qur of Killcumin ½ profitable	017000	017000	017000	Richard Martin \$\pm\$		p. 93
72 A B	Murragh M° Bryan o Fla- hartye and Bryan o Fla- harty	Dirriglinny I Qu ^z 8/9 pts whereof belongs to Murragh M° Bryan o Flaharty and the rest to Bryan o Flaharty Arrable and pasture cont Mountain I/Ioth pt profit containing	360000	006000	023000	Walter Blake ≠ Richard Martin ≠		
73		A peece of Mountain in controversy between the Quart [*] of Dirriglinny and another mountain belonging to divers Lands 1/10 pt profit	044000	005000	}	Richard Martin ≠		
73½	Murragh Me Bryan o Fla- hartye	Gortnecassagh i Cartron of the Qur of Leame arrable and pasture containing	a	007200	} 007200	Richard Martin≠		
74 A B	Thom Linch	Leatry I Cartron of the Qur of Leame arrable & pasture cont \ Wood and Woody ground \frac{1}{2} \ \ profitable \tag{2}	015000	008000	023000	Richard Martin ≠		
	Murrogh M° Rory o Fla- harty and Thom Linch	Mountain belonging to the 2 Cart of Gortnecassagh & Leatry 1/20th pt profitable	893,.000	047000	} 047000			
71	Bryan o Flaharty and Rory M° Moyny o Flaharty	The other half Qur of Leame (viz) the Car of Batlick and the Cartron of Gortnerahew one half the Said ½ Qur belonging to Bryan of o Flaharty and the other half to Rory Mc Moyny o Flaharty being all Mountain 1/20th pt profitable cont	1742000	078000	078000	Richard Martin ≠		p. 94
80		A parcell of Land called Knocka- preeghane in Common to the Qur of Leame all Boggy Moun- tain 1/25 th pt profitable con- taining	528000	022000	022000	John Eyres ∠).
75	Murragh Oge o ffealan	A parcell of Land called Shanna- vane all Mountain 1/20th pt pro containing	385000	020000	} 0200.,00	Roger Jones L		
81	Earle of Clanrick ^d	Ardirryneglearragh 1 Cartron belonging to the 3 Car. of Gortreagh all mountain 1/20 th part profitable containing	792000	042000	} 042000	Earle Clanrickard r Car Wo		
83 A	Rory Oge Me Rory o ffla- harty	The half Qur of Owrid containing the three Car of Monnan and the Car of Dirryhanck of arrable in three Severall peeces		011.,0,,00	059000	John Eyres ∠		
A B C		A Spott of wood 1 pro cont Mountain 1/20th pt prof	002000 862000	003000				
	Ti di			059000				

Co. Galway: Part of Killeumyn Parish: Muckullin Barony

No. of Refer- ence in ye Alpha- bett	Proprietors Names Anno: 1641	Denominations .	Number of Acres unpro- flitable	Numbr. of Acres pro- fittable	No. of profittable Acres disposed of on ye Acts	To whom soe disposed wth their Title whether by Decree, Certificate or Patent, References to ye Record thereof	No. of ye Book or Roll & of ye Page or Skin	No. of ye pfittable Acres remaining undisposed
811		A peece of mountain in controversy between the aforesd ½ Qur of Owrid and the ½ Qur of Bunknock 1/20 pt pro cont	028000	002000	002000	Richard Martin≠		
881	Daniell M ^c Murragh o Fla- harty	Dirrudda I Car of the Qur of Owrid arrable in two peeces marked with No (64) Two parcells of wood marked with the No of 641 pt wast	006000	004000	0120.,00	John Eyres 4		p. 95
89	Rory M ^o Moyny o filaharty and Bryan o Flaharty	Cangarraffe r Cartron of the Qur of Owridd of arrable and pasture cont		040000	} 040000	Richard Martin ≠		
88	Daniell M ^c Murragh o ffla- harty Rory M ^c Murragh O Flaharty & Bryan o Flaharty	The Mountain belonging to the Said two Car of Darrada and Cangarraffe which are marked with the No of 64 and 65 1/20th pt profitable	945000	045000	020000	Richard Martin ♯ John Eyres ♯		
82 A B C D	Ea, of Clanrickard	Bunknocke ½ Qur of Arrable and pasture containing Mountain and Boggy ground 1/25th pt pro. cont High Rocky Mountain 1/40th profitable A peece of Mountain in controversy with the Qur of Teernekilly in the Parish of Rosse	1557000 746000	006300 064100 019000	106200	Earle of Clanrickard ½ qr W°	780	
64	Owen M°Donnell	Dirryherribett & a Cart on arrable		1062.,00]	John Hawes∠		
	Owen Mc Donnoli	and woody ground \$\\\\\\\\\\\\\\\\\\\\\\\\\\\\\\\\\\\\	003000	012000	} 012000	Sam. Bull & Roger Jones 4		p. 96
62	Ear. of Clanrickard	Carranmore ½ a qur arrable & woody ground ½ pt wast containing	015.,0,,00	031000	} 031000	Earle Clanrickard ½ qr W°		
61		A piece of Arrable and woody ground in controversy between Carranmore and Shannavaghee 1 pt wast cont	005000	009000	009000	Richard Martin ≠		
60	Owen Mc Rory Mc Donnogh & Hugh Oge Mc Rory Mc Donogh and others	Shannavagha ½ Cartron arrable and woody ground intermixt containing		054000	} 054000	Andrew Blake ≠		
	Earle of Clanrickard	Keiledragoule I Cartron Arrable & woody pasture intermixt \(\frac{1}{4} \) pt wast containing	024000	072000	} 072000	Earle Clanrickard ½ qr W°		
58	Idem	Curragduffe i qur arrable and woody ground intermixt 1/4 pt wast containing	015000	046000	} 046000	Earle Clanrickard r qr W°		
57 A B	Bryan o Flaharty	Curragduffe r qur of arrable and woody pasture intermixt \(\frac{1}{3} \) pt wast containing Heath and Moorish pasture \(\frac{1}{4} \) pt	022200	045200	045200	Andrew Blake ≠ Walter Blake ∠		
c	7, 1	pro. cont	0441101100	037000	002000	Richard Martin #		
	2			094200				

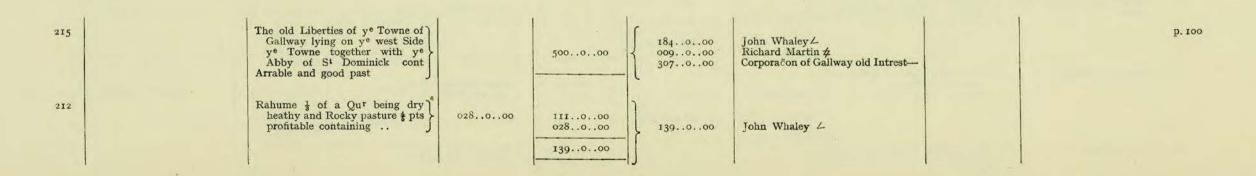
Co. Galway: Part of Killeumyn Parish: Muckullin Barony

				1 1		1	1	
No. of Refer- ence in ye Alpha- bett	Proprietors Names Anno: 1641	Denominations	Number of Acres unpro- ffitable	Numbr. of Acres pro- fittable	No. of profittable Acres disposed of on ye Acts	To whom soe disposed wth their Title whether by Decree, Certificate or Patent, References to ye Record thereof	No. of ye Book or Roll & of ye Page or Skin	No. of ye pfittable Acres remaining undisposed
56 A B	Ear. of Clanrick ⁴	Gortneshinnane i Car arrable and pasture cont	005.,000	032000	034000	Earle Clanrickard 1 Car Wo		
55	Bryan M ^o Donnogh	Keilenehallounagh & pt of a Qur Heathy pasture with Some	014000	015000	} 015000	Walter Blake ≠		p. 9
54	Owen Mc Daniell	Spotts of arrable ½ prof cont Harravane I qur of arrable and } pasture containing . Heathy and Moorish pasture with }		012000	099000	Walter Blake ≠		
В	**	Some arrable % pro cont	045000	089000	002000	Richard Martin ∠		
51 A B C	Ea. of Clanrick ^d	Rennerron ½ a qur arrable & } pasture cont	012000	025000				
		Marked with ye Same No of (79) being arrable & heath among ½ profit cont	008.,0,.00	039000	039000	Earle Clanrickard ½ qr Wº		
51		A piece of ground in controversy between Rennerran & Annagh of arrable and pasture		005000	006000	Richard Martin 4		
В		A bog r/roth pt profitable	012000	001,.0,.00	-			
52	Teige o fflaharty ½ and Murragh M° Donnogh the other half	Killnehallounagh als Coolenecarty † pt of a Quart arrable and pasture cont		019000	} 004000	Richard Martin≠ Sam. Bull & Roger Jones ∠		
50	Feogh Mc Donogh	Annagh & pt of ye Qur of Killne- hallounagh arrable and pasture containing		019000	} 019000	Richard Martin ≠		
49	Daniell o Flaharty	Drumynyfyny i Cartron arrable and pasture cont		023.,0.,00	{ 013.,000 010000	Roger Jones ∠ Richard Martin ≠		
53	Murragh Mc Bryan o Fla- harty ½ and John Oge Mc Edmd Mc Donnogh the other	Drumanyglogh I Cartron of arrable and pasture 2 parcells Heath and Moorish pasture ‡ pt pro. cont	020000	025000	006000	Maw. Thompson ∠ Richard Martin ≠		p.
48	Murragh Mc Bryan o Fla- harty	Dounlaban r Qur of arrable and pasture in two parcells cont Heath ‡ pt pro. cont	014000	050000	050000	Walter Blake ∠ Richard Martin ≄		
47	Murragh o Flaharty	Drumandare 1 Qu ¹ of Arrable and }		054000]			
		pasture containing } Heath ith pt pro. cont	022000	005000	060000	ffran. Mathewes 女 人 Richard Martin 女		
46	Francis Blake	Kill ½ a Qur course arrable and pasture ¼th pt wast containing	009000	026000	{ 026000 016000	ffran. Mathewes 4 Steephen Deane 4		

Co. Galway : Part of Killeumyn Parish : Muckullin Barony

No. of Reference in ye Alpha bett	Proprietors Names Anno: 1641	Denominations	Number of Acres unpro- fitable	Numbr. of Acres pro- fittable	No. of profittable Acres disposed of on ye Acts	To whom soe disposed wth their Title whether by Decree, Certificate or Patent, References to ye Record thereof	No. of ye Book or Roll & of ye Page or Skin	No. of ye pfittable Acres remaining undisposed
	Idem	Shannavallycormuck I qur course arrable and pasture 1th pt wast cont	0170,.00	050000	} 050000	firan. Mathewes ∠		Ne.
44	Idem	Knocknegrough and Cappagarr- affe r Qur course arrable & pasture 1 pt wast cont	021000	063000	061000	ffran. Mathewes ∠ Richard Martin ≰		
43 A B C D	Idem	Annagh & Gortdrishagh I Qur of course arrable & pasture 1 pt wast cont. Woody pasture 1 pt wast containing. A peece of Heath I/Ioth pt profitable A peece of Wast Bogg	015000 003000 006000 003200	045000 006000 001000	052000	ffran. Mathewes ∠		
42	Francis Blake	Drumnekille ½ a Qur of arrable and pasture containing A peece of Heath & Bog I/Ioth pt pro. cont A peece of Course arrable & pasture ⅓ pt wast cont A Little Iland in Loughcurrip arrable and pasture cont	017000	025000 002000 013000 004000	044000	ffran. Mathewes 4		p. 9
41	Robert Martin ,.	Dirrymeele \$\frac{1}{3}\$th pt of a Qur of Arrable & lying in three Severall parcells containing		005000	} 002000	Richard Martin & Donnogh Kelly &		
65		Mountain belonging to Severall Lands marked with 68, 69, 70, 72, 73, 74, 75, 76, 77, 79, 80, 81, 82, 83, 84, 85, 86, 87, 88, 89, 90, 91, 42, 43, 44, 46, 47, 48 and 53 whereof 1/15th pt profit containing	5759000	411000	165000 162000 084000	Richard Martin # Earle Clanrickard		
		Derrynicriry A parcell		002,.0,.00	} 002000	Richard Martin #		

Co. Galway : Rahon Parish : Muckullin Barony



Co. Galway : Rahon Parish : Muckullin Barony

No. of Reference in ye Alpha- bett	Proprietors Names Anno: 1641	Denominations	Number of Acres unpro- ffitable	Numbr. of Acres pro- fittable	No. of profittable Acres disposed of on ye Acts	To whom soe disposed wth their Title whether by Decree, Certificate or Patent, References to ye Record thereof	No. of ye Book or Roll & of ye Page or Skin	No. of ye pfittable Acres remaining undisposed
213 A B C D	Dominick Linch fitz Jeffrey	Rahume 2 pts of a Qur containing arrable and pasture Dry heath and Rocky pasture 2 th pt profitable A parcell of Turfe Bog 1/10th pt profit cont A Small parcell of Gleab with a Church wall cont Turffe Bogg wast cont	068000	059000 018000 010000 001000	088000	John Whaley ∠		
214 A B	Stephen More Linch	Letragh \$\frac{1}{4}^{th}\$ of a Quartr Arrable and pasture intermixt Cont A parcell of Dry heath \$\frac{1}{4}\$ pt profitable cont A Controversy betwixt Dominick Linch and Stephen Linch of Heathy pasture arrable cont	033000	047000 039000 005300	901300	John Whaley∠		
216	Dominick Linch fitz Jeffrey	Letragh ½ a Qur of hazell and Rocky heathy pasture with divers parcells of arrable intermixt cont Dry heathy pasture ½ pt profitable	028000	093000	127000	John Whaley ∠		
217	John Linch	Dingan ½ pt of the Qur of Letragh being all arrable and good pasture & meadow the pasture being hasell and Shrubby cont Dry heath with Some Turffe ½ pt prof cont		107000	1460,.00	John Whaley ∠		р. тот
218 A B	Dominick Linch fitz Jeffrey	Ballagh I Quartr Shrubby hasell wood arrable and pasture Cont A parcell of Low Bogg by yo River for Meadow & pt profit containing	030000	127000 015000 007000 149000	149000	Dominick Martin ≄		γ.
219 B C	Hugh o Flaharty's Heires	Killine ½ a Qur Rocky Shrubby wood and arrable cont A parcell of Low Bog fitt for Meadow ½ pt profitable containing A Small parcell of Meadow containing	015000	084000	094000	Dominick Martin ≠ Walter Blake ≠		

Co. Galway : Rahon Parish : Muckullin Barony

No. of Reference in ye Alpha- bett	Proprietors Names Anno: 1641	Denominations	Number of Acres unpro- fitable	Numbr. of Acres pro- fittable	No. of profittable Acres disposed of on ye Acts	To whom see disposed wth their Title whether by Decree, Certificate or Patent, References to ye Record thereof	No. of ye Book or Roll & of ye Page or Skin	No. of ye pfittable Acres remaining undisposed	
205	George Linch	Attieshoan I qur of Rocky Shrubby pasture and arrable		058200]				
В		A parcell of Dry pasture the pt	014000	002200					
		A parcell of Heath claimed by Drun kth pt profitable cont	007000	001000					
С	(4)	A Controversy with Sersey being Dry heath and Shrubby pasture	004000	002000					
D	}	Bog little bett ^r then wast in	014000	000000		Asses Cath of an and most Cida			
E		Controversy wth Sersey Cont More a wast Bog pt whereof belongeth to Boylestrean in all	116000			Acres Sett of on ye next Side			p. 10
F		containing			023000	Dominick Martin #			
		of meadow and Low pasture lying by the River belonging to Attyshoan cont		023300	073000	Julian Martin ≠			
		Accession cont J		087300					
206	Peter French	Boylastroan ½ a Car of Dry heath and Turffe ¼th pt prof con-	054 0 00	007 1 00	011000	Dominick Martin ≠			
A.E		taining S Rocky and Shrubby pasture with	054000	007300	027000	Walter Blake \$\pm\$ Richard Martin \$\pm\$			
		Some arrable containing		039300	000300	Plus			
209	William Martin's heires	Gortatleave 3 Car of dry heathy			(
x		Mountain with Some Turff ith pt profitable containing Rocky and heathy past with Some	252000	036000	090000	Dominick Martin ≠ Richard Martin ≠			
27		Shrubs and Arrable containing	2.	098000	001000	Plus			
210	Sr Dominick Brown Domini	Alencloone a parcell of Mountain							
210	Linch ffitz Jeffrey et alis	in Comon web of old penny Rent doth come 17s 11d 1/10th pt wherof pasturable cont	192000	021000	021000	John Whaley 4			
		Which Said peell of Mountain is divided after this Man* (viz) Sr. Dominick Browne 4s 2d Dom Linch fitz Jeffrey 3s 3d Edmund Hallaran 4s 5d Oliv* Martin . 1s 6d Hugh Hallaran . 5s 6d	Đ.						
211	Sr Dominick Browne	Knocknecarragh r Qur Arrable Rocky and Heathy pasture	*	411000	195130	John Whaley ∠			p. 10
A		Heathy mountain 1/10th pt profit-	311200	044200	105024	Dominick Browne 4			
В		able containing A Little pasturable Iland containing		460100	009000	Richard Martin # John Whaley #			
		The aforesaid Qur of Knockne- carragh of old penny Rent £4:3:4 £ s. d. To Sr Dominick Browne I 5 o To Dom. Linch fitz Jeffrey o 3 To Edmund Hallaran I 3 9 To Nicholas Linch o Io Io		400.000					

Co. Galway : Rahon Parish : Muckullin Barony

No. of Refer- ence in ye Alpha- bett	Proprietors Names Anno: 1641	Denominations	Number of Acres unpro- ffitable	Numbr. of Acres pro- fittable	No. of profittable Acres disposed of on ye Acts	To whom soe disposed wth their Title whether by Decree, Certificate or Patent, References to ye Record thereof	No. of ye Book or Roll & of ye Page or Skin	No. of ye pfittable Acres remaniing undisposed
198 A B	Sr Dominick Browne et al	Knockinecarragh I qur Arrable & pasture intermixt wth Rocks and heath containing Heathy Mountain I/Ioth pt pasturable cont	988000	375000	485000	Nicholas Lynch ≄		
				485000				1
		The aforesaid Qur of Knockine carragh of old penny Rent (viz)						
		To Sr Dominick Browne i i 8 To Edmund Halloran 0 6 3 To Dominick Linch itz Jeffrey To Nicholas More I i 5 0 Linch						
197	Sr Dominick Browne Ed- mund Halloran	Foremoyle i qur very Rocky heathy with Some patches of	056000	113000				
A	Dominick Linch fitz Jeffrey	arrable 3 pts profitable cont Heathy Mountain 1/10 th pt profitable cont able cont	145000	016000		Acres Sett of on ye next Side		p. 104
В	Donogh Mc Rory	Heathy Mountain in controversy wth Knocknegreen 1/10th pt	020000	002000	146000	Nicholas Lynch ≠		
		past containing)		131000		11		
		The aforesaid Quartr of old penny Rent £2 is 8d						
		Sr Dominick Browne Edmund Halloran Dominick Linch fitz Jeffrey Donnagh Mo Rory S s d 1 2 11 0 5 7 6 7						
196	Nicholas More Linch	Knocknegreen ½ Qur Rocky pas- ture ¾ pts profitable cont	022000	044000	1			
A		Heathy Mountain 1/10th pt profit cont	073000	008000	020000	Andrew Blake #		€
				052000				
[195]	Sr Dominick Brown 5/6 pts Dominick Linch 5/6 pts Nicholas Linch & pt	Knocknabrock ½ a Qur very Rocky pasture with Som Arrable digged with Spades ¾ pts profitable cont	020000	041000	042000	Andrew Blake ≠ Richard Martin ≠		1
		Heathy Mountain 1/10th pt pastur-	024000	002300	000300	Plus		
			-	043300	J			
194	Sr. Dominick Brown 1ª 6	Coshmemore ½ a Qur very rocky Land wth Some peells of Arrable digged with Spades ¾ pts pro	024300	049100				
A	{	containing Heath to yo Same belonging 1/10th pt pasturable cont	021000	002000	003000	Acres Sett of on yo next Side Richard Martin #		
В		Heath and Rocks in controversy with Shanvoffolahartye 1th pt profitable containing	007000	002100	050000	Andrew Blake #		p. 105
		promote containing		053200				

Co. Galway: Rahon Parish: Muckullin Barony

Reference in ye Alpha- bett	Proprietors Names Anno: 1641	Denominations	Number of Acres unpro- ffitable	Numbr. of Acres pro- fittable	No. of profittable Acres disposed of on ye Acts	To whom soe disposed wth their Title whether by Decree, Certificate or Patent, References to ye Record thereof	No. of ye Book or Roll & of ye Page or Skin	No. of ye pfittable Acres remaining undisposed
193 : A B C	Murrogh Flaharty	Shanvofflarte I Qur Rocky heath with Some Rocky Arrable 3 pts profitable cont A parcell of heath and Turffe Bog I/12th pt pro cont Heathy pasture I/10th pt pro Mountain in Comon wth Sersey	047000 042000 017000 026000	095000 004000 002000 002000	103000	Andrew Blake ≠		
190	Sr Dominick Browne	Derrologhan 1 Sersey ½ a Qur Rocky pasture and arrable ¾ pts pro cont Heathy Mountain 1/10th pt pasturable	028000	058000	0020,.00	Dominick Browne # Andrew Blake #		
or A	Sr. Dominick Browne et als	Derre I qu ^I of Rocky and Shrubby wood wth Some odd patches of Arrable & pts pro cont Heathy Mountain I/Ioth pt pasturable cont	021300	043100	014000 044000 001000	Dominick Browne ≠ Andrew Blake ≠ Richard Martin ≠ Earle Clanrickard i Car W°		
	Į.	The afores Qurs is divided (viz) To Sr Dominick Browne & pts To Dom. Linch fitz Jeffrey & pt To Patrick Linch & pt To La Clanrickard & pt		059.11.00				
	L ^d Clanrickard	and Rocky Mountain 1/10th whereof is pasturable containing Gortnehelle 1 Car all Bog and heathy Mountain with about 10	444000	049000	049000	Earle Clanrickard 1 Car W° Richard Martin #	10	p.
08 Æ	L ^d of Clanrickard	acres of Arrable the rest 1/10 th pt profitable containing Corboulle 1 Cartron of heathy Mountain 1 of pt profitable cont Dry heathy hills of pasture wth Some patches of Arrable 2 pts pasturable cont	003000	070000	062000	John Morgan ∠ Earle Clanrickard 1 Car W ^o		
A B C d	Hugh Flahartye's Heires	Corculline 6 Cartrons of heath. Mountain 1/10th pt pasturable Small pcell of Arrable & past Arrable & Some heathy past Wast Bog containing a little Shrubby his of past Heathy pasture 1/10 pt profitable being controversy wth Cludagh th pt pasturable cont	018000	091000 006000 105000 006000	130000	Donnogh Kelly ∠ Richard Martin ‡ Andrew Blake ‡		*
02 A B	Rober Martin	Killagola 3 Car of heathy Mountain 1/10 th pt pasturable cont Arrable & heathy pasture w th a little Mill cont A parcell of heath 1/10 th pt past in controversy w th Killbrolahan cont	203000	022000	146000	Edmund Martin ≠ Richard Martin ≠		

¹ See p. 82.

Co. Galway : Muckullin Parish : Muckullin Barony

No. of Reference in ye Alpha- bett	Proprietors Names Anno: 1641	Denominations	Number of Acres unpro- ffitable	Numbr. of Acres pro- fittable	No. of profittable Acres disposed of on ye Acts	To whom see disposed wth their Title whether by Decree, Certificate or Patent, References to ye Record thereof	No, of ye Book or Roll & of ye Page or Skin	No. of ye pfittable Acres remaining undisposed
207 A B C	Murrogh Flaharty	Drumm I Cart of heathy Mountain I/Io pt profitable cont Arrable and Shrubby pasture wth Some heath containing A parcell of dry heathy pasture cont A parcell of dry heathy pasture in controversy wth Craghadooe I/Ioth pt profitable containing	015000	021000 048000 033000 002000	094000	Walter Blake ≠		p. 107
204 A B C D	Murragh M ^c Henry ½ and James Reagh Darcey ½	Sersey I Cartron of heathy pasture and Arrable \$\frac{1}{2}t^h\$ wast A parcell of Dry Heath \$\frac{1}{2}t^h\$ profitable Wast Bogg containing A parcell of Heath in controversy wth Drum \$\frac{1}{2}t^h\$ pt profitable A Small parcell of Arrable in controversy with Drum containing	007000 010000 048000 004000	051000 002000 001000 002000	056000	Walter Blake ≠		
20 3 A B	Peter French	Creaghdooe ½ a Quartr of heathy Mountain 1/10th pt profitable con! Arrable with Some heathy pasture intermixt cont Wast Bog cont	049000	005000	089000	Donnogh Kelly ∠		
150 A B C	Lord Clanrickard	Cliddagh r qur of Clonduffe Arrable and pasture with Some heath cont A parcell of heathy Mountain \(\frac{1}{2}\)th part pasturable cont Heath and Bog r/roth pt pasturable cont A parcell of Rocky heathy pasture \(\frac{1}{2}\) pt profitable cont	051000 040000 020000	063000 007000 004000 008000	0870.,00	Earle Clanrickard 1 q ¹ W ⁰	"	p. 108
149 A B C	Idem	Clonduffe 2 Qurs of Arrable and Stony pasture cont } Rocks and Shrubbs \(\frac{1}{2}\) th pt profitable } Turffe Bog wast cont Annagh 2 parcells of Shrubbs and Stony wood \(\frac{1}{2}\) th pt pro cont }	058.:000 219.:0,.00 020.:000	171000 020000 006000	197000	Earle Clanrickard 2 qrs Wo		
149½	Abby Land	Ilanabraher an Iland att the Mouth of the Lough being all reasonable good Meadow belonging to the Abby of St ffrancis containing	o).	013200	014000	Thomas ffrench \$\pm\$	D == 140	
144	Peter Darcey 3 Dominick Linch fitz John 1	Carrymore a parcell of Rocky wood and Some arrable belonging to the Qu ¹ of Gortboy ½ pt wast containing	005000	016000	016000	Thomas ffrench ≠		

Co. Galway : Muckullin Parish : Muckullin Barony

No. of Refer- ence in ye Alpha- bett	Proprietors Names Anno: 1641	Denominations	Number of Acres unpro- ffitable	Numbr. of Acres pro- fittable	No. of profittable Acres disposed of on ye Acts	To whom soe disposed wth their Title whether by Decree, Certificate or Patent, References to ye Record thereof	No. of ye Book or Roll & of ye Page or Skin	No. of ye pfittable Acres remaning undisposed
143	Dominick Linch fitz John	Correbeg A parcell of Rocks wood and Some Arrable belonging to ye Qur of Tullekeanbeg 1 pt wast containing This foresaid parcell of Correbeg is divided	007000	0220.,00	022000	Thomas ffrench ≠		p. 109
		Oviz) Dominick Linch fitz John hth pt Dermot o Flaharty h pt Owen Mo Rory h pt Rory Mo Lice 1/18th pt Peter Darcey 12/27 pts				7		
142	Murtagh M° Bryan o Fla- hartye ½ Shane M° Teige o Flahartye ½ Peter Darcey hath but ½ y° Bog and ½ y° Small Iland	Portdarragh I Quart of Rocky hasell Shrubs and arrable ½ pt wast containing Wast Bog cont Little Iland in Lough to Peter Darcey ½ the Iland and ½ the Bog	053000	002000	177000	Thomas ffrench ≯		
145	Rory M° Dermot ½ Dermot M° Owen Flahartye ½	Killclogan ½ a Qur of Rocky Shrubs and Arrable ½ pt wast containing	023000	115000	{	Thomas ffrench & George ffrench &		
146 A B	Hugh Flahartye's Heires	Towre Mc Kean ½ a Qur Rocky wood and Some Arrable ½ pt wast containing. A controversy being Rocky Shrubby wood ½ pt wast with Gortboy containing A Small parcels of Common cont	033000	099000	107000	Thomas ffrench ≠ George ffrench ≠		
147	Dominick Linch fitz John the Peter Darcey this	Gortboy I qur of Rocky wood wth Some patches of Arrable the pt wast cont Wast Bogg cont	042000	129000	129000	Thomas ffrench ≠	,	p. 110
141	Dominick Linch et als	Tullytreanbeg I Qur arrable & good pasture with Some Shrubbs cont Turffe Bog cont Divided (viz)	008.,000	169000	1690,.00	Thomas ffrench ≠		
		Dominick Linch fitz John † pt Owen McRory † pt Dermot o Shaghnessye † pt Peter Darcey 1/9 th pt Peter Darcey 1/24 th pt	2					
		Peter Darcey 1/12 pt Rory Mc Lissagh 1/18 pt Rory Mc Dermot 1/24th pt						

Co. Galway : Muckullin Parish : Muckullin Barony

No. of Refer- ence in ye Alpha- bett	Proprietors Names Anno: 1641	Denominations	Number of Acres unpro- ffitable	Numbr. of Acres pro- fittable	No. of profittable Acres disposed of on ye Acts	To whom soe disposed wth their Title whether by Decree, Certificate or Patent, References to ye Record thereof	No. of ye Book or Roll & of ye Page or Skin	No. of ye pfittable Acres remaining undisposed
148	Hugh o Flahartye's heires	Muckulline 3 Qurs of Arrable & good pasture & meadow &c		538000	}			
A		A Small parcell of Gleab containing		001.,1,.00				*
b c d		wast Mosse Land & Bog Another pcell of Turffe Bog Another parcell of Turffe Bog	388000 047000 007000					
e f	{	Another Small peell of Mosse Rocky wood of all Sorts & wast cont	002000	221300		Acres Set of on you next Side		
g H	· · · · · · · · · · · · · · · · · · ·	More wast Bog and Turffe cont A parcell of Rocky Arrable and	669000	011000	579000	Thomas ffrench #		p. 111
I K		Shrubby past cont S Rocky wood 1/3 pt profitable cont More wast Bog cont	023000	012000	423000	Issedorus Lynch #		
		more by Distribucons		998000				
171	Hugh Flahartye's heirs	Runnen alias Drummin 1 Car of))			
		Rocky wood and Arrable 2th pt wast containing	007000	023000	} 023,,000	Issedorus Lynch #		
170	Thom Linch Recorder	Killcalle 3 Car being very Rocky and Shrubby wood with Some patches of Arrable 1 pt wast	017000	052000	016000	Issedorus Lynch ≰		
		Containing	0040 00		036000	Thomas firench #		
169		Cappaghmore i Cartron of Rocky Arrable and Shrubb hazell		063000)			
		pasture and meadow cont A parcell of heathy Mountain 1/10 th pt profitable cont	012000	0010,,00	064000	Issedorus Lynch ≄		
				064000	J			
163	Thomas Linch	Killeane and Killbrolaghan 7	215000	030000)			
[?162] AE	Hugh o Flanartyes heires	with Some parcells of Arrable the pt profitable cont Dry heathy pasture & divers			> 093000	Acres Sett of on yo next Side Issedorus Lynch \$\nnu\$		p.112
		patches of Arrable 1 wast }	058000	177000	093000	Thomas firench # Richd Martin # Thomas ffrench #		
163	Richard Martin	Ballecorke ½ a Qur of Shrubby		207000) 020000	Thomas mencu 4		
		Stony pasture and arrable cont	228 2 22	062000	062000	Thomas ffrench ≠).
		Common	028000		J			
165	Lord of Clanrickard	Carronelestrane & Leaghleater 3 pts of a Qur of ye Town of Ballemallgorme heathy Mountain 1/10th pt pro Cont	537100	0600,.00				
A B		A Small parcell of Arrable cont Shrubb wood pasturable and		007000	052000	Issidorus Lynch #		
C		Arrable cont		004000	065000	Nicholas Bourke ‡ Earle Clanrickard ¾ qr W°		
		with Killbrolahon 1/10th pt profitable cont	007000	117000				
				227.107.00	3 30 0 00			

Co. Galway : Muckullin Parish : Muckullin Barony

-				1	1	1	1	
No. of Refer- ence in ye Alpha- bett	Proprietors Names Anno: 1641	Denominations	Number of Acres unpro- ffitable	Numbr. of Acres pro- fittable	No. of profittable Acres disposed of on ye Acts	To whom see disposed wth their Title whether by Decree, Certificate or Patent, References to ye Record thereof	No. of ye Book or Roll & of ye Page or Skin	No. of ye pfittable Acres remaining undisposed
61 A	Idem	Ogulla 3 Cartrons of heathy and Stony pasture & arrable cont Heathy pasture 1th pt profitable cont	048000	062000	069000	Earle Clanrickard 3 Car W°		
166 A B	Thomas Linch	Dromavohan A parcell of Mountain of yo Qur of Sleandaneny in pt pro cont Rocky heathy pasture with Some Arrable cont	083000	012000 080000 003200	093000	Issidorus Lynch ‡ Richard Martin ‡		
168 A B	Thom Linch	Gortnemony I Car of Arrable and Shrubby wood wth Some Rocks } to pt pro cont	055000 009200 014200	011000	012000	Issidorus Lynch ≠ Richard Martin ≠		p. 113
168 (sic) A b c d e f g	Edmund Halloran	Ohere 4 Qurs of arrable & good pasture wth Some Shrub wood cont A parcell of wast Bog cont A parcell of Arrable & past Another peell of past cont Another peell of Arrable cont A parcell of pasturable wood containing Another parcell of Arrable containing Heathy Mountain 1/16th pt profitable cont	028000	450000 016000 010000 051000 010000 060000	658000	Issidorus Lynch ≠ Richard Martin ≠ Thomas Lynch 4		
173	Dominick Linch and others	Sleaveaneny \$\frac{2}{6}\$th pts of y* Qur course heathy Mountain 1/12*th pt profit with about 30 acres Arrable in Severall patches cont Divided (viz) To Thomas o Donehe \$\frac{1}{6}\$th pt To Dominick Linch \$\frac{1}{2}\$Qur the other \$\frac{1}{6}\$th part to Edmund grench the other half of the aforesaid fifth part	1219,.000	140000	040000 099000 001.,000	Roger Jones & Anthony ffrench & Richard Martin &		
176 A B	Hugh Flahartye's Heires	Finishgline and Derrewoola 1th pt of the Quartr of Sleaveaneny being all heathy mountain about 4 acres Arrable 1th part profitable A parcell of Bog 1/20th pt profitable a parcell or hill of Arrable in the aforesaid Bog cont	083000	026100 004000 006000	028000	John Eyres∠ Richard Martin ‡		p. 114
167		A Controversy between Offere & Sleaveaneny being heathy Mountain \$14 pt profitable with about two Acres of Arrable containing	386000	055000	050000	John Eyres∠ Issidorus Lynch ≄		

Co. Galway : Muckullin Parish : Muckullin Barony

No. of Refer- ence 1 ye Alpha- bett	Proprietors Names Anno: 1641	Denominations	Number of Acres unpro- ffitable	Numbr. of Acres pro- fittable	No. of profittable Acres disposed of on ye Acts	To whom see disposed wth their Title whether by Decree, Certificate or Patent, References to ye Record thereof	No. of ye Book or Roll & of ye Page or Skin	No. of ye pfittable Acres remaining undisposed
164 A	Rickard Martin	Knockballanna a parcell of Mountain belonging to ye ½ Qur of Ballecorke r/roth pt pro cont A parcell of heathy Mountain challenged by Killagola r/roth pt pro cont	325000	0360,.00	042000	John Eyres ≄	-	
179	Hugh Flahartyes Heires	Laughill & Leatry Mountain of the Town Ballecorke and Ballemallgorme the profitable with about 16 acres of Arrable in all containing	673300	112100	\begin{cases} 034000 \\ 078000	Richard Martin ≠ Andrew Blake ≠		
181	John Linch	Derrecreagh and Shanfrohog Course Mountain belonging to the half Qur of Dyan in the parish of Rahan the profitable about 4 acres of Arrable cont	327100	050300	038000 012000	Walter Blake ≠ Richard Martin ≠		
180		Leatergunget I Cartron of the Qur of Cullragh all heathy Mountain 1/10 pt profit cont	459000	051000	} 0510.,00	John Eyres∠		p.115
1811	Sr Dominick Browne	Knockerasser a parcell of Mountain of the Cartron of Sersey tip pt pro cont	269200	038200	{ 030000 008000	John Eyres∠ Richard Martin≠		
182	Thom. Linch Recorder	A parcell of Mountain of the Qur of Leaghguirnah & pt profit cont	160000	027000	027000	Nicholas Bourke ≠		
178	Idem	Knockalough a parcell of Mountain of the Quarter of Sleaveaneny being part of Thom Linch his gth pt g pro containing	1343.,00	019100	003000	Richard Martin ≠ Anthony ffrench ≠		
177	Idem and Richard Martin	A Controversy between Knockalough & Knockderre Callope	092300	013100	003000	Richard Martin & Anthony firench #		
175	Richard Martin	Knockderre Callope a parcell of Mountain of the Qur of Ballacorke & pt pro cont	156200	022200	} 027000	Anthony ffrench ≠		
174	Murrogh Mc Henry	Poll a parcell of Mountain of the Cartron of Sersey 1/10th pt pro. cont	3260,.00	0360,.00	36000	Roger Jones∠		į.
184	Hugh filaharty's Heires	Shannagarran I Qur of ye Town of Muckulline being all Course heath & Boggy Mountain 1/16	1577000	105000	106000	Anthony ffrench \$\psi\$.		p. 116
A		pt pro. cont A skirt of pasturable wood containing		018000	017000	Nicholas Bourke ♯		
185 A	Richard Darcey Esq ^r ½ q ^r & Dominick Linch fitz Jeffrey ½ Qu ^r	Spidell 3 Qur of Dry Rocky heathy pasture with Arrable intermixed & pt wast containing Heathy Mountain & pt profitable	061.,2,.00 256.,0,.00	309200	171000	Oliver Martin ≠ Anthony ffrench ≠		

Co. Galway : Muckullin Parish : Muckullin Barony

No. of Refer- ence in ye Alpha- bett	Proprietors Names Anno: 1641	Denominations	Number of Acres unpro- ffitable	Numbr, of Acres pro- fittable	No, of profittable Acres disposed of on ye Acts	To whom soe disposed wth their Title whether by Decree, Certificate or Patent, References to ye Record thereof	No. of ye Book or Roll & of ye Page or Skin	No. of ye pfittable Acres remaining undisposed
186	Mullogh M° Henry ½ Owen M° Henry als James Darcey ½	Sersey r Cartron of heathy Mountain & pt profit cont Rocky heathy past with Some patches of Arrable cont	211000	030000	006000	Richard Martin & Roger fflaherty & Nicholas Bourke &		
188 A B	George Martin	Leaghgivenagh I Cartron and \$\frac{1}{3}\$ of a Car of heath & Turffe Mountain \$\frac{1}{3}\$ th pt pro containing Heathy and Rocky past with some patches of Arrable containing A Controversy with Sersey doth Challenge being heathy Mountain \$\frac{1}{3}\$ pt pro cont	081200	0210,.00 111000 011,.200 143200	007000	Richard Martin		
187 A	Murrogh o fflahartye	Calliagh 1 Car of Rocky past wth Some Arrable cont Heathy Boggy pasture wth about 2 acres of Arrable 1 pt profitable cont	033000	007000	003000	Roger fflaherty ≠ Richard Martin ≠		
190	Patrick French	Derreloughan ¹ r Qu ^r of heathy Mountain & pt profit containing Rocky pasture & Arrable	280000	040000	130000	Andrew Blake ≠		p. 117
189 A	Edward French	Leaghguienagh ½ a Qur Rocky heathy pasture with Some Arrable cont	099300	099000	003,.000	Roger ô fflaherty ≠ Richard Martin ≠		
183	Idem	Course Mountain belonging to Edward French his pt Leagh-guienagh 1/10 th pt profitable with about 10 acres of Arrable in Severall patches Containing A parcell of Bog & heath with a	263200	047200	011000	Richard Martin ≠ Nicholas Bourke ≠		
A		dry hill called Derredaienagh in ye Bog being r/ro pt profitable & in controversy with Shanagaran Cont	041000	004000	024000	Richard Martin #		

Co. Gallway: Part of Killannin Parish (being of the Ilands of Gormanna): Muckullin Barony


102	Lord Clanrickard	 Lawhill I Qur of heath & Some Rocky Mountain I/Ioth pt profit	594000	066,.000]				p. 118
Α		 of Rocky heathy pasture and Arrable diged } pt profit cont	084000	158.,0.,00		1580,.00	Earle Clanrickard 1 q* W°		

1 See also p. 76.

Co. Gallway: Part of Killannin Parish (being of the Ilands of Gormanna): Muckullin Barony

No. of Refer- ence in ye Alpha- bett	Proprietors Names Anno: 1641	Denominations	Number of Acres unpro- ffitable	Numbr. of Acres pro- fittable	No. of profittable Acres disposed of on ye Acts	To whom soe disposed wth their Title whether by Decree, Certificate or Patent, References to ye Record thereof	No. of ye Book or Roll & of ye Page or Skin	No. of ye pfittable Acres remaining undisposed
103		Torny I Qur of Course heathy Mountain with about 3 or 4 acres of Arrable diged cont about I/16 pt profitable	895000	064000	064000	Earle Clanrickard r qr W°		
99		Knockcaleoge I Qur of heath and Some Rocky Mountain 1/16 pt	300000	0200,.00	1			
A		The East Iland belonging to the Same being heath and furry	107000	012000				
В		pasture 1/10 th pt profitable cont The west Iland to the Same 1/10 th	031000	0030,.00	035000	Earle Clanrickard 1 qr Wo		
	- !	pt pro. cont }		035000				
101		Carrownekill I Qur of dry heathy Rocky Mountain with divers Small parcells of Arrable diged	612.,0,00	0872 00				
A		wth Spades 1th pt profitable A Rocky Hand called Handna-	016000	003.,1,.00				
В		honnow { pt pro cont another little Iland { pt profitable . more by Distribucon	005100	000.,3,.00	> 092000	Earle Clanrickard t q* W°		
				092000				
100	Ervan Flaharty	Rushmene Mullane I Car with a Little Mill upon it heath and some boggish Mountain with some Small parcells of Arrable containing about 5 acres I/16 pt profit cont	810000	059000	\[\begin{align*}	Steephen Lynch # Richard Martin #		р. 1
98	Idem	Leater & Mallan 2 Qurs of Rocky heathy Mountain with divers parcells of Arrable diged with Spades with a little Castle in reasonable repair and a new House with Stone walls the afores 2 Qurs is very Rocky and not above 1 pt profitable	328000	109000	110000	Steephen Lynch #		
A		A Rock heath Iland to the Same called Tourninish 1 pt pro	092000	031000	{ 030000 001000	Steephen Lynch # Richard Martin #		
В		Another heathy Hand to ye Same called Dennish wth Some patches of Arrable 1/2 pt pro	032000	011000	\ \ \ \ \ \ \ \ \ \ \ \ \ \ \ \ \ \ \	Steephen Lynch # Richard Martin #		
С		Another Small Hand called Inish arrable 1th pt pro	018000	006000	} 006000]			1
D		Another pcell called Knapagh heath & Rocks 1/4 pt pro	046000	015000	} 015000			
E		Two Small Hands called Tragh Hanbeg and Tragh Hanmore	006000	0020.,60	} 002000	Steephen Lynch #		
F		Another Hand called Can Coole-	008000	003000	} 003000			

¹ For other part of Killannin, see pp. 58 & 82.



Barony of Clare containing the parishes of

KILLERERAN ¹	• •		86
KILLMOYLAN		222	90
KILLOWER	**		93
KILLVEREY ²			94
KILLURSEY	• •		95
KILLKILLENY (KILKILVERY	7)	*.*	96
KILLKOONAGH			97
KILLEYRY (KILLEANY)	**		99
KILLNAMANAGH & DONAPA	TRICK		100
LACKAGH		2.5	102
CLARE			105
ANNAGHDOONE			108
COMMER	**		115
BELCARE TUAM (BELCLARE			117

¹ In modern baronies of Ballymoe, Clare, Dunmore and Tiaquin.

² See note on p. 94.

Co. Galway : Killereran' Parish : Clare Barony

No of Refer- ence in ye Alpha- bett	Proprietors Names Anno: 1641	Denominations	Number of Acres unpro- fitable	Numbr, of Acres pro- fittable	No. of profittable Acres disposed of on ye Acts	To whom soe disposed wth their Title whether by Decree, Certificate or Patent, References to ye Record thereof	No. of ye Book or Roll & of ye Page or Skiu	No. of ye pfittable Acres remaniing undisposed
A B C	Earle of Clanrickard	Cooledurragh i Quar belonging to ye Town of Ballenderge containing of arrable. Another peece of arrable containing. Course pasture 1 profitable. Wett & Boggy Pasture 1 profitable able containing.	020000	053000 010000 010000 007000	080000 {	Earle Clanrickard I q ^r W° Francis Davoake W		p. 12
A B D E	Earle Clanrickard	Crevagh I Quarter belonging to ye Towne of Ballenderge Arrable & Pasture wth many Stones whereof to acres may be allowed for wast Course & Boggy Pasture & part profitable Bogg I/20 profitable Controversie between this Quart & ye Quarter of Garranoodle Course past & profitable	010,.0,.00 0260,.00 0520,.00	156000 004000 003000 007000	1750,.00 {	Earle Clanrickard W° Francis Davoake		
9 A B	Earle Clanrickard	Ommonbegg r Qur belonging to ye Town of Ballenderge Arrable & Pasture containing Another parcell of Arrable belonging to ye Same Cont Course Heathy pasture 1 profitable containing	043000	106000	139000 {	Earle Clanrickard 1 q [‡] W° Francis Davoake W		p. 122
4 A	Idem	Currusk r Qur belonging to ye Towne of Ballenderge Arrable & Pasture containing Woody & Boggy Pasture & part profitable	000,.0,.00	066.,000 042 ² 3.000	108000 {	Earle Clanrickard W° Francis Davoake W		
A B C D	Idem	Killmore i Qur belonging to ye Town of Ballenderge containing of Arrable & Shrubby Past whereof 1/10 part wast Mixt Pasture 1 part pro Meadow containing Woody pasture 1 wast	008300	0791,.00 008000 004000 032200 003100	127000 {	Earle Clanrickard W° Francis Davoake		
22 A	Earle of Clanrickard	Carrowgeragh r Qur belonging to ye Town of Ballenderge Arrable & Pasture containing Course Heathy pasture & part profitable cont	077000	054000	067000	Earle Clannickard W°		p. 123
20	Edward Owny	Carrowmannagh ½ a Qur whereof Edmund Owny Ocancannon hath one Cartron & Murtagh Drancanon the other Car of Arrable & good pasture Shrubby & heathy 1/15 pt wast	003000	045000				
21	William Ocancanon &c John Ocancanon	Carrowmannagh the other half of ye whole Qur whereof Wm Ocancanon hath three half Cartrons and John Ocancanon the other half containing of Arrable & pasture Course Heathy pasture 1 pt profitable containing	008000	0210,.00	069000	Dominick Skerritt 		

Co. Galway : Killereron Parish : Clare Barony

CLARE BARONY

87

No. of Reference in ye Alpha- bett	Proprietors Names Anno: 1641	Denominations	Number of Acres unpro- fitable	Numbr. of Acres pro- fittable	No. of profittable Acres disposed of on ye Acts	To whom soe disposed with their Title whether by Decree, Certificate or Pateni, References to ye Record thereof	No. of ye Book or Roll & of ye Page or Skin	No. of ye püttable Acres remaining undisposed
A B C	Earle Clanrickard	Gourhen I Qur belonging to the Town of Ballinderge containing of arrable & pasture . Course Heathy pasture & part profitable	034000	104000 007000 001000	114000	Earle Clanrickard 1 qr W°		p. 124
A B C DE F GHI	Richard Bourk Esqr	Knocknadrough I Qur containing of Arrable & Pasture Arrable belonging to your Same Dry Heathy pasture \(\frac{1}{2}\) profitable containing another peece of Heathy pasture whereof \(\frac{1}{6}\) part profitable Bogg I/15 profitable cont Another peece of dry Heath \(\frac{1}{2}\) part profitable Turffe Bogg mixt with course pasture I/12 part pfitable A peece of Gleab Land containing Another peece of Boggy & Wett pasture \(\frac{1}{6}\) pfitable	018000 062000 246000 020000 016000 102000	754000 019000 007000 023000 018000 005000 006000 005000	836ooo 006ooo	Martin Kirrowan ≠ Richard Martin ≠		p. 125
B C D	Earle Clanrickard	Omma i Quarter belonging to the Town of Ballenderge containing of Arrable Arrable mixt wth Some wood & little Boggs whereof 10 acres wast Boggy Heathy wett pasture 1/15 pt pfit cont Woody pasture & dry ½ wast	010000 231000 009000	080000 070000 016000 008200	174200	Earle Clanrickard W°		
12 A B	Hugh ô Kelly {	Danngennegher r Qur belonging to the Town of Dangen cont of Wood & fine Pasture wth Some Small peeces of Arrable whereof wast wast. Bogg & wett pasture & profitable Dry Heath & part pfitable	027000 030000 046000	081000 006000 011000	081000 {	Patrick Linch ≠ Dominick Skerritt ≠ Patrick Linch ≠ Dominick Skerrett ≠		p. 126
13 A	Murtagh Ocancanan & Daniell ô Cancanon Equall proprietors	Dangenmaynogh ½ of the Qurbelonging to the Town of Dangen Cont of woody fine pasture & a Small peece of Arrable mixt amongst it whereof ¼ part wast Dry heath ½ pt pfitable	017000	052000				A-
14 A	Edmond ô Cancanon	Dangenmaynogh the other ½ Qurbelonging to the Town of Dangen fine Woody pasture with Some Small peeces of Arrable whereof ¼ wast containing Dry Heathy pasture ¼ profitable containing	019000	038000	097000 {	Patrick Linch 4 Dominick Skerritt 4		
15	William Reagh ô Cancanon	Dangennoghter 1 Car belonging to the Town of Dangen being wood & Some peeces of arrable &c to the profitable	019000	019000	019000 {	Patrick Linch \$\neq\$ Dominick Skerritt \$\neq\$		

Co. Galway : Killereron Parish : Clare Barony

No. of Refer- ence in ye Alpha- bett	Proprietors Names Anno: 1641	Denominations	Number of Acres unpro- flitable	Numbr. of Acres pro- fittable	No. of profittable Acres disposed of on ye Acts	To whom soe disposed wth their Title whether by Decree, Certificate or Patent, References to ye Record thereof	No, of ye Book or Roll & of ye Page or Skin	No. of ye pfittable Acres remaining undisposed
16	John & Cancanen {	Dangennoghter ½ a Qur belonging to &c ⅓ part wast containing } Dry heath ⅓ pt pfitable Controversie cast up in Longford } plot of the Parish of Moylay	010000	020000	046000 {	Patrick Linch ≠ Dominick Skerritt ≠		p. 127
17	William Reagh ô Cancanen	Dangennoghter another Cartron of ye Qur belonging to ye Town of Dangen Dry heath \(\frac{1}{2} \) pt profitable	045000	012000				
18 A B	Hugh ô Kelly {	Dangencaslaan r Qur belonging to ye aforesd Town mixt Arrable and Woody pasture 1/4 pt wast Boggy pasture 1/8 pfitable Meadow & Pasture	032000	097000	110000 113000	Patrick Linch ‡ Dominick Skerritt ‡		
23 A B	Tho. M° Feogh Bourke Edmª M° Feogh Bourke	Clowarboy r Qur belonging to ye Town of Ballenagh &c arrable & pasture & part wast Dry Heath & pt pfitable Boggy pasture 1/12 pfitable	017000 041000 009000	089000	089000	Lord Kingston ∠ Lord Kingston ∠		p. 128
25	Hubbert M ^c Ullick Bourk Walter Moyler Bourk	Carrowgownogh I Qur belonging to the Town aforesaid arrable and pasture containing Pasturable Bog I/I2 pfit	013000	110000	111000	Lord Kingston ∠		
28	Tho. Mc Feogh Bourk Edmd Mc Feogh Bourk	Ballencoo a gneeve of ye Castle Quartr belonging to ye Town of Ballenaght &c Arrable cont Turfe Bogg 1/10 profitable	014000	044000	045000	Lord Kingston		
30	Rich ^d M ^c W ^m Bourk & Moyler M ^c W ^m Bourk	A Cartron of the Castle Qur be- longing to yo Town of Ballenagh arab and pasture containing Dry heath 1 pt profitable Bogg 1/30 pt profitable more	017000	086000 006000 003000 002000	095000	Lord Kingston ∠ Richard Martin ≠		
33	Rich ^d Burk Esq ^r	Another Cartron of the Same &c Arrable & Pasture containing		075000	075,.0.,00 {	S [‡] John Bourk Nominee Lord Kingston ∠		
29	Rich ^d Bourke Esq ^r	½ a Gneeve of ye Same whereof Riche Bourke hath ½ Lawrence Bodkin ¾ & Dominick Boy Mc Conry ye other third Arrable cont		027000	027000	Lord Kingston ∠		p. 129
27	Hubbert Mc Illock Bourke	One Gneeve of ye Same containing Arrable		036000	036000	Lord Kingston ∠		
26	Earle Clanrickard	2 Gneeve of ye Same containing Arrable	011000	011.,0,.00	011000	Earle Clanrickard W°		
36	Earle of Clanrickard , .	Blenadoranighter I Cartron of ye whole Qur belonging to the Town of Ballenagh Arrable & Pasture containing		035000	035.00.,00	Earle Clanrickard 1 Cart W°		
35	Rich ⁴ Bourke Esq ^r ,	Blenadoranighter another Cartron of the Same &c Arrable & pasture & part profitable	07000	054000		Land Wingston /		
35	Idem	Blenadoranteaghter ½ of ye whole Quarter Arrable & past cont } apart wast	011000	076000	149000	Lord Kingston 4		

Co. Galway : Killerean Parish : Clare Barony

No. of Refer- ence in ye Alpha- bett	Proprietors Names Anno: 1641	Denominations	Number of Acres unpro- ffitable	Numbr. of Acres pro- fittable	No. of profittable Acres disposed of on ye Acts	To whom soe disposed wth their Title whether by Decree, Certificate or Patent, References to ye Record thereof	No. of ye Book or Roll & of ye Page or Skin	No. of ye pfittable Acres remaining undisposed
31	Rich ⁴ Bourk Esq [*]	Killfowre ½ Qu ^r arrable & pasture cont	054000	038000	} 048300	Ulick Bourke W Thomas Deane & als ≠		, p. 130
32	French ffz Andrew Esq ^{r1}	Killfowre the other Quarter containing	038000	044000	057000 {	Ulick Bourke ≠ Lord Kingston ∠		
38	Rich ^a Bourke Esq ^r & alias Lawrence Bodkin Edm ^a M ^c Feagh Hubbert M ^c Illock Donogh boy M ^c Conry	Clownluske ½ of the whole belonging to ye Town of Ballenagh &c Arrable & heathy pasture containing ½ pt wast Bogg 1/30 part profitable Meadow in Comon between the ½ Qur cont ½ part wast	034000 051000 004000	007. 000	042000 {	Ulick Bourke W Lord Kingston ∠		
37	Rich ^d Bourke Esq ^r & alias	Clonluske ye other ½ Qur arrable containing	078000	032000	021000	Lord Kingston ∠ Thomas Deane & als ≠		
37½	Rich ^d M ^o W ^m Bourk Moyler M ^o W ^m Bourk	Cargall I Qur belonging to ye Town of Ballenagh arr & past		105000	105000	Lord Kingston 4		
A B C		Dry Heath 1 pt pfit Boggy 1/20 pt profitable Boggy pasture 1 part profitable containing	015000 023000 007000	004000 001000 001000	0060,.00	Lord Kingston ∠		p. 131
24	Rich¢ Bourke Esq ^r	Lisderry 1 Qur belonging to ye aforesaid Iown Arrable & pasture cont Dry heath 1 pt profit	042000	0560,.00	066000 {	Sr John Bourke Nom ^{zee} Lord Kingston ∠		
7	Rich ^a Bourke Esq ^r & alias	Garrowcoyle i Qu [†] Stony arrable 1/15 part profitable cont Meadow overflown in Winter ½ profitable cont Course Mountain ½ pt profit Controversie ½ pt profit Bogg Heathy pasture ½ pt pfitable containing	026000 009000 151000 012000 014000	367000 010000 038000 002000 002000	419000	Nicc∘ Bermingham ‡		
64	Sr. Dominick Brown & { Jasper French	Crevaghbane ½ a Qur belonging to Trinity Abby in Toume Arrable & past Bogg 1/12 pt profitable	013000	058000	0590. 00	Thomas Deane & als ≠		
A B C D E	Sr Robt Lynch Sr Richd Blake	Coolereagh 3 Qurs belonging to ye Abbey of Knockmoy arrable & pasture containing Another peice of Arrable containing Meadow containing Turfe Bog 1/10 pt pfitable Turfe Mosse & Course Boggy past ure ½ pt pt profitable Dry Heathy pasture ½ part profitable Controversie between this Quarter & ye Qur of Adrigall pasture	011000 067000 156000	234000 132000 064000 001000 009000 052000	502000	Lord Kingston ∠		p. 132
41 A P	Rich ^d Bourk Esq ^r	Toher I Qur belonging to ye Town of Coolereagh and Abby aforesaid cont Arrable & pasture Turf and Course Pasture I/Io part profitable cont Wet pasture ½ part profitable	029000	145000 003000 016000	164000	Thomas Deane & als ≠		
		1 Ja	sper French fitz A	ndrew fitz William	in Headfort book o	f S. & D.		

No. of Refer- ence in ye Alpha- bett	Proprietors Names Anno: 1641	Denominations	Number of Acres unpro- flitable	Numbr. of Acres pro- fittable	No of profittable Acres disposed of on ye Acts	To whom soe disposed wth their Title whether by Decree, Certificate or Patent, References to ye Record thereof	No. of ye Book or Roll & of ye Page or Skin	No. of ye pfittable Acres remaining undisposed
40 A B	Rich ^d Bourk Esq ^r	Ardigowle i Qu ^r arrable & pasture & Some Woody pasture 1/15 wast containing. Course pasture † pt pfitable. Course Boggy pasture † part profitable cont	006000 035000 068000	088000 017000 010000] 115000	Thomas Deane & als #		p. 133
3 A B	Laughlin ô Kelly &c	Cloncurry i Cartron Woody pasture ½ profit	017000	018000	023000	John Bodkin ≄		
I	L ⁴ of Clanmorris &c	Clundahamper i Qu ^r arrable & pasture cont Course & Boggy pasture i/io part profitable	214000	024000	} 042000 123000	Earle Clanrickard 1 Cart W° Eliz. Taaffe ‡		
5	Patrick Dorcy	Castlemoyle ½ a Qur arrable & pasture cont	The second second second second	080000	085000	Thomas Deane & als ≠		

Co. Galway: Killmoylan Parish: Clare Barony

78 B	Donnogh M° Conroy Hubbert M° Walter Rick [¢] M° Redmond & Ulick M° Edmund	Prebban ½ a Qur whereof Donnogh boy Me Conroy hath 5/6 thereof & ½ between Hubbert Me Walter Rickard Me Redmond & Ulick Me Edmond being Arrable & pasture mixt wth Heath & Some Shrubs whereof 8 acres may be wast containing A parcell of Dry Turfe Bog	008000	117000	124000	Ambrose Bodkin ≄	P. 334
		belonging to the Same whereof } ‡ part profitable containing	019000	007000			
80	Waltr & Hubbt Bourke	Croghbane 2 gneeves in Comon			028000	Sr John Bourke Nomnee	
		betwixt Walter & Hubbert Bourk being Arrable & good pasture containing		064000	064000	Ambrose Bodkin ≠	
77 A	Tho. & Edm ⁴ Bourk by equall parts	Garrancrian 2 Gneeves pt of Carrowmore whereof Arr. & good past mixt wth Rocks Heath and Shrubbs 6 acres	006,.0,.00	098.,0.,00	098000	Ambrose Bodkin ≠	
В	{	whereof may be wast Dry pasturable Bog † part profitable cont	014000	005,,000	005000	Ambrose Bodkin ≠	p. 135
76 A	Rich ⁴ Bourk Esq ^r	Doonmoylin ½ a Qur whereof Arrable and pasture mixt wth Heath 6 acres wast	006000	072000			
В	Ì	Dry heathy Bog & part profitable cont	047000	012.,0,,00	084000	Ambrose Bodkin ≠	
71	Sr Richd Blake & Sr Robt Lynch in Equall Parts	Ardna addan 2 Qu ^{rs} being all- together mixt w th Heath Bog & Some Rocks amongst the Arrable whereof ½ pt wast containing	107000	323.,0,.00	045000 278000	Duke of York ∠ Martin Blake ≄	
72 A HH M	Rick ^d M ^c W ^m and Moyler M ^c W ^m Bourk in equall parts	Killmoylan ½ a Qur Arrable & pasture cont Two parcells of Dry heath ½ pt pfitable containing A parcell of Arrable belonging to James Kerevan Mercht	010000	085000	095000 028000	Lord Kingston ∠ Sr John Bourke Nomnee	

Co. Galway : Killmoylan : Clare Barony

No. of Refer- ence in ye Alpha- bett	Proprietors Names Anno: 1641	Denominations	Number of Acres unpro- fitable	Numbr. of Acres pro- fittable	No. of profittable Acres disposed of on ye Acts	To whom see disposed wth their Title whether by Decree, Certificate or Patent, References to ye Record thereof	No. of ye Book or Roll & of ye Page or Skin	No. of ye pfittable Acres remaining undisposed	
	Walter Bourk Hubbt Bourk in equall parts	Polsellagh 2 gneeves in Common being Arrable & Pasture containing		042000	042000	Ambrose Bodkin ≄			p. 136
7 R	Earle of Clanrickard & Lawrence Bodkin	Killmoylan 2 gneeves the Earle of Clanrickard being possessor of \$\frac{3}{4}\$ thereof & Lawrence Bodkin \$\frac{1}{4}\$ part thereof Arrable & pasture A Parcell of Arrable Land Lying within \$\frac{3}{4}\$ Turlogh called Annagh by Estim about \$15\$ or \$16\$ acres		058000	{ 008000 019000 031000	Thomas Linch # Ambrose Bodkin # Earle Clanrickard ½ qr W°		·•·	
		whereof \(\frac{1}{3} \) belongeth to the 2 Gneeves of Carrowmore & the other third part belongeth to \(\frac{1}{3} \) 2 Gneeves of Killmoylan als Malgort where the Church Stands which is in \(\frac{1}{3} \) possession of Thomas and Edmond Bourke		015000	015000	Ambrose Bodkin ≄			p. 137
T		A Turlogh overflown commonly for 5 or 6 Months every Year being good pasture & belonging							
		to ye aforesaid parcells of Land (vizt to the two Gneeves of Croghbane als Carrowmore the 2 Gneeves of Killmoylan & to ye other two Gneeves of Killmoylan als Mallgort ½ profitable containing		102000	100000	Lord Kingston ∠ Ambrose Bodkin ‡			
79	Riché Bourk Esqr Lawrence Bodkin & Don- nogh boy Me Connry	Croghbane als Carrowmore Quart* Rickard Bourk Esq* \frac{1}{3} thereof Lawrence Bodkin \frac{1}{3} thereof & Donnogh boy Mo Conroy \frac{1}{2} pt thereof Arrable & pasture containing		057000	057000	Ambrose Bodkin ≠			
23	Thomas & Edmond Bourke	Killmoylan als Mallgart 2 Gneeves between & Edm ^d Bourk in Common upon wen Stands the Parish Church and near there unto a little parcell of Gleabe thereunto belonging Arrable & Pasture containing		034000	030000	Ambrose Bodkin ≠ Ğ Land			p. 138
81	Hubbt mc Walter Rickd Mc Edmd & William Mc Edmund Bourke	Bullan ½ a Quarter equally in Common between Hubbert M° Walter Rick ^d M° Edmund & William M° Edmund being Arrable & Pasture containing		107000	107000	Ambrose Bodkin ≠			
T		A parcell of Turlogh belong to the Same where ½ may be profit containing						4	
82	Rick ^d Bourke Esq ^r & Theobald m ^c Thomas	Lisdeerish ½ a Qur equally in Comon pasture between Rick ^d Bourk Esqr & Theob Mc Thomas being arr & good pasture cont		119000	050000	Ambrose Bodkin‡ Sr John Bourke Nomnee			
83	Andrew Lynch & Sr Robert Lynch Moyler Duffe Bourk John Me Henry Bourk & the Son & heire of John Me Thomas Bourk	Dawrish ½ a Qur undivided between Andrew Lynch who oweth ½ parts thereof Moyler Duffe Mc Bourk ½ pt thereof & ye ½ part betwixt Sr Robt Lynch John Mc Henry Bourke & heires of John Mc Thomas Bourk arrable & pasture cont		095000	095000 {	Marcus & Bridgett Bodkin ≠ James Browne ≠			p. 139

KILLMOYLAN PARISH

Co. Galway : Killmoylan : Clare Barony

-								
No. of Refer- ence in ye Alpha- bett	Proprietors Names Anno: 1641	Denominations	Number of Acres unpro- ffitable	Numbr. of Acres pro- fittable	No. of profittable Acres disposed of on ye Acts	To whom soe disposed wth their Title whether by Decree, Certificate or Patent, References to ye Record thereof	No. of ye Book or Roll & of ye Page or Skin	No. of ye pfittable Acres remaining undisposed
65	Rick ^d Bourk Esq ^r	Ardskea ½ a Qur Arrable & Pasture mixt wth Some heath 4 acres whereof wast	004000	143000	143000	Edward Browne #		
66 A	Rick M ^c W ^m and Moyler M ^c W ^m Bourk	Ardskea ½ a Qur in Common equally betwixt Rickd Mc Wm & Moyler Mc William whereof Arrable & Past cont		104000	104000	Lord Kingston∠ Sr John Bourke Nomnee		
A		Another parcell of Arr belonging to ye Same		041000	041000	Lord Kingston∠		
H F		Dry Heathy Pasture mixt with Same Bogg whereof ½ part profitable	104000	026000	026000	Lord Kingston∠		p. 140
68 A	Thomas Rickard Me Thomas & Thomas Oge	Doonneconnowbegg I/7 of ye Quart's of Donneconnow in equall comon betwixt Theobald Me Thomas Ricke Me Thomas & Thomas Oge Bourke whereof Arrable & Pasture mixt wth a little underwood I acre wast		032000	032.,0.,00	Lord Kingston∠		
В		containing	098000	006000	0060.,00	Lord Kingston		
69	Rich ^d Bourk Esq ^r	Doonneconnowmore 5/7 parts of ye Quartr of Doonnconnow in ye possession of Richd Bourk Esqr being Arrable & Pasture cont		182,.0,.00	1820.,00	Thomas Deane & als ≠		p. 1 · 1
70	Rich ^d Bourke Esq ^r Rich ^d M ^e W ^m Bourk Moyler M ^e William Bourk & Lawrence Bodkin	Cappaghgarve 1/7 of ye Quart [†] of Doonnconnowe whereof ye Sd Richd Bourk Esq [‡] hath the one half & ye other Moyety equally in common amongst the rest (viz [†]) Richd Me Wm Moyler Me Wm & Lawrence Bodkin Arrable & Pasture Some of ye Arrable overgrown wth Heath containing The Mountain Part of the Quart [‡] of Doonnconnow whereof every 7 th part hath an Equall Share	ax6 a 60	072000	072000	Thomas Deane & als #		
0.	Cr Dobt Lamah & Cr Diald	in comon & part being profitable	216000	0438000	043000			
84	Sr Robt Lynch & Sr Richd Blake	Tawnagh 3½ Quarters equally in common betwixt Robert Lynch & Richard Blake all Arrable & past		232.,000	116000 {	Christopher Bodkin ‡ Robert Blake ‡ Christopher Bodkin ‡		p. 142
86	Thomas Bourke Esqr	Annabally 4 Quarters undivided being nixt wth Shrubs heath and Rocks whereof 1/20 part wast containing	031000	602000	\begin{cases} 602000 \\ 507000 \end{cases}	Marcus & Bridgett Bodkin ≠ Sr John Bourke Nomnee		
85	Moyler Bourke	Lackarce i Cartron being arrable & pasture mixt wth heath & Rocks whereof 6 acres may be wast	0060.,00	050000	050000	Peeter Kirwin ‡		

Co. Galway : Killmoylan Parish : Clare Barony

No. of Refer- ence in ye Alpha- bett	Proprietors Names Anno: 1641	Denominations	Number of Acres unpro- ffitable	Numbr. of Acres pro- fittable	No. of profittable Acres disposed of on ye Acts	To whom see disposed wth their Title whether by Decree, Certificate or Patent References to ye Record thereof	No. of ye Book or Roll & of ye Page or Skin	No. of ye pfittable Acres remaining undisposed
87 A H	Sr Rob: Lynch Sr Rich ⁴ Blake	Corbally 4 Quarters in comon betwixt Sir Robt Lynch & St Richard Blake arrable and pasture containing. Heath mixt wth Bog t pt profitable. Arrable in Controversy betwixt Corbally and Annabally	316000	264000 079000 029000	254000 118000	Marcus Kirwan ‡ Martin Kirwan ‡		
		A great Tirlogh comon'y over- flown in Winter or 6 months in ye Year belonging to ye adjoyn- ing Lands Arrable & pasture Soe much as lyes in this Parish	413000	413000	254200 0300.00 0940.00 0210.00 0070.00	Marcus & Bridgett Bodkin ‡ James Browne ‡ Martin Skerrett ‡ Martin Kirivan ‡		p. 143

Co. Galway: Killower Parish: Clare Barony

255 A B	Ulick Bourk Esqr of Castla- hackett	Castlehacket 3 half Quarters Arrable Course pasture ½ profitable containing	038000	183000	2210,.00	Sr Patrick Barnwell ≠		
2501	Ullick Bourke	Calldragh ½ Quartr being all Arrable and Pasture		077000	077000	Sr Patrick Barnwell #		
251	Idem	Carrowcam r Quart being Arrable & pasture containing		143000	143000	Sr Patrick Barnwell ≰		
254 A	Idem {	Glanshacus 3 half Quarters Arrable and pasture containing		141000	041000	Sr Patrick Barnwell ≠		
В	V	Course pasture { pt profitable	026000	008000	013000	Sr Patrick Barnwell 4		p. 144
С		Arrable containing		005000				
256 A B C	Ulick Bourk	ffarrentacuston ½ a Quarter where- of arrable	003000	067000	072000	S ^t Patrick Barnwell ≄		
253 A B C D	Idem	Skehannagh r Qur whereof Arrable & past	029000	010000 019000 003000	156000	Sr Patrick Barnwell ≰		
252	Ulick Bourk	Kewbegg ½ a Quarter arrable & Pasture		049000	104000	Sr Edward Ormesby∠	3	
[?257]	Ulick Bourk & thereof James Dorssey & thereof Redm ^d Bourk & thereof	Kewbegg ⅓ a Quart Arrable and pasture containing }		055000				
250	Edmond Skerrett	Gortmalred ½ a Qur arrable & pasture containing		063000	063000	Sr Patrick Barnwell ≰		p. 145
A B C D E	Earle Clanrickard & others	Killower 4 Quartr one third part part of ye 4 Qurs of Killower arrable cont	125000	017000 009000 012000	108000	Earle Clanrickard 2 q ^{rs} W ^o John Bodkin ≠	*	

Co. Galway : Killower Parish : Clare Barony

No of Refer- ence in ye Alpha- bett	Proprietors Names Anno: 1641	Denominations	Number of Acres unpro- ffitable	Numbr. of Acres pro- fittable	No. of profittable Acres disposed of on ye Acts	To whom see disposed wth their Title whether by Decree, Certificate or Patent, References to ye Record thereof	No, of ye Book or Roll & of ye Page or Skin	No. of ye pfittable Acres remaining undisposed
258	Ulick Bourk & others	Tulrush ½ pt of the 4 Qurs course pasture ½ profitable containing Arrable containing	022000	0250,.00	120000	John Bodkin #		•
260	Rich d Bourke &c	Trinbane ½ part of the 4 Quarters Arrable & pasture containing		111000	111000	Sr Edward Ormesby∠		
259 -A -B	Idem & others	A parcell of wast Bogg in common containing	299000	029000	029000 {	Sr Edward Ormesby∠ Sr John Bourke Nomnee Sr Edward Ormesby∠ Sr John Bourke Nomnee		p. 146

Co. Galway: Killverey Parish1: Clare Barony

33° A B C D E	Edmund Skerret	Ackine I Quarter whereof a parcell of Arrable having 6 acres wast containing. A parcell of Arrable containing. Bogg I/I6 pt profitable A parcell of Bogg I/I6 part profitable containing. Another parcell of Bogg I/I6 part profit containing A parcell of Bogg I/I6 part profit containing.	006000 004000 014000 007000	022000 055000 000000 001000 000000	080000	Sr Oliver St George∠		
329 A	Edmund Skerret	Elagh r Quarter & Killerry half a Quarr whereof a peell of Arrable	000000	074000	074.,000	Sr Oliver St George∠		
С		A parcell of Shrubby pasture 1	033000	033000	033000	Sr Oliver St George∠		p. 147
	Ulick Bourke	profitable cont } Tobber Crosson a Qur & Killarey			33			## TO TO B. C.
328	Ulick Bourke	½ a Quartr				days to the same of the same o		
A C		A parcell of Arrable cont A parcell of Shrubby pasture 1 wast containing	048000	016000	064000	S ^t Oliver S ^t George∠		
327	Mr Ulick Bourke	Caugher Mackinally I Qur being arrable and pasture wth Some Shrubs intermixt & pt wast cont	033000	068000	068000	Francis Blake #		
314	Idem	Cloughwally 1 Qur being arrable and good Shrubby pasture 1/8 part wast containing	022000	043000	043000	Sr Oliver St George∠	¥:	
312	Idem	Ardenten 1 Quarter Gortdorres a Quarter als the ½ Town of Ross whereof Edm ^d M ^o Ulick Bourke hath ye ½ pt of 5 Cartrons John M ^c Ulick Bourke hath ½ pt W = Craynard M ^c Hubbert Bourk ½ part of 5 Cartrons the other 3 Cartrons to Edm ^d M ^c						p. 148
A		Rickard Bourk to Shane Mc Ulick Bourk to Wm Grange Mc Hub- ber Bourk to James Dorsey to Shane boy Mc Wm Bourk to each man 1 of 3 Cartrons A parcell of Arrable & Shrubby pasture 1 part wast containing	030000	210000	219000	Sr Oliver St George∠		

^{1 ?} Part of Killursa parish. Page 147 of text shows part of the denominations of Elagh and Kilkerry in Killursey Parish and cf. Ellagh and Kildaree in modern par. of Killursa,

Co. Galway : Killursey Parish : Clare Barony

-								
No. of Refer- ence in ye Alpha- bett	Proprietors Names Anno: 1641	Denominations	Number of Acres unpro- fitable	Numbr. of Acres pro- fittable	No of profittable Acres disposed of on ye Acts	To whom soe disposed wth their Title whether by Decree, Certificate or Patent, References to ye Record thereof	No. of ye Book or Roll & of ye Page or Skin	No. of ye pfittable Acres remaining undisposed
В		Bogg 1/16 part profitable contain-\	007200	000,,2,,00	1			
BD		A parcell of pasturable Bogg 1/16 part profitable containing	007200	000.,2,.00				· · · · · · · · · · · · · · · · · · ·
c		More a parcell of Bogg r/16 part profitable cont	122000	008000			- A-	
326 A	Edm ^d Skerrett	Carrownacroy I Qur whereof A parcell of Stony and Shrubby } pasture 1 profit containing	077000	078000	078000	Martin Skerrett ≠		
316	Rich ⁴ M ^e Davie Bourk	Carbeggtougher r Qur & Gorrdine & Qur being arrable &	018000	129000	ſ 130ooo	Sr Oliver St George L		p.149
В		pasture & part wast containing Bogg in Comon to ye Lands adjoyning 1/12 pt profitable	007000	001000	{ 040000	Sr John Bourke Nomnee		F.,44
317	Redm ^d Oge M ^c Walt ^r Bourke	Carrow Mc kibby 1 Qur the 1 part			1			
A	Dourke	thereof is in Mortgage to Edm ^d Skerred whereof A parcell of Course Arrable & part	027000	136000	079000	Lord Colloony ∠ Arthur Upton ∠		
С		wast cont A controversy claymed by the half Quarter of Feraghmoore being Shrubby pasture 1 pt profitable containing	006,.000	003000				
315 A B C D	Ulick Bourke	Overmore 2 Qurs vizt A parcell of Arr cont Wast Bogg Shrubby & Wett Curragh & part profitable cont Shrubby & Stony pasture & part profitable Wast Curragh	034000 048000 073000	245000 000000 007000	245000 007000 017000 019200	Vallentine Browne ≠ Vallentin Browne ≠ plus		p. 150
319	W ^m Graynard Bourk & others W ^m Graynard Bourke ½ p ^t of a Qu ^r Moyler M ^c Shane boy Bourk ½ p ^t Edm ^d Oney Bourk ½ Ulick ffz Walter	Clarrin I Quarter which last Said § part is in Mortgage to Ulick Bourke of Castlehackett to- gether wth the Rent charge of 20 lip Annum due upon the whole Qur of Clarrin whereof Arra &						
A B C	Bourke ‡	pasture & p* wast Parcell of wast Bogg cont A parcell of Arrable in controversie betwixt the Qu* of Clarrin & y** 2 Qu** of Ferragh Moore con-	025000	174000 000000 021000	198000	Lord Colloony Z		N
D		Wett Shrubby Curragh & part profitable cont	013000	002200				
318	Edm ⁴ Skerret &c Edm ⁴ Skerret ½ p ⁴	Theraghmoore ½ Qur whereof is						
A B A	James Dorcey ‡ pt Redmd Mc Rickard ‡ pt Shane Mc Ulick ‡ pt Redmd Mc Davye ‡ pt	A parcell of Arrable cont Parcell of Arrable cont A Parcell of wast Bog cont		038000	} 050000	Lord Colloony 4		
D		Parcell of Bogg 1/16 pt profitable containing	008.,0,.00	000,.200				p. 151
E		Controversy claymed by ye 3 Cartrons of Ballyglasse being Rocky pasture 1 part wast containing	01000	003000	003000	Lord Colloony 4		36

Co. Galway : Killursey Parish : Clare Barony

No. of Reference in ye Alpha- bett	Proprietors Names Anno: 1641	Denominations	Number of Acres unpro- fitable	Numbr, of Acres pro- fittable	No. of profittable Acres dsposed of on ye Acts	To whom soe disposed wth their Title whether by Decree, Certificate or Patent, References to ye Record thereof	No. of ye Book or Roll & of ye Page or Skin	No. of ye pfittable Acres remaining undisposed	
3 ² 3 A B C D	Ulick Bourke	Annaghkine 2 Qurs whereof A Parcell of Arrable cont Shrubby pasture \$\frac{1}{2}\$ pt wast A parcell of Bogg \$\frac{1}{2}\$ part profitable containing Bogg in Common to ye \$\frac{1}{2}\$ Town of Annaghkin & the Quarter of Ballyglass 1/16 pt profitable contain	029000 008000	147000 060000 001000	218,.0,.00	Lord Colloony ∠			
324 A B C D 325 A	Redm ^d M ^c S. Rick ^d & others Redm ^d M ^c Rickard ½ p ^t Redm ^d M ^c Hubbert ½ p ^t James Dorsey ½ part Shane M ^c Ulick Bourke ½ p ^t & the heires of Shane Boy M ^c William ½ part whereof Edm ^d Feagh Bourk	Annaghkeene ye other Quarter A parcell of Arrable cont A parcell of Bog 1/16 part profitable containing A parcell of Bog 1/16 part profitable containing Derry ½ profitable containing Annaghkeene the other Quarter whereof A parcell of good	016000	141000 001000 001000	144000	Lord Colloony ∠			p. 152
В		Arrable Bogg in common to the Lands		0430,.00	043000	Lord Colloony 4		,	23
	0	adjoyning wen may be 1/16 } part profitable	077000	005000	005000	Arthur Upton ∠			
322	Gregory Noland	Ballyglasse r Car Arrable & pasture & part being wast	011000	058000	058000	Lord Colloony Z			
320 A B C D E F G H	Walter French ony Me Glannin Donnogh MeGlannin Cormuck Me Glannin Walter ffrench 3 half Cartrons Ony Me Glannin ½ Cart Donogh Me Egan ½ Cart Cormurk Me Egan ½ Cart whereof Earle of Clanrickard	Good pasture 3 pt wast it being an Hand in Loughcurrib Controversy in possession of Ballyglasse, but claymed by Claran, wast Bogg Rocky pasture 3 pt profitable Insequin I Quarter and an Hand	100000 100000 008000 015000 04000	007000 007000 007000 0080.00 0250.00 0250.00 0290.00 0290.00 0230.00 0440.00	069000	Lord Colloony ∠ Edmond Skerrett ‡			
A B		whereof Arrable containing Shrubby pasture ½ pt wast	012000	037000	139000	Earle Clanrickard I qr Wo			p. 153
313	Idem	An old Abby an orchard & Garden Plott		008000					

Co. Galway: Killkillury Parish: Clare Barony

306 A B C	Edm ^d Skerrett	Ballygowne 5/6 pts of a Quarter whereof Arrable 6 acres being A parcell of Wast Bogg Arrable & pasture containing	006000	054000	064000	Sr Oliver St George ∠
305	Idem	Mannahanran 1 Qur Good Arrable there being 6 acres wast	006000	060,.0,00	060000	Sr Oliver St George ∠
304	Earle of Clanrickard	. Corrokeele i Qur Arrable two	002000	обіооо	061000	Earle Clanrickard I qr W°

Co. Galway : Killkillury Parish : Clare Barony

No. of Refer- ence in ye Alpha- bett	Proprietors Names Anno: 1641	Denominations	Number of Acres unpro- ffitable	Numbr. of Acres pro- fittable	No, of profittable Acres disposed of on ye Acts	To whom soe disposed wth their Title whether by Decree, Certificate or Patent, References to ye Record thereof	No. of ye Book or Roll & of ye Page or Skin	No. of ye pfittable Acres remaining undisposed
300 B A	Henry French &c Henry French & his heires I Cartron Dominick Skerrett ½ Car W m Graynard Bourke ½ a Cartron whereof	Carnahene ½ a Qu [*] A parcell of Arrable containing A parcell of Shrubby pasture ½ wast containing	015000	039000	36000	Nicholas Ledwitch & Dymphna Arthur & als &		
299	James Dorcey	Calldragh i Cartron & half Cartron Arr & Shrubby Pasture 1/3 pt wast containing	016000	037000	035000	Sr Oliver St George ∠ Sr Oliver St George ≄		
301	James Dorcey 3 half Cart- rons Edm ^d Skerret ½ Qu ^r & the ½ p ^t of a Cartron Earle of Clanrickard half a Cartron Henry ffrench ½ Cart Tibbott Roch ½ Cart Dominick Reagh ô Hargi- don ½ Cart	Killevell I Qur & 1 It being Shrubby pasture 1 profitable containing	046000	046000	045000 001000	S ^t Oliver S ^t George ∠ S ^t Oliver S ^t George ≄		р. 15.
302	The heires of Peter ffrench	Balliculligan 3 Cartrons Arrable containing	000,,0,,00	070000	070000	Sr Oliver St George 4		
303	Sr Rich ⁴ Blake	Ballyculligan the other 3 Cartrons it being Arrable 3 acres onely wast	003000	068000	068,.000	Sr Oliver St George ∠		
A B C	Earle of Clanrickard	Carnahene i Qur whereof A parcell of Arr. cont Pasture ½ pt being wast A parcell of wast Bogg	007000	060000 014000 000000	} 074000	Earle Clanrickard 1 qr W°		•
308 A B	Rich ^d Dorcey	Killkillu ^r y ½ a Qu ^r whereof A parcell of Arrable 6 acres where- of being wast A parcell of wast Bog containing	006000	126000	126000	Sr Oliver St George ∠		p. 15
С		A Controversy in the possession of Kilk illu y but claymed by the Quart of Carnohene it being Reasonable good pasture 1/2 pt being wast containing	013000	006.,000	006000	Sr Oliver St George ∠		
309	Thomas M° Johnin and the Heires of Peter French	Clanngaran r Qur ½ Qur & ‡ pt of a Qur vizt. A parcell of Arrable 3 Acres being wast cont	003000	167 000	167000	Sr Oliver St George 4		
310 A C	James Dorcey	Clanngarran I Qur & ½ Qur whereof A parcell of Arrable containing Bogg I/16 part profitable Bogg I/16 part profitable	011000	141000 001000 003000	144000	Sr Oliver St George ∠ Sr Oliver St George ≄		4
311 A B C	Earle of Clanrickard	Ballyfront 2 Qurs whereof A Parcell of Arr cont Bogg 1/16 part profitable Pasturable Bogg 1/16 part profitable able containing	068000	228000	2330.,00	Earle Clanrickard Wo		

Co. Galway: Killcoonagh Parish: Clare Barony

					SAME AND AND ASSESSMENT OF THE PERSON OF THE	S. CONSTRUCTO	
289 Ric A B C D	ch ⁴ Bourke Esq [†]	Killgarr I Quarter whereof A parcell of Arrable cont Underwood & Shrubby pasture † part wast	110000 016000 036000	034000	075000 064000 012000 030000 076000 190000	Sr Edw ^d Ormesby L Coll W ^m Legg L Edmond Skerrett ‡ Maud Birne & als ‡ Dominick Skerrett ‡ Sr. John Bourke Nomnee L	p. 156

Co. Galway: Killcoonagh Parish: Clare Barony

No. of Refer- ence in ye Alpha- bett	Proprietors Names Anno: 1641	Denominations	Number of Acres unpro- flitable	Numbr. of Acres pro- fittable	No. of profittable Acres disposed of on ye Acts	To whom soe disposed wth their Title whether by Decree, Certificate or Patent, References to ye Record thereof	No. of ye Book or Roll & of ye Page or Skin	No. of ye pfittable Acres remaining undisposed
290	Redm ^d M° Ulick Roe Bourke Thomas M° Ulick Roe Bourke Moyler M° Rich ^d Bourk Redm ^d Bourk ½ Tho. M° Ulick Bourk ½ & Moyler M° Rick ^d Bourk	Laughill I Quarter whereof arrable cont Underwood pasture being Stony part wast containing	083,.000	037000	121,.000	Coll W ^m Legg ∠ Dominick Skerrett ≄		
A B C D	Edm ^d Oge M ^c Edmund Rick ^d Bourk & als Redm ^d M ^c Tibbott Bourk The Heires of Rick ^d M ^c Feagh Feagh Edm ^d Oge M ^c Edm ^d Rick ^d Bourk & Redm ^d M ^c Tibbott Bourke \(\frac{1}{2}\) the other third part belongs to the Heires of	Castle Qur & Quarter of Kill Roe whereof Underwood pasture Some thing Stony & pt profitable Arrable & Pasture cont Turlagh & pt profitable Arrable intermixt wth Some Shrubs & part wast Bog 1/30 part profitable	286.,0.,00 020.,0,00 066.,0,00	143000 036000 010000 034000	047000	Dominick Skerrett ≠ Coll W m Legg ∠		
G 285 A B	Rick ⁴ M ⁶ Feagh Dominick Dorcey	course Boggy Meadow overflown in Winter ‡ pt profitable containing. Turlagh ‡ pt profitable Pheraghphunagh als Pheraghglasse 4 Qurs whereof Arrable ‡ being wast cont A parcell of Shrubby past ‡ part }	015000	005000 002000 463000 003000	466000	John Linch ffz Geoffrey ≠		p. 157
287	Idem	profitable cont } Breda 1 Quarter underwood pasture { pt profitable containing }	082000	041000	043.,0,.00	Steephen Skelton #		
291	James Dorcey	Ballycasey ½ a Qur underwood & Shrubby past ½ part profitable cont	0490,.00	024000	024000	Edmond Skerrett ≠		
293 A B	Edm ^d Skerrett	Ballahene 2 Qurs A parcell of Arrable cont Underwood & Shrubby pasture † pt profit cont	0720,.00	045000	071,.000	Steephen Skelton ‡ Dominick Skerrett ‡		
298 B	James Dorcey	Ballabane i Qur Arrable & pasture and Six Acres wast } controversy in ye possession of Ballabane but claymed by Gort Garragh	006000	075000	086000	Steephen Skelletton #		
²⁹⁷ A	Ulick Bourke	Gortgarragh & Carrowkeele 3 Qurs Arrable & pasture 8 acres being wast containing	008000	109000	109000	Sr Oliver St George ≠		
ь		Controversy in possession of Gort Carr & Carrowkeele but claymed by Carrnaryard Bunnally and Barkquoile arrable containing	000000	009000	001000	Sr Oliver St George ∠ Sr Oliver St George ≰		p. 158
296 A B	W™ Graynard Bourk ,.	Bunnally Barquoil Carranargard 3 Qurs Arrable wth 6 acres wast Underwood & Shrubby past 1 part profitable cont Course Meadow overflowen in Winter 1 pt profitable	006000	184000 009000	195000	Sr Oliver St George 4		
286 A B	Ulick Bourke ,.	Mannusslin 2 Qurs A parcell of Arrable cont A thick underwood pasture 1 part profit containing	174000	051000	138000	Edmond Skerrett ≠		
295 A	Edm ^d Skerrett	Gortnagh Poney I Quarter A parcell of Arrable containing 4 acres wast	0040,.00	048000				

Co. Galway : Killcoonagh Parish : Clare Barony

No. of Refer- ence in ye Alpha- bett	Proprietors Names Anno: 1641	Denominations	Number of Acres unpro- ffitable	Numbr. of Acres pro- fittable	No. of profittable Acres disposed of on ye Acts	To whom soe disposed wth their Title whether by Decree, Certificate or Patent, References to ye Record thereof	No. of ye Book or Roll & of ye Page or Skin	No. of ye pfittable Acres remaining undisposed
В		A Turlogh & pt being profitable containing	059000	029000	770,.00	Sr Oliver St George L		
A B	James Dorcey	Shingunnagh r Qur A parcell of Arrable cont Underwood & Shrubby past part profitable cont	019000	043000	052000	Sr Oliver St George L		
292 B C	Edmund Skerrett	Ballycasey one ½ Qur Arrable containing	007000	028000	024000 }	Edmond Skerrett #		

Co. Galway: Killeynry¹ Parish: Clare Barony

347	Earle of Clanrickard & als Earle of Clanrickd & Car	Clownebeney 3½ Qurs whereof	1	ľ			p. 159
A B	Edm ^d Skerrett i Cart ½ a Cartron to Donagh	Good Arrable containing	009000	149000	151000	Sr Oliver St George 4	
C D	Reagh ô Hargidon	wast Bogg containing	011000		}		
	½ a Cartron to Tibbot Roch i Cartron to W ^m ffrench ½ a Cartron to Redm ^d o Hargidon one	versy in ye possession of Clowne- beney but claymed by ye Curat as Gleab containing		002000			
F	Cartron	Wast Boggy curragh cont	020,.000				
346	Earle of Clanrickard	Carromore r Qur Arrable & pasture 3 acres being wast containing	003000	074000	074000	Earle Clanrickard 1 qr W°	
345 A	Idem	Belagh I Qur A parcell of Arrable cont		0930,.00			
В		A parcell of Arrable & a contro- versie in ye possession of Belagh		002000			
	{	but claymed by ye Curat as		302.13.133			
С		A parcell of Arrable & a contro- versie in the possession of		001000	0980,.00	Earle Clanrickard 1 qr Wº	
		Bellagh but claymed by Cloone-					
D		A parcell of underwood & Shrubby pasture 1 pt profitable con-	003000	002,.0,.00			
		taining J			J		
344	James Darcey & pt & alias Redmd Mc Rickard &	Raphoy I Qu ^r whereof viz ^t					60
A	Redma Mo Hubbert & Jno Boy Mo Ulick &	A parcell of Arrable 4 Acres	004000	043000		Cr Oliver St Covered /	p. 160
В	The heires of John Begg Bourke ‡ p ^t	Parcell of Underwood & Shrubby	012000	006.,0,.00	049000	Sr Oliver St George 4	
343	Edm ^d Bourk M ^c ffeagh W.	Raphoy ye other Qur whereof					
A	Graynard Mc Hubbert Bourke Edmd Bourke	A Parcell of Arrable 2 Acres	002000	045000			
В	M° ffeath 3 pts Wm Granard M° Hubbert	being wast cont } A parcell of underwood & Shrubby	013000	007000	0620,.00	Sr Oliver St George 4	
	Bourke ‡ p ^t	pasture 3 part profitable 3 ad to itt		010000			
				The same of the sa	for p. 159 of text.		

Co. Galway : Killeynry Parish : Clare Barony

No. of								
Reference in ye Alpha- bett	Proprietors Names Anno: 1641	Denominations	Number of Acres unpro- fitable	Numbr. of Acres pro- fittable	No. of profittable Acres disposed of on ye Acts	To whom see disposed wth their Title whether by Decree, Certificate or Patent, References to ye Record thereof	No. of ye Book or Roll & of ye Page or Skin	No. of ye pfittable Acres remaining undisposed
341 A	Walter M ^c Rick ^d I Car. Edm ^d Groomagh M ^c Reymond I Cartron David Bane M ^c Henry one Cartron	Kirnan r Quarter whereof Underwood Stony past 1/2 part } profitable cont	170000	086000		*		
В	Edm ^d M ^o Rick ^d 1 Car	A Controversy ye possession whereof is claymed both by Killgarr & the Parish of Kill-coonagh & ye Quarter of Kirna in ye Parish of Killeynry being underwood and Stony pasture one third part profitable containing	0110,.00	0070,.00	093000	Sr Oliver St George 4		
	Earle Clanrickard	Rosseran Clownanasse Carrow- keele Carrantampill Carronakill- trasse Muckquored Carrowor- tonagh & Killhoyle are 8 Quarters whereof viz [‡]						p. 161
A B C		Good Arrable containing Bogg 1/30 pt profitable	020000	120,.000 001,.000 005,.000				
D E		Bogg 1/30 pt profitable containing Shrubby & Stony pasture † part profitable	070000	002200	1260,.00	John Briggs Carrowntample L Earle Clanrickard 8 qrs Wo		
F G H		Pasture \(\frac{2}{3} \) pts profitable Course Shrubby pasture \(\frac{1}{4} \) pt profitable containing A Bogg 1/40 pt profitable con-	042000	084,.2,.00		-		
K L M N		taining Bogg 1/30 pt profitable Bogg 1/30 pt profitable Tirlo 1/16 pt pfitable cont Tirlo 1 pt pfitable cont	038000 017000 007000 003000	001000 000200 001200 001000				
0		A parcell of thick Underwood & Shrubby pasture ‡ part profitable	645000	215000				
2		A Tirlo in common to the Lands		001.,0,.00	J			
		adjoyning in the Parishes Kill- coonagh Killeyney & Killkill*uy		219000	{ 068000 151000	Sr Oliver St George 4 Edmond Skerrett 4		p. 162
339	Earl Clanrickard	In Iland in controversy in ye possession of ye Earle of Clanrickard to ye pish of Killeynry belonging but claymed by Stephen Martin in ye Parish of Killantin containing by Estimacon		050000	050000	Earle Clanrickard		

Co. Galway: Kilnamannagh & Donapatrick Parish1: Clare Barony

265	James Rooth Darcey	Large 2 Quarters & a half being Arrable cont	450000	{ 060000 390000	Sr Oliver St George ∠ Sr Edmond Ormesby ∠
264 A		Carrowmore Qur A parcell of Arrable containing A Parke Fenced belonging to Sr Richa Blake and alsoe a Mill containing	163000	081000 017000 180000	Sr Edward Ormsby ∠ Edmond Cloran ∠ Earle Clanrickard 1 qrs W°

In the text this caption appears on pp. 162-4: on pp. 165-6 the caption is 'Killnamannagh' (Killnamannagh') Parish'. See entry 273 on p. 101 where Donapatrick is given as an alias of Kilnamannagh.

Co: Galway : Kilnamannagh & Donapatrick Parish¹ : Clare Barony

of fer- ice i ye oha- ett	Proprietors Names Anno: 1641	Denominations	Number of Acres unpro- flitable	Numbr. of Acres pro- fittable	No. of profittable Acres disposed of on ye Acts	To whom soe disposed wth their Title whether by Decree, Certificate or Patent, References to ye Record thereof	No. of ye Book or Roll & of ye Page or Skin	No. of ye pfittable Acres remaining undisposed
		Wast Bogg containing	014000	000000				
56	Edmund Skerrett 2 Cartrons Edm ^d Hackett Tibbot Hackett & Ulick Hacket the other 2 Cartrons	of the Qu ^{rs} of Ballenlabane being arrable containing	-	208000	2080.,00	Sr Edward Ormesby ∠		p. 16
8 A 3	Edm ⁴ Hackett I Cartron Tibbott Hacket I Cart	Cloone ½ a Quarter viz ^t A parcell of Arrable cont Wast Bogg containing	000000	124000	1240,.00	Sr Edward Ormesby ∠		
9	Rich ⁴ Darcey	Addardavane ½ a Qur Carrowkeele ½ Qur & Donatrick ½ Qur A parcell of Arrable cont A parcell of wast Bogg	026000	1570,.00	1570.,00	Sr Oliver St George ∠		
	Lough	Common between ye Qur of Addardavane the ½ Quartr of Monesella & ye 2 Quartrs of Ouldtarte						
	Robt Martin	Ouldtarte 2 Qurs being all arrable contain		180000	{ 161000 019000	Sr Edward Ormesby L Sr Oliver St George L		
1	Thomas Hacket Mc Shane	Downpatrick ½ Qur Arrable & pasture cont		039000	039000	Sr Oliver St George ∠		
0	W m Grana Bourk i Car Edmd Hackett i Cartron	In Carrowkeele ½ Qur all Arrable containing		028000	028,.000	Sr Oliver St George ∠		
		Carrocloonelane Qur being all Arrable cont			105000	Earle of Clanrickard I q ^I W ^o		
3	Edm ^d Bourke ½ Cartron Moyler Bourke ½ Cart W ^m Grana Bourk ½ Car & Ulick Bourk ½ Car	Killvolin 2 Quart ^{rs} being all Arrable containing		123000	123000	Sr Edw ⁴ Ormesby ∠		
4	Redm ^d Bourk M ^c Rickard 3 Cartrons Walter Bourk M ^c Rickard 3 Cartrons Davie Bourk 1 Cartron Edm ^d Bourk 2 Cartrons	Pollenahalle 3 Qurs being Arrable & Some good Shrubby pasture containing		395000	395000	Anthony Fallon ≠		
4	Ulick Bourk	Killdrum 2 Quarters being all arrable cont		277000	{ 241000 036000	Sr Edward Ormesby 4		p. 1
3	Earle of Clanrick ^d & Ulick Bourke	A Parcell in Comon between ye 4 Quarters of Bough in ye Parish of Killnamannagh als Donapatrick & ye Quarters of Skehunagh in ye pish of Killowr containing whereof there maybe 4 pt wast containing	09000	028000	007000 007000 014000	Sr Patrick Barnwell ‡ Dymphna Arthur & als ‡ Earle Clanrickard		4
2	Idem	A parcell of Heathy Mountaine in common between ye 4 Quarters of Beagh & ye 2 Quarters of Killdrum containing whereof there may be ½ pts wast concontaining	003,.0,.00	015.,0.,00	004000 003200 007200	Sr Patrick Barnwell & Dymphna Arthur & als & Earle Clanrickard		
1 (71) 3	Dominick Darcey	Beaghbegg & Qur A parcell of Arrable cont A parcell of wast Bog cont A parcell of Mountaine Land containing whereof \$ parts wast	059000	038000	136000 012000 075000	Robert Miller # Dymphna Arthur & als # Sr John Bourke Nomnee		
0		Difference between Beaghbegg & Gortanaba but in the possession of Gortnaba being Arr, cont		005000				

Co. Galway : Killnamannagh Parish : Clare Barony

No. of Reference in ye Alpha- bett	Proprietors Names Anno: 1641	Denominations	Number of Acres unpro- ffitable	Numbr. of Acres pro- fittable	No. of profittable Acres disposed of on ye Acts	To whom soe disposed wth their Title whether by Decree, Certificate or Patent, References to ye Record thereof	No. of ye Book or Roll & of ye Page or Skin	No. of ye pfittable Acres remaining undisposed	# #
262	Earle Clanrickard	A parcell of Land called Gortan- abba part of the 4 Quarters of Beagh wen payes Rent to ye Abby of Killnamannagh being Arrable containing		016000	016000	Earle Clanrickard			p. 165
270 A	Ulick Bourke	Rehennah i Cartron whereof A parcell of Arrable containing parcell of Mountain Land containing \$ wast	019000	042000	047000	Sr Edward Ormesby ∠			
269	Richard Dorcey	Rehengallan 1 Car being Arrable containing		029000	029000	Sr Edward Ormesby ∠			
268	Thomas Hackett Mº Shane	Monesella ½ Qur & a Cartron of Addardavore whereof A parcell of Arrable cont. Bogg in common between ye 2 Quarters of Keemeene & the Quarter of Monesella containing Controversie between Sr Henry Blake & Thomas Hackett Me Shane Plowland containing Turf Bogg in common between the Said parties 1/7 pt pfitable containing.	012000	175000 012000 014000	117000 0300.00 056000	Sr Edward Ormesby L Sr Oliver St George 4 Richard Martin 4			
	Rich ^d M ^c Thomas Hacket	Addardavaune i Car being Arrable containing		046000	046000	Sr Oliver St George 4			p. 166
[?267]	Earle Clanrickard	Killmeen 2 Quarters being Abby Land all Arrable containing		296000	296000	Earle Clanrickard 2 qrs Wo			
263 A B C	Idem	Cooleene 2 Quarters A parcell of Arrable cont A parcell of wast Bog cont Curvish wood containing whereof * wast	289000	520000	532000	Earle Clanrickard 2 qrs Wo			
abcde F.G H I. k. L	Earle of Clanrickard	Beagh 4 Quarters whereof A parcell of Arrable cont Turlogh \$ pts wast cont Parcell of Mountaine Land con- taining \$ pts wast	155000	509000 039000 060000					
M. N O P.Q.	}	Wast Bogg containing Pasturable wood containing * parts wast Parcell of wood containing 6/7	733000 152000 091000	038000	662000	Earle Clanrickard 4 qrs Wo			
S T		wast	011000	001,.0,.00					

Co. Galway: Lackagh Parish: Clare Barony

98		Polougharra 1 Quarter Arrable and		1070,.00			
	Rickard Bourk i Car Henry Bourk i Car	good pasture containing A Parcell of Heath pasture * parts)	07000	015000	122000	Thomas Sadler ∠ Dimphna Arthur & als ≠	p. 167
	Helly Bounk I Cai	profitable containing	07000	015000	001000	Didipina Fithat & als 4	

Co. Galway : Lackagh Parish : Clare Barony

No. of Refer- ence in ye Alpha- bett	Proprietors Names Anno: 1641	Denominations	Number of Acres unpro- fitable	Numbr. of Acres pro- fittable	No. of profittable Acres disposed of on ye Acts	To whom soe disposed wth their Title whether by Decree, Certificate or Patent, References to ye Record thereof	No. of ye Book or Roll & of ye Page or Skin	No. of ye pfittable Acres remaining undisposed
	Idem	Lackagh ½ a Qur Arrable and	4.6	112000	130000	Thomas Sadler ∠ Martin Blake ‡		*
A		Turlogh 1 part profitable and containing	035000	018000	}			
94 A	Earle of Clanrickard	Debra i Quarter arrable & good pasture mixt wth heath i/io past wast containing Two Turloghs & part pfitable	009000	089000	106000 {	George French & Earle Clanrickard 1 q ^r W ^o		
95 A B	Andrew Kirwan	Carnahoone & Meneniske r Qur\ Arrable & good pasture containing A parcell of Heathy pasture * parts profitable containing . Turlogh * part profitable con-	012000	037000	069000 {	James Browne ‡ Marcus Bodkin ‡		
D		taining	012000	006000	J			
[?97] A B	Earle of Clanrickard	Carrowbane & Cloysillough 2 Quarters arrable and good pasture containing A parcell of Rocky past § parts profit containing Course Heathy pasture § parts wast	005000	113000 010000 043000	} 166000 { 073000	Earle Clanrickard 2 qrs Wo George French & Jeoffrey Browne Nomnee		p. 168
88		Controversy between this Parish & Killmolan & pts profitable contain	009000	000810	0180,.00	Edmond Clorane 4		
90 <u>‡</u>		Controversy between this Parish & ye Parish of Annough Coone arrable containing		005000	005000	Thomas Sadler 4		
90	Gregory Noland	Carronrean I Qur Arrable mixt wth Some heathy pasture I/Io part wast containing	015000	136000	136.,000	Thomas Sadler 4		
92	Andrew Kirwan I Cart & a ½ Gregory Noland ½ Cartron	Knockdough ½ a Qu*	033000	069000	008000	Edmond Clorane L Thomas Sadler L		
91		Controversy between N° 9 & 8 Arrable cont		005000	005000	Thomas Sadler ∠		
100	Rick ^d Bourke Andrew Kirwan	Carrownonin t Qur being wth intermixt wth Some heath & Stony pasture & part wast containing	014.,0,.00	103000	103000	Edmond Cloran ∠ Sr John Bourke Nomnee		
93	Gregory Noland Andrew Kirwan	A Parcell of Land called ffarnalee 1 & 1/16 pt of the whole to Andrew Kirwan ye rest to Gregory Noland Arrable & pasture containing		019000	019000	Thomas Sadler ∠		p. 169
99 A B C	Patrick Darcy	Lackaghbeg 2 Qurs Arrable & good pasture containing A parcell of Heathy pasture *pts pts pfitable cont	009000	190000 018000 005000 006000	219000	Thomas Sadler 4		
	Church Land ,.	Three parcells of Land all arrable containing		008000	008,.000	Thomas Sadler		

Co. Galway : Lackagh Parish : Clare Barony

No. of Refer- ence in ye Alpha- bett	Proprietors Names Anno: 1641	Denominations	Number of Acres unpro- fitable	Numbr. of Acres pro- fittable	No. of profittable Acres disposed of on ye Acts	To whom soe disposed with their Title whether by Decree, Certificate or Patent, References to ye Record thereof	No. of ye Book or Roll & of ye Page or Skin	No. of ye pfittable Acres remaining undisposed
101	John Blake	Carroncullvoy & Corleene I Quart [†] & a ½ Quarter being part of ye 4 Quarters of Slewclare heathy pasture ¾ th pfit cont	036000	109000	109000	Thomas Sadler ∠		
102	Idem	Cackatone & Gortduffe I Qurbeing part of ye 4 Quartrs of Slewclare heathy pasture 3 pfit.	055000	110000	055000	Thomas Sadler ∠ Edmond Cloran ∠		
104	Walter Brown	Carnasherin & Knockenanewran I Quarter & a ½ being part of ye 4 Quarters of Slewclare arrable containing A parcell of heathy pasture ½ part profitable containing	82,.0,.00	049000	090000	Edmond Clorane 4		p. 170
103 A	John Blake	Carrowknockan ½ a Quart Arrable & good pasture cont A parcell of Abby Land of the Abby of Clare arrable		041000	049000	Edmond Clorane ∠		
A B C D E	Jnº & Nich [®] Blake	The ½ Towne Killtorroge being equall portions between John Blake & Nichs Blake only ye Castle & Mill and Garden-plott about I acre belonging wholy to Jno Blake arrable & pasture cont Another parcell of Arr. cont Three parcells of Bog pasture ½ profitable Turlogh ½ profitable cont A Parcell of Meadow containing Parcell of Moorish pasture ½ profitable cont	024000	016000 008000 003000 004000 024000	219000	Thomas Sadler ∠		
130		Loughaneger i Cart & a ½ arrable)	*	038000	038000	Thomas Sadler ∠		
A	10	& good pasture containing A parcell of Bogg 1/16 profitable cont	043000	005000	005000	Thomas Sadler ∠		
A B C D E		Liscannan & Gortfadda 5 Cartrons arr. & pasture containing A parcell of Bog 1/10 part profitable containing A parcell of Bog 1/20 part profitable containing A parcell of wet Land ½ profitable. A parcell of pasturable wood A parcell of Course Curragh 1/20 part profitable containing	018000 141000 010000 040000	192.,0.,00 002.,0.,00 008.,0.,00 010.,0.,00 007.,0.,00 002.,0.,00	221000	Earle Clanrickard W° George French ≠		p. 171
105 A B	Sr Rich ^d Blake Sr Robuck Lynch	Grange 6 Quarters being Abby Lauds of the Abby of Knockmoy in Equall portions between Sr Richd Blake & Sr Robuck Lynch without Division being Arrable & good pasture containing A Dry Mountain mixt wth Some Shrubs & Rocks & part profitable containing A parcell of Rocks & pt profitable	1267000	527000	150000 327000 447000 004000	Marcus Lynch ‡ Thomas Linch & als ‡ Robert Blake ‡ plus		
C	m - 60-1-1	Two parcells of Turlogh 1 pt	47000	003000				
	These 6 Quartrs are counted a Parish by it Self	profitable containing }						

Co. Galway : Clare Parish : Clare Barony

No. of Refer- ence in ye Alpha- bett	Proprietors Names Anno: 1641	Denominations	Number of Acres unpro- ffitable	Numbr. of Acres pro- fittable	No. of profittable Acres disposed of on ye Acts	To whom see disposed wth their Title whether by Decree, Certificate or Patent, References to ye Record thereof	No. of ye Book or Roll & of ye Page or Skin	No. of ye pfittable Acres remaining undisposed
126 A	Andrew Kirwan John Blake William Blake	The 3 Cartrons Coolekerry 1 Cartron & a half to W m Bourke fiz John the other Cartron & a ½ in equall parts between Andrew Kirwan and Jnº Blake this part is Claymed by Andrew Kirwan being arrable & good pasture containing. A parcell of Heathy past ½ profit-	006000	119000	018000	Thomas Sadler \(\sum_\) Bryan Magennis \(\pm\) John Shea \(\pm\)		p. 172
В	-	able containing \(\int \) Turlogh \(\frac{1}{2} \) pfitable contain \(\)	002.,0,,00	002.,01,00	J			
127	John Blake	The other Cartron of ye Qur of Coolekerry arrab and good pasture cont		041000	041000	Thomas Sadler 4		
128 A B	Earle of Clanrickard	Knockbe r Quarter being one of ye 6 Quarters of Clare good pasture cont Two parcells of Bog 1/2 part profitable containing A parcell of Low ground 1/2 profitable	013000	203000	217000	Earle Clanrickard 1 qr W°		
		able containing f	011.000	011000				
129 A	Sr Dominick Brown	Roanemore I Qur Arrable con- taining		142000 002½000	154000	Geoffry Browne ∠		
B C D E		4 Small parcells of Land claymed for ye Abby of Clare Arrable containing		004000				
1291		A parcell of Land in common between No 3, 4, 11 Arrable & good pasture cont	000000	018000	018000	Thomas Sadler 4		p. 173
132 A B	Rich ^d Bourke Andrew Kirwan in Mortgadge	Lafallyreaw 2 Qu ^{rs} arrable & pasture mixt w th Some heath 1/20 wast containing A Small parcell of Church Land containing 4 parcells of Land of the Abby of	013000	250000 001000 007000	258000	Edmond Cloran∠		
133	Andrew Kirwan Gregory Noland	Mulloghotry & Carreny I Quarter 2pts to Andrew Kirwan ye other 2 part to Gregory Noland arrable mixt wth Some heathy pasture 1/12 pt wast cont	16.,000	178,.000	178000	Thomas Sadler∠		
135	Gregory Noland	Lecarrowbegg ½ a Quarter arr. & pasture cont		053000	068000	Thomas Sadler∠		
A		A parcell of Arrable lying in ye Bogg containing		015000				
131	Andrew Kirwan Gregory Noland	Lecarrowmore ½ Qur 1 Cartron to Andrew Kirwan the other to Gregory Noland Arrable containing		093000	086000	Thomas Sadler∠ Edward Cloran∠		
A	Angue III	A parcell of Bogg 1/10 pt profitable containing	0240,.00	003000]			
134	Common	Parcell between Nº 6,7,8 Arr. & wet Land \(\frac{1}{3}\) wt cont	009000	0180,.00	018000	Thomas Sadler∠		
136		Bogg in Common between 6,7,8	422000	015000	015000	Thomas Sadler 4		p.174

Co. Galway : Clare Parish : Clare Barony

No. of Refer- ence in ye Alpha- bett	Proprietors Names Anno: 1641	Denominations	Number of Acres unpro- fitable	Numbr. of Acres pro- fittable	No. of profittable Acres disposed of on ye Acts	To whom soe disposed with their Title whether by Decree, Certificate or Patent, References to ye Record thereof	No, of ye Book or Roll & of ye Page or Skin	No. of ye pfittable Acres remaining undisposed
130	Earle of Clanrickard	The ½ Qur of ye Qur of Comen Arrable & good pasture con-		158000				
A B		taining A parcell of Bogg 1/10 pro A parcell of Heathy past 1/3 part	058000	006000				
С		profitable contain A parcell of Abby Land of the		009000				
D		Abby of Clare Arrable A parcell of Wett Land by ye	023,.000	023000				
E		River Side ½ profitable A parcell of Bog 1/30 part profit-	025,.000	001000	288.,0.,00	Earle Clanrickard ½ qr Wo		
F		$\left\{\begin{array}{c c} able \ containing & \dots \\ A \ parcell \ of \ wett \ Land \ \frac{1}{2} \ profitable \end{array}\right\}$	028000	0280.,00				
G		$\left\{ \begin{array}{ccc} \text{containing} & \dots & \dots \\ \text{A parcell of Curragh 1/10 p}^t \end{array} \right\}$	006000	001000				
1		profitable containing A peell of Curragh 1/10 profit	023000	002000				
H		A parcell of wett Land 1 profitable containing	005000	005000				
K	A.	A parcell of wett Land 1 profitable containing	021000	022000			1	
L		A parcell of Bogg 1/30 pt profit-	740000	026000				
124	Earle of Clanrickard	The other half Quarter of y° Quarter of Commen being part of y° 6 Quarters of Clare Arrable & good pasture containing		128000	128000	Earle Clanrickard ½ qr W°		
122	Idem	Cargowne 1 Quarter being of ye 6 Quarters of Clare Arrable &		113000	1			p. 175
CA		Two parcells of Rocky Land 1/10	0090.,00	001000	} 133000	Earle Clanrickard 1 qr W°		
В		part profitable cont Parcell of wett pasture ½ profit- able containing	018000	019000		Ulick Bourke W		
121	Earle of Clanrickard	of ye Abby of Clare Arrable & meadow cont		056000	0560,.00	Earle Clanrickard W°		
123	Idem	Carrowkeele I Qur part of ye 6 Quarters of Clare Arr. & pasture cont Two parcells of Rocks 1 part profitable cont	006000	105000	106000	Earle Clanrickard 1 qr W°		
1	Bog in Comon	Betweene No 13, 14, 15, 1/20 part	277000	015000	015000	Thomas Sadler 4		
119	Sr Dominick Brown	profitable S One Quarter & a half of y ^a 2 Ouarters of Cloonecaven Arrable	021,.0,.00	152.,2,,00	1			
		mixt wth Some Rocks & pt wast wast						
В		A parcell of Stony pasture ½ wast containing	025000	025000	247000 {	Hugh Molloy ≠		
С		A parcell of Rocky pasture } part } profitable contain	040000	010000		Jeffery Browne Nom***		
D		A parcell of Meadow overflown in Winter & pt wast containing	006000	042000			D-22- 1	
E		A pcell of Moorish pasture $\frac{1}{3}$ p ^t profitable containing	005000	003000		1 2		
F	C. D. W. I. D.	A peell of Bogg 1/40 th	444000	011200	J			
118	Sr Dominick Brown	of ye 2 Qurs of Clonecaven arrable & good pasture only about 8 acres of wast Rocks containing	008000	046000	046000	Hugh Molloy ≄		p. 176
115	Earle of Clanrickard	Langastr 1 Quarter being part of ye 6 Quarters of Clare Arrable & pasture containing		1260.,00	16000	Earle Clanrickard 1 qr W°		

Co. Galway: Clare Parish: Clare Barony

No. of Refer- ence in ye Alpha- bett	Proprietors Names Anno: 1641	Denominations	Number of Acres unpro- fitable	Numbr. of Acres pro- fittable	No. of profittable Acres disposed of on ye Acts	To whom soe disposed wth their Title whether by Decree, Certificate or Patent, References to ye Record thereof	No. of ye Book or Roll & of ye Page or Skin	No. of ye pfittable Acres remaining undisposed
A		A parcell of Rocks \(\frac{1}{2}th\) part profitable cont \(\therefore\). A parcell of Shrubby & Rocky pasture \(\frac{1}{2}\) part profitable containing \(\therefore\).	007000	002000				* /
17 A		Controversie between N° 13,15, 19 on ye one Side & N° 17, 18 on ye other Side Arrable and good pasture containing A parcell of Rocky pasture 1 part profitable cont	016000	006000	011000	Hugh Molloy ≠		
A A B C		Controversie a pcell of Land between N° 19, 22 Killtullaghin y° Parish of Arranmore arr. cont A parcell of Arrable mixt wth Some Shrubs & Rocks ¾ parts profitable cont	003000	015000 006000 007000 003000	021000	Thomas Sadler ∠ Dymphna Arthur & als ‡		
114 A B	Earle Clanrickard	Clangue being pt of ye 6 Quarters of Clare Arrable & good pasture cont Parcell of Arrable cont Course Shrubby & Rocky pasture for pt profitable containing of More to be added	072000	106000 016000 022000	001000	Thomas Sadler ∠ Earle Clanrickard 1 q ^r W ^o		p. 17
113 В	Walter Browne The heires of James Browne This Qur of the Parish of Oranmore	Logdecan I Qur and half a Quarter to Walter Brown ye other half Qr to ye heires of James Brown Arrab and good pasture cont. A parcell of Heathy pasture mixt wth Some Arrable & pts profitable containing A parcell of Course Shrubby & Rocky pasture 4 pt profitable containing A Turlogh & profitable containing.	012.,000 043000 005000	088000 032000 014000	027000 103000	S [‡] James Cuffe ∠ Patrick Linch ≠		
112 A B	Walter Brown & ye heires of James Browne 1/2 Car to Walter Brown 1/2 Car to James Brown	Carnafinney I Car being Arrable & pasture } A parcell of Rock Land containing pt profitable A Turlogh ½ profitable		083000	89000 {	Patrick Linch ≠ Hugh Maddin ≠		ž. V
109 A B		5 Cartrons & 2 of a Cartron of the two Quarters of Lisarvell Arrable & pasture cont A parcell of Heathy and Rocky pasture 1 pt profit . A Parcell of Course Heathy & Rocky pasture 1 pt pro	128000	073000	146000 001000	Hugh Molloy #		p. 17
A B	Sr Dominick Brown	A Cartron and ye \(\frac{1}{3} \) of a Cartron of ye two Quarters of Lisarvell Arrable & good pasture containing	040000	051000	079000 001000	Hugh Molloy ≄ plus		

Co. Galway : Clare Parish : Clare Barony

No. of Refer- ence in ye Alpha- bett	Proprietors Names Anno: 1641	Denominations	Number of Acres unpro- fitable	Numbr. of Acres pro- fittable	No. of profittable Acres disposed of on ye Acts	To whom soe disposed wth their Title whether by Decree, Certificate or Patent, References to ye Record thereof	No. of ye Book or Roll & of ye Page or Skin	No, of ye pfittable Acres remaining undisposed
108	Common	A Parcell of Land between N° 25 & 26 Rocky Lands ½ profitable cont	008000	009000	008000	Hugh Molloy ≄ plus		
111	Common,	A Parcell of Heathy & Moorish pasture past between N° 25, 26	035000	018000	018000	Hugh Molloy ≠		
110	Common	A Parcell of Turlogh between N° }	085000	043000	042000	Hugh Molloy #		
	John Blake and Nicholas Blake	The Town of Ballymacroa 4 Quarters being equall porcons between Jnº & Nich® Blake Arr & good pasture cont		227000	227000	Walter Blake ≠		
A		A Parcell of Dry Mountain 1 part }	615000	205000	7			p. 179
В		A Parcell of Rocky Pasture 1 pt	012000	004000	233000	Walter Blake ≠		
С		Two Parcells of Shrubby & Rocky	038000	011000	233000	Walter Diake 4		
D		pasture ½ profit A Parcell of Course Rocks & heath } part profitable containing	058000	013000]			

Co. Galway: Annaghdoone¹ Parish: Clare Barony

163	Earle of S ^t Albans & Clan- rickard	Shankill I Qur & ½ the Quarter part thereof of ye Revenue of the Abbathie of Annaghdoone & the ½ quarter pt of the Revenue of the Nunerie of Killcrevant Arrable pasture & Bogg wth two Small Ilands in Lough Carribb containing					
A		The profitable thereof 1/20 part	010000	206000		D 1 01 11 1 - 1 0 1 170	p. 180
BC	٠	wast containing The Bog 1/10 pt profitable The Ilands being woody pasture † pt profitable	550000	061000	272000 {	Earle Clanrickard 1 q ^r & ½ W ^o Ulick Bourke W	
164	Sr Robuck Lynch Bart	Rinnaghard I Qur arrable and pasture & Bog wth five very Small Ilands in Lough Carribb	*				
D	}	The profitable thereof 1/16 part wast containing	008000	114000	120000	AB of Tuam 1 qr	
E F G	-	The Bog \(\frac{1}{2}\) part profit \(\therefore\). The Ilands \(\frac{1}{2}\) profit cont \(\therefore\). A Strong Castle & Bawne upon ye \(\therefore\) Lough Side in good repair	010000	002000			
165	Thomas Cayrke	Ballyleegh I Qur Arrable pasture & Bog					
Н		The profitable thereof 1/16 part wast containing	009000	102000	100000	Nicco Bermingham ≠	
1		The Bog \(\frac{1}{8}\) pt profitable	035000	007000	009,.000	Thomas Hackett 4	
166		Cotteian r Cartron Arrable & pasture and Bogg					
K		The profitable part 1/20 wast	004000	063000	065000	Thomas Hackett ≠	
L		The Bogg 1/10 part profit con-	012000	002000			
			1 'Annagh	doon' in captions of	on pp. 179 & 180 of	text.	

Co. Galway : Annaghdoone Parish : Clare Barony

-					p.		1	
No. of Refer- ence in ye Alpha- bett	Proprietors Names Anno: 1641	Denominations	Number of Acres unpro- fitable	Numbr. of Acres pro- fittable	No. of profittable Acres disposed of on ye Acts	To whom soe disposed wth their Title whether by Decree, Certificate or Patent, References to ye Record thereof	No. of ye Book or Roll & of ye Page or Skin	No. of ye pfittable Acres remaining undisposed
170	Sr Robuck Lynch Bart	Killtarmon I Qur Arrable & pasture and an underwood The profitable containing The Underwood ½ wast cont	033000	025000	059000	Thomas Hackett ≠		p. 181
169	Earl of St Albans and Clanrickard	The Scite of ye Black-Abby of Annaghdoone Arrable Land containing		005000	005000 {	S ^z Henry Linch ‡ Earle Clanrickard		
168	Idem	The Scite of Minister Pheaum of Annaghdoone Arrable Land containing		003000	003000	Sr Henry Linch #		
175 O P	Sr Robuck Lynch	Ardevogh I Qur arrable pasture & Bog The profitable thereof cont Bogg I/IO part profitable	056000	096000	102.,0,.00	Thomas Hackett ≠		
176	Idem	Derrineglasse ½ a Cartron a pasturable Small Derry Woody pasture wth a Small Quantity of Bog intermixt ½ wast	022000	022000	022,.000	Thomas Hackett ≠		
178	Sr Robuck Lynch	Cloareske ½ a Cartron Arrable & pasture 1/20 part wast containing	002,,0.,00	040000	040000	Thomas Hackett ≠		
)62 Q R S	S ⁷ Robuck Lynch	Loggbuy I Qur of the 5 Quarters of Cloanboe Arrable & pasture & a Coppice or Undr wood & Bog The profitable thereof cont The Coppice or underwood ½ wast containing The Bog I/I2 part profitable	081000	045000 081200 006000	133000	Thomas Hackett \$\pm\$		p. 182
161 T V W	Sr Robuck Lynch	Loughnegur one other Quarter of ye 5 Qurs of Cloanbao Arrable & Pasture & a coppice or underwood or bog The profitable thereof cont The Bog 1/12 part profitable The Coppice or Underwood ½ wast	012000 15000	021000 001000 015000	038000	Coll W™ Legg ∠		
160 W X	Sr Robuck Lynch	Carroonecoor one other Quarter of ye 5 Qurs of Clonboa Arrable pasture & Bogg . The profitable pt thereof Bogg 1/12 pt profitable	053000	089000	072000 015000 007000	Coll W M Legg L Dymphna Arthur & als \$ Hugh Molloy \$\pm\$		
159 Y Z	Sr Robuck Lynch	Athergall one Qur of these 5 Quartrs of Cloanboa Arrable & pasture & Bog The profitable thereof cont Bogg ½ pt profitable cont	077000	066000 008000	074000	Coll W™ Legg ∠		
185 A B	Idem	The Castle Qur of Clonboa Arrable and pasture alsoe a Bogg The profitable part thereof Bog 1/20 pt profitable cont	126000	068000	074000 001000	Coll Wm Legg L		
		A Large Parcell of Bog in Comon to these 5 Quarters of Clonboa						
158	Rickard Bourke 3 Cartrons John Lynch 1 Cartron in Common	Craigg I Quarter Arrable & pasture wth Bogg & wett Curragh						p. 183
E F		The profitable thereof cont Bogg & Curragh 1/12 part profit- able containing	165000	043000	058,.0,.00	Col Wm Legg ∠		

Co. Galway: Annaghdoone Parish: Clare Barony

-	the state of the s					All services and the services and the services are services as the services are services and the services are services and the services are services as the services are services and the services are services are services and the services are services a		***
No of Refer- ence in ye Alpha- bett	Proprietors Names Anno: 1641	Denominations	Number of Acres unpro- ffitable	Numbr. of Acres pro- fittable	No. of profittable Acres disposed of on ye Acts	To whom soe disposed wth their Title whether by Decree, Certificate or Patent, References to ye Record thereof	No. of ye Book or Roll & of ye Page or Skin	No, of ye pfittable Acres remaining undisposed
179	Sr Robuck Lynch Bart	Lissintagortmore 3 Cartrons Arrable & woody pasture intermixt & Bog						
G H		The profitable thereof 1/16 pt wast containing The Bog 1/12 part profitable containing	003000	055000	057000	Thomas Hackett \$\psi\$		
	Sr Robuck Lynch Baronet	The Castle Quarter of Dromgriffin Arrable pasture 1/20 pt wast containing	004000	073000				
		A parcell of Common belonging to this Quarter & ye next 3 following Quarter profit Land containing		033000	120000	Coll Wm Legg L plus		
II		A parcell of Bog likewise in common to this Castle Qur & those 3 next following Quarters 1/12 profitable Land containing	0600.,00	015000				
193	Sr Robuck Lynch Baronett	Molloghodrome i Cartron of ye Quarter of Pheraghmore Arrable & pasture containing		023000	023000	W™ Legg ∠		
194	Sr Robuck Lynch 3 Shane Mc Hen. Bourk 3	Pollinsinnagh & a Cartron of ye Ouarter of Pherraghmore		031000	031000	Martin Skerrett #		p. 184
195	Shane Mc Hen. Bourk	Arrable & pasture containing Gortinpishy & a Cartron of the Qur of Pherraghmore arrable & pasture containing		018.,0.,00	018000	Martin Skerrett ≄		
196	Moyler Bourke	Gort Roa ½ a Quartr of yo Quarter of Pherraghmore Arrable & pasture containing		035000	035000	Coll Wm Legg ∠		
197	Sr Robuck Lynch Baronett	Cair Owen I Qur Arrable & pasture I/20 pt of ye whole wast cont	003000	075000	075000	Coll W™ Legg ∠		
192	Idem	Tomgarrane I Qur Arrable & pasture part whereof full of Bushes and Stones I/20 part of ye whole wast containing	007000	137.,0.,00	137000	Coll W™ Legg ∠		
190	Sr Robuck Lynch Bart Andrew Kirwan Esqr in Common in Equall parts Comon of Bog	Carrowbegg Lisduffe & Kill-	010000	195000	{ 195000 008000	Coll W ^m Legg ∠ George French ‡		
	Earle of S ^t Albans and Clanrickard	cloynagh containing Killcloynagh & a Quarter of Carrandollagh parcell of yo Abbathie of Annaghdoone aforesaid arrable & pasture concontaining		092000	0920.,00	Earle Clanrickard ½ qr Wº		
187	Earle of St Albans and Clanrickard	Abbathy of Annaghdoone		115.,0,,00	115000	Earle Clanrickard W° Sr Henry Linch W		p. 185
183	Sr Robuck Lynch 3 Cartrons	Arrable & pasture containing J Maze 1 Qu ¹ arr. intermixt and Bogg	(4)	115000				
R	Andrew Darcey the Castle Cartron .	. The profitable thereof 1/20 part wast containing	A l	076000	080000	Coll W™ Legg ∠		
S		The Bog 1/12 part profit. cont .	. 032000	004000	5 009000	Roger Dulchanty #		

Co. Galway: Annaghdoone Parish: Clare Barony

No. of Reference in ye Alpha- bett	Proprietors Names Anno: 1641	Denominations	Number of Acres unpro- fitable	Numbr. of Acres pro- fittable	No. of profittable Acres disposed of on ye Acts	To whom see disposed wth their Title whether by Decree, Certificate or Patent, References to ye Record thereof	No. of ye Book or Roll & of ye Page or Skin	No. of ye pfittable Acres remaining undisposed
148	Sr Robuck Lynch	Cloanlennane Lissinvourr I Qur Arrable & pasture intermixt Somewhat Bushy Stony &						
v		Boggy The profitable thereof 1/16 part	003000	045000	7 047000	Coll W™ Legg ∠		*
W	260	wast containing S Bogg 1/12 part profitable	043000	004000	002000	Roger Dulchanty ≠	-	
	Idem	Cloanlennane Cair 1 Quarter Arrable and pasture intermixt & Bog						
X		The profitable part thereof 1/16 part wast	004000	067000	} 070000	Martin Skerrett 4		
Y		Bogg 1/12 part profitable	037000	003000	5 0,0.10.100	marcin oxericut 4		
181		Tonamaze i Quarter Arrable & pasture intermixt and a Bogg						
Z		The profitable thereof 1/16 part wast containing	003000	049000	045000	Coll W™ Legg ∠		
A		Bog 1/12 pt profitable cont	071000	007000	001,.0,.00	plus		
177	Idem	Lissintagartheg I Cartron Arrable					1	
В		and pasture and Bog The profitable thereof containing		018000				p. 186
С		Bogg 1/12 part profitable	023000	002000	020000	Martin Skerrett		
182		Annagh i Quarter Arrable & Pasture intermixt w th Rocks &						
В		Bogg The profitable thereof \(\frac{1}{3} \) part wast \(\)	047000	096000) 060000	Coll Wm Legg		
С		Bog1/12 part profitable containing	060,.000	007000	54000	Sr James Cuffe∠		
188	Earle of St Albans and Clanrickard	Grangebegg 2 Quarters parcells of the revenue of the Abbathie of Annaghdoone aforesaid Arrable						
F		pasture and Bogg The profitable thereof 1/20 part	008000	170000	171000	Sr Henry Linch ≠		
G		wast containing	012000	001,.0,.00				
	Sr Robuck Lynch	Ballrobucke 2 Quarters undivided Arrable & pasture and a very Small quantitie of Bogg 1/18 part of ye whole wast containing	038000	653000	670000	John O Neile #		
M		The first controversie cont		016.,0,,00				
N		The Second controversie		011000				1
199	Sr Robuck Lynch Bart & Andrew Kirwan Esqr in Common	Carooreeagh r Qur Arrable & pasture one Quarter Rough Land 1/20 pt of the whole wast cont	360,.00	682300	260000 230000 102000 090000	John O Neile # Anthony Magennis # Martin Kirowan # Theobald Butler #		p. 187
139	Andrew Kirwan	Carroontemple 1 Qur of Craige- bulline Cooley Arrable & pas- ture & Bog & a Small Curragh with a Turlogh						
K L		The profitable thereof Cont Bog & wett Curragh 1/12 pt]	142000	168000	196000 {	John Briggs ∠		
Q M		profitable containing } Turlogh 1 wast cont	015200	015200	1	Anthony Mc Cooge W		
		A large Dwelling House with Stone walls &c						
N		The Ruinous walls of a little old Chappell						
0	le .	The Ruins of a little Castle			1)			

Co. Galway : Annaghdoone Parish : Clare Barony

			- 1				[]	. A
No. of Refer- ence in ye Alpha- bett	Proprietors Names Anno: 1641	Denominations	Number of Acres unpro- ffitable	Numbr. of Acres pro- fittable	No. of profittable Acres disposed of on ye Acts	To whom see disposed wth their Title whether by Decree, Certificate or Patent, References to ye Record thereof	No. of ye Book or Roll & of ye Page or Skin	No. of ye pfittable Acres remaining undisposed
P Q R	Andrew Kirwan	A Cartron & a half in ye half Quarter of Craigballinecolly Arable & pasture & Bog and Turlogh The profitable thereof cont Bog 1/12 part profitable A Grist Mill & Tucking Mill under one Roofe	007000	072000 001000	073000	John Briggs &		
P Q 155	Gregory Nowland Esqr Gregory Nowland	A parcell of ye ½ Cartron of Craigballinecolly Arr. & pasture and Bogg The profitable thereof cont Bog 1/12 pt profitable . The other Parcell of the ½ Cartron of Craigballincolly Arrable pas-	003000	012000	012000	John Briggs ∠		p. 188
P Q		ture and Turlogh The profitable thereof Tirlogh ½ profitable cont	008000	030000	039000	John Briggs 4		
142	Andrew Kirwan Esq ^r	Crossbarr i Car parcell of ye Lands of Craigballinecooly Arrab and pasture containing		073000	0730,.00	Thomas Sadler 4		
143	Gregory Nowland	Crossbarr one Cart of ye Lands of Criagballynecoolly Arrable & pasture containing	000000	044000	044000	Thomas Sadler Z		
141	Gregory Nowland Esqr	Gortronnorbuy one Small parcell of Arrable & pasture cont		007000	007000	Thomas Sadler 4		
140	Andrew Kirwan	Gortcoonnorbuy one Small parcell of Arrable and pasture containing		007000	007000	Thomas Sadler 4		
152	Idem	Slievefine Arrable & pasture ½ a Quarter 1/20 part wast cont	006000	129000	130000	Thomas Sadler 4		
151	Gregory Nowlane	Slievefine ½ Quartr Arrable & pasture 1/20 pt profitable containing	003000	073000	070000	Thomas Sadler ∠ John Briggs ∠		
144	Andrew Kirwan Esqr	Carranriagh ½ a Qur Arrable and pasture intermixt 1/20 part of the whole wast	008000	154000	154000	John Hurd ∠		p. 189
155	Andrew Kirwan Esq ^r	Rathcoone i Qur Arrable & pas- ture intermixt containing		188000	075000 079000 001000	John Hurd ∠ plus		
150	Earle of St Albans and	Killgill I Quartr parcell of ye)						
	Clanrickard	Revenue of Annaghdoone afore- said Arrable & pasture cont		198000	198000 {	Earle Clanrickard I qr W° Ulick Bourke W		
146	Sr Robuck Lynch Baronet	Carroon Roane i Qur Arrable & pasture a great part thereof very Course Land & part wast containing	033000	133000	080000 {	Bryan Mohan ‡ John Linch ffz Geoffrey ‡ Marcus & Bridgett Bodkin ‡ Ulick Bourke W		
147	Idem	Cloamore r Cartron Arrable and pasture intermixt containing		028000	028000 {	Martin Skerrett # Marcus & Alexandr Bodkin #		
148	Thomas Bourk Esqr	Kilcale ½ a Quarter Arr. & pasture }		057000	057000 {	Marcus & Alexandr Bodkin ≠ Sr John Bourke Nomnee		
149	Idem	Carngeynneen i Quarter Arrable & pasture intermixt cont		160000	{ 041000 119000	John Briggs ∠ Arthur Upton ∠ Sr John Bourke Nomace		
200	Thomas Bourk	Ardaneagh i Qur Arrable & pas-		215000	215000	John Briggs Z		

Co. Galway: Annaghdoone Parish: Clare Barony

No. of Reference in ye Alpha- bett	Proprietors Names Anno: 1641	Denominations	Number of Acres unpro- fitable	Numbr. of Acres pro- fittable	No. of profittable Acres disposed of on ye Acts	To whom soe disposed wth their Title whether by Decree, Certificate or Patent, References to ye Record thereof	No. of ye Book or Roll & of ye Page or Skin	No. of ye pfittable Acres remaining undisposed
201	Idem	Bonnonagh ½ a Qur Arrable and pasture intermixt containing		081000	081.,0.,00	Martin Blake ≠		
202	Sr Robuck Lynch Bart & Wm Tellevy Common in equall pts	Garriduffe Bonnonagh ½ a Quarter Arrable & pasture intermixt 1/20 part of ye whole wast	005000	085000	\[\begin{pmatrix} 035000 \\ 046000 \\ 004000 \end{pmatrix} \]	John Bodkin ≄ Martin Blake ≄ George French ≄		, , p. 190
[?203]	Sr Robuck Lynch Bart & Thomas Bourk Esqr Comon in equall parts	Tarman 2 Quarters undivided Arrable & pasture intermixt containing		210000	{ 105000	Elizabeth Taaffe # Sr Thomas Newcomen # George French #		
205	Edmund Skerrett Esqr	Bonhewley r Qur Arrable & } pasture intermixt containing }		134000	084000	W ^m Bourk ≠		
204	Idem	Bonhewley r Qur Arrable & bushy pasture intermixt containing		177000	227000	Sr Thomas Newcomen \$\pm\$		
208	Idem	Cairledane 1 Qu ^r Arrable & pas- ture intermixt containing		152000	152000	Barnaby Birne #		
207	Idem	The Castle Quarter of Cair Morris Arrable & pasture intermixt cont		0680.,00	0680,.00	Barnaby Birne #		
206	Idem	Gortcorgatt 1 Quarter Arrable and pasture intermixt cont		102000	102000	Barnaby Birne ≠		
209	Edmund Skerrett Esq ^r	Kilterbrynnane I Qur Arrable & }		131000	131000	Barnaby Birne #		
210	Idem	Craigglaishe I Quarter Arrable & } pasture intermixt containing		123000	123000	Barnaby Birne #		p. 191
211	Idem	Corkeangh I Quart and pasture }		107000	107000	John Kirwan ≄		
212	Idem	Ballinlon I Quartr Arrable & pasture intermixt containing		125000	125000	John Kirwan ≄		
213	Idem	Clondreaugh r Quarter Arrable and pasture intermixt cont		120000	120000	John Kirwan ≄		
214	S ^r Robuck Lynch Bar ^t Edmund ô Heine John Joyce	Breggry 4 Quarters undivided Arrable intermixt containing		357000	{ 178000 157000 022000	Wm Shaw # ST Thomas Newcoman # plus		
	The Heires of Peter ffrench an Orphan	Cargine i Quarter pasturable underwood Some part stony						
v W		Bogg	184000	142000				
x		Bog 1/10 part profitable	056000	006000	1	Lord Colloony 4		1/
Z		A Small parcell of Gleabe whereon doe Stand the ruinous walls of a decayed Chappell within which Some burials have been lately made containing	*	001000	333000	Lord Concony 2	P.	
338		Baltiheile i Qu* 5/6 parts whereof Arrable & pasture and pasturable Coppice or underwood and Bogg						p. 192
A B		The profitable part thereof The Coppice or underwood ½ wast containing	046.,0.,00	272000 046000	200000	St Oliver St George 4		
C D E		Bogg I/Io part profitable A Grist Mill in repaire Large Dwelling House win Stone Walls in repaire	0200,.00	002000	121000	John Bodkin≠		

Co. Galway: Annaghdoone Parish: Clare Barony

No. of Refer- ence in ye Alpha- bett	Proprietors Names Anno: 1641	Denominations .	Number of Acres unpro- ffitable	Numbr. of Acres pro- fittable	No. of profittable Acres disposed of on ye Acts	To whom see disposed wth their Title whether by Decree, Certificate or Patent, References to ye Record thereof	No. of ye Book or Roll & of ye Page or Skin	No. of ye pfittable Acres remaining undisposed
334	Stephen Skerrett	Farrengevennagh & part of a Quarter of Ballyheile aforesaid Arrable & pasture and Meadow containing	,	029000	029,.0,.00	John Bodkin ≠		
333	Edmund Skerrett Esq [†] James Darcey Redm ^d M ^c Hubbert & Redmund M ^c Rickard I Cartron in common in equall p ^{ts} Edm ^d ô Heine of Ballynenagh I Cart. & a half & Owen ô Heine \(\frac{1}{2}\) a Cartron in Common Turlagh ô Heine	Cairgall r Quarter Arrable & pasture and Meadow containing		293000	293000	Sr Oliver St George 4		
332	Rory ô Heine James Oge Darcey Esqr	Killmurry 3 Cartr. Arrable &						p. 193
Н	James ogo zarosy zoq	pasture & Bog The profitable thereof 1/16 part	004.,0.,00	062000	062000	Sr Oliver St George L		(*//=/**
I	Ħ	wast containing Bogg I/20 part profitable containing	016.,000	00320				
331	Edmund Skerrett	Ballyrickard 3 Cartrons Arrable	2					
K		and pasture intermixt & Bog The profitable thereof 1/16 part	006000	099000		G. Oli Ct C /		
L		wast containing § Bog 1/20 pt profitable	017000	001000	100000	Sr Oliver St George Z		
336	Ulick Mc Shane Bourk of Castle Hackett	Ballyconlagh I Quarter & a half 5 Cart thereof Arrable & pasture containing		215000	215000	John Bodkin≠		
335	Flan ô Heine	Laghleagh ye Sixth Cartron of Ballyconleagh Arrable & pasture intermixt		031000	031000	John Bodkin ≠		
191	Ulick Mc Shane Bourke an Orphan	Lugganvoghannon ‡ of a Cartron parcell of youarter of Tonny-garrane Arrable and pasture intermixt 1/20 part wast containing	01000	032000	032000	W™ Legg ∠		
171	Thomas Cuirke	Gortard a Small Cartron parcell of the Quarter of Ardeverghy Arrable Land containing		006300	007000	Martin Skerrett ≠		p. 19
168	Idem	Cloghoolnaghagh 1 a Cartron Arrable Land peell of ye Quarter of Kiltarnan containing		017000	017000	Martin Skerrett ≠		
174	Thomas Cuirck	Acregarr Arrable Land a Small parcell of ye Quarter of Ardevoghy containing		oor1.000	001200	Martin Skerrett ≉		
179	Idem	Gortsheenneene Arrable Land an- other Small parcell of yo Quarter of Ardevoghy containing		0001.0001	001,.0,.00	Martin Skerrett ≄		
172	Idem	Cloghwoollnaghee one other Small parcell of ye Quarter of Ardevoghy Arrable Land containing		001000	001.,0,,00	Martin Skerrett ≄		

Co. Galway: Commer Parish: Clare Barony

No. of Refer- ence in ye Alpha- bett	Proprietors Names Anno: 1641	Denominations	Number of Acres unpro- fitable	Numbr. of Acres pro- fittable	No. of profittable Acres disposed of on ye Acts	To whom soe disposed wth their Title whether by Decree, Certificate or Patent, References to ye Record thereof	No. of ye Book or Roll & of ye Page or Skin	No. of ye pfittable Acres remaining undisposed
481	Earle of Clanrickard Arch Bpp of Tuam in right of his See	Two Closes of Church Land of good Arrable & pasture being Gleab containing		007000	007000	Earle Clanrickard ** AB Tuam		p. 195
48	Rich ^d Bourke Tibbott M ^c Thomas Bourk	Cloughan ½ a Qur of Land of good Arrable & pasture (vizt) Rick ^d Bourk 4 parts Tibbott Mo Thomas 5 parts		055000	055000	Coll W™ Legg ∠	9	
47	Walter Bourke & Rickd Bourke	Curramore ½ Qur of Land Arrable & pasture having these pro- prietors vizt Rick ^a Bourke and Walter Bourk have 4 parts & Dony o Marcho hath 5 pts		0421000	043000	Coll W™ Legg ∠		
55	Walter Bourk 5 parts	Peake 1 Quarter of Arrable & \		202000	077000	Coll. W m Legg L		
00	Rick ⁴ Bourk 4 parts	pasture cont			125000	Thomas Hackett ≠		
56	Thomas ô Donoley	Darrane 2 Quarters of Arrable & } pasture cont		132000	132000	Coll W m Legg 4		
60	Earle of Clanrickard	Caragar I Quarter of Arrable & }		064000	0640.,00	Earle Clanrickard I qr W°		
A	Idem	Carabegg r Quart of good arrable & pasture the other profits A Corne Milne belonging to ye Town of Carefiny		000180	081000	Earle Clanrickard 1 qr Wo		
B C D		One Fishing Wear called Carrana- manning						p. 196
F G H		More one Milne belonging to Rich4 Bourk				*		
57	Earle of Clanrickard	Carrowreagh I Qur of Arrable & }	005000	123.,0.,00	123000	Earle Clanrickard 1 qr Wo		
58	Rick ^d Bourke	Tawnagh ½ a Cartron of Land ¼ pt wast cont	005000	017000	017000	Wm Legg ∠		
61		Lisnoplay I Quarter of good			023000	Patrick Nolan #		
	h part Rickd Bourk h part Rickd Coroan h part	arrable Land having these pro-		046000	046000	Sr Henry Linch ≰		
64	Andrew Lynch & als 3 Cartrons Miler Duffe ½ a Cart Sr Robuck Lynch	Carnacrash I Quart of Arrable & pasture Land amongst these proprietors Arrable inclosed		158000	1			A.
	John Mc Henry & Ülick Mc Shane have the other	More Arrable containing		154000	312000	Patrick Nolan ≰		
42 15	Rick ^d Bourk 4 p ^{ts} Tibbott & Rick ^d M ^c Thomas	Ramore 2 Quarters of good Arrable		256000	242000 }	William Skerrett ≠		
Б	Tibbott & Rick" Me Inomas	& pasture Land More good Arrable and pasture Land not inclosed More Bog of weh 1/15 profitable		500000	242000	Sr Henry Linch # Patrick Nolan # Will. Skerrett #		
		Cont	332000	024000	349000	S* John Bourke Nomnee		
62	Earle of Clanrickard	Bodkelene i Quart of good Arrable & pasture Land containing		065000	065000	Earle Clanrickard I qr Wº		p. 197

Co. Galway: Commer Parish: Clare Barony

No. of Refer- ence in ye Alpha- bett	Proprietors Names Anno: 1641	Denominations	Number of Acres unpro- fitable	Numbr. of Acres pro- fittable	No. of profittable Acres disposed of on ye Acts	To whom soe disposed wth their Title whether by Decree, Certificate or Patent, References to ye Record thereof	No, of ye Book or Roll & of ye Page or Skin	No. of ye pfittable Acres remaining undisposed
46	Edmund M° Ulick Bourk † part Rick M° Edm Bourke † part Edm Onoloy † part	Cahernaknafert r Quarter of good Arrable and pasture Land amongst these proprietors viz ^t containing		073000	036,.200	Patrick Nolan ≠ Sr Henry Linch ≠		
45	Earle of Clanrickard	Caherepleene I Quartr of Arrable & pasture Land profitable 1/12 part wast Cont	006000	069000	069000	Earle Clanrickard 1 qr W°		
63	Andrew Lynch 3 Cart. Moyler Duffe ½ a Cart. Sr Robuck Lynch John Mc Henry Ulick Mc Shane Acart. 2 Cart.	Lismule I Quarter of good Arrable & pasture Land having these proprietrs vizt		134000	134,.000	Patrick Nolan #		•
43	Rick ^d Bourk & als Rick ^d Bourke 4 parts Tibott M ^e Thomas and Rick ^d M ^e Thomas 5 p ¹⁸	Clumkeene ½ a Quartr of good Arrable & pasture containing amongst these proprietors vizt		285000	066.,000 033000 150000	Patrick Nolan ♯ Sr Henry Linch ♯ Nicco Bermingham ♯		
		More underwood being * wast More one parcell of Bogg r/ro part profitable containing	039000	019000	058000	Dominick Roch qr Sr John Bourke Nomnes		
49	Rick ^d Bourke of Commer et alias 4 p ^{ts} Walter Bourke 2 p ^{ts} and a half and Davy O Moroho 2½ parts	Caromary I Quarter of Land arrable all but I/Io part Stony & unprofitable amongst proprietors in 9 parts to be divided vizt this must have 1 part of a Cartron out of N° 20. A peece of Bogg containing	077000	100000	100,.0.,00	W™ Legg ∠		
50	Rick ^d Bourke ½ a Qu ^r Rick ^d M ^c W ^m Bourke & Miles M ^c W ^m Bourk ½ a Quarter Davy Brown 1 Cartron w ^{ch} is measured by it self Edm ^d o Moroho one Cartron & ½ p ^t of a Cartron Walter M ^c Miles Bourke & Roger Lenaghan have y ^c rest	Carnamoe & Caraboy 2 Quarters of good Arrable & pasture amongst these proprietors viz¹		017200	152000	Coll W n Legg ∠		p. 198
	Davy Boy			115000	115000	Coll W M Legg 4		
54	Rick ^d Bourk Edm ^d M ^e William Rick ^d M ^e Edmund ½ a Quarter and Andrew Lynch Robuck Lynch and Rick ^d M ^e Thomas Ulick M ^e William John M ^e Henry John M ^e Thomas & Thomas M ^e William have y ^e rest all but			275000	275000	John Linch Fitz Geoffery ≄		
53	Andrew Lynch all but Tibot Mc Thomas 1/16 part	hath containing in all Trenelare ½ part of ye Town Land of Kilcorive of Arrable & pasture cont		259000	259000	John Linch fiz Geoffry ≠		p. 199
52	Rick ^d Bourk ½ & als & Rick ^d M ^c Tho. Bourk Tibot M ^c Thomas Bourk & Edm ^d M ^c W ^m Bourk	Threneaghter \$\frac{1}{3}\$ of ye Town Land of Kilcorive part unprofitable mixt wth Stones being amongst these proprietors		354000	354000	John Linch Fitz Geoffery ≄		

Co. Galway: Commer Parish: Clare Barony

No. of Refer- ence in ye Alpha- bett	Proprietors Names Anno: 1641	Denominations	Number of Acres unpro- fitable	Numbr. of Acres pro- fittable	No. of profittable Acres disposed of on ye Acts	To whom see disposed wth their Title whether by Decree, Certificate or Patent, References to ye Record thereof	No. of ye Book or Roll & of ye Page or Skin	No. of ye pfittable Acres remaining undisposed
44		A Great Turlogh in this Parish cast up wth ye Same Parish being dry in ye Summer and valued by the Measure to be but ½ pt profitable but may be duly valued at ½ part profitable & doth contain	514000	255000	170000	Martin Skerrett ≠ Earle Clanrickard		
		These Acres are computed by Coghlans Survey the Book of Reference being doubtful		16				

County Galway: Belclare Tuam Parish: Clare Barony

223	See of Tuam	~ ~		090000	1)		p. 200
A		Heathy $\frac{2}{3}$ pts profitable Bogg in common to ye Sd Quarter	007000	016000	106000	AB Tuam 1 qr	
224		and the other two next adjoyning	152000				
222	Idem	Trinecroy r Quarter Arrable containing		069000		T.	
D		A peece of Gleab cont A peece of Meddow		002000	075000	AB of Tuam 1 qr	
В		A parcell of overflowne pasture	21,000	021.000	J		Y CONTRACTOR
221	See of Tuam	Belladunellie i Quartr cont 1/12	011000	131000]	AB of Tuam 1 qr	
L		A Turlogh & profitable containing	014000	005000	} 136000		
220	Idem	Tolgerie i Quarter containing 1/12 }	009000	102.,0.,00	102000	AB of Tuam 1 qt	
219	John Mc Edmd Bourk 1 Cart Rickd Mc Edmd a Cart. &	Rossinie i Quarter being a part of ve Parish of Tuam containing	15000	135000			
	dof a Cartron Rickd Bourke dof a Car. Sr Dom.	1/10 pt wast	23	133.10.100	165000	Sr James Cuffe 4 Jeffery Browne Nomnee	
	Brown 1/12	Turlogh 4 part profitable	90000	030000	3 013000	Jenery Browne Non-	
218	Sr Dominick Brown & John M° Hubert & & David Boy &	Killeenebeg 🖁 of a Qur containing		051000	051000	Martin Blake ♯	
217	Rick ^d Bourke	Killeenemore 3 Qurs & 1 of a		129000)		
F		Quart. containing	032000	225000	353000	Martin Blake ≠ plus	· ·
F		Bellagh 1 Qur containing		066000			p. 201
G		Profitable Shrubbs	074 0 00	030000	141000	Martin Blake #	p. 201
	Dean of Tuam	Levally I Cartron cont	014000	046000	001000	plus	
233	Dean of Tuam	A peice in variance between N° }		049000	055000	D of Tuam 1 Cart.	
232	John Mc Hu. Flaherty & Rickd Oge Bourke	Cahirhugh I Quart or rather 3½ Cartrons whereof 1/12 pt wast	08000	091000	091000	Sr James Cuffe 4	
231	See of Tuam	Carrownodane als Fodan i Quarti		062000	062000	AB Tuam r qr	
230	Idem	Carrowtowell one Quarter containing 1/12 pt wast	07000	076000	076000	AB Tuam 1 q ^r	


County Galway: Belclare Tuam Parish: Clare Barony

-			1				1	
No. of Refer- ence in ye Alpha- bett	Proprietors Names Anno: 1641	Denominations	Number of Acres unpro- ffitable	Numbr. of Acres pro- fittable	No. of profittable Acres disposed of on ye Acts	To whom soe disposed with their Title whether by Decree, Certificate or Patent, References to ye Record thereof	No. of ye Book or Roll & of ye Page or Skin	No. of ye pfittable Acres remaining undisposed
229	Sr Dom. Brown	Poleturke ½ a Qur containing		034000	034000 {	John Bodkin ≠ Jeoffery Browne Nom ^{nee}		
²²⁵ I	Idem	Carrowbane 1 Quart ^r Arrable & Stony pasture ½ profitable containing Heath w th what peeces are Linked	04000	048000	073000	John Bodkin ≠		
		thereto 3 parts profitable			J			
226		A Turlogh in Common 1 part profitable to No 14, 17, 21, 22, 31, 32	60000	030000	030000	John Bodkin≉		
228	Sr Dom. Brown	Lefalakeele 7 Cartrons Arrable containing	00000	057000	057000 {	John Bodkin≠ Jeoffrey Browne Nom ^{nee}		
234		Ballaghbane † of a Quarter 1/10 pt } wast containing	13000	119000	} 131000	John Bodkin≄		p. 202
В		A parcell of Shrubs ‡ profitable	03000	12000	J			
239	Edm ^d Skerret	Lefalakeele i Cartron Arrable containing		010,.0,.00	010.,0,,00	John Bodkin ≠		
240	S [‡] Dom. Browne	Glanora I Quarter Arrable con-		038000	038000 {	John Bodkin≠ Geoffery Browne Nomnee		
227	Idem	Carroward 1 Qur containing }		027000	027.,000 {	John Bodkin ≠ Geoffery Browne Nomnee		
242	Redm ^d Bourke	Carrowbeg I Quartr Arrable containing		049000	049000	John Bodkin ≄		
236	Rick ^d Bourke	Garrane 3 of a Quartrs 1 pt profitable containing	20000	140000	140,.000	Martin Blake #		
216	Walter Bourk	Carroweogh ½ a Qur ½ pt wast	009000	066000	1	W C DVI /		
A		containing	14000	021000	040000	Martin Blake # John Bodkin #		
	Redm ^d Bourk	Clonamore ½ a Qur containing		0360.,00	036000	John Bodkin ≠ Sr Patrick Barnwell ≠		
215		Carrowneherick I Quarter con- taining I/7 part wast A variance between it & Begery of ye pish of Annacoone	012000	075000	060,,0,,00	Sr Edward Ormesby 4 Sr Patrick Barnwell 4		
238	David & Walter Bourke	Carrowncarhinie i Quarter containing i/io pt wast	11.,0.,00	100000	100000	S ^r Patrick Barnwell ≠		p. 203
249	Idem	Monyhoghan Qur cont. 1/10 pt profitable	10000	097000	097000	S [‡] Patrick Barnwell ≠		
241	Redmund Bourke	Cahirgaive 1 Qur containing 1/12 }	04000	043000	043,.000	John Bodkin #		
247		Tobberreighan 1 Qur containing }	04000	054000	054000 {	John Bodkin ‡ Sr Patrick Barnwell ‡		
246	Idem	Turloghbegg 3 Car. containing No 33 of this 117	117000	076000	076000	John Bodkin≰		
245	Idem	. Carrowreagh 1 Qu' containing \		058.,000	1			
A		Arrable Another peece of Arrable		0360,.00	100000	John Bodkin ≄		
C B		A peece of Heath ½ profit Another peece of Arrable adjoyning to ye first & included within that No of Acres No 33 of this 117	018000	019000	0130,.00	Šr Patrick Barnwell \$		

Co. Galway: Belclare Tuam Parish: Clare Barony

No. of Reference in ye Alpha- bett	Proprietors Names Anno: 1641	Denominations	Number of Acres unpro- ffitable	Numbr. of Acres pro- fittable	No. of profittable Acres disposed of on ye Acts	To whom soe disposed wth their Title whether by Decree, Certificate or Patent, References to ye Record thereof	No. of ye Book or Roll & of ye Page or Skin	No. of ye pfittable Acres remaining undisposed
244 A M	See of Tuam	Keggalla 2 Quarters containing Heath ½ profitable cont Wast Bogg in Controversie to N° 31, 32 & 33	046000	228000	27500	AB of Tuam 2 Qrs		
248	Edm ⁴ Bourke ² / ₅ of a Car. Ulick M ^c Walter Bourk 1 Cart. & ¹ / ₅ S ^r Dom. Brown 1 Car & ¹ / ₅ and Edm ⁴ Skerrett all y ⁶ rest	Bellaghcarde cont 1/12 part wast	04000	044000	044000 {	John Bodkin ≠ Sr Patrick Barnwell ≠		
261		Sillan 4 Quarters represents a peece of Arrable containing The rest of ye Arrable of ye Said 4 Quarters cont A peece of Meadow cont Wast Bogg containing A variance between Kilcally & the Parish of Kilbenon	282000	199	471000	Sr Edward Ormesby ∠		p. 204

Ex. p. W. H. Clk. in ye Qt Rts.



Barony of Clon McNowne

containing parishes of

	KILLALLAGION	* *			12
175	CLONETOSKERT 1		**		12
1	KILLCLOONY		**	**	12
12	KILLGERRILL				13

¹ See also Clontuskert par. in Longford barony, p. 194

Co. Galway : Killallagton Parish : Cloone McNowne 1/2 Barony

No. of Refer- ence in ye Alpha- bett	Proprietors Names Anno: 1841	Denominations .	Number of Acres unpro- ffitable	Numbr. of Acres pro- fittable	No. of profittable Acres disposed of on ye Acts	To whom soe disposed wth their Title whether by Decree, Certificate or Patent, References to ye Record thereof	No. of ye Book or Roll & of ye Page or Skin	No. of ye pfittable Acres remaining undisposed
I A B	John & Laughlin Donnellan	Coultymorogh I qr Arrable & pasture 3 Acres wast Bog 1/30 profitable Course bog 1/20 profitable	003000 114000 056000	297000 004000 003000	106000	Nicho Ayleward ≠ } John Donnellan ≠		p. 205
A B C D E	John & Lawghlin Donnellan	Ballylyoge & Lurgabughter 1 Qu ¹ Arrable Arrable Curough bog 1/15 profitable Pasturable bog 1/40 profit Arrable	115000	068000 100000 008000 003200 006000	185000	John Donnellan ≄		
3 A B	Anth. Brabson	Parke ½ Quarter Arrable and Pasture Course pasture ½ profitable Course Bogg 1/15 profitable	005000	070000	073000	John Donnellan ≠		
4 A B	Walter Relly 1 C. [O'Kelly] 1 Thomas Relly 1 C.	Cloonkeene ½ qur Arrable & Pasture	012000 067000	164000 001200 001200	065000 012000 017000 067000 006000	John Eyres Esqe≠ John Donnellan≠		
5 A	Anth. Brabson	Lurga yº other ½ qu² Arrable & Pasture 3 Acres wast Bogg 1/30 profitable	003000 051000	104000	106,.0,.00	John Donnellan ≠		
6	Waltr Relly [O'Kelly] ¹ † Cartron	Clonkeene ye other ½ qr			1			*
Α	Edw ^d Relly 1½ Cartron	Arrable and Pasture Bog 1/15 profitable	054000	150000	067000 002000 030000 014000	Bryan Lorcan \$\pm\$ John Donnellan \$\pm\$ Loughlin Donnellan \$\pm\$ John Dollan \$\pm\$		
7	John & Laughlin Donnellan	Thorinard 1 Qur) 040000	Maw. Thompson 4		p. 206
A B	Anth. Brabson ½ q ^r	Arrable & pasture Mountain wett ½ profit Bog 1/15 profitable	068,.0,.00	178000 009300 002100				
B C D		Gleab Land	004000	006000	196.,000	John Donnellan ≠		
8 A	John & Laughlin Donnellan	Liscalane and Gortenevolin 2 Cartrons belonging to ye Qur Bracklone Arrable & pasture Bog 1/10 profitable	024,,000	143000	145000	John Donnellan ≠ Duke of Ormond ∠		

¹ See Headfort book of S. & D., Killallaghtan par., p. 1 where Walter McThomas McConner O'Kelly is returned as proprietor.

Co. Galway: Killallagton Parish: Cloone Mc Nowne 1 Barony

No. of Reference in ye Alpha- bett	Proprietors Names Anno: 1641	Denominations	Number of Acres unpro- fitable	Numbr. of Acres pro- fittable	No. of profittable Acres disposed of on ye Acts	To whom soe disposed wth their Title whether by Decree, Certificate or Patent, References to ye Record thereof	No. of ye Book or Roll & of ye Page or Skin	No. of ye pfittable Acres remanling undisposed
9 A B	John Donnellan	Toregh the other ½ qur Arrable and pasture	023000	182000 001100 003000	049000 137000 186.,000	Loughlin Donnellan ≠ John Donnellan ≠ Duke of Ormond ∠		*
A D B & C E F G		Balledonallan 3½ qrs Arrable & pasture mixt wth Small Boggs 4 acres wast Course Bogg 1/30 profitable In Controversie between these 3½ qurs and the ½ qur of west Balledonallan Turf Bog 2 parcells 1/30 profit Three parcells of Bog 1/30 profit	04000 034000 035000 007000	181000 001000 002000 001000 001000	186000	John Donnellan ≄		
A B	Anth. Brabson	Lackagh I Cartron belonging to ye quarter of Lackanimy in ye Parish of Aghrim	27000 2000	034000		Acres Set of on yo next Side		p. 207
	×	this Cartron and Carisyly } D is Mountain ½ profit	010000	002000	047000	John Donnellane ≠		P. 207
A B C D	Teige Oge Kelly of Aghrim	Clogh Me keelis I qr Arrable & pasture	054000	208000 002000 002000 002000 002000	216000	Duke of Ormond∠		
13 A B	John Donnellan Esq.1	West Balledonallan ½ qur Arrable & pasture	007000	078000 007200 000200	086000	John Donnellan≠		
A B	The Same ¹	Syly r Cartron belonging to the qur of Lockanuny Arrable and pasture		037000 008000 011000	017000	John Donnellan ♯ James Hiffernane ♯		
14 B	Laughlin Donnellan	Roan I Cartron belonging to yo qr of Lackaniny in yo Parish of Agherin Arrable and Pasture 4 Acres wast Bog 1/20 profitable	004000	071000 000020	071000	John Donnellan ≠		

¹ Blank in text. Names supplied from Headfort book of survey and distribution.

Co. Galway: Killallagton Parish: Cloone M° Nowne Barony

No. of Refer- ence in ye Alpha- bett	Proprietors Names Anno: 1641	Denominations	Number of Acres unpro- ffitable	Numbr. of Acres pro- fittable	No, of profittable Acres disposed of on ye Acts	To whom soe disposed wth their Title whether by Decree, Certificate or Patent, References to ye Record thereof	No. of ye Book or Roll & of ye Page or Skin	No. of ye pfittable Acres remaining undisposed
A B C	Anthony Brabazon	Tormore I Cartron belonging to ye Quarter of Tormore Arrable and Pasture Course pasture ½ profit Another parcell of Course Pasture ½ profitable Controversie between this Cartron and the qur of Ballamabilly ½ profit	003000 02000	067000 001000 000200	069000	Acres Set of on yo next Side John Donnellan Duke of Ormond		p. 208
ABCD E	Ea. of Clanrickard	Ballamabilly r qr Arrable and Pasture Bog 4 pcells r/20 profitable A parcell in Controversie between this qur and the qr of Glandagorden Parish of Killyon r pro	076000	293000	301000	Earle Clanrickard 1 qr W°		
17	Rich ^d Martin ¹ of a q ^r and ¹ Edm ^d Kelly ¹ & ¹ of a quarter	Killaghmore I q ^r Arrable & Pasture Course Pasture I/10 profit Bogg I/20 profitable Bogg in Controversie between this qu ^r and y ^e q ^r of Glanagarden I/20 pro	008000 152000 026000 015000	360000 017000 001000 001000	379000	Edmund Donnellan #		
18 ABC D	John Donnellan {	Gortenehone i C. belonging to ye qr of Tormore Arrable and Pasture Course Mountain 3 pcels 1 profitable Bog Turf Small parcell	038000	044000 009000 001000	001000	James Hiffernan ≄ Peirce Butler ≄		
ABC D E	John Donnellan Esq. ¹	Lissetrim and Cappesegill 2 C.s belonging to q ⁷ of Tormore Arrable and pasture Parcells 3 of Mountain Pasture 1/10 profitable Pasture Course 1 profit Course Bogg	028000 005010 003000	115000 003000 002000 003000	123000	John Donnellan ≠		
20 A B	John & Laughlin Donnellan	Bearneboy I Cartron belonging to ye qr of Lackanimy Parish of Aghrim Arrable	035,.0.,00	038,.000	042000	Duke of Ormond ∠ John Donnellan ≄		p. 209
21 A B	Laughlin Kelly Esq*	Sylihane † quarter Arrable Course Bogy Mountain 1/10 profitable Turfe Bog	128000	12000	138000	Duke of Ormond #		

¹ Blank in text. Names supplied from Headfort book of survey and distribution.

Co. Galway : Killallagton Parish : Cloone M. Nowne 1 Barony

No. of Reference in ye Alpha- bett	Proprietors Names Anno: 1641	Denominations	Number of Acres unpro- fitable	Numbr. of Acres pro- fittable	No. of profittable Acres disposed of on ye Acts	To whom soe disposed wth their Title whether by Decree, Certificate or Patent, References to ye Record thereof	No. of ye Book or Roll & of ye Page or Skin	No. of ye pfittable Acres remaining undisposed
22 A	Ea. Clanrickard	Ballenclogh I qr Arrable & pasture mixt wth Small Bogs Io* may be allowed for wast A parcell in Controversie between this & New Castle parish of Aghrim } profit	010000	238000	241000	Earle Clanrickard 1 qr Wº	*1* * g	at I to the
23 A	Laughlin Kelly ‡ qr Daniell Mc Reagh ‡ John Mc Reagh and Teige Mc Reagh ‡ Laughlin Mc Reagh & Teig Mc Reagh ‡	Reaghall I qr Arrable and Pasture wth Some Small Turf Boggs 8ª allowed for wast Bog I/20 profitable	008000	504000 002I00 506I00	506000	Duke of Ormond ∠		
A B C D	Laughlin Kelly Esq ^r	Killoghboy ½ qu² Arrable and Pasture Course pasture ½ profitable Turf Bog r/r2 profitable Course pasture mixt wth Shrubby wood ½ profit Small parcell of Turf Bog	040000 008000 029000	126000 008000 001000 004000	140000	Duke of Ormond ∠		
25 A	Daniell Mc Reagh	Liss Duffe and Lismaceely 2 Cartrons belonging to ye qur of Killoghboy	003000	149000 005000		Acres Sett of on ye other Side		p. 210
B C D		le profitable Boggy pasture in Controversie between this & the quart of Killaghmore le pro Another parcell in Controversie between this le qr and ye qur of Killaghmore le profitable another parcell in Controversie betwixt this le qr & the qr of Cornownoy Parish of Killconnell Course pasture le profitable	002000	000200	158000	David Roch ≠		
E		Another parcell of Course pastur }	005000	158000				
26 A	Edmund Kelly	Ballentobber I Car. belonging to ye quarter of Clanekellis Arrable and pasture	36000	043000	047000	James Hiffernon ≠ Redmond Magrath ≠	[Acres]	John Trench ⊗
27 A	Anth. Brabson	Gortnesunsheogh I Cartron belonging to ye qur of Clonekellis Arrable and Pasture Boggy Pasture mixt wth Shrubby wood 1 profit	12000	033000	035000	Redmond Magrath #		John Trench ⊗

Co. Galway : Killallagton Parish : Cloone Mo Nowne & Barony

No. of Refer- ence in ye Alpha- bett	Proprietors Names Anno: 1641	Denominations	Number of Acres unpro- fitable	Numbr. of Acres pro- fittable	No. of profittable Acres disposed of on ye Acts	To whom soe disposed wth their Title whether by Decree, Certificate or Patent, References to ye Record thereof	No. of ye Book or Roll & of ye Page or Skin	No. of ye pfittable Acres remaining undisposed
A B C D	Edmund Kelly { of Lisnebaltagh {	Gorteteor r Cart belonging to the qu* of Clonekellis Arrable mixt wth Shrubs and Course Pasture 1/10 wast Course pasture profitable Bogg 1/30 profitable Parcell in Controversie between this Cartron and Gortnesunsheogh	005000 015000 010000 001000	048000 002000 001000 001000	052000	Redmond Magrath ≉	[Acres]	John Trench ⊗
29 A B C D E	Teige ô Daly	Clonekellis i Cart Arrable mixt wth Shrubby pasture 1/10 wast Course pasture ½ profitable Bog 1/15 profitable Bog 1/30 profitable A parcell in Controversie betwixt this Cart and ye ½ qr of Killanie 1/30 profit	06000 03000 03000 19000	060000 003000 000200 000200	006000	Edm ⁴ Donnellan et als ≠ Redmond Magrath ≠		p. 211 John Trench ⊗
30		Bogg in Common to all the Lands adjoyning 1/50 profitable	357000	007000	007000	Edmund Donnellan #		

Co. Galway : Cloonetoskert 1 Parish : Cloone Mc Nowne 1 Barony

r A	Anth. Brabson {	Ardrenny ½ Qur Arrable & Pasture Parcell of Bogg	039.,0,,00	2400,.00	243000	Nicholas Ayleward #	p. 212
				243000			
2	Ea. Clanrickard & C	Killerin 2 qu ^{rs}		1			
Α	Jn° & Laughlin } C Donnellan John Kelly 5 C. & ½ C	Arrable and pasture 10 wast	010.,0,.00	716000	126000 271000 017000	Coll Carey Dillon 4 Peeter Pelly #	
D	Walter Kelly & C. & & of a Cartron	A Parcell of Turff Bogg 1/10	033000	003200	5	Nichalas Automobile	
	flerdoragh Brasill als Teige	prontable		719200	041000	Nicholas Ayleward ≠ John Horane ≠	
	o Kelly ½ C. ½ & ¼ of a } Cart Daniell me Rogan ½ C			J	119000	John Donnellan 4	
3	Anth. Brabson	Ballendolahan I qr				*	
3 A B	{	Arrable and Pasture Bogg 1/20 profitable	031,.0,.00	2100,.00	001000 146000 065000 }	Teige Daley # Miles Bourke et als #	
				212000			
4	Anth. Brabson	Carrowcule ½ qu ¹ Arrable & good Pasture		119000		Taire Delay 4	
A	\ \ \ \ \ \	Parcell in Controversy betwixt]			001000	Teige Daley ≠	
		this ½ qr & ye qr of Crossconnell	001000	002000	120000	Nicho. Archdeacon #	
			18	121000			
	2		1	Also rendered Clonetosi	nert (p. 212 in te	xt).	

Co. Galway: Clonetoskert Parish: Cloone Mc Nowne Barony

No of Refer- ence in ye Alpha- bett	Proprietors Names Anno: 1641	Denominations	Number of Acres unpro- ffitable	Numbr. of Acres pro- fittable	No. of profittable Acres disposed of on ye Acts	To whom see disposed wth their Title whether by Decree, Certificate or Patent, References to ye Record thereof	No. of ye Book or Roll & of ye Page or Skin	No. of ye pfittable Acres remaning undisposed
5 A B C	John Donnellan } ½ ½ & ½ of a Cartron John Kelly ½ Cart John Bodkin ½ a C. & ¾ of ¼ of a Cartron w ^{ch} is ½ Cart. more then the ½ quarter	Lisnarvagh ½ q ^r	0160,.00	106000 001000	066000	Nicholas Archdeacon ≄ Miles Bourke et als ≄		*
6 A B	John Donnellan 1 Cartron ½ & ½ of a Cart John Bodkin ½ qr Malrowny Dolan ½ & ½ C. Walter Kelly 1/16 pt of a C. woh is 1/10 of a C. more then a quarter	Carrowmore 1 q ^r	051000	150000	152000	Nicholas Archdeacon #		
7	John Donnallan § of ½ of a Cartron John Larues § Cart	Carrowculebegg ½ qr Arrable & Pasture		050000	0500.,00	Nicholas Archdeacon ≄		p. 213
8	Anth. Brabson I qr & ‡ of a Cart	Arrable and Pasture mixt wth Some Boggs }	12000	510000	073000	Peeter Pelly ≠ John M° Bryan Kelly ≠ Hector Vaughan △		
9	John 2 ½ C Jnô Bodkin ½ ⅓ & ½ C Mallrowny Dolan ⅓ of a Cartron Margrett Kelly ½ C. }	Crosseconnell I qr Arrable & Shrubby pasture		173000	\[\begin{pmatrix} 003000 \\ 151000 \\ 019000 \\ 173000 \end{pmatrix}	Teige Daley ≠ Nicholas Archdeacon ≠ John Eyres ∠ Duke of Ormond ∠		
A B C	Earle Clanrickard {	Clontoskert 5 half qrs Ryole ½ qr Dorry ½ qr Cuppagh ½ qr Clonaslormagh ½ qr Bally- now ½ qr Arrable mixt wth many Shrubbs 1/25 wast Meadow overflown mixt wth course pasture ½ wast A parcell of Meadow ½ wast	21000 36000 07000	505000	549000	Earle Clanrickard 2 qrs & ½ Wo		
ĬĬ	L ⁴ Clanmorris als Cornelius Kelly I½ q ^r Connor M ^c Hugh ô Kelly ¾ C. Owen M ^c Donnell Kelly ¾ of a Cartron Jn ^o Bodkin ¾ C.	Arrable mixt wth Shrubby pasture	24000	576000	\[\begin{array}{cccccccccccccccccccccccccccccccccccc	Coll Carey Dillon 4 W M Kelly 4 Daniell Kelly 4 Sr Thomas Newcomen 4 James Kelly 4 Earle Clanrickard 1 qr & 1/2 Wo		
A B	John Donnellan 1½ C. Walter Kelly 2 C. s Teige Bane ô Kelly 1½ Cartron Murtogh Oge ô Kelly 1 Cartron	Vochery 3 half qrs Arrable & Pasture Bogg intermixt with Hills course pasture } pro Controversie betwixt this qr & Aghram Parish Bog 1/20 profitable	71000	352000 011000	373000	Marcus Lynch ≠		p. 214

Headfort book of survey and distribution has Donnell Bohelagh mc Donell mc Kegan.

Co. Galway : Clonetoskert Parish : Cloone M. Nowne 1 Barony

No. of Refer- ence in ye Alpha- bett	Proprietors Names Anno: 1641	Denominations	Number of Acres unpro- flitable	Numbr. of Acres pro- fittable	No. of profittable Acres disposed of on ye Acts	To whom soe disposed wth their Title whether by Decree, Certificate or Patent, References to ye Record thereof	No. of ye Book or Roll & of ye Page or Skin	No. of ye püttable Acres remaining undisposed
C & D E F		Arrable two parcells of Bogg 1/20 profitable	31000	001200	0010,.00	Plus	*	
A B C D	John Kelly I Cart Jn° Coffy 3% Cart Donnagh Coffy 3% Cartron	Tuam-cattrin 2 qrs Arrable 3 wast Course woody pasture profitable Bogg pasturable 1/50 pro. Meadow overflowne all winter profitable	003000 125000 580000 043000	221000 025000 017000 043000	306000	James Keally ≠		
14 ABC	John M° Owen Kelly ½ a Cartron Walter Kelly 1½ C. and 1/18 of ye qur Daniell ô Coffy ½ C. Feogh ô Kelly ½ C. Fordoragh als Daniell Kelly ¼ of a Cart James M° Teige ô Kelly ¾ & 1/12 Car where is 1/18 pt of a qr more then a qur	Mackneigh I q ^I Arrable & pasture 3 parcells of Bogg I/30 profitable	145000	275000 005000 280000	047000	Thomas Kealy # Peirce Archdeacon # Bryan Kealy # James Keally	1,7	

Co. Galway : Killcloony Parish : Cloone Mc Nowne Barony

1		Curragh I qr				K	i I	p. \$15
	Deane Tully & C			1)				C. S. C. Colonial III
	Daniell Glassey Mc Rogan1			11				
	r Cartron			11	012000	Teige Daley ≠		
10	John Lawrence I C			4 1	012000	reige Daicy 4		
	Carbery Mc Rogan & C			1.1		Edward Para /		
	Carlan & Laughlin Me				017000	Edmund Eagan ≠		
	Dans 1 C			11				
	Double of Mc Down -/	A		17	019000	John Naughten ≠	1	
	Dwaltagh Mc Rogan 1/12	Arrable & pasture		107000		The second second		
	of a Cartron		andrea and the second		019000	Teige Kelly #		
A	James Mackale & & 1/16 of	Bogg I/Io profitable	056000	002000				
	a Cartron							
				109000				
						1		
2		Granshagh I qr					0.1	
	Deane Tully & C			- 113	008000	Sr Thomas Newcomen ≄		
	John Lawrence & C				5551151175	o radiate fromcomon 4		
	Carbery Mc Rogan' I & C	Arrable & pasture 4 wast	04000	076000	036000	Carbury Eagan #		
	Daniell Glasse Mc Rogan 1	rando de plantato 4 maio	04000	0,0000	030000	Carbury Eagan 4		
	a Cartron	-			556 - 55	Goodenial Trees to		
A	Conlan & Laughlin Mc Rogan	Bogg 1/30 profitable			006000	ffrederick Trench #		
В	1 & 1/16 of a Cartron	A parcell in Controversie betwixt	023000	001000	1999 N. 1997 N. 1997			
D			Control of the second	The same of the sa	035000	John Eagan ≠	1	
	wch is 3 more then	this qr and the Parish of Agrim	33000	002000				
	a quartr	Bog 1/20 profitable)						
				079000				
	1	I.					1	

¹ Headfort book of survey and distribution shows Dualtagh mc Behalla mc Owen mc Egan, etc. as proprietor.

Co. Galway : Killcloony Parish : Cloone M. Nowne 1 Bar.

No, of Refer- ence in ye Alpha- bett	Proprietors Names Anno: 1641	Denominations	Number of Acres unpro- fitable	Numbr. of Acres pro- fittable	No. of profittable Acres disposed of on ye Acts	To whom soe disposed wth their Title whether by Decree, Cert ficate or Patent, References to ye Record thereof	No. of ye Book or Roll & of ye Page or Skin	No. of ye pfittable Acres remaining undisposed
3 A B C D E F	Anth. Brabson	Clunsaile 3 half qrs Arrable & pasture Bogg mixt wth Hills of Course pasture \(\frac{1}{2} \) profit Parcell in Controversie between this & the Parish of Aghrim Bogg & pasture \(\frac{1}{2} \) profitable Mixt Land \(\frac{1}{2} \) wast Boggy pasture by River 1/10 profitable A parcell in controversie betwixt this & yc Parish of Killuney Boggy Pasture 1/10 profitable A parcell in controversie betwixt this & yc \(\frac{1}{2} \) qr of Lisdowney stony past \(\frac{1}{2} \) wast	112000 008000 017000 090000 14000	200000 117000 002000 035000 010000 001000	026000 328000	D ^r Dudley Peirce ≄ W ^m Brabazon ∠ ffrancis ffoster ∠	G G G G G G G G G G G G G G G G G G G	
4	L ^d Clanmorris	Lisdowny ½ qr belonging to the 2 qrs of Clarfaile Arrable and pasture 1/15 wast	04000	0600.,00	} 060,.000	Earle Clanrickard 🛊 qr 🕹		p. 216
5 A B D E	B [Clonfert]	Killcluny I qr	014000 287000 372000	068000 007000 057200 007200 002000	132000	Countiss ffingall ≠ ffrederick Trench ≠ W ■ Brabazon ∠	IOac	Frederick Trench ⊗
6 A B	Anth. Brabson	Tomoghter I q ^I Arrable Bogg I/30 profitable	118000	239000	006000 243000 243000	Daniell Coffee # Walter Taylor & ffra. ffoster L Walter Taylor & James ffoster Pat #		
7 A B C	Gwalter & James I Cartron Gerald & Thomas Mc Owen Kelly I C. William ffarrow & ffarrow boy ô Kelly 3 of a Cartron Chayer & Rory Kelly 3 of a Cart Thomas Coffin and Rory Kelly 3 Cart	Calterehard 1 qr belonging to ye Town of Donlow Arrable and Shrubby pasture Bogg 1/30 profitable Meadow overflown ½ profitable	086ooo 6ooo	340000 003000 6000 349000	348000	W™ Spencer ⊈ Plus		
8 A	Anth. Brabson	Back I Cartron of y q q of Carrow- lumagh Arrable and Pasture An Iseland		017000	023000	W ^m Brabazon ∠ W ^m Spencer ≄		
9 A B	Deane Tully	Garbally I qr Arrable and Pasture Arrable 2 Bogs I/30 profit	080000	264000 003000 267000	271000	Coll Carey Dillon ∠		

Co. Galway: Killclooney Parish: Cloone Mc Nowne 1 Bar.

No. of Refer- ence in ye Alpha- bett	Proprietors Names Anno: 1641	Denominations	Number of Acres unpro- ffitable	Numbr. of Acres pro- fittable	No. of profittable Acres disposed of on ye Acts	To whom soe disposed wth their Title whether by Decree, Certificate or Patent, References to ye Record thereof	No. of ye Book or Roll & of ye Page or Skin	No. of ye pfittable Acres remaining undisposed
A	fferdoragh als Daniell Kelly ½ qr and ⅓ of a Cartron John Me Owen Kelly 1½ & ⅓ C	Lisacapell I qr	008000	174000	014000 096000 005000 047000 013000	Teige Daley # ffrederick Trench # Owen Roe Kelly # Coll. Carey Dillon #		p. 217
TI.	James Makale ½ C. & ¾ of ½ Cartron Laughlin M° Rogan¹½ C. wanting ⅓ fferdoragh als Daniell Relly [?Kelly]¾ of a Cartron	Laughbowen ½ qr	002,.0.,00	073000	073000	ffrederick Trench & Mortgage John Butler & Dudley Peirce 073000		
12	Deane Tully & C	Laughbowen the other half quarter web is half Cart. and \$ of a Cart. more than \$ a q^r Arrable and pasture		058000	058000	ffrederick Trench & Mortgage John Butler Deane Dudley Peirce 058000		
13	James Makale ‡ C. Laughlin Me Rogan ‡ of a Cartron Conlan Me Rogan ‡ of a Cartron Soloman and Dwaltogh Me Rogan ‡ of a Cartron	Charenaclusagh I Cartron belonging to ye qr of Knockrigh Arrable & pasture 2s wast	002000	039000	010000 007000 022000	Edmund Eagon ‡ John Butler ‡ Bryan M° Murtagh Kelly ‡		
14	Francis Rely ½ C. [?Kelly] Dan. M° Rogan ½ C	Clunefane r Cartron belonging to ye quart of Knocknogh Arrable & good pasture 2 Acres wast	002000	026000	015000	Bryan M ^o Murtagh Kelly ≠ Plus		
15	Anth. Brabson	Knockrogh the other half quarter of ye whole Arrable & Shrubby pasture 1/15 wast	03000	054000	054000	W ^m Brabazon∠ Theobald Dillon≠		
16	L ⁴ Clanmorris $\frac{2}{3}$ of the $\frac{1}{2}$ quarter Cornelias Kelly $\frac{1}{3}$ Francis Kelly the other half	Killeene I qu ^r Arrable & pasture		145000	072000	Earle Clanrickard ½ q ^r W ^o John Butler ≠		p. 218
17	Ea. of Clanrickard {	Farrownefreagh I quart ^r Arrable and pasture		102000	} 102000	Earle Clanrickard 1 qr Wo		
18	L ⁴ Clanmorris ½ C. Deane Tully I C. W ^m M ^c Owen Kelly I C. Thomas M ^c Shane ô Bourk ½ Cartron W ^m Kelly I Cartron	Caltreleagh 1 qur Arrable Some woody past 2 acres wast	02000	153000	020000	Earle Clanrickard ½ Car W ^o		
19	ffreagh Kelly ½ q ^r fferdoragh als Daniell Kelly \ ½ C.	Carrowlumnagh 3 Cartrons Arrable and pasture	250	064000	070000	W™ Spencer ‡		
A	Jno Mc Owen Kelly ½ Cartron	Meadow overflowne 1 wast	06000	012000	006.,0.,00	Plus		

¹ Headfort book of survey and distribution has Solla mc Owen mc Connor mc Egan for L. Mc R. and Dualtagh mc Behalla mc Owen mc Egan for D. Mc R.

Co. Galway : Killclooney Parish : Cloone Mo Nowne 1 Bar.

No. of Refer- ence in ye Alpha- bett	Proprietors Names Anno: 1641	Denominations	Number of Acres unpro- ffitable	Numbr. of Acres pro- fittable	No. of profittable Acres disposed of on ye Acts	To whom soe disposed wth their Title whether by Decree, Certificate or Patent, References to ye Record thereof	No. of ye Book or Roll & of ye Page or Skin	No. of ye pfittable Acres remaining undisposed
A B C D	Edm ⁴ Tully	Direnwillon qr the other qur Arrable Woody pasture & Meadow over- flowen pasture profitable Course pasture profitable Bogg 1/30 profitable in Comon between this qr and ye qr of Killclony	19000 13000 37000	066000 020000 007000 001000	094000	ffredrick Trench #	[Acres]	Frederick Trench ⊗
20 A B	ffrancis Kelly 1 C	Arrable and pasture	26000	068000	094000	ffredrick Trench ≠	94	Frederick Trench ⊗
22		A Currogh & Bogg in Comon to ye qr of Killeene to the qr of ffarronefreagh & the qr of Caltroleagh 1/30 profitable	199000	007000	007000	ffredrick Trench ≠		p. 219

Co. Galway : Killgerrill Parish : Cloone Mo Nowne 1 Barony

A B C	Dwaltagh Kelly & Cha. Kelly I Cartron James Kelly Wm Kelly & Terrence Kelly I Cartron	Siscibegg ½ qur	013000	050000 039000 000000	095000	Countiss ffingall #	
2	Anth. Brabson	Killowrebegg I q ^I Arrable		248000	248000	Walter Taylor & James ffoster∠	
3	Anth. Brabson	Gluggarnagh i q ^r Arrable		129000	129000	Tirlagh Brian Protestant 1 qr	
4 A B		Caltraghleah ½ q ^r Arrable	Control of the Contro	148000	1480.,00	Walter Taylor & James ffoster∠	p. 220
A B C	Ea. Clanmorris \(\frac{1}{2} \) p ^t Anth. Brabson \(\frac{1}{3} \) p ^t \(\frac{1}{2} \) & \(\frac{1}{3} \) parte Gelladough \(\frac{1}{2} \) Kelly ffeagh Kelly and James Kelly \(\frac{1}{2} \) of \(\frac{1}{3} \) p ^t	Arrable	70.00	2520,.00	154000 223000	Earle Clanrickard ⅓ ½ qr W° Countess ffingall ≠ W™ Brabazon	
D		Wast Bogg	343000	377200			

Co. Galway : Killgerrill Parish : Cloone Mo Nowne 1 Barony

No. of Refer- ence in ye Alpha- bett	Proprietors Names Anno: 1641	Denominations	Number of Acres unpro- fitable	Numbr. of Acres pro- fittable	No. of profittable Acres disposed of on ye Acts	To whom soe disposed wth their Title whether by Decree, Certificate or Patent, References to ye Record thereof	No. of ye Book or Roll & of ye Page or Skin	No. of ye pfittable Acres remaining undisposed
6 A B C D	L ^d of Clanmorris {	Killvolagh ½ qur Arrable Wast Bogg Course Meadow ¾ wast Shrubby pasture 5/6 wast	092000 018000 041000	058000 038000 008100	1041.,00	Earle Clanrickard 1 qr Wo		
7 A B C	Daniell Kelly {	Clooining ½ qur	161000 018000	117000	} 126000	Countess ffingall ≠		
A B C	John Donnelay Laughlin Donnelay & Evan Donnelay	Clooneining ½ qur	020000	021000	031.,2,.00	Countess ffingall ≠		
9 A B	La Clanmorris	Killgerrill ¼ qur	056000	046000	046000	Earle Clanrickard 🛊 qu ^r W ^e		
IO A B	James Kelly ½ C. Charles Kelly ½ C. Connell ô Kelly ½ C. Garrett Kelly ½ C. Edm ⁴ Kelly ½ C. Terrence Coghlan ½ C.	Lisnacasley ½ qur	044000	199000	199000	Thomas Keally ≠		p. 221
A B C	Laughlen Kelly qr ye Mapp	Cappagh r qu*	054000	250000 027000 029000 306000	306000	Duke of Ormond∠		
12 A B	John Donnalay Laughlin Donnallay Esquires John Donnalay Gentleman	Arrable	052000	043000	069000	Bryen Kelly #		
13 A B	John Donnellay & Lawghlin Donnelay	Clooneining I qu ^I Arrable Wood pasture $\frac{2}{3}$ p ¹ wast	031000	102000	039000	Countess ffingall ≠ John Donnellan ≠		

Barony of Killconnell

containing the parishes of

	FOHINAH	••	• •	• •	13
	KILLIMOR				13
	CLONFERT (part1)				13
	GRAINGE	.,		••	13
~	KILLCONNELL			••	13
	AGHRYM			••	14
	AHASKRAGH				14
	KILLYAN (KILLAAN)				14

Co. Gaiway : Fohinah Parish : Killconnell Barony

134

No. of Refer- ence in ye Alpha- bett	Proprietors Names Anno: 1641	Denominations	Number of Acres unpro- ffitable	Numbr. of Acres pro- fittable	No, of profittable Acres disposed of on ye Acts	To whom soe disposed wth their Title whether by Decree, Certificate or Patent, References to ye Record thereof	No. of ye Book or Roll & of ye Page or Skin	No. of ye pfittable Acres remaining undisposed
107 B W C	Richard Dillon	Cloonbrock 4 quarters with a Castle thereupon in good repair containing Arrable and pasture A parcell of Bogg belonging thereunto 1/10 pt profitable Vunderwood pasturable to pt pro Another peece of pasturable and Turffe Bogg to pt profit containing	78000 50000 35000	516000 008000 025000 008000	557000	Richard Dillon 4		p. 222
102	Earle of Clanrickard {	Caltraghdunnane r qur arrable and pasture containing Pasturable and Turffe Bog belonging to ye Same to pro.	107000	128000	154320	Earle Clanrickard I qr W° Richard Dillon 4		
103	Christopher Petit Esq ^r	Lisnakreevye ½ a quar. Arrable & pasture containing Pasturable & Turffe Bog of ye Same ½ pt profit, Cont.	070000	073000	090000	Coll Millo Power 4		
104 B M	Laughlin Kelly of Aghrim	Cloonbiggine 2 quars containing arrable & pasture Bogg belonging to ye Same 1/10 pt profitable containing Meadow of ye Same cont	219000	842000 024000 016000	882000	Duke of Ormond ∠		
1041	Earle of Clanrickard {	Sunnagh I quar, being in ye half Barony of Cloonmackneion all arrable & pasture containing		168000	168000	Earle Clanrickard 1 qr Wo		
106 B	Laughlin Kelly of the Same	Cooleranhagh & Cooleragh 2 quarters arrable and pasture containing A parcell of Bog pt pasturable containing 1/10 pt profitable	155000	391000	408000	Sr Mawrice Hurley ≄		
114 B	William Lallye {	Ballinabannaba r qur containing of arrable and good pasture Bogg I/10 pt profitable.	104000	156000	011000 }	The second secon		
113	Earle of Clanrickard {	Carrowreogh I quar, arrable & good pasture containing		240000	167000 - \ 240000 - \ 240000	Ann Marchoness Clanrickard 4 Earle Clanrickard 1 qr Wo Ann Marchioness Clanrickard 4		p. 223
112	Teige o Doogane	Ballydoogane ½ qur diversly mixt wth Heath 3 pts thereof arrable & good pasture ye fourth part good Heath pasture ½ pfit, cont.	015000	110000	110000	Denniss Doogan ≄		
110 H	Laughlin Kelly of the Same (Parish	Cloonetleve & Coolenafohinagh I quar. arrable & pasture cont of A parcell of good pasturable Heath & dry Turffe Bogg mixt with Severall Spots of good pasture of pft. cont	57000	057000	204000	Erasmus Spillman &		

Co. Galway : Fohinah Parish : Killconnell Barony

No. of Refer- ence in ye Alpha- bett	Proprietors Names Anno: 1641	Denominations	Number of Acres unpro- fitable	Numbr. of Acres pro- fittable	No. of profittable Acres disposed of on ye Acts	To whom soe disposed wth their Title whether by Decree, Certificate or Patent, References to ye Record thereof	No. of ye Book or Roll & of ye Page or Skin	No. of ye pfittable Acres remaining undisposed
111	William Lallye aforesaid	Ballydoogane ½ quar & Gorte- golloglye both one Quarter all arrable & good pasture con- taining		187000	006000 037000 144000 144000	Richard Martin & Robert Dixon & Coll Millo Power & Duke of Yorke &		*
09	Teige Reogh Kelly	Fohinagh I qua. and a half (whereon Stand ye Parish Church) containing of Arrable & good pasture A parcell of pasturable & Turf Bog 1 pt pfit, cont	041000	255000	265000	Erasmus Spillman ∠		
108 B	Laughlin Kelly afores ^d	Pallis 3 Cartrons arrable and good pasture containing A parcell of Bog pt pasturable & part wast the profitable containing	1520,.00	183000	204000	Coll Millo Power &		
105	Laughlin Kelly of Aughrim and Mr Brabason of Bally-nacloe	A parcell of Bog in controversy between ye pties beforenamed being 1/10th pt profitable containing	149000	016000) } 016000	Sr Mawrice Hurley #		

Co. Galway : Killimor Parish : Killconnell Barony

196	Teige o Daley Esq [‡] of a Car. Gurtarduffe Mc Shane	Tormon 2 qurtrs arrable		108000			p. 224
B C B E F G H	o Kelly I Car. and ½ Car. Laughlin M° Teige o Kelly the I/9 of a Quar. Connor o Kelly I Car. Richard Martin ye rest of ye 2 quarters	Course pasture ½ pfit, Cont Arrable containing Course pasture ½ profitable Bog 1/40 th profitable cont Pasture ½ profitable cont Wast Bog containing Bog 1/10 pt profitable Heathy pasture ½ pt profit	0II200 063200 006000 017000 009000	029200 246000 011200 001200 006000 001000 023000	400000	Richard Martin ≠ John Eyres ← Richard Martins Children 4-	
195 A B C D E	Donnogh o Dally	Carrowreagh I qua, whereof Arrable & good Pasture cont Bog I/30 th pt profitable cont Bog I/10 pt profitable cont Pasture ½ profitable containing Bog I/30 pt profitable	161000 015200 04000 007000	177000 005200 001200 004200 000100	015000	Coll Carey Dillon L	
B C D E	Redmund Dolphin 3 Cartrons	Bracklone I quar, whereof Arrable & good pasture Pasture ½ pt profitable cont Pasture ½ pt profitable The ½ pt profitable Profitable pasture containing More to be added	039000 170000 004000	110000 013000 056000 001000 020000 011000	211000	Dermott Daley ≠	

Co. Galway : Killimor Parish : Killconnell Barony

No. of Refer- ence in ye Alpha- bett	Proprietors Names Anno: 1641	Denominations	Number of Acres unpro- ffitable	Numbr. of Acres pro- fittable	No. of profittable Acres disposed of on ye Acts	To whom soe disposed wth their Title whether by Decree, Certificate or Patent, References to ye Record thereof	No. of ye Book or Roll & of ye Page or Skin	No. of ye pfittable Acres remaining undisposed
198 A B C D	Earle of Clanrickard	Caronaclogh and Caronareagh 2 quar. Arrable & pasture cont } Bog 1/20 pt profitable cont Course pasture ½ pt profitable Pasture ½ pt profitable cont Bog 1/10 profitable	037000 063000 010000	182000 002000 021000 003000 1200 000200	036000	Sr Edward Ormesby ∠ Margerett Morriss ≠ Earle Clanrickard 2 qrs W°		
194½ A B C D E	Teige o Daly {	Killimor 2 quars whereof arrable & good pasture	147000 038000 034000	287000 012000 039000 046000 001000	385000	Coll Carey Dillon &		
194 A B	Teige o Daly ½ and ½ Cartron Donogh o Daly yo rest	Caromore I quar whereof arrable & good pasture Bog I/10 pt profitable	028000	143000	146.,000	Margerett Daley et als ≠		p. 225
193 A B C D	Donogh o Daly	Carrocoole and Coolenapore I quar Arrable & pasture cont Bog I/40 pt profitable cont Bog r/10 pt profitable cont Course pasture 1 profitable	164000 028000 015000	153000 005000 003000 014000	002000	James Daley ≠ Margerett Daley et als ≠		
ABC DEFGHIKLM	Fardorogh o Dally 3 Car. and Teige O Dally the rest	Attimanmore and Attimanbegg I quar and \$ of a quar, whereof Arrable & good pasture cont Pasture the \$\frac{1}{2}\$ profitable Bog 1/10 pt profitable cont A Shrubb wood \$\frac{1}{2}\$ profit cont Arrable & pasture cont Bog 1/10 pt profitable cont Wood the \$\frac{1}{2}\$ profitable Bog the 1/30 pt profitable Pasture & Wood \$\frac{1}{2}\$ th wast Bog 1/20 pt profitable Pasture \$\frac{1}{2}\$ profitable	037000 009200 065000 012000 064000	084000 012000 007000 023200 061000 004000 009200 003000 048.000 004000 004000	038000	Margeret Daley et als ≠ Arthur Upton ∠		
A B C D E F G	Edmund o Kelly of Moote	Cappnanoule and Cappnasrow I qut whereof Pasture ½ profitable cont Bog I/30 profitable cont Pasture ½ pt profitable cont Bog I/10 pt profitable Pasture ½ profitable Arrable & pasture cont Bog I/30 pt profitable	017000 033000 005000	085000 005000 034000 005000 005000 004000	187000	Donnogh Daley ≠ Donnogh Daley ≠		

Co. Galway : Killimor Parish : Killconnell Barony

No. of Reference in ye Alpha- bett	Proprietors Names Anno: 1641	Denominations	Number of Acres unpro- fitable	Numbr. of Acres pro- fittable	No. of profittable Acres disposed of on ye Acts	To whom soe disposed wth their Title whether by Decree, Certificate or Patent, References to ye Record thereof	No. of ye Book or Roll & of ye Page or Skin	No, of ye pfittable Acres remaining undisposed
190 A B C D E F G W	John Oge o Kelly 3 of it	Cloneagh ½ a quar. Arrable and pasture Bog 1/20 pt profitable Bog 1/10 pt profitable Pasture ye ½ profitable Bog 1/10 pt profitable Pasture ye ½ pt profitable Pasture ye ½ pt profitable Heath ye 8th pt profitable Wood ye ½ profitable	161000 010000 004000 040000 007000 018000 011000	161000 008000 002000 005000 004000 004000 002000 011000	015000 082000 054000 061000	Acres Set of on y° next Side Bryan Magenniss ‡ John Kelly ‡ W m Groome ‡ Donnogh Mannin ‡		p. 226
A B C D E X W	Fardorogh o Daly 1 a Car. Edmund o Kelly the rest	Caldroughbed and Dooklone 2 quars viz) Arrable & good pasture cont Bog ye 1/30 pt profitable Course pasture ye 1 pfit Wood ye 1 profitable cont Wast Bog containing Bog 1/10 pt profitable cont Shrubby Wood ye 1 profitable More	328000 007000 011.000 038.000 011000 025000	238000 012000 007000 011000 002000 025000 008000	293000	Thomas Cullin ≠ John Daley ≠		

Co. Galway : Part of Clonfert Parish : Killconnell Barony

A B D E F G H W	Fardorogh o Daly	Onnaghte Cloany 1 quarter where- of Arrable and good pasture Bog 1/10 pt profitable Bog 1/10 pt profitable Arrable and pasture Bog 1/10 pt profitable Pasture the ½ profitable Arrable & pasture cont Wood the ½ pfitable	031000 011000 024000 001000	286000 002000 002000 002000 002000 004000 009000	221.,000	Thomas Cullin #	
182 A B C E	Earle of Clanrickard .	Benmore & Benbeg 3 Quarters Arrable & good pasture cont Bogg 1/20 pt profitable Bogg 1/10 pt profitable Bogg 1/40 pt profitable	042000 018000 034000	461000 003000 003000 001000 468000	468000	Earle Clanrickard 3 qrs Wo	p. 227

Co. Galway : Part of Grainge Parish : Killconnell Barony

Edmund o Kelly ½ and Selly the Selly the Other half C D Selly the Selly the Other half Edmund o Kelly ½ and Selly the Selly the Other half Edmund o Kelly ½ and Selly the Selly the Other half Arrable & good pasture cont Selly ½ pt profitable Selly pt	222 2 22 2 22	200000	Thomas Cullen ≠	
--	---------------	--------	-----------------	--

Co. Galway : Grainge Parish : Killconnell Barony

No. of Refer- ence in ye Alpha- bett	Proprietors Names Anno: 1641	Denominations	Number of Acres unpro- ffitable	Numbr. of Acres pro- fittable	No. of profittable Acres disposed of on ye Acts	To whom soe disposed wth their Title whether by Decree, Certificate or Patent, References to ye Record thereof	No. of ye Book or Roll & of ye Page or Skin	No. of ye pfittable Acres remaining undisposed
186 A B C	Idem equally divided be- twixt them	Clonbenes ½ qua. whereof Bogg 1/20 pt profitable Arrable containing Course Heath one Sixth part profitable	095000	005000 083000 014000	1020,.00	John Eyres ∠		
185 A B	Lord of Clanrickard	Corbane I quar. whereof Arrable & good pasture cont Bogg I/IO pt profitable	016000	206000	104000	Earle Clanrickard 1 qr Wo		p. 228
184 A B C D E F G H I K	Sr Dominick Brown	Ragholly & Grange I quar Arrable & good pasture cont Wast Bogg containing Course heathy pasture 1th pro Bogg 1 pt profitable Arrable containing Pasture 1 profitable Arrable containing Bogg I/10 pt profitable Bogg I/10 pt profitable Arrable containing	088000 070000 045000 018000	137000 010000 006000 013000 019000 025000 001000 001000 045000	250,,0,,00	John Eyres ≠		
183 A B C	Earle of Clanrickard	Crassemocrim I quar. whereof Arrable & good pasture Course pasture 1 pt pro. Bogg I/IO pt profitable	048000	164000 016000 001000	181000	Earle Clanrickard 1 qr W°		

Co. Galway : Killconnell Parish : Killconnell Barony

155 A	Car. and 1th of a Car. Bryan Mc Carbery o Kelly	Muneveene I qua, and half a Quarter part of ye two Quarters of Muneveene containing of		173000				p. 229
В	I Car. ½ a Car. and ¼ of a Car. William Oge o Kelly I Car. thereof Connor Mc Shane o Kelly I Car & ½ a Car thereof	Parcell of good dry heathy pasture thereunto belonging 1 pt wast containing	060000	122000	037000	Earle Clanrickard 1 Car 1 W°		+
С	Richard M ^c Farriagh o Kelly I Car. and the of a Car. thereof	One parcell of pasturable Bogg thereunto belonging whereof					[Acres]	
D	}	One parcell of Course Meadow &	092000	005000	427000	Peeter Martin #	427	John Trench ⊗
D	{	pasture thereunto belonging \ whereof \frac{1}{2} p^t wast containing	007000	029000				
				329000				
156 A B	John o Kelly \$4s thereof Connor Crone Mc Laughlin o Kelly \$ pt thereof	Carrowmore Muneveene 1 a Quar. part of ye 2 quars of Muneveene Cont arrable		132000				
Б		One parcell of pasturable Bogg thereunto belonging whereof 19/20 wast containing	044000	003000		*		
		- January Containing		135000	1			
	I.			1)	I.	1	

Co. Galway : Killconnell Parish : Killconnell Barony

No. of Refer- ence in ye Alpha- bett	Proprietors Names Anno: 1641	Denominations	Number of Acres unpro- ffitable	Numbr. of Acres pro- fittable	No, of profittable Acres disposed of on ye Acts	To whom soe disposed wth their Title whether by Decree, Certificate or Patent, References to ye Record thereof	No, of ye Book or Roll & of ye Page or Skin	No. of ye pfittable Acres remaining undisposed
154 AE BD	Earle of St Albans	Loghclearemore I quar. arrable cont	108000	006000	068200	Edward Lynch ffitz Peeter ‡ Earle Clanrickard ½ qr W° Ann Marchioness of Clanrickard W		,
153 A B C	Earle of Clanrickard	Loughclearebegg I qur containing of Arrable Two parcells of pasturable Bogg thereunto belonging whereof 19/20 pts wast containing	012000	002000	036000	Earle Clanrickard 1 qr Wo Ann Marchioness Clanrickard 4		
151 B	Earle of Clanrickard	Carrowmoonagh 1 Qua, containing arrable and good pasture Cone Small parcell of Bog thereunto belonging whereof 19/20 pts wast containing	005 .000	178000	179, .0.00	Earle Clanrickard 1 qr Wo		p. 230
150 B C	Earle of Clanrickard	Garryport r Cartron part of ye ½ quarter of Lisnecourt arrable cont. Two parcells of good dry heathy pasture whereof ½th pt wast containing	016.,0.,00	019000	022000	Earle Clanrickard 1 Car. W° Sr Mawrice Hurley ≰		
149 A B	Idem	Lisdonnell Roe r Cartron part of the ½ quarter of Lisnecourt containing of Arrable One parcell of good heathy pasture thereunto belonging whereof ½ pt wast containing	09000	025,.000	026000	Earle Clanrickard I Car. W ^o Sr Mawrice Hurley ‡ Ann Marchioness Clanrickard ‡		
147	Idem	Truste I quar arrable and good pasture containing		122.,0,,00	{ 122000 122000	Earle Clanrickard I qr Wo Sr Mawrice Hurley \$\pm\$		
146 A B	Idem	Carrowmacknuttully r quar. containing of arrable and good pasture One parcell of Heathy pasture profitable cont	005,.000	080000	043000	Earle Clanrickard ½ q ^r W° S ^r Mawrice Hurley ≠		
145 A B C	Idem	Loughanbrane I qua. Cont of Arrable Two parcells of Shrubby woody pasture thereunto belonging whereof ½ pt wast cont	015000	059000	106000	Earle Clanrickard 1 qrW° Ann Marchioness of Clanrickard 4		
148	Earle of St Albans	. Gowlans ½ a quar. containing of Arrable		011000	011000	Earle Clanrickard ½ qr Ann Marchioness of Clanrickard #		

Co. Galway : Killconnell Parish : Killconnell Barony

-						[(10.9 (0.0) 1 (1.7) (1.0 (1.0)) (1.0 (1.0))
No. of Refer- ence in ye Alpha- bett	Proprietors Names Anno: 1641	Denominations	Number of Acres unpro- fitable	Numbr. of Acres pro- fittable	No. of profittable Acres disposed of on ye Acts	To whom soe disposed with their Title whether by Decree, Certificate or Patent, References to ye Record thereof	No. of ye Book or Roll & of ye Page or Skin	No. of ye pfittable Acres remanling undisposed
152 A	Earle of St Albans	Carrowgowen 1 qur containing of Arrable		00,.0810)			p. 231
В	1	One parcell of Shrubby and woody pasture intermixt with Severall Small parcells of arrable thereunto belonging whereof ‡ pt	017000	070000	088000	Earle Clanrickard I qr Wo		
		wast containing J		088000				
139 A	Lord Bpp of Clonfert Anthony Brabazon the fee farm thereof	Barneboy I quar. part of the 4 quarters Killconnell arrable Cont		271000				
В	}	One parcell of Shrubby pasture thereunto belonging whereof 1 pt wast cont	05000	002000	279000	B. of Clonfert in Right of his See		
С		One parsell of pasturable Bogg thereunto belonging whereof 15/16 pts wast cont	039000	006000				
	33			279000				
1371	[Coreneeny I quar. of the 4 Quarters of Killconnell Arrable		202000	204000	Earle Clanrickard 1 qr We		
B	1	and pasture cont Two parcells of pasturable Bogg thereunto belonging whereof 15/16 pts wast cont	020000	002000	204000	Ann Marchioness of Clanrickard 4		
	C			204000		0		
138	Edmund M ^c Fardorough o Kelly the Tillage and plowing thereof at p ^t of y ^c Car, of Ballintobber	Shanbuolly being part of the Cartron of Ballintobber in ye Parish of Killallaghan Arrable & good pasture		015000	015000	Earle Clanrickard i Car Wo		
	and ye Earle of St Albans hath Commons unto ye grass thereof as pt of Conneeny	& good pasture J			,			
135	Bishp of Clonfert & Anthony Brabazon the fee farm	Lismeneedan I qur part of ye 4 Quarters of Killconnell contain-		233000	}			
В	thereof	11. 0 1 1	016000	001000		Acres Sett of on yo next Side		
CDI		Three parcells of arrable Land)						p. 232
Εſ		whereof yo Earle of St Albans hath yo plowing and Tillage as pto of yo Qur of Iclagh and the Said Anthony Brabazon the grass thereof as pt of the Said Quarter of Lismoneedan con-		016000	256000	B of Clonfert in Right of the See		
F }		Two parcells of Controversy there- unto belonging it being good Meadow containing		256000				
137	Dean of Clonfert in right of his Deanery	Gortedegany arrable Land cont		016.,0.,00	} 0160008	D Clonfert in Right of the Church		
136	Vicar of ye parish of Kill- connell in right of his viccaradge	A parcell of Gleab Land containing arrable		005000	} 005000	V of Killconnell in Right of the Church		
140	John Donnellan Esq [‡]	The Scit Circuit and Precint of yo Abby of Killconnell where there is a Mill & yo Abby in repair containing of arrable		012000	012000	Redmond Magrath et uzor 4	1240	John Trench ⊗

Co. Galway : Killconnell Parish : Killconnell Barony

No. of Refer- ence in ye Alpha- bett	Proprietors Names Anno: 1641	Denominations	Number of Acres unpro- ffitable	Numbr, of Acres pro- fittable	No. of profittable Acres disposed of on ye Acts	To whom soc disposed wth their Title whether by Decree, Certificate or Patent, References to ye Record thereof	No. of ye Book or Roll & of ye Page or Skin	No. of ye pfittable Acres remaining undisposed
A BC	Earle of St Albans	Illagh I Quartr pt of the 4 Quarters of Killconnell Cont arrable meadow & good pasture Two parcells of Bogg thereunto belonging whereof 15/16 pts wast containing	028000	2520,.00	254000	Earle Clanrickard 1 q7 Wº		
144 A B	Idem	Carrowmeanagh I qur Containing of Arrable One parcell of Heathy pasture thereunto belonging whereof ½ wast containing One parcell of Bogg thereunto belonging whereof 15/16 pts wast containing	036000	000100	151100	Earle Clanrickard 1 qr W° Ann Marchioness Clanrickard 4		
142 B C	Earle of St Albans	Ardnegnoe I qur containing arrable & good pasture parcell of Shrabby past ½ pt wast containing	0040,.00	100000 012000 002000	114000	Earle Clanrickard 1 qr Wº		p. 233
143	Idem	Barnenemeshane I quar arrable and good pasture containing One parcell of good pasture and Meadow in controversy between ye quar of Illagh in Killconnell parish and the Quarter of Capagh in Kilgirrell Parish possessed by ye Tennants of Capagh 1/10 pt wast containing	006000	059000	050000	Earle Clanrickard 1 qr W° Duke Ormond 4 Earle Clanrickard		

Co. Galway : Aghrym Parish : Killconnell Barony

115	Laughlin Kelly Esqr	Attydermot i Cartron Cont of arrable & meadow		072000	072000	Duke Ormond ∠	p. 234
116 A B	Idem	Garrynahane & a Quarter Arrable & good pasture containing One parcell of pasturable Bogg thereunto belonging whereof 19/2opts wast cont	019,,0,,00	076000	077000	Duke Ormond 4	
117 A B C	Idem	Cullnemeregan als Gortneponry 2 quars containing of Arrable One parcell of pasturable Bogg intermixt with Some heath &c 19/2opts wast cont Course pasture with an Edge of Bogg 2 pts wast wch is a Controversy between ye said 2 Quarters & the Lands of Cloonfall containing Curragh 1/10 pt profit Cont	157000 009000	432000 008000 001000 001000	148000	Gerrald Dillon ≠ Coll Miloe Power ∠ Duke of Ormond ∠	

Co. Galway : Aghrym Parish : Killconnell Barony

No. of Reference in ye Alpha- bett	Proprietors Names Anno: 1641	Denominations	Number of Acres unpro- ffitable	Numbr. of Acres pro- fittable	No. of profittable Acres disposed of on ye Acts	To whom see disposed wth their Title whether by Decree, Certificate or Patent, References to ye Record thereof	No. of ye Book or Roll & of ye Page or Skin	No. of ye pfittable Acres remaining undisposed
134	Idem	Keileureny I quararrable and good meadow pasture containing		268000	268000			
133	Idem	Caldragh I quar arrable and good meadow pasture cont		206000	206000	Duke of Ormond L		
132	Idem	Moate and Gortetaruane 3 Cart- rons Cont Arrable & good meadow pasture		160000	160,.0,.00			
131 A	Idem	Newcastle r quar. Arrable con-		287000)			
В	1	Pasturable Bogg thereunto be- longing whereof II/I2 pts wast containing	049000	004000	298000	Duke of Ormond 4		
				298000				
128	Earle of St Albans 2 thereof	Cloghegalla ½ a Qur part of y° Quartr Clohegalla containing Arrable and Meadow		157000	068000	John Shea #		p. 235
	Walter Kelly ½ thereof and Nicholas Martin ½ thereof	One parcell of Boggy Curragh thereunto belonging whereof 7 pts wast cont	006000	001000	030000	Bryan Magenniss ≠ Countiss ffingall ≠		
		A parcell of Arrable and Meadow in Controversy between New- castle and Cloghegalla in posse- ssion of Cloghegalla		013.,0.,00	043000	Earle Clanrickard ½ Car W		
		ssion of Ciognegana		171000				
127 A	Rory M ^o Shane Kelly ½ thereof and Connor Reagh o Kelly ½ thereof	Cloghegalla ½ a qur pr of ye qur of Cloghegalla Arrable & good Meadow cont		154000]			
В		One parcell of pasturable Bog thereunto belonging whereof 11/12 pts wast containing	034.,0,.00	003000	164000	Countiss of ffingall #		
С		One parcell of Meadow in controversy between ye Said ½ Quar. & the two Quarters of Cullne-		007000				
		meregane containing ,.		164000				
119	Laughlin o Kelly	Cultymurroghy I quar arrable and good pasture Cont		233000	2330.,00	Duke of Ormond L		
118 A	Laughlin o Kelly Esqr	ing		094000]			
В		One parcell of Course Meadow and rough pasture thereunto belonging whereof t pt wast containing	031.,0,,00	095,.0,.00				
C D		parcell of wast bogg thereunto belonging Cont One other parcell of wast Bogg	101,.0,.00					
E		in controversy between ye same & ye Lands of Grange Cont One peell of Heathy pasture 1	034000		1980.,00	Duke Ormond ∠		
		wast in Controversy between ye Lands of Unrgher & ye sd	09000	009000				
F		Parcell of wast Bog thereunto belonging containing	028000	198000				

Co. Galway : Aghrym Parish : Killconnell Barony

No. of Refer- ence in ye Alpha- bett	Proprietors Names Anno: 1641	Denominations	Number of Acres unpro- fritable	Numbr. of Acres pro- titable	No. of profittable Acres disposed of on ye Acts	To whom see disposed wth their Title whether by Decree, Certificate or Patent, References to ye Record thereof	No. of ye Book or Roll & of ye Page or Skin	No. of ye pfittable Acres remaining undisposed
121 A B	Earle of St Albans	Tottes I quar, being Abby Land Arrable and good Meadow containing One parcell of pasturable Bogg thereunto belonging whereof I9/20 p ¹⁵ wast Cont	017000	100000	101000	Earle Clanrickard 1 qr Wo		p. 236
122	Idem	Ruveleas I quar, it being Abby \\ Land Arrable containing		055000	} 055000	Earle Clanrickard I qr We		
120	Laughlin Kelly Esq*	Carrowmore I qur whereon the most part of ye Town of Aghrym standeth containing of good Arrable		100000	1000,.00	Duke Ormond ∠		
123 A B	Anthony Brabazon	Killcomedan 2 qurs it being Bishops Land containing Arrable and good Meadow One parcell of pasturable Bog whereof 19/20 pts wast containing	044000	182000	182000	Countiss ffingall 4		
124 A B C	Walter Kelly	Balleghteragh & Dooheregan ½ a qur and one gneeve part of ye Quartr of Cloonkeen arrable & good Meadow Cont Two parcells of pasturable Bog whereof 19/20 pts wast Cont	034000	248000	194000 056000 167000	John Horan ≄ Teige Eagan ≠ Loughlin Donnellan 4		
125 A B	Edmund Kelly M° Thö.	Ballenehowen I gneeve part of the Qur of Cloonheen arrable Cont of Control of Pasturable Bog thereunto belonging whereof 19/20 parts wast containing	028.,0,.00	058000	031000	Loughlin Donnellan ≠ Rogor Kelly ≠ Duke of York ←		
126 A B	Owen Mc Donogh o Kelly	Keilcruoy I gneeve part of the Quarter of Clonkeen arrable and pasture containing One parcell of Course pasture whereof 3 pts wast in controversy between Killicroy and Ballaghteragh containing	007000	059000	001000	Rich ⁴ Holcroft et uno ⁷ ‡		p. 237
129 A B	Laughlin Kelly Esq [†]	Inisklin r Quar of Arrable & good Meadow containing One parcell of wast Bog thereunto belonging Cont A parcell of Heathy pasture wast containing	019000	061000 341000 005000 346000	346000	Duke Ormond ∠		
130	Laughlin o Kelly	Corecorke half a Quarter containing Arrable and good Meadow		076000	076000	Duke Ormond ∠		

Memorandum That yo Quarters of Cloghegalla Cloonkeen & Killcomodan doth lye in the half Barony of Clon Monowen

Co. Galway : Ahaskragh Parish : Kilconnell Barony

No. of Reference in ye Alpha- bett	Proprietors Names Anno: 1641	Denominations	Number of Acres unpro- flitable	Numbr. of Acres pro- fittable	No. of profittable Acres disposed of on ye Acts	To whom soe disposed wth their Title whether by Decree, Certificate or Patent, References to ye Record thereof	No. of ye Book or Roll & of ye Page or Skin	No. of ye pfittable Acres remaining undisposed
8 ₃ B	Ferdoragh Kelly {	Irvillaghoughtragh I quar Arable and good pasture cont A parcell of Bogg and heathy pasture belonging to ye Same	149000	141000	190000	Sr Mawrice Hurley ≠		p. 238
84 B	Earle of Clanrickard	Killuppane I quar containing of Arrable and good pasture A parcell of Bogg & heathy pasture ½ pt profit Cont	053000	322000	340000 340000 340000	Earle Clanrickard 1 qr Wo Richard Dillon 4 Ann Marchioness Clanrickard4		
82 B	Idem {	Irvillagheghter I qur Arrable and good pasture Cont Bog of ye Same pasture 1 profitable Cont	013000	164000	169000	Earle Clanrickard I qr Wo Ann Marchioness Clanrickard 4		
81 B C D	Earle of Clanrickard and others Earle of Clanrickard Lord of Clanmorris fferdrogh Kelly James Kelly Dwaltagh Caher ffrancis & Garrett & Kelly Hugh Mc Gilleduffe	Annaghbegg 2 Quarts containing of Arrable & good pasture mixt with Severall parcells of Bog about 40 and those \(\frac{1}{2} \) pt profitable Bogg of ye Same most part profit, being \(\frac{1}{2} \) pt profit A parcell of pasturable Wood belonging to ye Said 2 quarts of Annaghbegg being \(\frac{1}{2} \) pt profitable containing Annother parcell of under wood of ye Same being \(\frac{1}{2} \) pt profitable containing These 2 Quarts of Annaghbegg are held as followeth I Cartron I Cartron I Cartron I Cartron I Cartron	2300 0 039000	957000 033000 020000 061000	048000 0800.00 0140.00 0710.00 5000.00 0350.00 1680.00 3230.00	Sr Mawrice Hurley \$\psi\$ Countiss ffingall \$\psi\$ Katherine Tully \$\psi\$ Augustin Lurckan et als \$\psi\$ Honora Ryan \$\psi\$ Miles Bourke \$\psi\$ W\$^m Ryan \$\psi\$ Earle Clanrickard \$\frac{1}{2}\$ q\$^r W\$^o\$ Earle Clanrickard 1 Car \$W\$^o\$		
89 B C	and Hugh Nascarne Earle of Clanrickard In the Dominicle this Land containes 4 Quartrs and half	Castlegare 4 Quars 1 Cartron & 1 of a Car of a Car Arrable & good pasture containing Bogg of ye Same most pt profitable being 1th Cont Another parcell of Bogg & good heathy pasture 1 pt profitable	722000	678ooo 104o o 036ooo	818000	Earle Clanrickard 4 qrs & ½ Wo		p. 239
92 A B	Thomas Lynch	Cloonbannow Killcreen & Lisnagroagh I quar, and § of a Car Arrable & good pasture Cont Another parcell of Arrable and good pasture of the Same containing Bogg of ye Same pasturable being profitable cont	282000	126000 109000 071000 306000	030000 058000 046000 088000 005000 079000	Marcus Lynch ‡ Thomas Manin ‡ Conner Granna Kelly ‡ Dermott Daley ‡ Loughlin ffallan ‡ Plus		

Co. Galway: Ahaskragh Parish: Kilcon	mell Barony
--------------------------------------	-------------

No. of Refer- ence in ye Alpha- bett	Proprietors Names Anno: 1641	Denominations	Number of Acres unpro- intable	Numbr. of Acres pro- fittable	No. of profittable Acres disposed of on ye Acts	To whom soe disposed wth their Title whether by Decree, Certificate or Patent, References to ye Record thereof No. of ye Book or Rol & of ye Page or Skin	No, of ye puttable Acres remaining undisposed	
92½ B	James Fury	Lissigigane ½ a qur arrable and good pasture containing Bogg of ye Same most pasturable pr being prof	192000	070000	035000	Thomas Manin # Erasmus Spillman & Thomas	98 Namus Lynch Chammer Lynch 21	
91	Thomas Lynch 3 pts Connor Kelly of Cloonshee ye 4 pt	Doontinny i Cartron and dof a Cartron arrable and good pasture Cont Bogg of ye Same dop pro.	. 047000	043000	005000	John Eyres # Erasmus Spillman # Maria tell 1 weeksmooths)	dan Bondon Lymen and Angland Angland Servan in Equal 19	
90 B	Idem	Correnarke i Cartron of Arrable & good pasture containing Bogg of ye Same pasturable containing profitable	021000 rollett toadobt	053000	060,.0.,00	Erasmus Spillman 4 Loss policina de morties	noind puntain sai	IX.
94 B	Connor Kelly of Clonshee	Clonshee * of a Car Arrable & good pasture Cont Bogg pt pasturable 1/12th pt being profitable Cont	538000	058000	00, 0884	Acres Sett of on ye next Side	,	
95 B C	Thomas Lynch	The other part of Clonshee being 2 Cartrons and \(\frac{1}{2}\) of a Cartron Arrable and good pasture Cont Bogg of ye Same pasturable \(\frac{1}{2}\) profitable Cont Underwood of ye Same \(\frac{1}{2}\) pt profitable containing	125000 023000	025000	186000 031000 029000 076000 001000 016000 00800	Hugh Kelly # Roger Horan # Thomas Manyn # Donnogh Kelly # Roger Dulchanty # Conner Grana Kelly # Conner Me Murtagh Kelly #	terment los termed to result to the property of the property o	
93	Earle of Clanrickard	Shrahagarva a parcell of Heathy pasture and Bogg belonging to Castlegare in N°(5) Cont this is ‡ profitable		016000	016000	Earle Clanrickard Wo	86, haife of Connectord and other	
ВС	Rory Kelly Thomas Kelly and Jaspher Kelly equail parts	Gowla ½ a quar arrable & good pasture containing Bogg pt pasturable r/roth pt profitable Cont Another parcell of good Bogg pasture ½ pt profit containing	269000	141000 030000 006000	177000	Jasper ffrench \$\psi distillated contained of \$\psi \text{ sample of the sample	Sy titus	
97 B	Christopher Petit Esq ^r	Urwonga als Farrenkilly ½ a qurarrable & good pasture containing mixt with underwood about 20 acres and those ½ pt profitable Bogg pt pasturable 1/10th pt	·	109000	144000	Jasper ffrench # Cultural 2 township & distributed A	85 Lord Bishp of Elphin in right of his Bishoprick	
С		profitable containing Another parcell of Bogg and heath pasturable \$\frac{1}{2}\$th profitable containing		018000	ms. U. And	A param of the property of the	80 John Browns Chrise	8

Co. Galway: Ahaskragh Parish: Kilconnell Barony

-	Marin V. W. Train Co.							
No. of Refer- ence in ye Alpha- bett	Proprietors Names Anno: 1641	Denominations	Number of Acres unpro- ffitable	Numbr. of Acres pro- fittable	No. of profittable Acres disposed of on ye Acts	To whom see disposed wth their Title whether by Decree, Certificate or Patent, References to ye Record thereof	No. of ye Book or Roll & of ye Page or Skin	No. of ye pfittable Acres remaining undisposed
98	Thomas Lynch Dominick Lynch	Lunaghtaine 2 quars held as followeth Thom, Lynch Lawyer 6 Cartrons Dominick Lynch 2 Cartrons arrable and good pasture Cont		273000	025000 044000 001000 040000	Donnogh ô Lyne ‡ W m Concannon ‡ Sr Maurice Hurley ‡ W m Higgin ‡ Hugh Kelly ‡		
B C		Bogg pasturable ½ p ^t pro Another parcell of Bog ½ p ^t pfit	020000	307000	076000	Daniell Mc Rory Kelly # Loughlin Kelly #		
99	Dominick Lynch and Andrew Kirwan in Equall parts	Cartronnakewe I Car Arrable and good pasture containing		041000	042000	John Eyres ≠		p. 241
В		A parcell of Bogg pasture ½ p ^t pro containing	009000	002000	001000	Plus		
100	Richard Dillon	Lattoone & Cunlaghard 2 Quarters and one Cartron of Arrable and good pasture Cont		426, .000				
В	}	Bog pasturable t pt profitable cont	038000	010000	488000	Richard Dillon #		
		parcells of good pasture ½ pt	104000	488000				
101	Earle of Clanrickard Thomas Lynch Lawyer and Andrew Kirwan in equall	Balliboggane and Bunnawane I quar. and ½ arrable and good pasture containing		247000	088200	Earle Clanrickard ½ q* W		
	portions	A parcell of good pasture mixt with Some Bog 1 profitable containing	104000	351200	050000	Coll Miloe Power ∠ Richard Dillon 4-		
88	Earle of Clanrickard and others	Clooncann I quar, held as followeth Earle of Clanrickard I Car & \frac{2}{3} of a Cart Thomas Lynch I Car, and \frac{1}{2} of a Cartron Edmund Connor & Thom Kelly \frac{1}{2} and \frac{1}{3} of a Car of arrable & good pasture containing		206000	100000 005000 145000 250000 093000	Earle Clanrickard ½ qr W° Loughlin ffallan ‡ Loughlin Kelly ‡ Richard Dillon ‡ Ann Marchioness Clanrickard W		
В		A parcell of pasturable Bog being } i p* profit	133000	250000				
87	Idem	Killglass & Cornamuckeallagh 2 Quars Arrable and good pasture containing		452000	478000	Earle Clanrickard 2 qrs Wo		
В		Bog pasture diversly mixt 1/2 profitable containing	025000	0260,.00	478000	Richard Dillon 4		
85	Lord Bishp of Elphin in right of his Bishoprick	Ahaskragh & Lisbower 2 Quarters all arrable and good pasture except 30 acres of good pasturable Bogg mixt therein & those 30 acres ‡ pts profitable		2970.,00	297000	B Elphin in R ^t of his See		p. 242
86	John Browne Clerke	A parcell of Gleabe arrable and good pasture containing		004.,000	004000	G Land		

Co. Galway: Killyan Parish: Killconnell Barony

No. of Refer- ence in ye Alpha- bett	Proprietors Names Anno: 1641	Denominations	Number of Acres unpro- flitable	Numbr. of Acres pro- fittable	No. of profittable Acres disposed of on4ye Acts	To whom soe disposed wth their Title whether by Decree, Certificate or Patent, References to ye Record thereof	No, of ye Book or Roll & of ye Page or Skin	No. of ye pfittable Acres remaining undisposed
158 A B C D	Ferderagh o Daly	Clunnecallis Arrable and good pasture Cont	044000 004000 003000	009000	0130	Redmand Magrath et uxo* \$\pm\$ Bryan Magenniss \$\pm\$	65	John Trench ⊗
159 A B C D	Edmund Mc Connor o Kelly Edmund Mc Ferdrigh o Kelly 1 part	Gortenegarke i Car. Arrable containing	016000 025000 001000	1390 0 002000 004000 003000	1460.,00	Redmand Magrath et uxor \$\pm\$ Richard Martin \$\pm\$	148	John Trench ⊗
I57 A B C D E	Edmund M° Ferdoragh o Kelly	Moote 2 Quars arrable and good pasture Cont Heathy Bog ith pt profitable Bog i/12 pt profitable Cont Bog i/16 pt profitable Cont Bog i/16 pt profitable Cont	145000 139000 0420.00	315000 021000 012000 005000	352000	Duke Ormond ≠	353	John Trench ⊗
F	Ę	Bog 1 pt profitable Cont	003000	353000	001000	Richard Martin #		
162 A B C	Edmund Me Fardoragh o Kelly	Knocknaught I qur of Killyan containing arrable and pasture Bogg I/Io pt profitable Cont Heath Bog & pt pro	022000	253000 002000 002.,000	100000 002000 15500	John ffrench ffitz Dominick & Richard Martin & Duke Ormond &	157	p. 243 John Trench ⊗
160	Incumbent of Killyan parish	A parcell of Gleab Land containing arrable	0000	005000				
161	Laughlin Kilpatrick William & Thom. Morris in equal parts	Clounegarre ½ a Car good arrabie Cont		0150001	005000	G Land		
163 A B 164	Edmund Mc Connor Kelly Richard Martin	Lisnawalta 5 half Cartrons Two parcells of arrable Cont Bog ½ pt profitable Cont The other part of yt 5 half Cartrons of Lisnawalta Cont A share of yt Bog adjoyning	044000	129000 022000 017000	110000 058000	Peeter Martin # }	168	John Trench ⊗
				168000	J			
165 A B	Earle of Clanrickard † pt Edmd Mc Connor o Kelly † pts	Gortnecrosse 1½ Cartron Arrable Cont	017000	02500	009000	Art Geoghegan 4 Earle Clanrickard 4 Car Wo		
				027000				
176 A B	Edmund Mc Connor o Kelly	Lackereconicka ½ a Car pt of Castelbim Arrable containing Bog 1/10 th pt profitable cont	008000	046000	047000	Art Geoghegan ≠		
175	Earle of Clanrickard	Lickarrow ½ a Car Arrable con-		030000	030000	Earle Clanrickard & Car Wo		
174	Nicholas fitz Anthony Blake	Cloneclonkan ½ a Cartron ½ Arrable the rest good pasture		059000	005000 042000 012000	James Daley # Donnogh Daley # Art Geoghegan #		

¹ The Q.R.O. ledger for Loughrea (No. 287, 1727-32) shows Bryan Maginnis as patentee for 7 acres in Cloonegare (p. 105) and Arthur Geoghegan as patentee for 8 acres (p. 110).


Co. Galway: Killyan Parish: Killconnell Barony

No. of Refer- ence in ye Alpha- bett	Proprietors Names Anno: 1641	Number Acres unfittal	npro- Acres pro-	No. of profittable Acres disposed of on ye Acts	To whom soe disposed wth their Title whether by Decree, Certificate or Patent, References to ye Record thereof	No. of ye Book or Roll & of ye Page or Skin	No. of ye pfittable Acres remaining undisposed	To sold outside the name of the outside outside outsid
173	Richard Martin	Knockmore and Gortevadera two half Cartrons of Castlebin being half good Arrable the rest good pasture Cont		070000	Richard Martin et als 4	[Acres]	John Trench ⊗	8
172 A B	Earle of Clanrickard 2/5 ^{ths} Richard Martin th pt Edmund Mc Connor o Kelly to	Castlebynn i Cartron called ye Commons containing Arrable Bogg i/ioth pt profitable Cont.		0570.,00	Earle Clanrickard ½ qr & r Car. W° Duke Ormond ¢ Redmond Magrath ¢	60	John Trench ⊗	. 244
170	Earle of Clanrickard	Shanray & a Quart of good		10 10 1052 105-10 100 101 10 143	to the state of th		Edmund Mr Conner o Folly Edmund Mr Ferdrigh	の大きつび
A B		Arrable Cont S Bog I/Ioth pt profitable cont 014		076000	Earle Clanrickard ½ qr W°		- and & coxx a	
166 A	Richard Martin	Tworne Gortnefadda 2½ Cartrons } arrable cont		127000	Duke Ormond \$	music music to the same and control of the same and control of the same and the sam	John Trench ⊗	124 10 0 0 0 0 0 0 0 0 0 0 0 0 0 0 0 0 0 0
BB	}	Bogg ith pt profitable cont 100		Do maste	in, o gan invit danna	Na to P7 ands	John Tronon &	
167 A B C D	Edmund Me Fardrogh of Kelly	Gortluman and Gortmore 2 Cart- rons good arrable containing Bog 1/10 th pt profitable cont	000 005000	091000	Art Geoghegan ≄		Edmand My Englosesti o Rolly	201 2.4 H T
			158000	067000	Duke Ormond ≰		terms mayber to tremmumb	307
168	Earle of Clanrickard Nicho Blake ¼th Edmd Mc Conr Kelly Ferderagh Kelly ¼th	Clounehone i Car. Arrable O41 Bog i/12 ^{ta} pt profitable o41 Woods to pt profitable o8		026000	Earle Clanrickard I Car W° Ambross Lynch \$\pm\$		Lengthin Ripelski, William & Thom, Negris in equil	Ditt
169 A		Shanray ½ a qu ^r Arrable	082000	100 at 10	encernal the process of the second of the se		Reduced Mr. Conser Followski Reduced Marries	163 A 11 104 104
B C D	agh o Kelly		000 003000 023000	114000	Ambross Lynch #	300	John Trench w th Clonedagh	
171 A	Earle of Clanrickard	Knockbrack ½ a Cart on of Castle- bynn all arrable containing		020000	Earle Clanrickard ½ Car W°	Cone 10 10 pt	Firsts at Characterist 4 of Educe Me Commer 5 Sealty § pre	21. 21.
178 A B	Me Edmund Smoyne ½ Quar Edmund Me Donnogh Swoyne i Car & half	profitable cont	227000 000	00.0.100	Acres Sett of on ye next Side	Interpretation T Interpretation of the Interpretation of the Inter	20 s21 a manne 3 916, beautiful	
С		Heathy pasture in Comon betwixt this Quart & Shanballeroe 1th pt profitable containing	0,.00 0060 0	245000	Richard Shee # Rob [‡] Shee ffitz Henry #	a f wormsock	Early of Clearschard	p. 245
		Lecarowentroyan ½ Quartr con-	057000	057000	Earle Clanrickard 1 qt W°	Charachanach Charachanach the rest good	Notice his Astronog 1 and 1	

Co. Galway: Killyan Parish: Killconnell Barony

No. of Reference in ye Alpha- bett	Proprietors Names Anno: 1641	Denominations	Number of Acres unpro- fitable	Numbr. of Acres pro- fittable	No. of profittable Acres disposed of on ye Acts	To whom soe disposed wth their Title whether by Decree, Certificate or Patent, References to ye Record thereof	No. of ye Book or Roll & of ye Page or Skin	No. of ye pfittable Acres remaining undisposed
177	Earle of Clanrickard ½ Car Lord Clanmorris 1/16 th pt of a Cartron John Mc Ed- mund Mc Swyne ½ a Car Roland Mc Donall Mc Swyne ½ Car John Boy Mc Corbrey o Kelly ¾ ds of a Cartron William Oge Mc Wm o Kelly ½ of a Cartron and ½ of a Cartron Richard Jarrath o Kelly ½ a Car Edmund Mc Collo O Kelly ½ a Car and ⅓ of a Cartron	Clannagardan i quarter Arrable and Meadow intermixt with good pasture Cont	106000	207000	030000	Earle Clanrickard & Car 1/16 Car W° Robert Shee ffitz Henry \$\nquad plus\$		
179 A B	Walter Mc Redmand Mc George 3 Cartrons and 7 pts of a Cartron Redman Mc Wm Mc George 1 pt of a Cartron	Shanballyroe i qur good arrable containing Bogg i/20 th pt profitable cont Bogg and woody pasture i/10 pt profitable cont	048000	085000	034000	Thomas Rush et uxo* 4 John Leonard 4		
180 B	Henry Blake	Corrglishine I qu ^I good Arrable & Meadow containing	072000	203000	209000	John Leonard ≠		p. 246
181 A B C	John Mc Thom Mc George	Carrinloney I qu. good Arrable containing	045000	108000 002000 021000	130000	John Leonard 4		

Ex p W m Hawkins Clk in ye Qt Rt.



COUNTY OF GALWAY

Part II

COUNTY OF GALWAY

Part II

COUNTY OF GALWAY Part II

	BELLAMOE & BARONY (BAL	LYMOE)	7. * (*)	16
	TEAQUIN (parts)		173,	26
	LONGFORD	***	••	17
	LEITRIM ½ BARONY	**		20
of	DUNKELLIN	/a.(a):	5.00	22
	KILLYAN ½ BARONY	**	0.404	25
	DUNMORE	5 A	• •	28
	ATHENREE 1 BARONY	•••	12.5	31
	LOUGHREACH 1 BARONY			22

Baronies

PAGE

An Alphabet1 of Part of ye County of Galway

Bellamoe & Baro.	Arnogaule 196	Ballinekelly 45	Ballygowen l	TRAQUIN BARO
30 THE RESERVE AND ADDRESS OF THE PARTY OF T	Arcloune 205	Ballyhugh 47	Ballylin bis	
A	Addergoole 207	Bracklone 48	Ballynesragh	В
**	AbbyLand called Acres 209	Ballycouse	Ballymannagh >119	
Aghillatire 4	Attaffin	D 11 >49	Baliylin	Bog wast 19
	7211		Ballynegrew bis 120	Balladarny
	1 2 2 2 2 2 2 2 2 2 2 2 2 2 2 2 2 2 2 2	The state of the s	Ballinvonine 121	Bowhinane }170
	Ardorre 225		Ballyagarrane 122	
Athulledmund ,. 16		Ballymore		77 11
Annaghbegg }18		Barnaboy 52		the section of
Atterowlagh f	ATHENREE & BARO.	Ballynebod als	Bellanahewly	
	ATHERRED & DAK.	Ballynemodagh \$54	Ballynagyragh	Ballichloan 182
	A	Bodella	Bonnellydorrogh 226	Ballinesorrough }191
Longford Baro.	Α.	Dioden	Bwolydorrogh	Ballynegrasbeny fig1
	Abbott 243	Ballynooe 57	Bwolydorragh J	
Α	The state of the s	Bellturrick als	Bellacurrhaine	
	Abbottbeg 244	Bellaturrick } \ 58	Bawen >127	DUNMORE BARO
Alehanekeigh 28	Ahrim 258	Ballynaskragh	Buiackin J	
Anny 33	Athenree Liberties 261	Ballyline als Ballyleary 59	Ballinagowre bis	В
Alonynhany 34		Ballmcchowlane 500	Ballinacreggy bis	***
Abbygermocane 36		Ballymccowlahane 500	Ballybrett thrice 134	Bollytrassna 195
Ardrigule 38	LOOUGHREAGH & BAR6.	Rellyvellen	Ballingarry bis 135	Bollelane 198
Annaghalla 44	LOUUGHREAGH & DAR".	Boholaskea 62	Ballingarry bis 136	
Annaghcorba 46	A .	Dollinghishannah	Ballychidy ors 136	
Attegey 55	A	Severall times 64	Ballinchurra 137	
Annagh bis 64	The state of the s	Rollaghaghall 5	Bellamananiny	
Ahaneduffmore	Ardnedomane 273	Ballyneshragh }65	Ballymore >138	Bogg wast 205
The state of the s	Acrybegg 283	Ballagh 1	Ballinmony	Bogg wast 207
The contract of the contract o		71 11 1	Rollymordish als	Ballydowhy }211
Ardowolly		Ballybegg	Ballymoglass 139	Barnehilla
	Bellamoe 1 Baro.		Pallymacrath)	Bog wast }212
Tananau 1 Diag			7140	Daily Dronoge)
LEITRIM ½ BARO.	В	Tanana I Dane		Bog wast thrice 213
×		Leitrim ½ Baro.	7144	Bog wast 214
A		D	The Carlotte Committee of the Carlotte Commi	Bannoher bis 220
	Ballyglasse 2	В	7143	Bog wast 222
[Annaghbreedy 81]	Boynagh } 5	2011		Behish }225
Arenegoulough 80	Darnatieene	Ballyglasse	Ballymarkaghanybeg)	Ballenegagh } 225
			D 11 - 0 4 - 60	Demonograph
[Aillekeolane 95]	Ballyard 6	Bellana , , foo	Ballymeduffe	Boog wast
[Amereolane 95]	Bowcower	Bellana , foo Barcline , 70	Ballendaffe }144	Bogg wast }227
	Bowcower } 7	Bellana 508 Barcline 70 Ballinsmall 71	Ballendaffe }144 Ballyolary als	Bogg wast }227
Dunkellin Baro.	Bowcower	Bellana	Ballendaffe }144 Ballyolary als Ballycleary	Bogg wast Ballaboy Beallegaddy Beallegaddy Beallegaddy Beallegaddy
Dunkellin Baro,	Bowcower } 7	Bellana	Ballendaffe }144 Ballyolary als Ballycleary	Bogg wast
	Bowcower } 7 Bogwast } 7	Bellana	Ballendaffe	Bogg wast
Dunkellin Bar ^o . A	Bowcower Bowcrower Bogwast Balleyne Ballynikill 8	Bellana <	Ballendaffe Ballyolary als Ballycleary Ballycleary Ballymore Brackloneighter 144 148 150	Bogg wast Ballaboy Beallegaddy Bogg wast Bog wast Severall Bogs wast Bog wast Severall
Dunkellin Baro,	Bowcower Bowcrower Bogwast Balleyne Ballynikill Ballalaglunge Ballynourry	Bellana , 68 Barcline , 70 Ballinsmall , 71 Ballindrumny , 72 Balleniskull , 73 Ballintronane , 75 Ballygardican , 76 Ballymerritt , 77	Ballendaffe Ballyolary als Ballycleary Ballycleary Ballymore Brackloneighter Ballycallow 153	Bogg wast
DUNKBILIN BAR®, A Ardane Ilin	Bowcower Bowcrower Bogwast Balleyne Ballynikili Ballalaglunge Ballymurry	Bellana 500 Barcline 70 Ballinsmall 71 Ballindrumny 72 Balleniskull 73 Ballintronane 75 Ballygardican 76 Ballymerritt 77 Ballinlales 78	Ballendaffe Ballyolary als Ballycleary Ballycleary Ballymore Brackloneighter Ballycallow BallymorGragh BallymorGragh	Bogg wast
DUNKBILIN BAR®, A Ardane Ilin	Bowcower Bowcrower Bogwast Balleyne Ballynikill Ballalaglunge Ballymurry Bunadubber	Bellana 50 Barcline 70 Ballinsmall 71 Ballindrumny 72 Balleniskull 73 Ballintronane 75 Ballygardican 76 Ballymerritt 77 Ballindles 78 Ballyday 78	Ballendaffe Ballyolary als Ballycleary Ballycleary Ballymore Brackloneighter Ballycallow 153	Bogg wast
DUNKELLIN BAR®, A Ardane Ilin Ardaneven } 131	Bowcower Bowcrower Bogwast Balleyne Ballynikill Ballalaglunge Ballymurry Bunadubber Bolenane	Bellana 500 Barcline 70 Ballinsmall 71 Ballindrumny 72 Balleniskull 73 Ballintronane 75 Ballygardican 76 Ballymerritt 77 Ballinlales 78	Ballendaffe Ballyolary als Ballycleary Ballycleary Ballymore Brackloneighter Ballycallow BallymorGragh BallymorGragh	Bogg wast
Dunkellin Baro, A Ardane Ilin	Bowcower Bowcrower Bowcrower Bogwast Balleyne Ballynikill Ballalaglunge Burnadubber Bolenane I3 Burnagh Ballagh his I4 Bolenane Ballagh his I4 Bolenane Ballagh his I4 Bolenane Ballagh his I4 Ballagh his I4 Ballagh his I4 I4 I4 I4 I4 I4 I4 I	Bellana 50 Barcline 70 Ballinsmall 71 Ballindrumny 72 Balleniskull 73 Ballintrohane 75 Ballygardican 76 Ballygmerritt 77 Ballinlales 78 Ballyday 379 Ballynostall 79	Ballendaffe Ballyolary als Ballycleary Ballycleary Ballymore Brackloneighter Ballycallow BallymorGragh BallymorGragh	Bogg wast
DUNKELLIN BAR®, A Ardane llin	Bowcower Bowcrower Bowcrower Bowcrower Bogwast Balleyne Ballynikill Ballalaglunge Ballymurry Bunadubber Bolenane 13 Burnagh 14 Ballagh bis 14	Bellana 50 Barcline 70 Ballinsmall 71 Ballindrumny 72 Balleniskull 73 Ballintrohane 75 Ballygardican 76 Ballymerritt 77 Ballinlales 78 Ballyday 79 Ballynostall 79	Ballendaffe Ballyolary als Ballycleary Ballycleary Ballycleary Ballymore Brackloneighter Ballycallow Ballycallow BallymeGragh Ballynellane 148 Ballynellane 150 Ballynellane 153 Ballynellane 154	Bogg wast
DUNKELLIN BAR®, A Ardane llin	Bowcower Bowcrower Bowcrower Bogwast Balleyne Ballynikill Bailalaglunge Ballymurry Bunadubber Bolenane Burnagh Ballagh bis Beagh bis Boberogne his	Bellana 50 Barcline 70 Ballinsmall 71 Ballindrumny 72 Balleniskull 73 Ballintronane 75 Ballygardican 76 Ballymerritt 77 Ballinlales 78 Ballyday 79 Ballynostall 80	Ballendaffe Ballyolary als Ballycleary Ballycleary Ballymore Brackloneighter Ballycallow BallymorGragh BallymorGragh	Bogg wast
DUNKELLIN BAR®, A Ardane llin	Bowcower Bowcrower Bowcrower Bowcrower Bowcrower Bowcrower Bowcrower Bowcrower Bowcrower Balleyne Balleyne Balleynikill Ballalaglunge Ballymurry Bunadubber Bolenane 13 Bowcrower Bowcrower 14 Ballagh bis Beagh bis Boheroane bis 14 16 16 16 16 16 16 16	Bellana 50 Barcline 70 Ballinsmall 71 Ballindrumny 72 Balleniskull 73 Ballintronane 75 Ballygardican 76 Ballymerritt 77 Ballinlales 78 Ballyday 79 Ballynostall 80 Ballanen 81	Ballendaffe Ballyolary als Ballycleary Ballycleary Ballycleary Ballymore Brackloneighter Ballycallow Ballymore Bally	Bogg wast
DUNKELLIN BAR®, A Ardane Ilin	Bowcower Bowcrower Bowcrower Bogwast Balleyne Ballynikill Bailalaglunge Ballymurry Bunadubber Bolenane Burnagh Ballagh bis Beagh bis Boberogne his	Bellana 500 Barcline 70 Ballinsmall 71 Ballindrumny 72 Balleniskull 73 Balleniskull 73 Ballintronane 75 Ballygardican 76 Ballymerritt 77 Ballymerritt 78 Ballyday 78 Ballynostall 79 Ballafinton 80 Ballanen 81	Ballendaffe Ballyolary als Ballycleary Ballycleary Ballycleary Ballymore Brackloneighter Ballycallow Ballycallow BallymeGragh Ballynellane 148 Ballynellane 150 Ballynellane 153 Ballynellane 154	Bogg wast
DUNKELLIN BAR®, A Ardane Ilin	Bowcower Bowcrower Bowcrower Bowcrower Bowcrower Bowcrower Bowcrower Bowcrower Bowcrower Balleyne Balleyne Balleynikill Ballalaglunge Ballymurry Bunadubber Bolenane 13 Bowcrower Bowcrower 14 Ballagh bis Beagh bis Boheroane bis 14 16 16 16 16 16 16 16	Bellana 500 Barcline 70 Ballinsmall 71 Ballindrumny 72 Balleniskull 73 Balleniskull 73 Ballintronane 75 Ballygardican 76 Ballymerritt 77 Ballymerritt 78 Ballyday 79 Ballynostall 80 Ballanen 80 Ballygibbon 81 Ballydoogan 82 Boheleak 86 Ballenlogha 87	Ballendaffe Ballyolary als Ballycleary Ballycleary Ballycleary Ballymore Brackloneighter Ballycallow Ballycallow Ballymellane Killyan ½ Baro. B	Bogg wast
Dunkellin Baro, A Ardane Ilin	Bowcower Bowcrower Bowcrower Bogwast Balleyne Ballynikill Ballalaglunge Ballymurry Bunadubber Bolenane Burnagh Ballagh bis Beagh bis Boheroane bis Boheroane Lough	Bellana 500 Barcline 70 Ballinsmall 71 Ballindrumny 72 Balleniskull 73 Balleniskull 73 Ballintronane 75 Ballygardican 76 Ballymerritt 77 Ballymerritt 78 Ballyday 79 Ballynostall 80 Ballanen 80 Ballygibbon 81 Ballydoogan 82 Boheleak 86 Ballenlogha 87	Ballendaffe Ballyolary als Ballycleary Ballycleary Ballycleary Ballymore Brackloneighter Ballycallow Ballymore Ballymore Ballynellane Killyan & Baro	Bogg wast
Dunkellin Baro, A Ardane Ilin	Bowcower Bowcrower Bowcrower Bogwast Balleyne Ballynikill Ballalaglunge Ballymurry Bunadubber Bolenane Burnagh Ballagh bis Beagh bis Boheroane bis Boheroane Lough	Bellana 50 Barcline 70 Ballinsmall 71 Ballindrumny 72 Balleniskull 73 Balleniskull 73 Ballintronane 75 Ballygardican 76 Ballymerritt 77 Ballinlales 78 Ballyday 79 Ballydostall 80 Ballafinton 80 Ballygibbon 81 Ballydoogan 82 Boheleak 86 Ballenlogha 87 Ballegowen 89	Ballendaffe Ballyolary als Ballycleary Ballycleary Ballycleary Ballymore Brackloneighter Ballycallow Ballymore Ballymore Ballynellane Killyan & Baro	Bogg wast
DUNKELLIN BAR®, A Ardane Ilin Ardaneven Ardaneevin Aggard Ardrahen KILLYAN BAR®. A Aghemuck A Aghemuck A	Bowcower Bowcrower Bowcrower Bowcrower Bowcrower Bowcrower Bowcrower Bowcrower Bowcrower Balleyne Balleyne Balleynikill Ballalaglunge Ballymurry Bunadubber Bolenane 13 Bowcrower Bowcrower 14 Ballagh bis Beagh bis Boheroane bis 14 16 16 16 16 16 16 16	Bellana 50 Barcline 70 Ballinsmall 71 Ballindrumny 72 Balleniskull 73 Balleniskull 73 Ballintronane 75 Ballygardican 76 Ballymerritt 77 Ballinlales 78 Ballyday 79 Ballynostall 80 Ballanen 80 Ballygibbon 81 Ballydoogan 82 Boheleak 86 Ballenlogha 87 Ballegowen 89 Bearnaboy 91	Ballendaffe Ballyolary als Ballycleary Ballycleary Ballymore Brackloneighter Ballycallow Ballycallow Ballynellane Killyan ½ Bar. Ballynellane Ballynellane Ballenlassie Bellinakill	Bogg wast Ballaboy Beallegaddy 228 Bogg wast 229 Bog wast Severall Parcells Baro Bruskagh 231 Bruskagh 236 Ballyworrie 238 Bellanclare 241 Bellagare 242 Benbegg 255 Ban 255
Dunkellin Baro, A Ardane Ilin	Bowcower Bowcrower Bowcrower Bowcrower Bowcrower Bogwast Bowcrower Bowcrower Bowcrower Bowcrower Balleyne Ballymiriy Ballalaglunge Ballymiriy Bunadubber Bolenane 13 Burnagh 14 Ballagh bis Beagh bis Boheroane bis Boheroane Lough 16 16 16 16 16 16 16 1	Bellana 508 Barcline 70 Ballinsmall 71 Ballindrumny 72 Balleniskull 73 Balleniskull 73 Ballintrohane 75 Ballygardican 76 Ballygmerritt 77 Ballinlales 78 Ballyday 79 Ballynostall 80 Ballanen 80 Ballanen 81 Ballygibbon 81 Ballydoogan 82 Boheleak 86 Ballenlogha 87 Ballegowen 89 Bearnaboy 91 Ballenoe 92	Ballendaffe Ballyoleary als Ballycleary Ballycleary Ballymore Brackloneighter Ballymore Brackloneighter Ballymore Ballondassie Bellinakill Bonrom 158	Bogg wast Ballaboy Beallegaddy 228
DUNKELLIN BAR®, A Ardane Ilin Ardaneven Ardaneevin Aggard Ardrahen KILLYAN BAR®. A Aghemuck A Aghemuck A	Bowcower Bowcrower Bowcrower Bogwast Balleyne Ballynikill Ballalaglunge Ballymurry Bunadubber Bolenane Burnagh Ballagh bis Beagh bis Boheroane bis Boheroane Lough	Bellana 50 Barcline 70 Ballinsmall 71 Ballindrumny 72 Ballindrumny 72 Balleniskull 73 Ballintrohane 75 Ballygardican 76 Ballymerritt 77 Ballinlales 78 Ballyday 79 Ballynostall 80 Ballanen 80 Ballygibbon 81 Ballygibbon 81 Ballydoogan 82 Boheleak 86 Ballenlogha 87 Ballegowen 89 Bearnaboy 91 Ballenoe 92 Ballanegare 93	Ballendaffe Ballycleary als Ballycleary	Bogg wast Ballaboy Beallegaddy 228 Bogg wast 229 Bog wast Severall Parcells Baro Bruskagh 231 Bruskagh 236 Ballyworrie 238 Bellanclare 241 Bellagare 242 Benbegg 255 Ban 255
A Ardane Ilin } Ardaneven } Argard 139 Ardrahen 140 Killyan ½ Baro. A Aghemuck 163 Agheraghar 166	Bowcower Bowcrower Bowcrower Bowcrower Bowcrower Bogwast Bowcrower Bowcrower Bowcrower Bowcrower Balleyne Ballynikill Ballalaghunge Ballynurry Bunadubber Bolenane 13 Burnagh 14 Ballagh bis Boheroane bis Boheroane bis Boheroane Lough 16 Bowcrower Bowcrowe	Bellana 50 Barcline 70 Ballinsmall 71 Ballindrumny 72 Balleniskull 73 Balleniskull 73 Ballintronane 75 Ballygardican 76 Ballymerritt 77 Ballinlales 78 Ballyday 79 Ballyday 80 Ballanen 80 Ballanen 80 Ballygibbon 81 Ballydoogan 82 Boheleak 86 Ballenlogha 87 Ballegowen 89 Bearnaboy 91 Ballenoe 92 Ballanegare 93 Barroige 95	Ballendaffe Ballycleary als Ballycleary Ballycleary Ballycleary Ballycleary Ballycleary Ballycleary Ballycaliow Brackloneighter Ballycaliow I53 Ballym Gragh Ballynellane KILLYAN & BARO B Ballenlassie Bellinakill Bonrom Ballynecorra Ballynecorra Ballinterran	Bogg wast Ballaboy Beallegaddy 228
DUNKELLIN BAR®, A Ardane Ilin Ardaneven Ardaneevin Aggard Ardrahen KILLYAN BAR®. A Aghemuck A Aghemuck A	Bowcower Bowcrower Bowcrower Bogwast Balleyne Ballynikill Ballalaglunge Ballymurry Bunadubber Bolenane Burnagh Ballagh bis Beagh bis Boheroane bis Boheroane Lough Longford Baro B Ballyeghnagh B Ballyeghnagh B Boheroane B Ballyeghnagh B Ballyeghnagh B Ballyeghnagh B Boheroane B Ballyeghnagh B B B Ballyeghnagh B B B B B B B B B B B B B B B B B B B	Bellana 50 Barcline 70 Ballinsmall 71 Ballindrumny 72 Balleniskull 73 Balleniskull 73 Ballintronane 75 Ballygardican 76 Ballymerritt 77 Ballinlales 78 Ballyday 79 Ballynostall 80 Ballanen 80 Ballanen 81 Ballygibbon 81 Ballydoogan 82 Ballenlogha 86 Ballenlogha 87 Ballegowen 89 Bearnaboy 91 Ballenoe 92 Ballanegare 93 Barroige 95 Ballenekill 94	Ballendaffe Ballyoleary als Ballycleary Ballycleary Ballymore Brackloneighter Ballycallow Ballymereraph Ballynellane Killyan & Baro Ballynellane Ballenlassie Bellinakill Bonrom Ballynecorra Ballinterran Blenguosse	Bogg wast Ballaboy Beallegaddy 228
A Ardane Ilin	Bowcower Bowcrower Bowcrower Bowcrower Bowcrower Bogwast Bowcrower Bogwast Bowcrower Bowcrower Ballynikill Bowcrower Bowcrower Bowcrower Bowcrower Bowcrower Bowcrower Bowcrower Ballynikill	Bellana 50 Barcline 70 Ballinsmall 71 Ballindrumny 72 Balleniskull 73 Balleniskull 73 Ballintronane 75 Ballygardican 76 Ballymerritt 77 Ballinlales 78 Ballyday 79 Ballynostall 80 Ballanen 80 Ballagliboon 81 Ballygibbon 81 Ballygibbon 82 Boheleak 86 Ballenlogha 87 Ballegowen 89 Bearnaboy 91 Ballenoe 92 Ballanegare 93 Barroige 95 [Ballenekill 94 Balleshanevohy 103	Ballendaffe Ballyoleary als Ballycleary Ballycleary Ballycleary Ballymore Brackloneighter Ballycallow Ballymore Brackloneighter Ballymore Brackloneighter Ballymore Brackloneighter Ballymore Ballymore Ballymore Ballymore Ballymore Ballyneilane Ballenlassie Bellinakili Bonrom Ballynecorra Ballinterran Blenguosse Bellanacorr } 154 Baro 154 Baro 155 Ballenlassie Bellanacorr 159 160 Blenguosse Bellanacorr	Bogg wast Ballaboy Beallegaddy 228
A Ardane Ilin } Ardaneven } Argard 139 Ardrahen 140 Killyan ½ Baro. A Aghemuck 163 Agheraghar 166	Bowcower Bowcrower Bowcrower Bogwast Balleyne Ballynikill Ballalaglunge Ballymurry Bunadubber Bolenane Burnagh Ballagh bis Beagh bis Boheroane bis Boheroane Lough Longford Baro B Ballyeghnagh Ballyeghnagh Ballycashane 28 Ballycashane	Bellana 50 Barcline 70 Ballinsmall 71 Ballindrumny 72 Balleniskull 73 Balleniskull 73 Ballintronane 75 Ballygardican 76 Ballymerritt 77 Ballinlales 78 Ballyday 79 Ballynostall 80 Ballanen 80 Ballanen 81 Ballygibbon 81 Ballydoogan 82 Ballenlogha 86 Ballenlogha 87 Ballegowen 89 Bearnaboy 91 Ballenoe 92 Ballanegare 93 Barroige 95 Ballenekill 94	Ballendaffe Ballyolary als Ballycleary Ballycleary Ballycleary Ballycleary Ballymore Brackloneighter Ballymore Brackloneighter Ballymore Ballinterian Bellinakill Bonrom Ballymore Ballinterran Bellanacorr Bellanacorr Borebannagh	Bogg wast Ballaboy Beallegaddy 228
A Ardane Ilin Ardaneven Ardaneven Ardaneven Argard Ardrahen KILLYAN & BAR°. A Aghemuck Agheraghar TEAQUIN BAR°. A	Bowcower Bowcrower Balleyne Balleyne Balleynikill Ballalaglunge Ballymurry Bunadubber Bolenane 13 14 Bowcrower 14 Ballagh bis Beagh bis Boheroane bis Boheroane bis Boheroane Lough 16 Balleyne Ballycashane Ballycashane Ballycashane Ballycashane Ballycashane Ballycashane Ballycashane Ballinclagg 33	Bellana 50 Barcline 70 Ballinsmall 71 Ballindrumny 72 Balleniskull 73 Balleniskull 73 Ballintronane 75 Ballygardican 76 Ballymerritt 77 Ballinlales 78 Ballyday 79 Ballynostall 80 Ballanen 80 Ballagliboon 81 Ballygibbon 81 Ballygibbon 82 Boheleak 86 Ballenlogha 87 Ballegowen 89 Bearnaboy 91 Ballenoe 92 Ballanegare 93 Barroige 95 [Ballenekill 94 Balleshanevohy 103	Ballendaffe Ballycleary als Ballycleary Ballycleary Ballycleary Ballycleary Ballymore Brackloneighter Ballymore Ballendassie Bellinakill Bonrom Ballymore Ballymore Ballymore Ballinterran Blenguosse Ballanacorr Borebannagh Bohill	Bogg wast Ballaboy Beallegaddy 228 Bogg wast 229 Bog wast Severall Parcells Baro Ballabor Baroklonbegg 236 Ballyworrie 238 Bellanclare 241 Bellagare 242 Benbegg 254 Ban 255 Ballydauid 257 Ballemetagh Baro Loughreagh Baro Baroklonbegg 259 Ballemetagh Baroklonbegg 256 Ban 257 Ballemetagh 257 Ballemetagh Baroklonbegg 259 Ballemetagh 259 Baroklonbegg 257 Ballemetagh 259 Baroklonbegg 259 Ballemetagh 259 Baroklonbegg 259 Ballemetagh 259 Baroklonbegg 259 Ballemetagh 259 Baroklonbegg 259 Baroklonbegg 259 Ballemetagh 259 Baroklonbegg 259 Baroklonbegg
A Ardane Ilin Ardaneven Ardaneven Ardanevin Aggard Ardrahen KILLYAN & BAR°. A Aghemuck Agheraghar Teaquin Bar°. A Annaghbegg A	Bowcower Bowcrower Bowcrower Bowcrower Bowcrower Bogwast Bollyner Ballynikill Bolenane 13 14 14 14 15 16 16 16 16 16 16 16	Bellana 50 Barcline 70 Ballinsmall 71 Ballindrumny 72 Balleniskull 73 Balleniskull 73 Ballintronane 75 Ballygardican 76 Ballymerritt 77 Ballinlales 78 Ballyday 79 Ballynostall 80 Ballanen 80 Ballagliboon 81 Ballygibbon 81 Ballygibbon 82 Boheleak 86 Ballenlogha 87 Ballegowen 89 Bearnaboy 91 Ballenoe 92 Ballanegare 93 Barroige 95 [Ballenekill 94 Balleshanevohy 103	Ballendaffe Ballyoleary als Ballycleary Ballycleary Ballymore Brackloneighter Ballycallow Ballymerer Ballycallow Ballymerer Ballymerer Ballymerer Ballymerer Ballymerer Ballymellane Killyan & Bare Ballenlassie Bellinakill Bonrom Ballynecorra Ballinterran Blenguosse Bellanacorr Borebannagh Bohill Ballincurry 162	Bogg wast Ballaboy Beallegaddy 228
A Ardane Ilin Ardaneven Ardaneven Ardanevin Aggard Ardrahen KILLYAN & BAR°. A Aghemuck Agheraghar Teaquin Bar°. A Annaghbegg Atteroulagh	Bowcower Bowcrower Ballynikill Salleynikill	Bellana Barcline Barline Ballinsmall Ballinsmall Ballindrumny Balleniskull Ballintronane Ballygardican Ballygardican Ballymerritt T7 Ballinlales Ballyday Ballynostall Ballafinton Ballygibbon Ballanen Ballygibbon Ballanen Ballygibon Ballenlogha Ballenlogha Ballenoge Ballenoge Ballenoee Ballaneare Balloge Ballaneare Ballenoee Ballaneare Balloge Ballenoee Ballaneare Balroige Ballenoee	Ballendaffe Ballyoleary als Ballycleary Ballycleary Ballymore Brackloneighter Ballymore Brackloneighter Ballymore Brackloneighter Ballymore Brackloneighter Ballymore Brackloneighter Ballymore Brackloneighter Ballymore Ballymore Ballymore Ballymore Ballymore Ballynellane Ballinakill Bonrom Ballynecorra Ballinterran Blenguosse Bellanacorr Borebannagh Bohill Ballincurry Bog wast	Bogg wast
A Ardane Ilin	Bowcower Bowcrower Bowcrower Bogwast Balleyne Ballynikill Ballaglunge Ballymurry Bunadubber Bolenane Burnagh Ballagh bis Boheroane bis Boheroane Lough Ballyeghnagh Ballycashane Ballinclagg Ballyroe Balladorahan 7 8 8 8 8 8 8 8 8 8 8 8 8	Bellana 50 Barcline 70 Ballinsmall 71 Ballindrumny 72 Balleniskull 73 Balleniskull 73 Ballintronane 75 Ballygardican 76 Ballymerritt 77 Ballinlales 78 Ballyday 79 Ballynostall 80 Ballanen 80 Ballagliboon 81 Ballygibbon 81 Ballygibbon 82 Boheleak 86 Ballenlogha 87 Ballegowen 89 Bearnaboy 91 Ballenoe 92 Ballanegare 93 Barroige 95 [Ballenekill 94 Balleshanevohy 103	Ballendaffe Ballyoleary als Ballycleary Ballycleary Ballycleary Ballymore Brackloneighter Ballymore Brackloneighter Ballymore Brackloneighter Ballymore Brackloneighter Ballymore Brackloneighter Ballymore Ballymore Ballymore Ballymore Ballymore Ballymore Ballymore Ballymore Ballinakill Bonrom Ballineurra Ballinterran Blenguosse Bellanacorr Borebannagh Bohill Ballincurry Bog wast Ballagarr Boreball	Bogg wast
A Ardaue Ilin	Bowcower Bowcrower Bowcrower Bowcrower Bowcrower Bogwast Bollynes Ballynikill Ballalaglunge Ballynurry Bunadubber Bolenane 13 14 Ballagh bis Beagh bis Boheroane bis Boheroane Lough 16 Ballynash 16 Ballynash 28 Bally als Bowly 29 Ballycashane Ballyncashane Ballyncashane Ballyroe Ballyroe 33 36 Ballyroe Ballymahine 37 37 37 37 37 37 37 3	Bellana Barcline Ballinsmall Ballinsmall Ballindrumny Balleniskull Ballintronane Ballygardican Ballygardican Ballymerritt Ballinlales Ballynostall Ballafinton Ballydoyaul Ballafinton Ballydoogan Ballydoogan Ballydoogan Ballydoogan Ballenoogan Boheleak Ballenlogha Ballenooe Ballanen Ballenooe Ballaneare Ballaneare Ballenooe Ballaneare Ballenooe Ballaneskill Balleshanevohy Ballenooile Balleshanevohy	Ballendaffe Ballyolary als Ballycleary Ballycleary Ballycleary Ballycleary Ballymore Brackloneighter Ballymore Brackloneighter Ballymore Brackloneighter Ballymore Ballinakill Bonrom Ballynecorra Ballinterran Blenguosse Bellanacorr Borebannagh Bohill Ballincurry Bog wast Ballagarr Bellagaraterriffe Bellagaraterriffe	Bogg wast Ballaboy Beallegaddy 228
A Ardane Ilin	Bowcower Bowcrower Bowcrower Bowcrower Bowcrower Bogwast Bollymakill Salleyne Ballynikill Sallalaglunge Ballymarry Bunadubber J12 Bunadubber Bolenane J3 J4 Ballagh bis Ballymagh J4 J4 J4 J6 J6 J6 J6 J6	Bellana Barcline Barline Ballinsmall Ballinsmall Ballindrumny Balleniskull Ballintronane Ballygardican Ballygardican Ballymerritt T7 Ballinlales Ballyday Ballynostall Ballafinton Ballygibbon Ballanen Ballygibbon Ballanen Ballygibon Ballenlogha Ballenlogha Ballenoge Ballenoge Ballenoee Ballaneare Balloge Ballaneare Ballenoee Ballaneare Balloge Ballenoee Ballaneare Balroige Ballenoee	Ballendaffe Ballyoleary als Ballycleary Ballycleary Ballycleary Ballymore Brackloneighter Ballymore Brackloneighter Ballymore Brackloneighter Ballymore Brackloneighter Ballymore Brackloneighter Ballymore Ballymore Ballymore Ballymore Ballymore Ballymore Ballymore Ballendassie Bellinakill Bonrom Ballinterran Blenguosse Bellanacorr Borebannagh Bohill Ballincurry Bog wast Ballagarr Bellagaraterrifie Ballenmoormenlagh	Bogg wast Ballaboy Beallegaddy 228
A Ardaue Ilin	Bowcower Bowcrower Bowcrower Bowcrower Bowcrower Bogwast Balleyne Ballynikill Sallalaglunge Ballynikill Ballalaglunge Ballymurry Bunadubber I3 Burnagh I4 Ballagh bis Boheroane bis Boheroane bis Boheroane Lough I6 Longford Bare Ballyaghnagh 28 Ballyaghnagh 29 Ballycashane Ballinclagg Ballinclagg Ballinclagg Ballycashane Ballinclagg Ballyoe Ballymahine Ballymahine Ballymahine Ballynoony Ballyn	Bellana Barcline Barline Ballinsmall Ballinsmall Ballindrumny Balleniskull Balleniskull Ballintronane Ballygardican Ballygardican Ballymerritt Frame of the state	Ballendaffe Ballyoleary als Ballycleary Ballycleary Ballymore Brackloneighter Ballycallow Ballymore Brackloneighter Ballycallow Ballymore Ballycallow Ballymore Ballymore Ballymore Ballynellane KILLYAN & BARO. B Ballenlassie Bellinakill Bonrom Ballynecorra Ballinterran Blenguosse Bellanacorr Borebannagh Bohill Ballincurry Bog wast Ballagarr Bellagarr	Bogg wast Ballaboy Beallegaddy Bogg wast Bogg
A Ardane Ilin Ardaneven Ardaneven Ardaneven Ardaneven Aggard Ardrahen KILLYAN & BAR°. A Aghemuck Agheraghar TEAQUIN BAR°. A Annaghbegg Atteroulagh Annaghmore Ararow I71 Ararow I71 Annagh I75	Bowcower Bowcrower Bowcrower Bogwast Balleyne Ballynikill Ballaglunge Ballymurry Bunadubber Bolenane Burnagh Ballagh bis Beagh bis Boheroane bis Boheroane Lough Longford Bare B Ballyeghnagh Bally als Bowly Ballycashane Ballinclagg Beallashrugher Ballyroe Balladorahan Ballymahine Ballynuroony Ballytranilla 7 8 8 8 8 8 Ballyeghnagh 28 8 8 Ballyeghnagh 29 8 Ballycashane 33 8 Ballyroe Ballinclagg 36 8 Ballyroe Balladorahan Ballymahine Ballynuroony Ballytranilla	Bellana Barcline Barline Ballinsmall Ballinsmall Ballindrumny Balleniskull Ballintronane Ballygardican Ballygardican Ballymerritt T77 Ballinlales Ballyday Ballynostall Ballafinton Ballygibbon Ballanen Ballygibbon Ballanen Ballygibbon Ballenlogha Ballenlogha Ballenooe Ballenooe Ballanen Ballenooe Ballanen Ballenooe Ballanen Ballenooe Ballanen Ballenooe Ballanen Ballenooe Ballaneare Barroige Barroige Barroige Ballenekill Balleshanevohy	Ballendaffe Ballyoleary als Ballycleary Ballycleary Ballycleary Ballymore Brackloneighter Ballymore Brackloneighter Ballymore Brackloneighter Ballymore Brackloneighter Ballymore Ballymore Ballymore Ballymore Ballymore Ballymore Ballymore Ballynellane Ballenlassie Bellinakill Bonrom Ballyneorra Ballinterran Blenguosse Bellanacorr Borebannagh Bohill Ballincurry Bog wast Ballagarr Bellagaraterriffe Ballenmoormenlagh Balligortatreene Ballinvogher	Bogg wast Ballaboy Beallegaddy Bogg wast Bogg
A Ardaue Ilin	Bowcower Bowcrower Bowcrower Bowcrower Bogwast Balleyne Ballynikill Ballalaglunge Ballymurry Bunadubber Bolenane Burnagh Ballagh bis Beagh bis Boheroane bis Boheroane Lough Longford Bare B Ballyeghnagh Bally als Bowly Ballycashane Ballinclagg Beallashrugher Ballyroe Ballyroe Ballymahine Ballymahine Ballynanie Ballynanilla Bogganmore	Bellana Barcline Ballinsmall Ballinsmall Ballindrumny Balleniskull Ballintronane Ballygardican Ballygardican Ballymerritt Frame of the state of the	Ballendaffe Ballyoleary als Ballycleary Ballycleary Ballycleary Ballymore Brackloneighter Ballymore Brackloneighter Ballymore Brackloneighter Ballymore Brackloneighter Ballymore Brackloneighter Ballymore Ballinterian Blenguosse Bellanacorr Borebannagh Bohill Ballincurry Bog wast Ballagarr Bellagaraterriffe Ballenmoormenlagh Ballintertare Ballinterine Ballinterine Ballinterine Ballagaraterriffe Ballenmoormenlagh Ballinterine Ballinterine Ballinterine Ballinterine Ballinterine Ballenmoormenlagh Ballinterine Ba	Bogg wast Ballaboy Beallegaddy 228
A Ardane Ilin Ardaneven Ardaneven Ardanevin Aggard Ardrahen KILLYAN & BAR°. A Aghemuck Agheraghar A Agheraghar A Annaghbegg Atteroulagh Annaghmore Aranagh Annagh Annagh BAR°. DUNMORE BAR°.	Bowcower Bowcrower Bowcrower Bowcrower Bogwast Balleyne Ballynikill Ballalaglunge Ballymurry Bunadubber Bolenane Burnagh Ballagh bis Beagh bis Boheroane bis Boheroane Lough Longford Bare B Ballyeghnagh Bally als Bowly Ballycashane Ballinclagg Beallashrugher Ballynoe Ballymahine Ballymahine Ballymanine Ballynanony Ballytranilla Bogganmore Ballyowly 7 8 8 8 8 8 8 8 8 8 8 8 8	Bellana Barcline Ballinsmall Ballinsmall Ballindrumny Balleniskull Ballintronane Ballygardican Ballygardican Ballymerritt Ballinlales Ballynostall Ballafinton Ballanen Ballydogan Ballydogan Ballydogan Ballenoopan Ballenoop	Ballendaffe Ballyoleary als Ballycleary Ballycleary Ballymore Brackloneighter Ballycallow Ballycallow Ballyrefragh Ballynellane KILLYAN BARD B Ballenlassie Bellinakill Bonrom Ballynecorra Ballinterran Blenguosse Bellanacorr Borebannagh Bohill Ballincurry Bog wast Ballagarr Bellagaraterriffe Ballenmoormenlagh Ballgortatreene Ballinvogher Bog wast Bonfadenboy Ballandary Bog wast Bonfadenboy Bog wast Bonfadenboy	Bogg wast Ballaboy Beallegaddy 228
A Ardane Ilin Ardaneven Ardaneven Ardaneven Ardaneven Aggard Ardrahen KILLYAN & BAR°. A Aghemuck Agheraghar TEAQUIN BAR°. A Annaghbegg Atteroulagh Annaghmore Ararow I71 Ararow I71 Annagh I75	Bowcower Bowcrower Bowcrower Bogwast Balleyne Ballynikill Ballaglunge Ballymurry Bunadubber Bolenane Burnagh Ballagh bis Beagh bis Boheroane bis Boheroane Lough Longford Bare B Ballyeghnagh Ballyals Bowly Ballycashane Ballinclagg Ballycashane Ballinclagg Ballyals Bowly Ballyanhine Ballymahine Ballymahine Ballymahine Ballymahine Ballywowly Ballyowly Ballyowly Ballyowly Ballyowly	Bellana Barcline Barline Ballinsmall Ballinsmall Ballindrumny Balleniskull Balleniskull Ballintronane Ballygardican Ballygardican Ballymerritt T7 Ballinlales Ballyday Ballynostall Ballafinton Ballanen Ballygibbon Ballanen Ballygibbon Ballenogan Boheleak Ballenlogha Ballenlogha Ballenoee Bearnaboy Ballenoee Ballanee Ballenoee Ballanee Ballenoee Ballanegare Ballenoee Ballanegare Ballenoee Ballanegare Ballenooe Ballanegare Ballenooe Ballanegare Ballenooel Ballenoee Ballanegare Ballenoeel Ballinecloghy	Ballendaffe Ballyoleary als Ballycleary Ballycleary Ballymore Brackloneighter Ballycallow Ballycallow Ballymere Ballymere Ballycallow Ballynellane KILLYAN & BARO KILLYAN BARO B Ballenlassie Bellinakill Bonrom Ballynecorra Ballinterran Blenguosse Bellanacorr Borebannagh Bohill Ballincurry Bog wast Ballagarr Bellagaraterriffe Ballenmoormenlagh Ballinvogher Bog wast Bonfadenboy Ballanadacker Ballanadacker	Bogg wast Ballaboy Beallegaddy 228
A Ardane Ilin Ardaneven Ardaneven Ardaneven Aggard Ardrahen KILLYAN & BAR°. A Aghemuck Agheraghar Agheraghar A Annaghbegg Atteroulagh Annaghmore Ararow I71 Ararow A Dunmore Bar°. A Dunmore Bar°. A	Bowcower Bowcrower Bowcrower Bogwast Balleyne Ballynikill Ballalaglunge Ballymurry Bunadubber Bolenane Burnagh Ballagh bis Beagh bis Boheroane bis Boheroane Lough Longford Bare B Ballyeghnagh Ballyals Bowly Ballycashane Ballinclagg Beallashrugher Ballyroe Ballyoe Ballymahine Ballymahine Ballynroony Ballytranilla Bogganmore Ballyowly Ballyowl	Bellana Barcline Barline Ballinsmall Ballinsmall Ballindrumny Ballindrumny Balleniskull Ballintronane Ballygardican Ballygardican Ballymerritt T77 Ballinlales Ballyday Ballynostall Ballafinton Ballygibbon Ballanen Ballygibbon Ballanen Ballygibbon Ballanen Ballygibbon Ballenoopa Ballenoop Ballinoop Ballino	Ballendaffe Ballyoleary als Ballycleary Ballycleary Ballymore Brackloneighter Ballycallow Ballymore Brackloneighter Ballymore Brackloneighter Ballymore Brackloneighter Ballycallow Ballymore Ballymore Ballymore Ballymore Ballymore Ballymore Ballymore Ballymore Ballynellane Ballenlassie Bellinakill Bonrom Ballynecorra Ballinterran Blenguosse Bellanacorr Borebannagh Bohill Ballincurry Bog wast Ballagarr Bellagarr Ballycloughdacker	Bogg wast Ballaboy Beallegaddy 228
A Ardane Ilin Ardaneven Ardaneven Ardaneven Aggard Ardrahen KILLYAN & BAR°. A Aghemuck Agheraghar Agheraghar A Annaghbegg Atteroulagh Annaghmore Ararow I71 Ararow A Dunmore Bar°. A Dunmore Bar°. A	Bowcower Bowcrower Bowcrower Bowcrower Bogwast Balleyne Ballynikill Ballalaglunge Ballymurry Bunadubber Bolenane Burnagh Ballagh bis Beagh bis Boheroane bis Boheroane Lough Longford Bare B Ballyeghnagh Bally als Bowly Ballycashane Ballinclagg Ballycashane Ballinclagg Ballyroe Ballinclagg Ballyroe Ballymahine	Bellana Barcline Ballinsmall Ballinsmall Ballindrumny Ballindrumny Balleniskull Ballintronane Ballygardican Ballygardican Ballymerritt Frame of the state of the	Ballendaffe Ballyoleary als Ballycleary Ballycleary Ballymore Brackloneighter Ballymore Brackloneighter Ballymore Brackloneighter Ballymore Brackloneighter Ballymore Brackloneighter Ballymore Brackloneighter Ballymore Ballymore Ballymore Ballymore Ballymore Ballymore Ballynellane Ballenlassie Bellinakill Bonrom Ballynecorra Ballinterran Blenguosse Bellanacorr Borebannagh Bohill Ballincurry Bog wast Ballagarr Bellagaraterriffe Ballenmoormenlagh Ballinendagh Ballinourtene Ballinvogher Bog wast Bonfadenboy Ballanadacker Ballycloughdacker Ballygadd 168	Bogg wast Ballaboy Beallegaddy Bogg wast Bogg wast Bogg wast Bogg wast Bogg wast Severall parcells ATHENREE BARO B Bruskagh Bracklonbegg Bellanclare Bellagare Bellagare Bellagare Benbegg Ban Bruskagh Bellanclare Bellagare Bellydauid Bellagare Bellydauid Bellagare Bellydauid Bellagare Bellydauid Bellagare Bellydauid Bellagare Bellydauid Bellydauid Bellydauid Bellydauid Bellydauid Bellydauid Bellydauid Bellydauid Bellygasta Bellydauid Bellydauid Bellygasta Bellydauid Bellygasta Bellydauid Bellygasta Bellydauid Bellygasta Bellydauid Bellygasta Bellydauid Bellygasta Bellygasta Bellydauid Bellygasta
A Ardane Ilin Ardaneven Ardaneven Ardaneven Aggard Ardrahen KILLYAN & BAR°. A Aghemuck Agheraghar Teaquin Bar°. A Annaghbegg Atteroulagh Annaghmore Ararow I71 Ararow Dunmore Bar°. A Dunmore Bar°. A	Bowcower Bowcrower Bowcrower Bogwast Balleyne Ballynikill Ballalaglunge Ballymurry Bunadubber Bolenane Burnagh Ballagh bis Beagh bis Boheroane bis Boheroane Lough Longford Bare B Ballyeghnagh Ballyals Bowly Ballycashane Ballinclagg Beallashrugher Ballyroe Ballyoe Ballymahine Ballymahine Ballynroony Ballytranilla Bogganmore Ballyowly Ballyowl	Bellana Barcline Barline Ballinsmall Ballinsmall Ballindrumny Ballindrumny Balleniskull Ballintronane Ballygardican Ballygardican Ballymerritt T77 Ballinlales Ballyday Ballynostall Ballafinton Ballygibbon Ballanen Ballygibbon Ballanen Ballygibbon Ballanen Ballygibbon Ballenoopa Ballenoop Ballinoop Ballino	Ballendaffe Ballyoleary als Ballycleary Ballycleary Ballymore Brackloneighter Ballycallow Ballymore Brackloneighter Ballymore Brackloneighter Ballymore Brackloneighter Ballycallow Ballymore Ballymore Ballymore Ballymore Ballymore Ballymore Ballymore Ballymore Ballynellane Ballenlassie Bellinakill Bonrom Ballynecorra Ballinterran Blenguosse Bellanacorr Borebannagh Bohill Ballincurry Bog wast Ballagarr Bellagarr Ballycloughdacker	Bogg wast Ballaboy Beallegaddy 228

¹The text of volume 10 (part 11) begins with this alphabet. The pagination is to the text. See page 7 of this volume for the alphabet to vol. 9 (part 1).

	AN ALPHABET OF	PART OF THE COUNTY	OF GALWAY	155
Ballyblowagh	Crantagher	Coolecartane]	Clunicastle	Creggannae
Ballyshea	Coilemore bis	Comon bis } 40	Comon	Coolerahy
Darmesime	Carrowreagh 13	Cappagh	Carrowgarane > 74	Carrowconogner
Severall times Ballinla	Carriough	Corragh als	Clunlua	Carrowmore J Comons Severall peells 113
Ballymaclomane .	Carrowroe	Claggernigh 47	Carrowmore	Carrowconnogher
Ballinahiny 272	Caldragh	Clonesmuck,	Carrowstellogh	in Severall parcells >114
Ballynolin bis	Curragh bis	Caggalla 5	Carrowkeele 76	Comons Severall peells J
Ballinlea bis	Cordough } 14	Clonegea 48	Carrindue 77	Comons Severall peells 117
Ballynecloghy	Cootagh	Comakiny	Comons Severall pcells	Carrynanclogh } 118
Ballingarrin	Comon thrice	Carrowkeanagh 50	Comons Severall peells } 88	Carrownehuble
Ballyleantemple	Clooneagher > 15	Carraghinan als	Curban	Caherrishancarragh 119
Buroge als Broge \273	Carrowroe	Cleatragh Michile } 51	Comons Severan peens)	Cahirnesplanky 120
Ballychornaugher	Claddagh	Coolebeg	Carindue als)	Carrowmannagh als
Ballychoonaghter 274	Clonberne 16	Cornemickly als 52 Cornemuckelly	Cloghrosty 79	Carrowstillagh
Ballychoonaghter 274 Buockyne 275	Cappanyguine	Corballybegg	Carrowmore	Cahercoileyer als \\
Ballyglasse 277	Cornemynane	Carrowinlan als > 53	Comons Severall peells 79	Cregreny }
Ballengarry 280	Cloonagh } 17	Carrowinmuny	Common 80	Carrowmorenecarragh 123
Boherduffe 282	Clanboe 5	Camgorte	Cloghbrack 81	Cappagh bis
Balleneknock }283		Corballymore 54	Cahirrobert 81 Comons Severall peells	Carrane >124
Ballinecrega als	Longford Baro	Cloghbracke	Carvardneroe	Caherkillin
Ballinvona		Clonfehen als	Carrowmore > 82	Creggaturla }125
Ballyhugh >287	C	Cloonfagh	Comons Severall peells J	Cahirkynenvy)
Ballynacregy	C1	Citotineagii ais	Cloodagaffe	Cahernan
Ballyanvony	Cloonekellogh	Cloonfehin	Cloonowen 83	Coile 126
	Cleonemore	Cloonenyanyne 56	Curragh Comons severall peells	Caherhenry
	Cloonemasky	als Clonnenyne	Conerreogh 84	Comons Severall peells)
Bellamoe & Baro	Clare 27	Correnegillagh } 58	Comons Severan peens	Clogh Han
C	Common ors	Cultime j	Clooncoe Severall peells 85	Carryglasse als
	Consubble J		Comons Severall peells 87 Comons Severall peells 89	Cahergovan }127
Cornaveagh	Cannagallogh	Carrowclogh als > 59 Coorclogh	Coolyfin	Clonteige
Carrownaclough	Common 29	Cloghanbegg	Coilemore bis > 90	Carrownoe
Cloonecoony (2	Cappaghbegg	Carrocoore (60	Common	Carrowbane
Cartion	Coure als Core 30	Ciandune	Carrowerom } 91	Cahirballnow 128
Caldraghmyhall	Comons Severall peells	Cloughane	Comons Severan peens	Carrownagorr \\ 128
Caltampane	Carrowkellane	Cappaghlevan 61	Craige	Caheraninra
Culleraghane	als Carrowkillane > 31	Carrocoore	Comon bis } 93	Cahirdavaine
Comon in Kilbyonet > 3	Carrowinduske als	Cloonpraske \ 62	Carrowgellane (Crossderry bis
Parish	Carrowindekine	Carrowerra	Carrowice dis	Classegany
Cregane	Craviagh 32	Cappaghkelly	Cappagh }	Corhower 129
Comon thrice in sd. parish	Cnockanlaghkeigh	Clonecosha thrice	Craiginmore > 95 Comon bis	Chashegany thrice
Coyltefadagh	Cowlponry 33	Cahir als 63	Craggiphogg	Carhower
Comon in Boynagh Parish > 5	Coolenegerigh 34	Caigher bis	Common thrice	Culdona
Clooncon	Craggeene 35	Cloonconabegg	Comon 97	Carnamonish \130
Cloonedowell	Corballybegg thrice	Clonepreiske	Controversy Severall parcells of Mount } 98	Cregreah
Clownelaragh	Cooleroe 36	Culline } 64	Comons Severall peells 99	Carrowbrown bis 133
Carrowliffbegg > 6	Clonferta	Cloonconry	Comons Severall peells 100	Castlegare)
Clownemendagh	Clarrerry	Clownrollish als	Cloonrush 102	Carrowgarriffe
Clowncrose	Commons severall	Clonnish } 65	Common 103	Corveigh \134
Cloonecoose	Cormackoge als	Corroghra als	Cloonbirne }104	Collagh Coolekeene
Coologe 7	Coolemnye	Corrintanwally	Cloonteoaghter	Cloghmoile Severall peells 135
Clancolane	Ceappanaghten	Colebane	Cooldorrogh \ 105	Coilebaghla 136
Common	Corbane als 38	Clonconamorea als > 66	Common bis 105	Cowroe
Cloudes 8	Carrowbane	Clonconabegg		Cowbegg
Cloonfaghney	Common bis	Clooncanabegg	DUNKELLIN BAR®	Carrowkeele }138
Carrowkell	Clinagha 39		C	Caherdangin
Carrowniclogher 9	Carrowyagh		Caherforvas)	Carnantomas
Common)	Corranagh 40	LEITRIM & BARO	Clonidonoghoe } >108	Carrowgarrow)
Corlick	Clonlaghane		Comons Severall pcells	Cargeclary
Comon	Cullenegore } 41	C	Cregganta \	Cregcley }140
Clouncough	Cearrownykilly		Carrownacrosse	Caherkrea
Cormuckow (11	Carrowclare } 42	Crannagh \ 60	Carroweaslane	Castle qr
Coolecram	Camus bis 43	Commons thrice	Cargin	Cirowroge J
Cnocknaroe	Clonfert } 44	Common 70	Carrowkeele	Cullenagh
Carrenderry	0 11 1	Capoughcure	Carrowmanyhine 110	Cloghrokey 140
Carroroe 12	Commons Severall } 45	Carrowneoun 71	Cahervher als Cahirviller	Coologh
Comon	Clonecease	Common 72	Caherilangy	Carrowmorrogh 141

Clonestellagh	Coldragh bis	Carrownesirgy)	Carramore 218	Carrowlisse
0 1 11 >142	Ci i		Common all binds alon	Cl II-
	C-1-11		0 1	
01 1 5	Coolespadden	Corgercater	Coole	Ciungiasse
Caherduffe }	Cooleannon als	Crosseater }	Carronvolane (219	Carratubber
Common	Clonecany	Commons > J	Curraneboghy 219	Carratubber 257
Cahernicky 144	Comons severall J	Crossoter] 193	Carronegee	Clurhan 258
Crannagh 145	Corboughlin	and the same of th	Common	Carperall 259
Caherglossane 146	Corclare Corncasky 168		Carroward 220	Cloghernackamon 261
Caherhagertan)	Comons Severall J	Dunmore Baro	Carroward)	
Carromemurrogh	Comono Coveran	Deninona Dim	Cld	
C		С	Classesses	
			Clade Ca Lie	T 1 D. no
			Cleduffe bis	LOUGHREAGH ½ BARO
Clognehenry	Teaguin Baro	Carronghane bis 195	Caronecell J	
Choghballymore)		Clonagh	Cluncurrey }222	C.
Coolenecreanagh >148	c	Carranarough > 196	Common 5	
Coolenecarragh		Carrowcaslane	Clunecurrey \	Cahir bis
Cloghbuoly bis 150		Carronalaghy \	Clonemoylan 223	Cnockaniny >266
Carrowkelly	Cloonecoyleighter thrice 17	Carrowreough }197	Cloneglasse	Carrin
Cappeleary >151	Cloonecoynereighter)	Carrowtonlaske 198	Clonbarre >224	6-1:1-4
Cartrounehalle	CI 1		Clanalizana	Cahirohanna
0 1:1-	Cloonekeeneoughter als		Canaluga S	200
6.1	6 1 1 5	Commence		Cosmona (200
2153	Gortnecheffer	Carromonin 200	Clontin \(\frac{220}{220}	Caskargy
Carnamboodan	Carrowmore	Comon thrice	Cauoghery }	Carrowerrick
Caherbane	Clunecatt 19	Carrogurrin }201	Comon	Castleboy bis 267
Creghduffe }154	Cregane	Clonfush }201	Cloneaskeragh	Carrownadaffy als (207
Carrowmore	Caringshesh	Carrownamone	Clarewoter }228	Cloonemanagh bis
Coolenegrosse	Carrowlena 20	Clandarrane	Clareiter	Cloghan bis
Carrowmannagh \155	Carrocar	Clonallkeragh 202	Carrowbeath 229	Carrowmoreagh >268
Caherlea	C	Cox	C	C
	C			
Common 155	Carrownylough bis	Conarrack 203	Carrowclorin 231	Crogosty 269
	Cappa }21	Connogher		Cahirniny
	Corkullane	Carroghane 204	4	Cregrogy }270
KILLYAN ½ BARO	Curraghmore	Carrorugh f204	ATHENREE & BARO	Curhin
	Curraghmore	Carrongarry	The state of the s	Carhinrowagh \
Criggandue	Covlesmaghane	Carronanan	C	Carnaselly }271
Clondale	C	Complement		Cahiertogher
C+1	Common	C	Currogh	2 7412
	C		C-til-	
01. 11: 1	Carragarragh }170	Carrohoota (203	234	Cahierkrea als
Clonrolligh	Cionoran	Clongarra	Carrowneamon	Caherkregher
Clonrolin	Clomaloge	Carro-Thomas	Cregg J	Carrirabegg }274
Carrownagaple	Carrowkeele >171	Cunjolta	Crequile 235	Caherchreghteragh
Carrownagaine	Carrownobber	Cloundargan 206	Carrowkeele 236	Cowhin
Clonyscarbery	Carrowcornovragh 172	Culternoneene	Cahirnegarry 237	Cahiercregheragh 275
Carrowmore 158	Controversie	Cloumous >207	Coolfadda 238	Cahernemuck)
C ~ C	C11 >173	C	Continue	0
C	Continuis	Carronacley	C-1:1 m:-	0 11
0 1 1 1	Controversie		>239	
Carbonnafranz	Caroleagh }174	Carronucky	Carnamore	Cahirduffe }277
Carnownanevy	Comon Severall pcells	Comon	Carnanmore J	Cahernemona
Common Severall parcells)	Carrowleagh	Carrakullin	Carra	Caherbristy
Carrowroe }160	Carroferekin >175	Carcanashawnes	Coocorchie >240	Caherhanehoe
Commons Severall parcells \ 160	Carrandow	Carrowvew 209	Carrowenclery	Cornacklery
Cregganegrogy	Creran	Carronsure	Carrowentubber)	Caherneman j
Cluonsenny	Corsgagh	Clonkean	Clonmeane	Clownowe 278
Commodition	Campbola X177	Commons >210	2241	0.1
Charles	Carrones	Commencedon	Commendation	
Crewrore >161	Carretrean	Carronagurr	Carrowmore 242	Carrownecarraha >279
Cappagh	Controversie }179	Carrowgarr	Carrowmore 244	Controversie
Clonkeene	Clymore			Carhownamill 280
		Carrowaden	Curfarine	
Clonfinoge	Clough 180	Carrowtrely >212	Crumline }246	Classtockin als]
Clonfinoge	Clough 180 Clonkine \			Classtockin als
Clonfinoge	Clough 180 Clonkine 182	Carrowtrely 212	Crumline }246 Carroreogh }	Classtockin als Cloghstockin
Comons Severall peells	Clough	Carrowtrely 212 Common Carroroe	Crumline 246 Carroreogh 247 Calorente lick 247	Classtockin als
Clonfinoge Cregans Comons Severall peells Caldragd	Clough	Carrowtrely 212 Common Carroroe Carrontroly	Crumline }246 Carroreogh }247 Carrowmeulick 247 Colaran }248	Classtockin als
Clonfinoge Cregans Coffions Severall peells Caldragd Controversie	Clough	Carrowtrely 212 Common Carroroe Carrontroly Carrokeele	Crumline 246 Carroreogh Carrowmeulick 247 Colaran Carrownaglogh }248	Classtockin als
Clonfinoge Cregans Comons Severall peells Caldragd Controversie Comons Severall peells Comons Severall peells	Clough	Carrowtrely 212 Common Carroroe Carrontroly Carrokeele Clonmore	Crumline	Classtockin als Cloghstockin Carrowcloghagh Carrowmore Carrowkeele Cappaghard 284
Clonfinoge Cregans Comons Severall peells Caldragd Controversie Comons Severall peells Corry 162	Clough	Carrowtrely 212 Common Carroroe Carrontroly Carrokeele Clonmore 213	Crumline 246 Carroreogh 247 Carrownaglogh 248 Carrownaglogh Carrownaglogh Carrownaglogh Carrownaglogh Carrownaglogh 249 Cleabrowne 249	Classtockin als Cloghstockin Carrowcloghagh Carrowmore Carrowkeele Cappaghard 284 Clonrahin 286
Clonfinoge Cregans Comons Severall peells Caldragd Controversie Comons Severall peells Corry Clonlyne 162	Clough 180 Clonkine 182 Carrowmore 184 Cullagh 185 Cavrowkeele 185 Cappaghvarroge bis 186 Crannagh	Carrowtrely	Crumline \$246 Carroreogh Carrowmculick 247 Colaran \$248 Carrownaglogh \$248 Carrownacaltry \$249 Carrowmore \$249	Classtockin als Cloghstockin Carrowcloghagh Carrowmore Carrowkeele Cappaghard 284
Clonfinoge Cregans Comons Severall peells Coldragd Controversie Comons Severall peells Corry Clonlyne Comons severall peels 163	Clough	Carrowtrely Common Carroroe Carrontroly Carrokeele Clonmore Carrocule Cappana Cappatrona	Crumline 246 Carroreogh 247 Carrowneulick 248 Colaran 248 Carrownacaltry Cleabrowne Carrowmore Cadough 250	Classtockin als Cloghstockin Carrowcloghagh Carrowmore Carrowkeele Cappaghard 284 Clonrahin 286
Clonfinoge Cregans Comons Severall peells Coldragd Controversie Comons Severall peells Corry Clonlyne Comons severall peels Corry Clonlyne Comons severall peels Cornedrumny 163 Cornedrumny	Clough 180 Clonkine 182 Carrowmore 182 Cullagh 184 Cowlurke 185 Carrowkeele 186 Crannagh 187 Corrygirryboy 187 Carrhewnahoone 187	Carrowtrely	Crumline 246 Carroreogh 247 Carrowneulick 248 Carrownaglogh 248 Carrownacaltry 249 Cleabrowne 249 Carrownore 250 Carrownakoh 241	Classtockin als Cloghstockin Carrowcloghagh Carrowmore Carrowkeele Cappaghard 284 Clonrahin 286
Clonfinoge Cregans Comons Severall peells Caldragd Controversie Comons Severall peells Corry Clonlyne Comons severall peels Corry Clondyne Comons severall peels Cornedrumny Clonebrick 163 163 164	Clough 180 Clonkine 182 Carrowmore 184 Cullagh 184 Cowlurke 185 Carrowkeele 186 Cappaghvarroge bis 186 Crannagh 187	Carrowtrely	Crumline \$246 Carroreogh 247 Carrowneulick 248 Carrownaglogh \$248 Carrownacaltry \$249 Carrowmore \$250	Classtockin als Cloghstockin Carrowcloghagh Carrowmore Carrowkeele Cappaghard 284 Clonrahin 286
Clonfinoge Cregans Comons Severall peells Controversie Comons Severall peells Corry Clonlyne Comons severall peels Corry Clonlyne Comons severall peels Cornedrumny Clonebrick 163	Clough	Carrowtrely Common Carroroe Carrontroly Carrokeele Clonmore Carrocule Cappana Cappatrona Castlenragh Controversie Carrowtrely 213 214 214	Crumline 246 Carroreogh 247 Carrowneulick 247 Colaran 248 Carrownaglogh 248 Carrownacaltry 249 Cleabrowne 249 Carrownore 250 Carrownakoh 250 Carrantarranan 251	Classtockin als Cloghstockin Carrowcloghagh Carrowmore Carrowkeele Cappaghard 284 Clonrahin 286
Clonfinoge Cregans Comons Severall peells Caldragd Controversie Comons Severall peells Corry Clonlyne Comons severall peels Cornedrumny Clonebrick Comons Severall	Clough 180 Clonkine 182 Carrowmore 182 Cullagh 184 Cowlurke 185 Carrowkeele 186 Crannagh 187 Corrygirryboy 187 Carrhewnahoone 188 Carnanan 188	Carrowtrely 212	Crumline 246 Carroreogh 247 Carrowneulick 247 Colaran 248 Carrownaglogh 249 Carrownore 249 Carrownore 250 Cadough 250 Carrownakoh 251 Controversie 251	Classtockin als Cloghstockin Carrowcloghagh Carrowmore Carrowkeele Cappaghard 284 Clonrahin 286 Cahierfare 287
Clonfinoge Cregans Comons Severall peells Caldragd Controversie Comons Severall peells Corry Clonlyne Comons severall peels Cornedrumny Clonebrick Comons Severall Cordrum Condernment Con	Clough	Carrowtrely 212	Crumline 3246 Carroreogh 247 Carrowneulick 247 Colaran 3248 Carrownaglogh 3248 Carrownacaltry 3249 Carrowmore 3249 Carrownakon 3250 Carrantarranan 3251 Controversie 3251 Carroward 3251	Classtockin als Cloghstockin Carrowcloghagh Carrowmore Carrowkeele Cappaghard 284 Clonrahin 286 Cahierfare 287
Clonfinoge Cregans Comons Severall peells Caldragd Controversie Comons Severall peells Corry Clonlyne Comons severall peels Cornedrumny Clonebrick Comons Severall Cordrum Cordruman Cordruman	Clough	Carrowtrely Common Carroroe Carrontroly Carrokeele Clonmore Carrocule Cappana Cappatrona Castlenragh Controversie Clooncrosse bis Cloonerane Common bis	Crumline 246 Carroreogh 247 Carrowneulick 247 Colaran 248 Carrownaglogh 249 Carrownore 249 Carrownore 250 Carrownakoh 251 Controversie 250 Carroward 251 Carroward 253	Classtockin als Cloghstockin Carrowcloghagh Carrowmore Carrowkeele Cappaghard 284 Clonrahin 286 Cahierfare 287
Clonfinoge Cregans Comons Severall peells Caldragd Controversie Comons Severall peells Corry Clonlyne Comons severall peels Cornedrumny Clonebrick Comons Severall Cordrum Cordruman Colvanagh	Clough	Carrowtrely Common Carroroe Carrontroly Carrokeele Clonmore Carpoana Cappana Cappatrona Castlenragh Controversie Cloonerane Common bis Cloondroone Cappalial Controversic Cloonerane Common bis Cloondroone Cappalial Cappalial Cappana Cappana Cappana Cappana Cappana Controversic Cloonerane Common bis Cloonerane Cappana Capp	Crumline 246 Carroreogh 247 Carrowneulick 247 Colaran 248 Carrownaglogh 249 Carrownore 249 Carrownore 250 Carrownakoh 251 Controversie 250 Carroward 251 Carroward 253 Carrowbane 253	Classtockin als Cloghstockin Carrowcloghagh Carrowcore Carrowkeele Cappaghard 284 Clonrahin 286 Cahierfare 287 Bellamoe ½ Bar*
Clonfinoge Cregans Comons Severall peells Coldragd Controversie Comons Severall peells Corry Clonlyne Comons severall peels Cornedrumny Clonebrick Comons Severall Cordrum Cordrum Cordruman Colvanagh Cornanty Clonebrick Comons Severall Cornanty Life Comons Severall Cornanty Life Comons Severall Cornanty Life Comons Severall Life Life Comons Severall Life Comons Severall Life Life Comons Severall Life Life Comons Severall Life Life Comons Severall Life Life Life Life Comons Severall Life Life Life Life Life Life Life Life	Clough	Carrowtrely 212	Crumline	Classtockin als Cloghstockin Carrowcloghagh Carrowcloghagh Carrowkeele Cappaghard 284 Clonrahin 286 Cahierfare 287 Bellamoe ½ Bar* D. Dunnaman 2
Clonfinoge Cregans Comons Severall pcells Caldragd Controversie Comons Severall pcells Corry Clonlyne Comons severall pcels Cornedrumny Clonebrick Comons Severall Cordrum Cordruman Cordruman Colvanagh Cornanty Clonebricks	Clough	Carrowtrely 212	Crumline	Classtockin als Cloghstockin Carrowcloghagh Carrowcloghagh Carrowkeele Cappaghard 284 Clonrahin 286 Cahierfare 287 Bellamoe Bare D. Dunnaman 2 Derryhoppock 3
Clonfinoge Cregans Comons Severall peells Caldragd Controversie Comons Severall peells Corry Clonlyne Coffons severall peels Cornedrumny Clonebrick Comons Severall Cordrum Cordrum Cordruman Colvanagh Cornanty Clonebricks Corraghboy	Clough	Carrowtrely	Crumline	Classtockin als Cloghstockin Carrowcloghagh Carrowmore Carrowkeele Cappaghard 284 Clonrahin 286 Cahierfare 287 Bellamoe Bare Bare D. Dunnaman 2 Derryhoppock 3 Drum 5
Clonfinoge Cregans Comons Severall peells Caldragd Controversie Comons Severall peells Corry Clonlyne Comons severall peels Cornedrumny Clonebrick Comons Severall Cordrum Cordruman Colvanagh Cornanty Clonebricks Corraghboy Comons Severall	Clough	Carrowtrely	Crumline 246 Carroreogh 247 Carrowneulick 247 Colaran 248 Carrownaglogh 249 Carrownore 249 Carrownore 250 Carrownakoh 251 Controversie 251 Carroward 253 Carrowbane 253 Comons Severall 253 Curskeagh 254 Cappockmoole 254	Classtockin als Cloghstockin Carrowcloghagh Carrowcloghagh Carrowkeele Cappaghard 284 Clonrahin 286 Cahierfare 287 Bellamoe Bare D. Dunnaman 2 Derryhoppock 3
Clonfinoge Cregans Coffons Severall peells Caldragd Controversie Coffons Severall peells Corry Clonlyne Coffons severall peels Cornedrumny Clonebrick Comons Severall Cordrum Cordrum Cordrumn Cordruman Colvanagh Cornanty Clonebricks Corraghboy Coffons Severall Clonrough	Clough	Carrowtrely	Crumline	Classtockin als Cloghstockin Carrowcloghagh Carrowmore Carrowkeele Cappaghard 284 Clonrahin 286 Cahierfare 287 Bellamoe Bare Bare D. Dunnaman 2 Derryhoppock 3 Drum 5 Darrow 11 Darrow 12 Darrow 12 Darrow 13 Darrow 13 Darrow 14 Darrow 14 Darrow 15 Darrow 15
Clonfinoge Cregans Comons Severall pcells Caldragd Controversie Comons Severall pcells Corry Clonlyne Comons severall pcels Cornedrumny Clonebrick Comons Severall Cordrum Cordruman Colvanagh Cornanty Clonebricks Corraghboy Comons Severall Cordros Severall Cordros Severall Cordros Severall Cordros Severall Cordros Severall Cordros Severall Corraghboy Comons Severall	Clough	Carrowtrely 212 Common 212 Carroroe 213 Carrokeele 213 Carrocule 213 Cappana 214 Cappatrona 214 Controversie 215 Cloonerane 215 Cloondroone 216 Covelick 216 Common 218	Crumline 246 Carroreogh 247 Carrowneulick 247 Colaran 248 Carrownaglogh 249 Carrownore 249 Carrownore 250 Carrownakoh 251 Controversie 251 Carroward 253 Carrowbane 253 Comons Severall 253 Curskeagh 254 Cappockmoole 254 Clunkenebegg 255	Classtockin als Cloghstockin Carrowcloghagh Carrowcloghagh Carrowkeele Cappaghard 284 Clonrahin 286 Cahierfare 287 Bellamoe
Clonfinoge Cregans Coffons Severall peells Caldragd Controversie Coffons Severall peells Corry Clonlyne Coffons severall peels Cornedrumny Clonebrick Comons Severall Cordrum Cordruman Colvanagh Cornanty Clonebricks Corraghboy Coffons Severall Cloneough	Clough	Carrowtrely	Crumline	Classtockin als Cloghstockin Carrowcloghagh Carrowmore Carrowkeele Cappaghard 284 Clonrahin 286 Cahierfare 287 Bellamoe Bare Bare D. Dunnaman 2 Derryhoppock 3 Drum 5 Darrow 11 Drumcurran 12 Drumcurran 12 Drumcurran 12 Drumcurran 13 Drumcurran 14 Drumcurran 14 Drumcurran 14 Drumcurran 15 Drumcurran 15 Drumcurran 15 Drumcurran 16 Drumcurran 17 Drumcurran 17 Drumcurran 17 Drumcurran 17 Drumcurran 17 Drumcurran 17 Drumcurran 18 Drumcurran 18

LONGFORD BAR®	Dunmore Bar*	ATHENREE & BARO	Dunmore	Glandurke 53 Gortskahell
D.	D.	E.	Farmabox 201	Gortnekelly }54
Control of the Contro	Description Williams	The second secon	Farrinahirrohan 209	Gortrehane }55
Derryhewney 30 Deere Parke	Dromaskin 198 Donbolean 199	Emlagh 238	Farranacrownee }210	Gangin 555 Garmyore 56
Dromskarha \\ \}^{33}	Donbolean 199 Drum 200		Flaskamore 214	Gornagillagh 58
Dromlisnepisly 38	Dawras 204	Loughreagh	Fennoone 219	Gortsalle als }59
Derryhorane }42	Downemore }207	P	Farlaghmore 229	Glaster
Derrymelena	Dunbally	E.	The section of	Glanduffe
Derry 52 Doonecunarain)	Drumbane 210 Dunbrent 212	Errick 267	ATHENREE	Gortskeagh 60 Gorteniskin
Doonecunarain	Drum bis 217	Eggernagaerick 268 Esereoe	Farley 236	Gortinecannagh J
Doonemonerane J	Derryherke 224	Esereoe }269	Farrwine 249	Gortnegasse als
Dangin 55 Duggin	Derrygressell 225	Eskerlabane 271	Feamore 253 Faranakista 258	Gortnegallagh Gortnemannagh
Drumnegleine }57			Farrkill 259	Gortentobber 62
Derryne }	ATHENREE 1 BARO	Bellamoe 1 Baro		Garrane
Derrowe 65	D.		Loughreagh	Gorneara
	Droughty 238	F.	Fanacoddan 269	Gortawly }63
LBITRIM & BAR®	Drumnecourt 239 Derrynateghell 244	Fastane wood 8	Fanacoddan	Cornerduffo
D.	Derrymackloghtney 247	Fadane 5 times \	Fearenvoire 275	Garryard
	Defference 249 Derrydonnell 200	Fadagh ¹ }	Feagh 279	Garrynesallagh als 66
Derry Bogg }72	Derrydonnell 200			Gortywellin
Derry Bogg \ \}^{72} Donery 73	Towards and 1 Dies	Longford	Bellamoe ½ Baro	
Derrycragg 84	Loughreagh 1 Baro	P	G.	Leitrim
Derricahane, Severall parcells }86	D.	Fomsallagh 27 Feaghbegg)		0.1.77
Dromereagh	Derrybrine Mount 273	Feaghmoreoughtragh >28	Garrane }	Gortesillagh 70 Garrane 71
Dromencotty Severall }87	Dugarrane 280	Feighmoreightragh	Gorteenfaddagh	Grange
parcells	Dromnackry 283	Fortskagha }29	Gortnelomy } 4	Gleabe Land 73 Grangemilot
Dromean 100		Farringawna	Gravagh 5	Grangemilot
[Derene 101] Dromarlee 104	Bellamoe ½ Baro	Ferryfeingall 31	Gortylanemoone als)	Glanslatt }77
2101111110	E.	Farrintire	Gortymorney } 7	Gortorin
DUNKELLIN BAR®	2.	Farrgarrome 34 Farrenesker 45	Glinsk 8	Glounty 81
P	Longford Baro	Feenagh 48	Grallaghduffe Galcagh }10	Gortshanaveale 82 Garryclohie
D.	LONGFORD DAR	Fehbreckanes 62	Cortnefeagh	Gortnemona 590
Dunkellin 110	E.		Gortaloughane 511	Gortgarve 92
Drummackrooe 115 Drumuckooe 116	Eskerboy 38	LEITRIM	Gortlean 12 Gorteenedranagh 15	Garranpaddine }93
Dunsandalone 128	Esker 44			Gortekill 94
Derryhuahoilbegg } 129		Fearnicrue }77	Longford	Gorteenegappoge 96 Gortineyeank 97
Drumharsney 147	LEITRIM & BAR®	Farrkill Island 103	LONGFORD	Graiggerry 100
Dowes 152	E.		Gortnemoney 26	Gleabe Land in
1 7	E.	Dunkeilin	Grange qr }28	Cloonrush parish
KILLYAN ½ BAR®	D. D.		Gortaballane	
D.	Dunkellin Baro	Fahy mcTibbott 109 Fieragh 127	Gortelaugh 29	Dunkellin
Derrekipp 161	E	Fieraghmore 128	Gortlane als	2
Derryfadda \		Fedane 140	Gorterea	Gleabe Land }109
Derrymackina j	KILLYNAN 1 BARO	Fearen mcIonack 143 Fearenmenter	Gortinmullin 33	Garranedarragh 110
Drynan 163 Dufference 165	Е.	Spillane 5 ¹⁴⁵	Gortinpadder	Garrane thrice 114 Gleabe Land 116
Darra } 167	E.	Fanareogh 154 Fannamore 155	Graigegowen 34 Gortnecloghy 35	Gortnecloy
Darrowra 5 107	Eskeragh 161	Fannamore 155	Gortnecloghy als \	Gordiaciogny
Teaquin Baro			Cortecorrach	Gortgoen 119 Gortinashrahy 120
	Teaquin Baro	KILLYAN	Gortmoragh 530	Gortgevan 123
D.	Eskerow 191	Finglass 160	Gortimaddin 37 Garranecarse 39	Gayrclone 125 Garrymore 126
			Gortvalle bis	Gortycorry 120
Derringer 19	DUNMORE BARO	Thiann	Gortevally 540	Garranecoyle 127 Gortnatinlea 128
Derringer }21	The second secon	TEAQUIN	2	Glasheganny 129
Derryglassan 174	E.	Faddagh } 18	Gorlinye } 49	Gortnapora
Downan 175 Dereleagh 177	East qur 195	raddane Severali poelis	Gort mcWalter 50 Gortglasse Cleigh	Glanskall als 130
Drifsighane 185	Ellin 216	Fereboy 175 Feigh <i>bis</i> 184	Gortgawne }51	Garranespigidan bis 131
		¹ In Tiaquin par.		
		dum bur.		


Approximate the second	representation and the second second	P20 (00 to 100 t		
Gortnemona	Gleabe Land bis Gortenuran }226	DUNKELLIN	Kill mcRichard)	Knockewanny 89
Gortnerahardy >132	Gortenuran 3220		Killcollmay } 7	Killegowly 92
	- II +1			Training of the state of the st
	Gortincoppull 229	Control of the contro		Killine 93
Gortepory 133		KILLYAN	Knock meskehell 8	Killinedaegh }
Glanbolle)			77131	>04
0 1 1	A contract of the contract of		Warrier B.	Knockdromore
Gortacalla	ATHENREE		Killcooley > 9	Killmoyglass bis 95
Garrane , 134	A STATE OF THE STA	TEAQUIN	Killsallough	
		T.TICKSTV	Term is i	Killederrine \ 99
	Garreduffe 234		Killsalleghter	Several parcens
Gortroe 4 times 135			Killcroonetemple >10	Killadarrina
		DUNMORE	Section 19	
>130	Gortneside 238	DUNMORE		in Severall parcells 5
Gortukirke 5 130	Garrybohally)		Knockagonnell	Killederreene 102
Gortnacannagh 137			Killgarragh	Killrateere 103
	Glanmeene >239	Ammunna		PP-11
Gleabe Land	Gleabe Land	ATHENREE	Killabannon >12	Killrateere 105
Gleabe Land } \ \ \ \ \ \ \ \ \ \ \ \ \ \ \ \ \			Knocknaroe	
			wants &	
	Glaneskeboy 242		213	
Gortenessen	Gragge 243	Loughreagh	Killabeg j 13	DUNKELLIN
Gortenessen			Kildragh	-2.00-20-20-20-20-20-20-20-20-20-20-20-20-2
	Granard 245			The state of the s
Gortetobber 146	Glunavadoge		Kinerieybegg	Knockatowre 108
Gortroe }149	2/11/2/10/10/10/10/10/10/10/10/10/10/10/10/10/	BELLAMOR	Killmarrey 16	Killyhiny 109
Gortboy bis \$149	Ganissheege 254			
the state of the s	Gortbracke		Killmeffoghell 17	Knockrathboy }
Garryduffe 155	Graige 255	I.		Killilly file
				Killily 112
	Gloues bis ,. 256	***************************************	**************************************	
		Longford	Longford	Killcomine 113
KILLYAN		Incherke 43		Killine II7
			Killcuane 26	
7220 TO TO THE REST OF THE RES	Torrowserv	Iskagh 44		Knocknamannagh 118
Gannyemore 159	Loughreagh	Inga 64	Killduliske 27	Killogillin als
Gortronagh 163		Injohaliana ale	Killilonoge	Knockbreaghan 120
Carlo Control	Garrybridge bis		marries in	
Gortecousan 165	AND THE RESIDENCE OF THE PARTY	Inishdilligny 5	Kill als, >31	Killconnerin 123
Garoe als } 167	Greate Parke }266		Killtirebrack	Kearrownemorsagh 124
	Glanalower			TZ1-1-1
Garrowrae 5			Knockanlaghkeigh 33	Knockgloghy 125
	Gleabe Land 267	LEITRIM	Killoghynan \26	Kearowreagh 126
*	Gouldramtaughod			
T		Table 10 1	Knockane	The state of the s
TEAQUIN	24 11 14 14 14 14 14 14 14 14 14 14 14 14	Inishcaltragh	Killbeg 38	Killtullagh 131
	Gortlackan	Inishcaltragh }104	Killorane 40	Knockmoy Abby
Gortneclaffer 18	Gortinanosky			
	Conthern		Killmchugh 42	Killoghter }133
Gregane]	Gortboy 268		KillmoShane 44	Killin
Gortnegeere } 20	Gortlisinicolan 208	DUNKELLIN	7_23000000000000000000000000000000000000	
6 1		DONKELLIN		
Galananora }172			Killyne	Killeighter >134
Gleabe Land f 1/2	Gortooher	Hand Edye 116	Kinaghane	
0.7 1	Gortfeighane			THE PARTY OF THE P
		Imlagh 118	Killorane	Killconwickny 135
Garbelly 51/4	Gortatrim >269	Isherclerhaine 128	Kincheally [Killing
C 1 11	Gortantrin			>127
Grarabrissell }			Killeheragh (40	1 1 1 1 1 1 1 1 1 1 1 1 1 1 1 1 1 1 1 1
Gortinclogh [1/3	Gortanloghan bis		Killatenagh	Kowroe
	Gorthooke 270	77	TZ:11	Transfer and
Gortine 177		KILLYAN	Killenny }49	Kowbegg [138
Gortirunie 179	Glanahelty 271		Killtalasty 149	Killcoane bis (130
Gleabe Land 180	Gortelegart 272	Iskermurry]	Service Control of the Control of th	
	A CONTRACTOR OF THE CONTRACTOR			
Gortnalone 181		Iskerrmoy 5 104	Killogantaw 52	Killcuane
Glanloghra 186	Garrangowne }273		Killenno als	Killcoane }139
The state of the s	Gleanchlaue	7Day Council	Trib ()	
		Teaquin	Killmigha >54	Kingeltagh }140
Graganevdog >187	Gransheagh 274		Killdalaffy	Knockanemartan 5140
	Gallanearara 275	Iskerwolegrene 189		777
6 1 1 1 1 1 1 1 1 1 1 1 1 1 1 1 1 1 1 1		ISKELWOICEICHE 109	Killtormore 55	
Gurteenora			Knockanhy 62	Killmonine (143
Gortinyova > 188	Gortnabrohane als		Knockanquin 63	
	Gortuna 276	D	Worker of the	
	6	DUNMORE	Killine bis 64	Knockaloydegaine 147
Gortevally	Gortatire J		Killiane 65	Knockvallenelev 148
Gornapish }190	Gortnalagh 277	Imerackly 217		
	Contactor		Killymor 66	Knockvalleckleary 149
Grage 191		Island 220		Killinvarra)
Gleabe Land 193	Gortcumenocragh 278	Iland 229		Killinhugh bis > 150
Commence of the St	Gortnecloghy als \270	(4) (10) 229	I provide	77 11 7
	Cortnechicherach		Leitrim	
	Gortneshisheragh)			Kinvoole 151
DUNMORE	Garrane	ATHENREE	Killine	Knockanomillick his
20.310.00	Garrankelly 281	TIMENEDE	>00	YE:11.1 > 152
	A L t t t		Alliee	Killdons 5152
Garrane 195	Gortneskeigh	Ikergannie 250	Killcarbane	Killeenmuntertean als)
Cortnacconare	Correspondent			TEINING
Gortnassonare }196		Iskybracke 254	Khockahemven)	Killine
Granshowe 5190	Gleade		Killbegg 72	Kilgolgan 153
077	Clock a parcella			Tertification
>107	2205	Sales Contraction	Killederdawen 74	Kilternane
Grage		LOUGHREAGH	Knockeile 75	Knigeltagh 154
Gortnaskeghy 200	Gortinaniskey 286	The state of the s		Transland 5
200		Toomtholler	VP****	La Carrier Communication Commu
Common		Isertkelly 272	Killin	Killcornan >155
Garrane }			Killinacrae >76	Kinockgarranebane
Garrane }203				The state of the s
Garradarragh } ²⁰³	Pres tuor		Knockenerge	
Garradarragh $\}^{203}$ Garrocrowhan 205	Bellamoe		Knockaneroe	
Garradarragh } ²⁰³		Bellamoe	Knockanecarogh 77	
Garradarragh \$203 Garrocrowhan 205 Granshoe		Bellamoe	Knockanecarogh 77	Kurviv
Garradarragh	Bellamoe H.		Knockanecarogh	Killyan
Garradarragh		Bellamoe K.	Knockanecarogh	
Garradarragh			Knockanecarogh	Willelook
Garradarragh	H.	K.	Knockanecarogh	Killclogh \
Garradarragh		K. Knockanroe \	Knockanecarogh	Killclogh }161
Garradarragh	H.	K. Knockanroe \	Knockanecarogh	Killclogh }161
Garradarragh	H.	K. Knockanroe } 3	Knockanecarogh 77 Knockanecarrogh }78 Knockaneban Killcolly 79 Kybird 80 Knockbarroon 81	Killclogh } 161 Killakouse } 163
Garradarragh	H. Longford	K. Knockanroe } 3 Killacappie } 3 Killalacklin }	Knockanecarogh 77 Knockanecarrogh } 78 Knockaneban Killcolly Kybird Knockbarroon 81 Killmeene 82	Killclogh }161 Killakouse }163 Kilchestra 165
Garradarragh	H.	K. Knockanroe } 3	Knockanecarogh 77 Knockanecarrogh }78 Knockaneban Killcolly 79 Kybird 80 Knockbarroon 81	Killclogh } 161 Killakouse } 163

The same of the

Teaquin	Knockanaknuckouse)	Lissemore 47	Lissereagh bis	Lecarrownegappoge }239
	Knockaneskirtane >252	Lisgarra }50	Lissinure >150	Tolordia
Killmefoghell 17	Knockbrack J	Lismore	Lissereagh J	>240
Killcurrane }18	Killeene 254	Lismanoddy	Loghane, 151	7333000
Killkerrin	Killcornan 255	7-20-12 C-08 C-20 V C-40 C-10 C-10 C-10 C-10 C-10 C-10 C-10 C-1	Levally Iconner 152	The state of the s
Killmefaghell 19	Karmarkreenod }257	The state of the s	Levally iconner }154	Larramore }247
Killtullogh	Maillail j	T 1-6 - 3 - 1-	Disam J	Testirra
3.5.444000 0000	Karnan 258	Listenno als		Liclea }251
Killtullagh J Killtullagh 21		Lisreaghan 55	KILLYAN	Loghanlea 254
Knockapolecrisian bis 174	Loughreagh	Lisdoogane als		Lisdoran 255
V-calconcornimada	Doddikskan	Lisgillanane >57	Longford 158	
Killebegg }175	Kinkilly }266	Lisdoogane als	Tinwahana	la l
Killumersagan	Knockaniny \$200	Lisganygeagh 57	Legicarrow }159	Loughreagh
Kibnewde \176	Killenan bis 268	Lisnanyny 58	Lecarrowmonterdony]	2-0
Killoane	Killoghboy	Liscarrow	Lissegellevane >160	Loghan 266
Killminett 178	Killin 269	Leough als >60	Lissbraggy J	Lecarrowieragh }268
Killcoonagh 179	Knockanegappell bis	Levagh	Lissarogy 161	Lecarrowkeeie)
Knockmoy 182	Killinpatrick	Leough bis 61	Lishmackteig 164	Lahardane }269
Kinolare 186	Killinpatrick 372	Lecarrow }62	Lea Cartron 165	Tick
Killosallan 188	Killnadema bis 273	Lisduffe f	The course	×270
Killfilgy 192	Knocklegvally	Lisscaire 64	TEAQUIN	Time of the control o
Knockavilly 193	Knocktororin 275	Lisheniska	Lelane bis	7
	Knocktowrin J Killconickney 278	*** \$ \$\times\$	Lissanisky } 19	Leackenmy }275
DUNMORE	A CANADA	Lissduffe J	Liscloonemeltog 170	Tarafar time and
DUNMORE	Kilimoylane 280 Killasbugmorlane 282		Tanhall	Lackaleagh (270
Killeloghane 195	Kelluragh 284		Loghmerrick }171	Lismoyle 278
Killelanebegg 195	Kellarnagh 285	Leitrim	Loghnamonagh 172	Levallycooge 279
Killelanemore 197	Killearaneene 286	T	Loghnamangy 173	Lurga 282
75 1 11		Loughanroe 68	Lesmeloghlan 176	Loghane)
Killnacorse }198	Knockroe }287	Lisduile 70	Lescube 179	Lucknobegg >284
Keghually 199		Lissinard 71 Lissinecatt 73	Lescune 180	Lissadaile
Knockinboy			Lenareagh 183	Lesscalltagh 285
Killvallarow >199	Bellamoe	4 1 2	Lisleagh 186	Lisadulta }287
Killnaknock		Lissnygoree }76	Liskelly 186	Lahavady 5
Killalounty }201	L,	Leamcon	Lehinagh	
Killelan)	51 12 A	Lissinlin 78	Legan \187	Bellamoe
Knockavane }203	Lisduffe } 3	Loghananaffe 81	Loghan J	DELLAMOE
	Liscranvally			
Knocknehout		Linn 84		M
Kinekennelly 204	Lisogor 4	Lecarrow mcDermotro)	Lughina)	M.
Kinekennelly 204 Knockvallyvestell 205	Lisogor 4 Lisnabilty 5	Lecarrow mcDermotro }88	Lughina Levarhunadalure }189	35-4-
Kinekennelly	Lisogor 4 Lisnahilty 5 Lisagowen 6	Lecarrow mcDermotro Lissinebyhorna Lishnenakry Lishnenakry	Lughina }189 Listorley }189	Mote 4
Kinekennelly	Lisogor 4 Lisnahilty 5 Lisagowen 6 Lisnegeany 2	Lecarrow mcDermotro Lissinebyhorna Lishnenakry Lishladerane	Lughina	Mote 4 Mougher 10
Kinekennelly	Lisogor	Lecarrow mcDermotro Lissinebyhorna Lishnenakry Lishladerane Lisnecooley Lisnecooley Lisnecooley Lisnecooley Lisnecooley	Lughina }189 Listorley }189	Mote 4 Mougher 10 Merrick 13
Kinekennelly	Lisogor	Lecarrow mcDermotro Lissinebyhorna Lishnenakry Lishladerane Lisnecooley Lishenick 93	Lughina	Mote 4 Mougher 10 Merrick 13
Kinekennelly	Lisogor	Lecarrow mcDermotro Lissinebyhorna Lishnenakry Lishladerane Lisnecooley Lishenick Lissenick Jerus January 491 Lishenick 93 Lissinteig 96	Lughina	Mote 4 Mougher 10 Merrick 13
Kinekennelly	Lisogor	Lecarrow mcDermotro Lissinebyhorna Lishnenakry Lishladerane Lisnecooley Lishenick 93	Lughina Levarhunadalure Listorley Lisnagappagh Lissaniske Lissaniske Lissaniske Lissaniske	Mote 4 Mougher 10 Merrick 13
Kinekennelly	Lisogor	Lecarrow mcDermotro Lissinebyhorna Lishnenakry Lishladerane Lisnecooley Lishenick Lissenick Jerus January 491 Lishenick 93 Lissinteig 96	Lughina Levarhunadalure Listorley Lisnagappagh Lissaniske DUNMORE Lisenarne	Mote 4 Mongher
Kinekennelly	Lisogor	Lecarrow mcDermotro Lissinebyhorna Lishnenakry Lishladerane Lisnecooley Lishenick Lissenick Lissenick 93 Lissinteig Leangooh severall parcells 97	Lughina Levarhunadalure Listorley Lisnagappagh Lissaniske DUNMORE Lisenarne Lisenarne Lisuale 195 Lisuale	Mote 4 Mougher 10 Merrick 13 Milickmoore 17 LONGFORD Muliske 36
Kinekennelly	Lisogor	Lecarrow mcDermotro Lissinebyhorna Lishnenakry Lishladerane Lisnecooley Lishenick Lissenick Jerus January 491 Lishenick 93 Lissinteig 96	Lughina 189	Mote
Kinekennelly 204 Knockvallyvestell 205 Killslew 207 Knockinagard 208 Knockinamohill 211 Killowney 212 Karrokeele 212 Killbarne 213 Knockanbrace 214 Killerneene 217 Knockinnarowre 218 Killclooney 3	Lisogor	Lecarrow mcDermotro Lissinebyhorna Lishnenakry Lishladerane Lisnecooley Lishenick Lishenick September 199 Leangooh severall parcells Dunkellin	Lughina Levarhunadalure Listorley Lisnagappagh Lissaniske DUNMORE Lisenarne Lisenarne Lisuale	Mote 4 Mougher 10 Merrick 13 Milickmoore 17 Longford Muliske 36 Moyower 36 Moyower 342
Kinekennelly 204 Knockvallyvestell 205 Killslew 207 Knockinagard 208 Knockinamohill 211 Killowney 212 Karrokeele 212 Killbarne 213 Kinockanbrace 214 Killerneene 217 Knockinnarowre 218 Killclooney 318 Killprassoge 321	Lisogor	Lecarrow mcDermotro Lissinebyhorna Lishnenakry Lishladerane Lisnecooley Lishenick Lishenick John Marcells Lissinteig Leangooh severall parcells Dunkellin Levally	Lughina 189	Mote 4 Mougher 10 Merrick 13 Milickmoore 17 Longford Muliske 36 Moyower 36 Moyower 342
Kinekennelly 204 Knockvallyvestell 205 Killslew 207 Knockinagard 208 Knockinamohill 211 Killowney 212 Karrokeele 212 Killbarne 213 Knockanbrace 214 Killerneene 217 Knockinnarowre 218 Killclooney 318 Killprassoge 321 Killinleagh 321	Lisogor	Lecarrow mcDermotro Lissinebyhorna Lishnenakry Lishladerane Lisnecooley Lishenick Lishenick Lissinteig Leangooh severall parcells Dunkellin Levally Leballyconner	Lughina 189	Mote
Kinekennelly 204 Knockvallyvestell 205 Killslew 207 Knockinagard 208 Knockinamohill 211 Killowney 212 Karrokeele 212 Killbarne 213 Knockanbrace 214 Killerneene 217 Knockinnarowre 218 Killclooney 218 Killprassoge 221 Killinleagh 321 Killtanway 224	Lisogor	Lecarrow mcDermotro Lissinebyhorna Lishnenakry Lishladerane Lisnecooley Lishenick Lishenick Lissinteig Leangooh severall parcells DUNKELLIN Levally Leballyconner Lishmalin Lissintalia 114	Lughina 189 Listorley 190 Lissaniske 190 Lissaniske 195 Lisuale 196 Lisuale 197 Leaghnally 199 Lackin 201 Lissone 203 Lean Leagh 206 206 206 206 206 206 206 206 206 206 206 206 206 207 206 207	Mote
Kinekennelly 204 Knockvallyvestell 205 Killslew 207 Knockinagard 208 Knockinamohill 211 Killowney 212 Karrokeele 212 Killbarne 213 Knockanbrace 214 Killerneene 217 Knockinnarowre 218 Killclooney 218 Killraneagh 221 Killtanway 224 Killbynon 228	Lisogor	Lecarrow mcDermotro Lissinebyhorna Lishnenakry Lishladerane Lisnecooley Lishenick Service Serv	Lughina 189	Mote
Kinekennelly 204 Knockvallyvestell 205 Killslew 207 Knockinagard 208 Knockinamohill 211 Killowney 212 Killbarne 212 Killawoher 213 Knockanbrace 214 Killerneene 217 Knockinnarowre 218 Killclooney 321 Killprassoge 321 Killinleagh 321 Killtanway 224 Killynon 328 Killcreene bis 328	Lisogor	Lecarrow mcDermotro Lissinebyhorna Lishnenakry Lishnenakry Lishladerane Lisnecooley Lishenick 93 Lissinteig Leangooh severall parcells DUNKELLIN Levally Leballyconner Lishmalin Lickeene Legane 119	Lughina Levarhunadalure 189 Listorley Listorley Lisnagappagh Lissaniske Lisenarne 195 Lisuale 196 Lisuale 197 Leaghnally 199 Lackin 201 Lissone 203 Lean Leagh 206 Lisduogh 210 Lissibrode 211 Lissibrode 211 Listorley 212	Mote
Kinekennelly 204 Knockvallyvestell 205 Killslew 207 Knockinagard 208 Knockinamohill 211 Killowney 212 Karrokeele 212 Killbarne 213 Knockanbrace 214 Killerneene 217 Knockinnarowre 218 Killclooney 218 Killraneagh 221 Killtanway 224 Killbynon 228	Lisogor Lisnahilty Lisagowen Lisnegeany Lissatreffagh Lismapye Lissagoragh Liscana Leathearye Leathera Listrishane Lasarius Liskeagh Lisonarock Lumanaghbane Lumanaghroe Laugkill 5 17 18 11 12 12 13 13 15 14 15 15 16 16	Lecarrow mcDermotro Lissinebyhorna Lishnenakry Lishnenakry Lishladerane Lisnecooley Lishenick 93 Lissinteig Leangooh severall parcells DUNKELLIN Levally Leballyconner Lishmalin Lickeene Legane Leighl Lignadriely	Lughina 189 Listorley Lisnagappagh 190 Lissaniske 195 Lissaniske 195 Lisuale 196 Lisuale 197 Leaghnally 199] Lackin 201 Lissone 203 Lean Leaghi 206 Lisduogh 210 Lissibrode 211 Loughamlohan 212	Mote
Kinekennelly 204 Knockvallyvestell 205 Killslew 207 Knockinagard 208 Knockinamohill 211 Killowney 212 Killbarne 212 Killawoher 213 Knockanbrace 214 Killerneene 217 Knockinnarowre 218 Killclooney 321 Killprassoge 321 Killinleagh 321 Killtanway 224 Killynon 328 Killcreene bis 328	Lisogor	Lecarrow mcDermotro Lissinebyhorna Lishnenakry Lishladerane Lisnecooley Lishenick Lishenick Lissinteig Leangooh severall parcells DUNKELLIN Levally Leballyconner Lishmalin Lickeene Legane Lekill Lisnadrisly 188 99 191 191 191 102 114 115 115 116 117 117 118 119 119 119 110 110 111 112 113 114 115 115 115 116 117 117 118 119 119 110 110 110 111 111	Lughina Levarhunadalure Listorley Listorley Lisnagappagh Lissaniske L	Mote
Kinekennelly 204 Knockvallyvestell 205 Killslew 207 Knockinagard 208 Knockinamohill 211 Killowney 212 Karrokeele 212 Killbarne 213 Knockanbrace 214 Killerneene 217 Knockinnarowre 218 Killclooney 218 Killprassoge 321 Killinleagh 321 Killtanway 224 Killbynon 328 Knockangerrane 229	Lisogor Lisnahilty Lisagowen Lisnegeany Lissatreffagh Lismapye Lissageragh Liscana Leathearye Leathera Listrishane Lasarius Liskeagh Lisonarock Lumanaghane Lumanaghroe Laugkill Longford	Lecarrow mcDermotro Lissinebyhorna Lishnenakry Lishladerane Lisnecooley Lishenick Service Serv	Lughina Levarhunadalure 189 Listorley 190 Lissaniske 190 Lissaniske 195 Lissaniske 195 Lisuale 196 Lisuale 197 Leaghnally 199 Lackin 201 Lissone 203 Lean Leagh 206 Listorde 211 Loughamlohan 213 Lissrobegg Lisyonuor 214	Mote
Kinekennelly 204 Knockvallyvestell 205 Killslew 207 Knockinagard 208 Knockinamohill 211 Killowney 212 Killbarne 212 Killawoher 213 Knockanbrace 214 Killerneene 217 Knockinnarowre 218 Killclooney 321 Killprassoge 321 Killinleagh 321 Killtanway 224 Killynon 328 Killcreene bis 328	Lisogor Lisnahilty Lisagowen Lisnagowen Lisnegeany Lissatreffagh Lismapye Lissageragh Liscana Leathearye Leathera Listrishane Listrishane Liskeagh Lisonarock Lumanaghbone Lumanaghroe Laugkill Longford	Lecarrow mcDermotro Lissinebyhorna Lishnenakry Lishladerane Lisnecooley Lishenick 93 Lissinteig Leangooh severall parcells DUNKELLIN Levally Leballyconner Lishmalin Lickeene Lishmalin Lickeene Lishmalin Lickeene Lishmalin Li	Lughina Levarhunadalure 189 Listorley	Mote
Kinekennelly	Lisogor Lisnahilty Lisagowen Lisnegeany Lissatreffagh Lismapye Lissageragh Liscana Leathearye Leathera Listrishane Lasarius Liskeagh Lisonarock Lumanaghbane Lumanaghroe Laugkill Lisnecronogy Liselight 5 7 7 8 7 8 12 12 12 13 13 13 15 14 15 16 16 16 16 17 18 18 18 18 18 19 19 10 10 10 10 10 10 10 10 10 10 10 10 10	Lecarrow mcDermotro Lissinebyhorna Lishnenakry Lishladerane Lisnecooley Lishenick Lishenick Lissinteig Leangooh severall parcells DUNKELLIN DUNKELLIN Levally Leballyconner Lishmalin Lickeene Lishmalin Legane Legane Lekill Lisnadrisly Lislissy Lyasonlandoony Losmolalorne als	Lughina Levarhunadalure 189 Listorley Lisnagappagh Lissaniske 190 19	Mote
Kinekennelly	Lisogor Lisnahilty Lisagowen Lisnahilty Lisagowen Lisnegeany Lissatreffagh Lismapye Lissageragh Liscana Leathearye Leathera Listrishane Listrishane Liskeagh Lisonarock Lumanaghbone Lumanaghroe Laugkill Longford Lisnecronogy Liselighter Lisparish Lisparish Lisparish Lisparish Lisnah Lisparish Lisparish Lisparish Lisagowen Lisnah Lisnah Lisparish Lisagowen Lisnah	Lecarrow mcDermotro Lissinebyhorna Lishnenakry Lishladerane Lisnecooley Lishenick Lishenick Lishenick Lishenick Leshenick Leangooh severall parcells DUNKELLIN DUNKELLIN Levally Leballyconner Lishmalin Lickeene Lishmalin Lickeene Lekill Lisnadrisly Lislissy Lislissy Lyasonlandoony Losmolalorne als Lishenyle Lekcovle Lishenovle Lishenovle	Lughina Levarhunadalure September Listorley Listorley Lisnagappagh Lissaniske September Septembe	Mote
Kinekennelly	Lisogor Lisnahilty Lisagowen Lisnagowen Lisnegeany Lissatreffagh Lismapye Lissageragh Liscana Leathearye Leathera Listrishane Lasarius Liskeagh Lisonarock Lumanaghbane Lumanaghroe Laugkill Longford Lisnecronogy Liselighter Lisparish Lisduffe 27 Lisduffe	Lecarrow mcDermotro Lissinebyhorna Lishnenakry Lishladerane Lisnecooley Lishenick Lishenick Lissinteig Leangooh severall parcells DUNKELLIN DUNKELLIN Levally Leballyconner Lishmalin Lickeene Lishmalin Lickeene Lekill Lisnadrisly Lislissy Lyasonlandoony Losmolalorne als Lissinlaghlin Lehcoyle Lickerrigg Lisherove Lisherove Lishmalin Lickeene Lekill Lisnadrisly Lislissy Lyasonlandoony Losmolalorne als Lissinlaghlin Lehcoyle Lickerrigg	Lughina Levarhunadalure Stage Listorley Lisnagappagh Lissaniske Lisnagappagh Lissaniske Lisnagappagh Lissaniske Lisnagappagh Lissaniske Lisnagappagh Lissaniske Lissaniske	Mote
Kinekennelly	Lisogor Lisnahilty Lisagowen Lisnahilty Lisagowen Lisnegeany Lissatreffagh Lismapye Lissageragh Liscana Leathearye Leathera Listrishane Lasarius Liskeagh Lisonarock Lumanaghbane Lumanaghbane Lumanaghroe Laugkill Longford Lisnecronogy Liselight Liselighter Lisparish Lisduffe Lisnegronsy 28	Lecarrow mcDermotro Lissinebyhorna Lishnenakry Lishladerane Lisnecooley Lishenick Lishenick Lishenick Lissinteig Leangooh severall parcells DUNKELLIN DUNKELLIN Levally Leballyconner Lishmalin Lickeene Lishmalin Lickeene Lishmalin Lishmalin Lickeill Lishadrisly Lisissy Lisissy Lisissy Lisissy Lisissy Lisissy Lisissy Lisisisy Lisisis	Lughina Levarhunadalure September Listorley Lisnagappagh Lissaniske Lissaniske Lissaniske Lissaniske September Septe	Mote
Kinekennelly	Lisogor Lisnahilty Lisagowen Lisnahilty Lisagowen Lisnegeany Lissatreffagh Lismapye Lissageragh Liscana Leathearye Leathera Listrishane Lasarius Liskeagh Lisonarock Lumanaghbane Lumanaghroe Laugkill Longford Lisnecronogy Liselight Liselighter Lisparish Lisduffe Lisnegronsy Lisdonnell 5 24 25 26 27 28 28 28	Lecarrow mcDermotro Lissinebyhorna Lishnenakry Lishladerane Lisnecooley Lishenick Lishenick Lissinteig Leangooh severall parcells DUNKELLIN DUNKELLIN Levally Leballyconner Lishmalin Lickeene Lishmalin Lickeene Legane Lekill Lisnadrisly Lislissy Lyasonlandoony Lishinghlin Lisheoyle Lickerrigg Lecarrow Lisnaghouse 188 91 191 101 114 114 123 123 124 125 126 127 129 129	Lughina Levarhunadalure September Listorley Lisnagappagh Lissaniske Lissaniske September Septemb	Mote
Kinekennelly	Lisogor Lisnahilty Lisagowen Lisnegeany Lissatreffagh Lissatreffagh Lissagoren Lissageragh Liscana Leathearye Leathera Listrishane Lasarius Liskeagh Lisonarock Lumanaghbane Lumanaghroe Laugkill Longford Lisnegronsy Lisdonnell Longford 5 7 12 12 13 13 13 14 15 15 16 16 16 17 18 18 18 18 18 18 19 19 10 10 10 10 10 10 10 10	Lecarrow mcDermotro Lissinebyhorna Lishnenakry Lishladerane Lisnecooley Lishenick 93 Lissinteig Leangooh severall parcells 97 DUNKELLIN Levally Leballyconner Lishmalin Lickeene Lishaderane Lekill Lisandrisly Lislissy Lyasonlandoony Losmolalorne als Lissinlaghlin Lehcoyle Lickerrigg Lecarrow Lisnaghouse Lissoaregem als Lishnaghouse Lissoaregem als	Lughina Levarhunadalure September Listorley Lisnagappagh Lissaniske September Septembe	Mote
Kinekennelly	Lisogor Lisnahilty Lisagowen Lisnahilty Lisagowen Lisnegeany Lissatreffagh Lismapye Lissageragh Liscana Leathearye Leathera Listrishane Listrishane Liskeagh Lisonarock Lumanaghbone Lumanaghroe Laugkill Longford Lisnegronsy Lisdonnell Lisnegrond Lingford Lisnegrond Lingford Lisdoonine 5 4 5 4 15 17 18 19 10 10 11 12 13 13 13 14 15 15 15 15 16 16 16 16 16 17 18 18 18 18 18 18 18 18 18	Lecarrow mcDermotro Lissinebyhorna Lishnenakry Lishladerane Lisnecooley Lishenick Lishenick Lissinteig Leangooh severall parcells DUNKELLIN DUNKELLIN Levally Leballyconner Lishmalin Lickeene Lishmalin Lickeene Lisnadrisly Lesillssy Lyasonlandoony Lislissy Lyasonlandoony Losmolalorne als Lissinlaghlin Lehcoyle Lickerrigg Lecarrow Lisnaghouse Lissoaregem als Lissoaregem als Lissonorgan 188 191 110 111 114 123 124 125 127 129 129	Lughina Levarhunadalure Listorley Listorley Lisnagappagh Lissaniske Lissaniske Lisnagappagh Lissaniske Lisnagappagh Lissaniske Lisnagappagh Lissaniske Lisnagappagh Lissaniske Lisnagappagh Lisnagapp	Mote
Kinekennelly	Lisogor Lisnahilty Lisagowen Lisnapye Lissatreffagh Lissageragh Lissageragh Liscana Leathearye Leathera Listrishane Lasarius Liskeagh Lisonarock Lumanaghbane Lumanaghroe Laugkill Lisnecronogy Liselighter Lisparish Lisdonnell Lisnegronsy Lisdonnell Longford Lisdoonine Lisdoonine Lisdoonine Lisdoonine Lisdoonine Lickarrow 5 7 7 8 13 13 14 15 15 16 16 16 16 17 26 17 27 28 18 27 28 28 28 28 28 28 28 28 2	Lecarrow mcDermotro Lissinebyhorna Lishnenakry Lishladerane Lisnecooley Lishenick Lishenick Lissinteig Leangooh severall parcells DUNKELLIN DUNKELLIN Levally Leballyconner Lishmalin Lickeene Lishmalin Lickeene Lishinalin Lishadrisly Lesill Lisnadrisly Lislissy Lyasonlandoony Losmolalorne als Lissinlaghlin Lecarrow Lisnaghouse Lissoaregem als Lissoaregem als Lissonorgan Lissyloghra als	Lughina Levarhunadalure Stage Listorley Lisnagappagh Lissaniske Stage	Mote
Kinekennelly	Lisogor Lisnahilty Lisagowen Lisnapye Lissatreffagh Lismapye Lissageragh Liscana Leathearye Leathera Listrishane Lasarius Liskeagh Lisonarock Lumanaghbane Lumanaghbane Lumanaghroe Laugkill Liselighter Lisparish Liselighter Lisparish Lisdonnell Longford Lisdoonine Lisdoonine Lisleaghin Lisdoonine Lisleaghin Lisleaghin Lisleaghin 3 4 5 4 7 13 13 13 13 15 15 16 Longford 15 26 Lisnecronogy Liselight Liselighter Lisparish 27 Lisdoonine 32 Leckarrow 33 Lisleaghin 34	Lecarrow mcDermotro Lissinebyhorna Lishnenakry Lishladerane Lisnecooley Lishenick 93 Lissinteig Leangooh severall parcells DUNKELLIN DUNKELLIN Levally Leballyconner Lishmalin Lickeene Lishmalin Lekill Lisandrisly Lislissy Lyasonlandoony Losmolalorne als Lissinlaghlin Lehcoyle Lickerrigg Lecarrow Lisnaghouse Lissoaregem als Lissoaregem Lissonorgan Lissyloghra als Lissilorgan	Lughina Levarhunadalure Listorley Listorley Lisnagappagh Lissaniske Lissaniske Lisnagappagh Lissaniske Lisnagappagh Lissaniske Lisnagappagh Lissaniske Lisnagappagh Lissaniske Lisnagappagh Lisnagapp	Mote
Kinekennelly	Lisogor Lisnahilty Lisagowen Lisnahilty Lisagowen Lisnegeany Lissatreffagh Lissatreffagh Lissagoragh Liscana Leathearye Leathera Listrishane Lasarius Liskeagh Lisonarock Lumanaghbane Lumanaghbane Lumanaghroe Laugkill Liselight Liselighter Lisparish Lisdonnell Lisnegronsy Lisdonnell Longford Lisleaghin Liskeaghin Liskeaghin Liskmullashy 4 7 11 12 12 13 14 15 15 15 16 16 16 16 17 18 18 26 27 28 28 28 28 28 28 28 28 28	Lecarrow mcDermotro Lissinebyhorna Lishnenakry Lishladerane Lisnecooley Lishenick 93 Lissinteig Leangooh severall parcells DUNKELLIN Levally Leballyconner Lishmalin Lickeene Lishmalin Lekill Lisandrisly Lislissy Lyasonlandoony Losmolalorne als Lissinlaghlin Lehcoyle Lickerrigg Lecarrow Lisnaghouse Lissoaregem als Lissoaregem Lissoaregen Lissiorgan Lissilorgan Leggan 140	Lughina Levarhunadalure Stage Listorley Lisnagappagh Lissaniske Stage	Mote
Kinekennelly	Lisogor Lisnahilty Lisagowen Lisnahilty Lisagowen Lisnegeany Lissatreffagh Lismapye Lissageragh Liscana Leathearye Leathera Listrishane Listrishane Liskeagh Lisonarock Lumanaghbane Lumanaghroe Laugkill Longford Lisparish Lisnegronsy Lisdonnell Longford Lisdoonine Lisdoonine Lickarrow Liskeaghin Lisdoonine Lisdoonine Lisdoonine Liskelighter Lisdoonine Lisdoonine Lisdoonine Liskelighin Liskmullashy Lismoylegarrane 4 Lisnegronsy 17 12 13 13 14 15 15 16 15 16 16 17 26 18 27 28 18 28 18 27 28 28 28 28 28 28 28 28 2	Lecarrow mcDermotro Lissinebyhorna Lishnenakry Lishladerane Lisnecooley Lishenick 93 Lissinteig Leangooh severall parcells DUNKELLIN Levally Leballyconner Lishmalin Lickeene Lisnadrisly Lekill Lisnadrisly Lislissy Lyasonlandoony Losmolalorne als Lissinlaghlin Lehcoyle Lickerrigg Lecarrow Lisnaghouse Lissoaregem als Lissoaregem Lissolorgan Lissilorgan Lissilorgan Leggan Lissine 143	Lughina Levarhunadalure Listorley Listorley Lisnagappagh Lissaniske Lissaniske Lisnagappagh Lissaniske	Mote
Kinekennelly	Lisogor Lisnahilty Lisagowen Lisnapye Lissatreffagh Lismapye Lissageragh Liscana Leathearye Leathera Listrishane Lasarius Liskeagh Lisonarock Lumanaghbane Lumanaghroe Lumanaghroe Lisparish Liselighter Lisparish Lisdonnell Longford Lisnegonsy Lisdonnell Lisdoonine Lisdoonine Liskeaghin Liskoonine Lishedoninel Lishedoninel Lishedoninel Lishedoninel Liskelighter Lishedoninel Lishedoninel Lishedoninel Liskelighin Liskoonine Jabe Liskelighin Liskoonine Jabe Lisko	Lecarrow mcDermotro Lissinebyhorna Lishnenakry Lishladerane Lisnecooley Lishenick Lishenick Lissinteig Leangooh severall parcells DUNKELLIN DUNKELLIN Levally Leballyconner Lishmalin Lickeene Lisnadrisly Lesill Lisnadrisly Lislissy Lyasonlandoony Losmolalorne als Lissinlaghlin Lehcoyle Lickerrigg Lecarrow Lisnaghouse Lissoaregem als Lissoaregem als Lissologan Lissilogan Lissine Listine	Lughina Levarhunadalure Stage Listorley Lisnagappagh Lissaniske Stage	Mote
Kinekennelly	Lisogor Lisnahilty Lisagowen Lisnegeany Lissatreffagh Lissapye Lissagragh Lissagragh Liscana Leathearye Leathera Listrishane Lasarius Liskeagh Lisonarock Lumanaghbane Lumanaghbane Lumanaghte Liselight Liselighter Lisparish Liselighter Lisparish Lisdonnell Longford Lisdoonine Lisdoonine Liskeaghin Liskeaghin Liskeagh Lisnegronsy Liselight Liselighter Lisparish Lisheder Lisparish Lisheder	Lecarrow mcDermotro Lissinebyhorna Lishnenakry Lishladerane Lisnecooley Lishenick Lissinteig Leangooh severall parcells DUNKELLIN DUNKELLIN Levally Leballyconner Lishmalin Lickeene Lishmalin Lickeill Legane Lekill Lisisisy Lislissy Lyasonlandoony Losmolalorne als Lissinlaghlin Lehcoyle Lickerrigg Lecarrow Lisnaghouse Lissooregem als Lissooregan Lissolorgan Lissilorgan Leggan Lissilorgan Lissine Lissi	Lughina Levarhunadalure Listorley Listorley Lisnagappagh Lissaniske L	Mote
Kinekennelly	Lisogor Lisnahilty Lisagowen Lisnegeany Lissatreffagh Lismapye Lissagoragh Liscana Leathearye Leathera Listrishane Lasarius Liskeagh Lisonarock Lumanaghbane Lumanaghbane Lumanaghroe Laugkill Liselight Liselighter Lisparish Lisduffe Lisnegronsy Lisdonnell Longford Lisdoonine Laugkon Liskeaghin Liskeaghin Liskeagh Lisonarock Lumanaghroe Laugkill Longford Liselighter Lisparish Liselighter Lisparish Lisduffe Lisnegronsy Lisdonnell Longford Lisdoonine 32 Leckarrow 33 Lisleaghin Liskmullashy Liskmullashy Lismoylegarrane 36 Lorga 17 Liscoyle 39 Liscoyle 30 Liscoyle 31 Liscoyle 31 Liscoyle 31 Liscoyle 31 Liscoyle 32 Liscoyle 32 Liscoyle 34	Lecarrow mcDermotro Lissinebyhorna Lishnenakry Lishladerane Lisnecooley Lishenick 93 Lissinteig Leangooh severall parcells 97 DUNKELLIN Levally Leballyconner Lishmalin Lickeene Lishmalin Lekdil Lisandrisly Lislissy Lyasonlandoony Losmolalorne als Lissinlaghlin Lehcoyle Lickerrigg Lecarrow Lisnaghouse Lissoaregem als Lissoaregem als Lissoaregen Lissilorgan Lissilorgan Leggan Leggan Lissilorgan Leggan Lissilorgan Leggan Lissilorgan Leggan Lissine Lissilorgan Leggan Lissine	Lughina Levarhunadalure Listorley Listorley Lisnagappagh Lissaniske L	Mote
Kinekennelly	Lisogor Lisnahilty Lisagowen Lisnegeany Lissatreffagh Lissapye Lissagragh Lissagragh Liscana Leathearye Leathera Listrishane Lasarius Liskeagh Lisonarock Lumanaghbane Lumanaghbane Lumanaghte Liselight Liselighter Lisparish Liselighter Lisparish Lisdonnell Longford Lisdoonine Lisdoonine Liskeaghin Liskeaghin Liskeagh Lisnegronsy Liselight Liselighter Lisparish Lisheder Lisparish Lisheder	Lecarrow mcDermotro Lissinebyhorna Lishnenakry Lishladerane Lisnecooley Lishenick Lissinteig Leangooh severall parcells DUNKELLIN DUNKELLIN Levally Leballyconner Lishmalin Lickeene Lishmalin Lickeill Legane Lekill Lisisisy Lislissy Lyasonlandoony Losmolalorne als Lissinlaghlin Lehcoyle Lickerrigg Lecarrow Lisnaghouse Lissooregem als Lissooregan Lissolorgan Lissilorgan Leggan Lissilorgan Lissine Lissi	Lughina Levarhunadalure Listorley Listorley Lisnagappagh Lissaniske L	Mote

Moylane 114	LEITRIM	BELLAMOE	Dunkellin	KILLYAN
Moyculla 120		P.		Rowlagh 159
Monyduffe bis 130	Dunkellin		KILLYAN	Rossbryen 163
Monymore }		Parcell 5 Parcell 10	1240000	
Moynadane J	Killyan	Polerosse 13 Poleredmund 14	TEAQUIN	TEAQUIN
Menlagh 133 Mannyne 141		Poleredmund 14	D	Ranahan 176
Monmacoogyly }142	Teaquin	Longford	Dunmore	
Monnyne			Athenree	Dunmore
Mace } 151	Newtowne 185	Portumna \cdots $}$ 33	ATHENREE	Ranamary 197
Moilrock		Pollnehensy 64	Loughreagh	Rahagarte bis 198 Roinkippin 201
Mongan bis 152 Monyboha 154	Dunmore		Doddinesidi	Rushferane 205
	Niard 200	LEITRIM	Bellamoe	Raghe 208
KILLIAN		Pallis 70		Athenree
Morish 159	ATHENREE	Parcell 78	R.	
Mogrish bis 160			Rossmullane 2	Ranafullatry 235 Rahinorissin 258
Millegorman 161 Muckena 164	¥ 1	KILLYAN—RECTE DUNKELLIN	2000000000	25
Monesternileagh 168	Loughreagh	Polpoy 131 Polebane 132	Longford	Loughreagh
		Polebane 132 Pollgare 134	Rath 26	Rostovin 172
TEAQUIN	BELLAMOE	Poleboy 137	Rathine 27 Roughane als	Rahroddy als lass
Monegormyly 20	0.	Polyturchullin 147	Rohane 540	Rachruddy } ²⁷⁷ Rahinenageragh 279
Margavere 22	Occardo ala	77	Rath als }47	Rahinoughtragh 281
Moylaghmore 173 Moynure 176	Ossagh als } 8	KILLYAN	Rathcasse 52	Rahalla 287
Marwood 177		Polenetry 160	Rathconner }62	<u></u>
Monenehelty 178 Moyne 184	¥ 0.0000000	Polenemucky 164 Polenemuck 165	Raghmore 66	BELLAMOE
Menloghoter)	Longford	100000000000000000000000000000000000000		S.
Menlogheater }192 Monlogh	Oltorte 35	TEAQUIN	LEITRIM	Sunnagh 2
Monning 193	Oghellbegg }49	MIOGRAI	Ranimacken 74	Shrallvagher \
		Pollemecranan 17 Parke 20	Rafarine 76	Steam
Dunmore	Grand S	Parke 20	Rathfarney 81	Shinanagh] 6
Massmore 196	LEITRIM	D	Rosmore 83 Rosganny 90	Shellehane
Morle 197	Oldtardeane 69	DUNMORE		Shanballymore II
Monmefoile }199	Ollenmore Island bis 102	Poulnafuke 198	Dunkellin	Stradeoughtragh 12 Sradeighetragh 13
Manus 208		Pollykerrhee 212 Polliturrick 217	Pi	Sanbollye 13
More 209 Monecantawny 210	Dunkellin	Pollynerrin 225	Ringrenane }	
Milltown bis 215	Oramore 130	Pollynerrin 226	Rahasny	Longford
Millanderry 221 Mullagh 227	Oranbegg 133		Rahmole }	Skahannagh 27
Munagn 227 Monogeran 231		ATHENREE	Rahassane II2	Shyane 29
	Killyan	Poletulane 235	Rinegillane 116 Rathgorgin 123	Sraigh als Sragh 31 Sunnagh 33
ATHENREE	MILLIAN	Pallace 240	Ratherin 124	Sunnagh 35
Meanes 239	2		Rabane bis 131 Rinvill thrice 133	Sunnagh 38 Sunnaghbegg 39
Moore 243	TEAQUIN	Loughreagh	Roscam 134	Shraghoge als \
Monevahan 250	Ogheloghell 193	Parkemore }266	Roskneclea 135 Rathmoile 140	Shanray {52
		Parkebegg	Rathcroskey	Skehaghnecky
Loughreagh	Dunmore	Polbreny >275	Roanemore Rathbanemore bis	Skeaghnagechye
Moynemore 266		Parkegheragh J Poblemunterfahy 284	Rathbane	Skehannagh 62
	Oughlaske 197 Owlter 220	Poblemunterfahy 284	Rathbanebegg 142	Shragh bis }66
Bellamoe	Owite1 220	Personne	Rathawlwayne als \143	Similar III
N.	· ·	BELLAMOE	Rathanlane 5 ¹⁴³ Rathine 145	LEITRIM
45.	ATHENREE	Q.	Rabrone 147	
Longford		Longford	Rinenowle als }148	Shangarry
LUNGFURD	Loughreagh	DONOFORD	Rewlehan	Sracurrine 78
Newtowne 57 Newtowne thrice 58	Owaltarte 287	Leitrim	Renroe	Shanballough 80 Shanvally Severall peels 89
Newtowne thrice 58	Owaltarte 287	LIBITATION	1	

Dunkellin	ATHENREE	Traskernagh }77	Dunmore	Killyan
Shanballywater	Shoodane 254	Tonereagh Trascurna Trascurna 81	Thonreough 199 Tireboy 201	TEAQUIN
Sheeleknougher J Sheeleknough	LOUGHREAGH Shangarry 266	Turfy Moore 83 Tully 87 Tully 89	Togher J Tubberneghtoge 211 Thumodowhan 214	DUNMORE
Syfin 120	Shanvallydonnell 269 Shanclone 273	Toamon bis 91 Tworsmuttane 92	Tonnemoile	Urcloyne 225
Shregan \$124 Sheancastle 125 Shanvally 126	Shanvallnamigagh 277 Sekelloonagh 287		Tuberoe	ATHENREE
Sunnagh	Bellamoe	DUNKELLIN Towerclore 119	Tysan 230	Ullardbegg 249 Ullardmore 257
Sessereagh 149 Shrewe als Shrueighter	T.	Trinacoilye 126 Tullyhubane 127	ATHENREE	Loughreagh
Structure \$154 Stradbally 155	Tawnadragh 3 Toyle mcEgan } 8 Treome }	Tobberrandan	Turlogh 236 Turcoole 235 Tubberskyne 258	BELLAMOE
Killyan	Terlaghleagh } 9 Terlaghballycarrow } 9 Treanballyglasse }	Tenill 135 Tonahy 140 Tullyery 143	Tullogh 259 Templegall 260	W.
Shanvallyhine	Treenkiteroane }10 Treancorris	Turrindrissagh	Loughreagh	Longford
Shanballyline	Tunnaghcurrane 12	Tormonroe }155	Tomrosteagh 266 Tullaghboy 268	LEITRIM
Skremurry 165 Shraghmungort 167	Longford	KILLYAN	$ \begin{array}{cccccccccccccccccccccccccccccccccccc$	Dunkellin
Slewmurry }168	Tullaghanelicky 28 Tirenaskragh }31	Tonenacarra 159 Tonekillane 160 Treaghill 161	Tongade	KILLYAN
TEAQUIN	Tyrihan 33 Tobber 39 Tullagh 41	Torrene 162	Tomafaron als } 277 Tourfuston } 277 Tullebanetemple 280	TEAQUIN
Skregg 18 Strasellagh 173 Skarridd 179	Tiryhane Tyraghmore Tyrowane als	Tullybegg 164 Treghill 165		Dunmore
Sheehane 181 Sheehane } 182 Shanbally }	Trohane } ⁵¹ Teagh 56	Tullyroe 166	Bellamoe U.	West qr 195
Shanballyhoy 189 Shroohavafosta 190	Tedan	TEAQUIN	Uttage 3 Unnogh 14	LOUGHREAGH
Dunmore	Leitrim	Toneard 19 Treanlehoragh }20 Treenekeylebegg }	Longford	X.
Shanughlaske 198 Shanvallymore 206 Syllabora	Tomkin 68	Treanreagh 170 Tomeree 171	LEITRIM	
Syllehane 208 Shrohele 210 Shahurney 227	Tangary $\}^{72}$ Tamplebannogh 73	Tonnagee 173 Tereglassan 174		Υ.
Sillian 230	Tobberbran 75	Turloghgarrandona 175	Dunkellin	Z.



Bellamoe 1/2 Barony

containing the parishes of

(DUNAMAN 2	**			164
	KILLBIONET (KILBEG	ENET)			164
	BOYNAGH (BOYOUNA	GH)		* *	165
100	BALLINEKILL	**		***	166
3	KILLCROANE				167
	DRUMTEMPLE (PT.) 2		**	• •	168
	TEMPLETOUGHER	• •	• •		168
1	CLONIBERNE ³			w(w)	170
100	DUNMORE (PT)4			274	171

¹ Modern Ballymoe barony. See also *Bellamoe* ½ barony in Books of Survey and Distribution, vol. i (Co. Roscommon), p. 51.

² For remainder of this parish, see loc. cit. p. 53.

³ See also Clonbern par., p. 174.

⁴ For remainder of this parish, see p. 291

Co. Galway: Dunaman Parish: Bellamoe ½ Barony

No. of Refer- ence in ye Alpha- bett	Proprietors Names Anno: 1641	Denominations	Number of Acres unpro- fitable	Numbr. of Acres pro- fittable	No. of profittable Acres disposed of on ye Acts	To whom soe disposed with their Title whether by Decree, Certificate or Patent, References to ye Record thereof	No. of ye Book or Roll & of ye Page or Skin	No. of ye pfittable Acres remaining undisposed	
1		Dunaman 1 qu ²	456000	111000	{ III000	Lord Kingston ∠ Sr Edmund Bourke Nominee ∠		George Gore ⊗ p. 2	2
2		Cornaveagh 1 Qu ^r & ½		218.,0.,00	{	Hugh m ^e Teige ffitz Rory &c ≠ Lord Kingston ∠ undisposed ∠		George Gore ⊗	
3		Carrownaclough	191000	221000	{ 221000 221000	Lord Kingston ∠ Sr Edmund Bourke Nominee ∠		George Gore ⊗	
4		Cloonecooney I Cartron	074000	108000	108000	Sr Ulick Bourke 4			
			Co. Galw	vay : Killbionet	Parish : Bellamoe	½ Barony			
r		Rosmullane i qu'r	246000	078000	{ 078000 078000	Lord Kingston ∠ Sr Redmond Bourke Nominee ∠		George Gore	
2		Cartron ½ qur	013000	064000	{ 054000 o10.,000	Lord Kingston L Plus	Cer		
3		Caldraghmyhall ½ qu ^r		114000	{ 103000 oiio0	Margerett & W™ Bourke ♯ Sr Maurice Hurley ♯			
4		Sunnagh I qu ^T	047000	1380.,00	{ 138000	Henry Bourke 4 Geoffry ffrench 4 Sr Maw. Hurley 4 Daniell Nawghten 4	1920	James Bourke ⊗	
5		Corlack t qu ^r	030000	0960,.00	{ 025000 071000	Sr Maurice Hurley ≄ Sr Ulick Bourke ≄			
6		Balliglasse als Killbognet 1 quar ^t		160330	{ 160330 160330	Lord Kingston \(\subseteq \) Sr Edmund Bourke Nominee \(\subseteq \)			
7.		Gortnabase and Cartron of Cul- tampan i qu'	145000	263000	263000	Sr Ulick Bourke #		p.	3
8		Knockanroe 1 Cartron		042,.000	042000	Earle Clanrickard I Car W°			
9		Garrane 3 Cart	009000	135000	{ 135000 135000	Lord Kingston ∠ Sr Edmund Bourke Nominee ∠			
10		Culleraghane als Colraghan 1 Cart		039000	\[\begin{pmatrix} 0390,.00 \\ 0390,.00 \\ 0390,.00 \end{pmatrix} \]	Lord Kingston ∠ Richard Martin Sr Edmund Bourke Nominee ∠			
11		Lisduffe 1 Cartron	004000	048,.000	{ 037000 oii000	Lord Kingston 4 Sr Edmund Bourke 4			
12		Shrallvagher 1 Cartron		056.,2,,00	1				
13		Uttage ½ a Cart		020000					
14		Taunadragh ½ Cartron		023000	186000	Lord Kingston by ye Name of	4	George Gore	
141		A great Bog in Common containing	2841,.00			Tennymaddy i q ^r			
15		Derryhoppock 1 Cartron .	. 051000	039000				*	
16		Creggan 3 Cartrons	. 156000	185.,0.,00	185000				
17		Steall 1 quarter		1240 00	124,,0,,00	John Bourke #			
18		Killnekappie & Sunlavan 2	071000	081,,0,.00	{ 017000 064000	Sr Maw. Hurley # John Bourke #			

Co. Galway: Killbionet Parish: Bellamoe 1/2 Barony

No. of Reference in ye Alpha- bett	Proprietors Names Anno: 1641	Denominations	Number of Acres unpro- fitable	Numbr, of Acres pro- fittable	No. of profittable Acres disposed of on ye Acts	To whom soe disposed wth their Title whether by Decree, Certificate or Patent, References to ye Record thereof	No, of ye Book or Roll & of ye Page or Skin	No, of ye pfittable Acres remaining undisposed
9 20		Liscrunvally ½ quarter Gorteenfaddagh pt of Gravagh } I Cartr	213000	088300	088300	John Bourke #		
21		Lisgorr i Cart Gortnelamy i	202000	069300	069300	John Bourke ≠		P· 4
22		Creghduffe 1 Car	040,.0,.00	280,,0,,00	\[\begin{pmatrix} \colon 17000 \\ \colon 13000 \\ \colon 7300 \\ \colon 7300 \\ \colon 073000 \\ \colon 43000 \\ \colon 17000 \\ \colon \eta 7000 \\ \colon \eta 7000 \\ \colon \eta 7000 \\ \colon \eta 7000 \\ \eta 7000 \\ \colon \eta 7000 \\ \colon \eta 7000 \\ \colon \eta 7000 \\ \eta 700 \\ \eta 7000 \\ \eta 7	Geoffry ffrench # Richard Martin # Sr Morrise Hurley # John Bourke # Richard Martin #		
23		Gravagh 2 qurs this is but 7	473000	369000	\$\ \ 092000 \ \ 277000	Sr Maurice Hurley ≠ John Bourke ≠		
24 25		Mote ½ a quarter	047000	043200	043200	Sr Ulick Bourke #		
26		A Bog in Comon to No 23 & 24	698000					
27		A parcell of Bogg in Common to No 24.7:25:23	1830,.00					
28		Bogg in Common to N° 18:19	036000					

Co. Galway: Boynagh Parish: Bellamoe 1 Barony

3		v			1		principal design of the second		
24		A parcell of woody pasture with Severall other Quartrs being the 4 quarters of Boynagh	2075000	4100.,00		410000	AB of Tuam 4 qrs		p. 5
23		Killalacklin ½ a quarter	439000	303000		303000	Daniell Kennedy #		
22	(*)	Skerrigann als Lissnahilty ½ quar	404000	2480,.00	{	024000	Joseph Nollan ♯ Sr George St George ∠		
41		Knockanagh 3 Cartrons	061000	133,.0.,00	{	001000	Geoffry ffrench \$\pm\$ S' George \$\pm\$ George \$\pm\$		
35		Coileteffaddagh 3½ quarters	358000	167000	{	001000 022000 111000 014000 019000	Richard Martine \$\pm\$ Sr Oliver St George \$\pm\$ St George St George \$\mathcal{L}\$ St Edward Ormesby \$\mathcal{L}\$ Nicholas Bourke \$\pm\$		
40		A Bog in Comon to the Lands adjoyning under N° 4: 18: & 5	193000				X X		
34		Clooncon ½ a qu ^r	428000	200000	{	059000 141000 141000	Sr George St George 4 Nicholas Blake ‡ Earle Clanrickard ½ qr W°		
25		Gortnegere ½ a quarter	147000	070000	5	017000	Sr Maw Hurley # Sr Oliver St George #		
26		Gortnegere ½ a Car	003000	088.,0,.00	1	140000	Sr George St George Z		- 2
33		Drum a Treene ½ qur	187000	105000	5	035000	Edmund Kennedy # Edmund Clorane ∠		9
32		Barnatreene 1 of a qur & 1 of a Cartr.	089.,0.,00	121000	1	059000	Coll John Kelly Z		

Co. Galway: Boynagh Parish: Bellamoe 1 Barony

No. of Refer- ence in ye Alpha- bett	Proprietors Names Anno: 1641	Denominations	Number of Acres unpro- fitable	Numbr. of Acres pro- fittable	No. of profittable Acres disposed of on ye Acts	To whom see disposed wth their Title whether by Decree, Certificate or Patent, References to ye Record thereof	No. of ye Book or Roll & of ye Page or Skin	No. of ye pfittable Acres remaining undisposed	
31		Cloonedowell ½ a quarter	029000	082000	023000 001000 058000	Keadagh Kelly ‡ Alexdr Beatagh ‡ James Eagan ‡			p. 6
27		A Bog in Comon to No 12 & 14	208000	023000	{ 017000 006000	Cornelius Kelly ‡ Joseph Nollan ‡			
30		Clownelaragh a parcell	121000	059000	{ 001000 058000	Alexd ^r Beatagh ≠ Keadagh Kelly ≠			
29		Shynanagh 1 of a quarter	184000	088000	\[\begin{cases} 011000 \\ 019000 \\ 022000 \\ 022000 \\ 009000 \end{cases}	Marcus Joyce &c ≠ Silvester Heher ≠ Alexdr Beatagh ≠ Keadagh Kelly ≠ James Eagan ≠			
28		Ballyard a wood belonging to the } defined a wood belonging to the }	108000	036000	036000	James Eagan ≠			
127		A wast Bogg in Comon to N° 18:7:10:11:14:15:16: & to N° 33:30:28:27:22	1263000						
36		Lisagowen Shellehane & Carrow- lissbeg 3/2 Qu ^{rs}	230000	154000	{	Hugh Geoghegan ≄ Joseph Nolan ≄			
39		Clownemendagh 3 Cartrons	155000	160,.0,,00	{ 002000 158000	Sr Oliver St George * Sr George St George *			
38		Clouncrosse 1 Cartron	068000	034000	086000	Sr George St George ∠			
37		Cloonecoose a Cartron	082000	42000	IJ				
			Co. Galwa	ay: Ballinekill	Parish: Bellamoe	½ Barony			
126		Lisnegeauy ½ qu [†]	051000	143000	\ \ \ \ \ \ \ \ \ \ \ \ \ \ \ \ \ \ \	Marcus Joyce &c ≄ Richard Strange ≉		0-	P. 7
125		Lissatreffagh ½ Quarter	060,.0,.00	094000	\[\ \ \ \ \ \ \ \ \ \ \ \ \ \ \ \ \ \	Sr Mawrice Hurley # Richard Strange #			
111		Killme Richard 1 Cartron	019000	076000	\$ 066000	Sr Mawrice Hurley # Sr Ulick Bourke #			
110		A wast Bogg in Comon to the Lands adjoyning N° 23: 24: 26: 36	267000		₹ 010000	2. Ouck pourke &			
124		Killcollmay 2 Cartrons and \(\frac{1}{3} \) of \(\) a Cartron \(\)	052000	112000	{ 002000 II0000	Sr Maw. Hurley ≄ Richard Strange ≄			
123		Koologe ½ a qur	017000	083000	083000	Sr Ulick Bourke #			
134		Bowcower a parcell	027000	106000	106000	5 CHOR BOURNE 4			
122		Bowcrower ½ Qur & Gortilane moore als Gortymorney ½ qur	172,.0,.00	128000	{ 113000 o15000	Sr Ulick Bourke ≠ Sr Maw. Hurley ≠			
133		Gortnedew % parts of a quarter A Wast Bog to No 30 & 31	068000 268000	156000	\begin{cases} 018000 \\ 025000 \\ 025000 \\ 024000 \\ 123000	ffrancis Birne \$\neq\$ Marcus Joyce \$\neq\$ John Higgins \$\neq\$ Rose Skahell \$\neq\$ Earle Clanrickard \$\frac{2}{3}\$ qr \$W^\circ\$			
131		Clancollane & Gortnedew	113000	038000	004000 004000 024000 006000	ffran. Birne ‡ Richard Martin ‡ Richard Strange ‡ Rose Skahell ‡			

¹Fartane wood in Headfort book of S. & D.

Co. Galway: Ballinekill Parish: Bellamoe 1/2 Barony

Reference in ye Alpha- bett	Proprietors Names Anno: 1641	Denominations	Number of Acres unpro- ffitable	Numbr. of Acres pro- fittable	2	No. of profittable Acres disposed of on ye Acts	To whom soe disposed wth their Title whether by Decree, Certificate or Patent, References to ye Record thereof	No. of ye Book or Roll & of ye Page or Skin	No. of ye pfittable Acres remaining undisposed
130		A Bogg in Comon to N° 31:33:34	311000		1	030000	W™ Bourke ≠		p. 8
128		Knockmo Skehell	129000	053000		006000	Geoffry ffrench # Patrick Bellew # James Eagan # Plus		3
129		Fastane wood ¹	1890,.00	059000	{	039000 018000 002000	ffran. Eagan # Sr Ulick Bourke # Richard Martin #		
112		Toyle Mc Egan als Lismapye		107000		107000	Richard Strange #		
114		Balleyne 2 quzs and a ½ quarter	3500co	308000		120000 050000 068000 050000 010000 001000	W™ Bourke ♯ Redmond Purcell fflan Eagan ♯ Garrett Dillon et als ♯ Gerrald Beatagh ♯ Richard Martin ♯ Henry Bourke ♯		Richard Tenaer ⊗4
121		Ballinykill ½ quarter	062000	125000		125000	B of Elphine ½ qr W		
120		Treome ½ a quartr 2	133000	127000	{	126000	Sr Ulick Bourke #		
119		Ballalagglunge als Glinsk 4	170000	560000		506000			
118		Clounkagh ½ qu²	075000	109000		109000	S [†] Ulick Bourke ≠		
117		Cloonfaghney i Qur	259000	151000	{	007000	Sr Maw. Hurley # Sr Ulick Bourke #		
116		Ossagh als Ossey ½ Quarter	250000	181000		181000	Sr Ulick Bourke \$		
115		Killoge I Cartr		049000	1	094000	Sr Ulick Bourke ≠		p . 9
113		Carranegandey & Carrowkell }	0070.,00	125000		1250,.00	S* Ulick Bourke #		
			Co. Galway	: Killcroane P	arısh	: Bellamoe ½	Barony		¥
45		Carrowniclogher & Killcooley 2 Cartrons & § parts of a Cartron Shantallow § a quarter Terlagh- leagh and Terlaghballycarrow 2 Cartrons	1780,.00	388200		001000 144000 239000 004200	W m Higgins \$\pm\$ Mathew Sympson \$\pm\$ Richard Strange \$\pm\$ Plus		
46		A Bog in Comon to N° 45: 47:}	867000						
47		Killsallough a parcell	083000	039000	1	039000	Gerrald Dillon #	[Acres]	
48		Killsalleghter a parcell	109000	049000	{	021000	Gerrald Dillon ≄ Thomas Bourke ≄	88	Richard Tenner ⊗ p. 10
49		Killcroaan Temple 🖁 qur	027000	073000	{	073000	Mathew Sympson ‡ Earle Clanrickard ½ qr W°		
50		Treanballiglass & Treenkiteroane ³ Castle 3 parts Quartr	021000	143000	1	066000 020000 019000 025000	Sr George St George Gerrald Beatagh Edmund Hanley John Shea Fig. 10 F		
					1	013000	Earle Clanrickard 1 Car W"		

2 Trevin in loc.

3 Trenkillteroan in loc. cit.

4? Fenner.

Killeroan Parish: Bellamoe & Barony

					Dodumoo g Dato				5
No. or Reference in ye Alpha- bett	Proprietors Names Anno: 1641	Denominations	Number of Acres unpro- thtable	Numbr, of Acres pro- tittable	No. of profittable Acres disposed of on ye Acts	To whom soe disposed wth their Title whether by Decree, Certificate or Patent, References to ye Record thereof	No. of ye Book or Roll & of ye Page or Skin	No. of ye pfittable Acres remaining undsposed	
52		A parcell of Land belonging to Bailyglasse and Killeroan	033000	011000	000110	John Tobin 🛧			
53		Corlick I Cartron & 1 of a Cartron		053000	053000	Mathew Sympson ≠			
54		Killtougher I Cartron		073000	{ 026000 047000	Math. Sympson ≠ John Tobine ≠			
55		Mougher I θ Cartron		081000	081000	Wather Company			
551		Graliaghduffe i Cartron		056000	056000	Mathew Sympson			9
56		Gallcagh 1 Cart. and haif		097000	{ 077000	Thomas Coffee ≠		Distant Tanana O	
57		Bog in Comon to ye Lands ad- joyning to No 55½: 56: 58 & 60	085000		020000	Thomas Bourke #	20	Richard Tenner ⊗	
58		Ballamurry Gortnefeagh & Shan-	040000	137000	[137000]			p. 1	I
59		ballymore 3 Cartrons 5 Gortaloughane 1 Cartron		065000	065000	Countess Mountrath ∠			
60		Lissageragh & Knockagonell 2 }		200000	200000				
61		A Bog in Common to N° 58: 60;	146000			Cr Illiah Baraha A			
62		Clouncough & Cornmucklow 1	013000	212000	112000	Sr Ulick Bourke ≠ Countess of Mountrath ∠			
63		Treanboy 3 Cart	111000	201000	201000	Sr Ulick Bourke ≠	=		
64		Coolecram 1 Cartron	014000	089000	\[\begin{pmatrix} 065000 \\ 006000 \\ 018000 \end{pmatrix} \]	Countiss Mountrath 4.			
			Co. Galway:	P: Drumtemple	Parish: Bellamoe	e ½ Barony			
65		Darrowe ½ qur		108000	{ 100000 008000	Coll Carey Dillon ∠ Sr James Cuffe ∠			
66		Clouney ½ a qu ^r and ½ a Cartron	744000	250000	\begin{cases} 010,.0,.00 \\ 109,.0,.00 \\ 091,.0,.00 \\ 040,.0,.00	Sr James Cuffe \(\subseteq \) Countess Mountrath \(\subseteq \) Sr Edward Ormesby \(\subseteq \) Cap* Thomas Cuffe \(\supseteq \)			
			Co. Galway:	Templetougher	Parish: Bellamoe	1 Barony	2		
					071000	John Tobin ≠		р. 1	2
ı		Killgarragh $\frac{1}{2}$ a qu ^r Tunnagh- currane $\frac{1}{2}$ $\overset{\circ}{\theta}$ Cartron	367000	098000	026000	Geoffry ffrench 4 Henry Bourke 4 Plus			
2		Killabannon ½ a qur	03500	098000	{ 097000 001000	Peirce Shortall #			
3		Drumcurran 3 Cartrons & ½		131000	[038ooo]	Geoffry ffrench #			
4		Clouogh ½ Towne als the qur of Cnocknaroe the ½ Qur of Liscana	449000	304000	\ 093000 \ \{ 245000	Walter Tobyn \$	- X1 1		
5		& the ½ qur of Gortleane J Derryvoid 2 qurs	190000	261.,000	{ 059000 { 260000 001000	Plus Walter Tobyn ≠ John Shea ≠			
						1. January			

Co. Galway: Templeclogher Parish: Bellamoe 1/2 Barony

No. of Reference in ye Alpha- bett	Proprietors Names Anno: 1641	Denominations	Number of Acres unpro- fitable	Numbr. of Acres pro- fittable	No. of profittable Acres disposed of on ye Acts	To whom soe disposed wth their Title whether by Decree, Certificate or Patent, References to ye Record thereof	No. of ye Book or Roll & of ye Page or Skin	No. of ye pfittable Acres remaining undisposed
6		Bunadubber ½ Townland Carrenderry a quarter	214000	268000	$\left\{\begin{array}{c} 050,.000\\ 150000\\ 021000\\ 021000\\ 047000\\ 026000\\ \end{array}\right\}$	James Kelley # Charles Conrey # John Shea # Teige Kelly # Henry Bourke #		
7		Croghboy ½ a qu ^r Gortadrissa ½ qu ^r	029000	143000	143000	Earle Clanrickard r qr W°		
8		Artdoone a qu ^r	093000	094000	$ \left\{ \begin{array}{c} 048000 \\ 046000 \end{array} \right\} $	John Shea ‡ Henry Bourke 4		
9		Sradeoughtragh 1 a quarter	014.,000	042000	042000	Hugh Geoghegan ≠		
10		Carroroe a qur	026000	053000	{ 053000 033000	John Browne ♯ W ^m Higgins ♯		
11		A Bog in Comon to the lands adjoyning to N° 5:6:12:24	209000	006000	{ 005000 001000	Hugh Geoghegan #		
12		Leathearye a qu [*]	113000	105000	105000	Edmund Griffin #	67	
13		Leathera the other quarter	116,.0,.00	081000	{ 041000 040000	Edmund Griffin # John Browne #		p. 13
14		Listrishane a qur Merrick ½ Qur and the other ½ qur of Merrick	093000	095000	\[\begin{pmatrix} 002000 \\ 083000 \\ 010000 \end{pmatrix} \]	Thomas Bourke 4 Edmund Griffin 4 Plus	280	Richard Tenner ⊗
15		Bolenune 1 a que	013000	054000	{ 010000 054000 044000	Charles Conry # Sr Oliver St George # Michael Stanley		
16		Killarey r Qur & 1	056000	107000	{ 106000 ooio00	John Carroll 106 ‡ John Shea ‡		
17		Crantagher 1 qu ^r	073000	0250,.00	029000	John Carroll		
18		Coilemore r qur		090000	090000	John Browne ≠		
19		Coilemore the other 1 quarter	002000	040000	040000	John Browne 4	=	
20		Lisarius a qur	134000	077000	\[\begin{pmatrix} 001000 \\ 001000 \\ 075000 \\ 076000 \end{pmatrix} \]	Geoffry ffrench # John Shea # Walter Tobin # John Browne #		
21		Carrowreagh r quarter	068000	073000	073000	Sr George Bingham 4		
22		Liskeagh and Sradeighetragh 3 half quarters	252000	066,.0,.00	{ 062000 00400	Sr Oliver St George ∠ Plus		
23		Currlough ½ qu ^r	075000	038000	{ 036000 002000	Edward Brown # Henry Bourke # Plus		
24		Killabegg Carrowroe and Croghill	078000	270,.000	270000	S [∓] George Bingham ∠		
25		Polerosse ½ qu'r	024000	049000	{ 049000 049000	Sr George Bingham 4 Henry Bourke 4		
26		Unnogh ½ a qur	022,.00	06700	{ 003000 067000	Edward Browne ≠ John Browne ≠		p. 14
27		Poleredmund r Cartron		016000	{ 013000 0070.00 009000	Michaell Stanley ∠ John Shea ≠ George ffrench ≠		
28		Ammore & Kaldragh Cartrons		0440,.00	044000	John Browne #		

Co. Galway: Templetougher Parish: Bellamoe & Barony


lo. of Refer- ence n ye lipha- bett	Proprietors Names Anno: 5641	Denominations	Number of Acres unpro- fitable	Numbr. of Acres pro- fittable	No. of Acres on	f profittable disposed of ye Acts	To whom soe disposed wth their Title whether by Decree, Certificate or Patent, References to ye Record thereof	No. of ye Book or Roll & of ye Page or Skin	No. of ye pfittable Acres remaniing undisposed
29		Lisonnarock & Burnnagh 2 Carts	002000	038000	3 02	8000 000	Edward Browne # John Browne # George ffrench		
30		Ballagh ½ a qu ^r		02700	3 00	6000	John Carroli ≠ Edward Browne ≠ John Browne ≠	-	
1		Beagh a Qur	107000	036.,0,,00	S 07	4000	John Carroll ≄		
2		Beagh ye other qur	08600	046000	1 00	8000	Sr Oliver St George ≄		
3		Curragh ½ a qu [*]	046000	031000	03	31000	John Carroll ≠		
4		Curragh the other 1 half Quarter	029000	048000		6000	John Carroll ≄ Plus		
5		Cordough ½ a qu*	c44ooo	011000		1000	Charles Conrey # Henry Ivers #		
6		Cootagh ½ qur	042000	022000	02	2000	John Carroll #		
7		Ballagh ye other half quarter	037000	019000		5000	John Carroll ≠ John Browne ≠		
8		Clungaragh ½ qu²	058000	029000	02	9000	Taba Camall A		
,		Killerreybegg 🛊 qur		041000	04	1000	John Carroll ≄		
		A Bogg in Comon to ye Lands adjoyning to No 18:19:20:21: 24:25:26:28:30:44:	402000	014000	01	14000	Plus		
1		A Bog in Comon to No 34:33: } 32:36:45:44: & 17	317000	007000	00	07000	Plus		
2		A Thirloe in Comon to the Lands adjoyning to N° 14:16:29:27: 26:25:24	055000	055000	05	55000	John Browne ≄		
13		Gorteenedrannagh ½ quarter	060.,00	01200	12	12000	Edward Browne # Henry Bourke #		
4	*	Clooneagher 1 Quarter	033000	016000	or	16000	Tohn Carroll ★		
5		Carrowroe ½ qu ^r	107000	027000	02	27000	John Carroll ≄		
			Co. Galway	: Cloniberne P	arish · I	Rellamoe 1	Barony		
			oo. Galifaj	· VIVIIIVIIIV I		2			
1		Claddagh 2 qu ^{zs} ½ a Town Land	252000	526000	52	26000	St Robert Holmes #		

x	Claddagh 2 qu ¹³ ½ a Town Land	252000	526000	526000	Sr Robert Holmes ≄	p. 16
2	Lumanaghbane & Lumanaghroe 3 θ s Cartrons	099000	201000	201000	*	
3	The 5 Cartrons being part of the } † Towne of Bokeroan	366000	116000	116000	AB of Tuam 5 Car.	
4	Lough of Bokeran	008000			*	
5	The other 3 Cartrons of the $\frac{1}{2}$ Towne of Bokeran	031000	120000	120000	AB of Tuam 3 Car	
6	Killmurrey ½ qur	082000	105000	105000	Sr Robt. Holmes #	

Co. Galway: Cloniberne Parish: Bellamoe 1/2 Barony

No. of Reference in ye Alpha- bett	Proprietors Names Anno: 1641	Denominations	Number of Acres unpro- ffitable	Numbr. of Acres pro- fittable	No. of profittable Acres disposed of on ye Acts	To whom soe disposed wth their Title whether by Decree, Certificate or Patent, References to ye Record thereof	No. of ye Book or Roll & of ye Page or Skin	No. of ye pfittable Acres remaining undisposed
7		Cloonearkane ½ Cartron	080,.000	051000	020000 021000 010000	Anthony Browne # Ceely Glinn als Gorumly &c # Lord Barron of Athenree #		
8		Cluneberne ½ qur	327000	149000	149000	AB of Tuam ½ qr		
9		Shanbollye I Car	016000	055000	} 062000	W™ ffanning ≄		
10		Athulledmund I Cartron	171000	068000	068000	W m ffanning ≠		
11		Cappanyguine ½ qur	328000	158000	\[\begin{cases} 047000 \\ 002000 \\ 098000 \\ 013000	Anthony Browne ≠ W™ ffanning ≠ Earle Mountrath ∠		
12		Laugkill 1 Cartron	038000	088000	{ 071000 }	Anthony Browne ≠		
13		Cornemynane I Cartron	040000	088000	\ \ \ \ \ \ \ \ \ \ \ \ \ \ \ \ \ \ \	Anthony Brown # Ceely Glynn als Gorrumley &c #		
,			Co. Gai	iway : Dunmore	Parish: Bellamoe	e ½ Barony		
14		Milickmoore a parcell	110,,0,,00	027000	027000	Sr Robt Holmes &c ≠		p. 17
15		Cloonagh ½ qur	218000	103000	{ 011000 092000	Sr Henry Slingesby ≠ Sr Edward Ormesby ≠		
16	10.	Clanboe I Gneeve	084000	072000	{ 046000 026000	Sr Robt Holmes ≠ Henry Challenor ≠	2	

Ex. p. W. H. Clk in yo Qt Rts



Teaquin Barony (part)

containing the parishes of

KILLKERRIN	• • •	••	**	174
4				
CLONYBERNE2			**	174

¹See p. 267 for remainder of barony. ¹See p. 170 for remainder of parish.

Co. Galway: Killkerrin Parish: Teaquin Barony

No. of Refer- ence in ye Alpha- bett	Proprietors Names Anno: 1641	Denominations	Number of Acres unpro- ffitable	Numbr. of Acres pro- fittable	No. of profittable Acres disposed of on ye Acts	To whom soe disposed wth their Title whether by Decree, Certificate or Patent, References to ye Record thereof	No. of ye Book or Roll & of ye Page or Skin	No. of ye pfittable Acres remaining undisposed
17		Cloonecoyleighter ½ quarter	11800	168000	{ 168000 168000	Sr Henry Slingesby 4 Henry Bourke 4		p . 17
171		A wood belonging to the $2\frac{1}{2}$ quarters of Cloonecoyleighter Cloonecoyleighter the other $\frac{1}{2}$ qu ^r	018000	037000	037000	Sr Henry Slingesby #		
		A Bogg all wast belonging to Cloonecolleighter	052000					
19		Pole M° Crannan I Gneeve part of the quarter of Kill M° foghell	302000	084000	\[\begin{pmatrix} 025000 \\ 059000 \\ 080000 \end{pmatrix} \]	Edmund Bourke # Sr Henry Slingesby # George ffrench #		
20		Cloonekoynerieghter ½ qu²	238000	099000	099000	Sr Henry Slingesby #		p. 18
21		Cloonekeeneoughter 11/12 of $\frac{1}{2}$ a qur	228000	041000	0410.,00	Edmund Bourke #		
22		Cloonekeeneoughter als Gortne- haffer the other 11/12 of ye 1 qur	018000	009000	009000	Sr Henry Slingesby ≄		
23		Skregg 1 qu ^r	407000	232000	\[\begin{cases} 058000 \\ 166000 \\ 066000 \\ 038000 \\ 017000 \end{cases} \]	Sr Henry Slingesby 4 Coll John Kelly Lucas Taaffe Redmond Bourke 4		
24		Annaghbegg part of the ½ Towne of ffadane	039000	048000	048000	0.77		
241		Killcurrane a parcell of ffadane belonging to the ½ Towne of ffaddagh	007000	050000	050000	Sr Henry Slingesby #		
24		Carrowmore part of ffadane wom	245000	171000	165000	Sr Edward Ormesby L		
25		Part of the ½ Towne of ffadane being ½ a qur & ½ a Cart	301000	126000	028000	Coll John Kelly L Donnogh Kelly L Edmund ffallan #		
26		Atterowlagh & Corstogh pt of the half Towne of ffadane it being one Cartron and t of a Cartron	026000	054000	054000	Sr Edward Ormesby 4		
27		Killkerrin ı quarter	090000	061000	061000	B [Tuam]		
28		Derrin } part of the quarter of Kill mo faghell	134000	087000	{ 079000 003000 085000	John Browne ≠ Edmund Bourke ≠ Donnogh Kelly ∠		p. 19
29		A wast Bogg in Comon to ye Lands adjoyning to No 19:21:28 & 40	106000					

Co. Galway: P: Clonyberne Parish: Teaquin Barony

30	Toneard ‡ qur	**	086	6000	107000	107000	Sr George St George L	
31	Lelane ½ qur	••	027	7000	150000	{ 149000 ooi000	Sr George St George L Plus	
32	Lissaniskye i Qur	3.	149	9000	208000	{ 207000 001000	Sr George St George L Geoffry ffrench *	
33	A Bogg in Comon to		} 138	8000				

175

Co. Galway: P. Clonyberne Parish: Teaquin Barony

-		1			1	1		
No. of Refer- ence in ye Alpha- bett	Proprietors Names Anno: 1641	Denominations	Number of Acres unpro- fitable	Numbr. of Acres pro- fittable	No. of profittable Acres disposed of on ye Acts	To whom soe disposed wth their Title whether by Decree, Certificate or Patent, References to ye Record thereof	No. of ye Book or Roll & of ye Page or Skin	No. of ye pfittable Acres remaining undisposed
34		Clunecatt pt of the t qur of Lelane	362000	057000	\{ \ \ \ \ \ \ \ \ \ \ \ \ \ \ \ \ \ \	Geoffry ffrench \$\pm\$ S* George \$\mathcal{L}\$		
35		Parke i Quart	686000	207000	{ 191000 018000 019000	Sr George St George L Sr Henry Waddington L Robert Readeing L		p. 20
36		Clregane 1 quart	449000	227000	{ 226000 001000	Sr George St George ∠ Geoffry ffrench ≄		
37		A Lough called Greggane and Kell- tullogh and a Thirlo called Carringshesh wast	0230,.00		023000	George Ormesby ≄		
38		Monegormilye I Gneeve	005000	038000	038000	Sr Edward Ormesby 4		
39		Monegormelye ½ quarter	013000	125000	{ 125000 003000	Sr Edward Ormesby L Owen Vaughan L		
40		Kill mº Faghell ½ qur	167000	069000	{ 090000 079000	Donnogh Keily ∠ John Browne ≄		
41		Treanlehoragh a parcell		062000	{ 062000 062000	Coll John Kelly ∠ Edmund ffullan ≠		
42		Killtullagh r qur	128000	170000	170000	Sr George St George L		
43		Gortnegeere a parcell of Abby		008000	009000 \$	3- deoige 5- deoige =		
44		Treenekeylebeg a parcell	020000	059000	\ \begin{cases} 001000 \\ 059000 \\ 059000 \end{cases}	Sr George St George ∠ Coll John Kelly ∠ Edmund ffullan ‡		
45		Carrowlena ½ qu² Carrocarr ‡ qu²	213000	207000	{ 188000 o19000	Sr Edward Ormesby 4 Hugh ô Manin 4		
46		Carrowtubber 1 qur Kielebegg	099000	102000	\ \begin{cases} 039000 \\ 052000 \\ 011000 \end{cases}	Sr Edward Ormesby 4		p. 21
47		Carrowtubber ½ quarter	002000	064000	{ 041000 027000	Sr Edward Ormesby L Owen Vaughan L		
471		Derringer a parcell belonging to Carrowtubber	0940,.00	032000	032000	Edmund ffallan ♯		
49		Carrownylough ½ quarter	084000	042000	036000	Sr Edward Ormesby L John Browne #		
50		Carrownylough ½ Quarter	033000	077000	034000	Geoffry ffrench 4 Hugh ô Manin 4		
51		Cappa I Quarter	191000	146000	{ 079000 079000	Lord Kingston L John Kelly L		
52		A wast Bog in Comon to No 47½: 51:47:46:44:42:36:56:57:	1837000		079000	John Keny 2		
53		Corcutlane a pcell	070000	024.,0,.00	{ 023000 001000	Edmund ffallan ‡		
[54]		Kilitullagh a parcell	077000	0260,.00	026000	Owen Vaughan ∠		
55		Derrinybrin a parcell	034000	012000	{ 010200 001200	Owen Vaughan ∠ Edmund ffallan ≄	*	
56		Carraghmore ½ qur	079000	083000	\[\begin{pmatrix} 025000 \\ 043000 \\ 015000 \end{pmatrix} \]	John Kelly &c ≄ Lord Kingston ∠ John Browne et als ≄		
57		Curraghmore the other half quarter & Newcastle } quartr	168000	084.,0.,00	084000	John Kelly &c ≠		p . 22

Co. Galway : Pt Clonyberne Parish : Teaquin Barony

No. of Refer- ence in ye Alpha- bett	Proprietors Names Anno: 1641	Denominations	Number of Acres unpro- thtable	Numbr. of Acres pro- fittable	No. of profittable Acres disposed of on ye Acts	To whom soe disposed wth their Title whether by Decree, Certificate or Patent, References to ye Record thereof	No. of ye Book or Roll & of ye Page or Skin	No. of ye pfittable Acres remaining undisposed
58		Coylesmaghan ½ qu ^r	464000	139000	{ 029000 110000	George ffrench # Jane and Martin Darcey #		
59		Carrowintroughane I qur Mar-	586000	217000	217000	Jane and Martine Darcey #		
60		Margavere 1 quarter	097000	089000	089000	Sir Edward Ormesby 4		
61		A wood belonging to the 3 parts of Margavere Bogg in Comon to No 51:53:54	153000	078000	{ 069000 10000 009000	Lord Kingston ∠ Edmond Kelly ≠ put in Killyan Plus Baro		

Ex. p. W. H. Clk in ye Qt Rts

Barony of Longford

containing the parishes of

(KILLCUAN (KILQUAIN)	178
FAIGHY (FAHY)	179
KILLMOLONOGE (KILMALINOG	Е) 180
TIRENASKRAGH	181
LICKMOLLASHY	182
ABBYGORMOCANE	184
KILLORAN	187
MULICK (MEELICK)	188
CLONFERT ¹	189
CLONTOSKERT :	194
DOONANOUGHTA	195
KILLTORMORE	196
LUSMAGH	199
TYNAGH *	201
KILLYMOR	202

¹See also part of parish in Kilconnell bar,, p. 137

²See also part of parish in Clonmachowen bar,, p. 126

³See also part of parish in Leitrim bar,, p. 206

Co. Galway: Killeuan Parish: Longford Barony

	Proprietors Names Anno: 1641	Denominations	Number of Acres unpro- fitable	Numbr. of Acres pro- fittable	No. of profittable Acres disposed of on ye Acts	To whom soe disposed wth their Title whether by Decree, Certificate or Patent, References to ye Record thereof	No. of ye Book or Roll & of ye Page or Skin	No. of ye pfittable Acres remaining undisposed
	Ulicke Carragh Bourk Esq [*] \ 1 Cartron\ Daniell m ^o Shane O Madden \\ \frac{1}{8} \text{ of a Cartron}	Cloonekellogh ½ quartr	029000	076000 148000 031000				1
	Owen M ^c Donnell o Madden def of def Car.	Common Nº 20	013000	061000				
	Brassell Mc Doony Madden	Common Nº 20	0270,.00	022000				
	1 of 1 Car } Daniel Evarghoory O Madden 1/12 of Car }	Common Nº 20	010000	014000	389000	James Darcey #		
	Ambrose Mc Dunny O)	Common Nº 20	004000	014000				
	Madden 1/12 of Car f Farrigh Me Owen & Cahill	Common Nº 20	004000					
	M° Owen O Madden 1/7 of Cartron	Common Nº 20	009000	020,.000				
				386000				
	Richard Bourk of Killcuane Esqe 3 qrs 1 Car ½ Cartron Cahir o Howran Me Rory 1 Car. ½ of a Car	Killcuane 4 Quart's Nombr 10	261000 110000 022000	453000 120000 038000				
	Gilliduffe Mc Shane O Madden & of a qr	Nombr to	009000	009000	047000 676000 003000	W ^m Shaw ≄ Earle Clanrickard 4 q ^{rs} W° Coll Garrett Moore ∠		
1	madden 3 to a q	Nombr 10	011000	676000	303	Out dance mode		
	I a f Ct Allege	That I consider						
	Lord of S ^t Albans	Rath I Quarter Nomber Io	031000	079000	110000	Earle of Clanrickard 1 q W° L		
	½ qr	Gortnemoney als Lisnecronogie		0450,.00	045000	Earle Clanrickard ½ qr W° ∠		
	Richard Bourke Esqe prd	Cloonemore ½ qr & Lisselight als)	033000	113000	113000	Earle Clanrickard i qr & ½ W° ∠		
	Donnogh Mc Coliah Mc Mlaghlin O Madden 3 Car	Cloonemasky i Qur		186000		Ware France 4		
	of Crownelane Hugh me Murrigh me Mlagh- lin O Madden			055000	232000	Unna Eagan ≠ James ffitz W ^m Power ≠		
				241000	}			
	Mlaghlin m ^c Donell O Madden Esq ^r	Fomsallagh ¹ 1 Quart ^r Com: N°	065000	302000	200000	Robert Masson # Dr Dudley Peirce # Earle of Arran #		
				351000	119000	Plus		
	Idem 3 Cartrons 3 pts of a Castle & a Mill upon ye premisses	Clare I Quarter	032000	163000				
	Hugh mc Murrogh mc Mlaghlin O Madden i Car & f of yc Said Castle	Common Nº 4	012000	054000 001000	222000	Earle of Arran ∠		
				222000				

¹ Tomsallagh in Headfort book cf. modern Timsallagh.

Co. Galway: Killeuan Parish: Longford Barony

No. of Refer- ence in ye Alpha- bett	Proprietors Names Anno: 1641	Denominations	Number of Acres unpro- ffitable	Numbr. of Acres pro- fittable	No. of profittable Acres disposed of on ye Acts	To whom see disposed wth their Title whether by Decree, Certificate or Patent, References to ye Record thereof	No, of ye Book or Roll & of ye Page or Skin	No. of ye pfittable Acres remaining undisposed
	Idem Mlaghlin ô Madden {	Lisparrish ½ a Qur	000000	048000	048000	Earle of Arran ∠		A
	Bryan m ^c Donnell O Madden {	Killduliske $\frac{1}{2}$ a Qu ^r N° 4	THE RESERVE TO THE PARTY OF THE PARTY.	193000	198000	Unna Eagan et als ≉		
				198000	J			
	Mlaghlin O Madden prd ½ { Car 1/10th Roger mc Molrony O Larkan }	Rathin ½ a Quartr		041000				
	Rory Carragh mc Mlaghlin O Madden 1 Cartron	Common Nº 4½		006000	222000	Unna Eagan et als ≄		*
	1/10th			219000				
	John O Madden Esq ^e 1 Quarter	Skahannagh 1 Q ^r		056000	056000	Countiss Mountrath 4		
	Earle of St Albans ½ quarter	Consubble Abby Land I Quarter	011000	037000	037000	Earle Clanrickard ½ qr W°		

Co. Galway: Faighy Parish: Longford Barony

Brassell mc Hugh O Madden	Feaghbegg I Quartr	062000	1620.,00	ĺ	162000	Erasmus Spillman Z	1	p. 28
Idem Brassell one quarter	Feighmoreoughtragh one quarter	017000	085000	{	084000	John Eyres 4 John Eyres 4		
John mc Brien mc	Feighmoreeightragh one quarter	012000	057000		057000	John Eyres ∠		
Hugh o Dallaghan Jun ^r 1 quarter	Gortnemona 1 Qu ^r	032000	106000	}	106000	Countess Mountrath ∠		
Earle of St Albans & a quarter	Lisduffe Gortnemona ½ a Quarter Nomber 4½	016000 025000	053000	}	053000	Earle Clanrickard ½ qr W°		
John mc Rory mc Connr O Hororan I quarter Edmund mc Conner mc Der- mod o Horan I Cartron Conner mc Dermot O Horan I Car Cahir mc Rory O Horan I Car John Donnellan Esqr I Cartron	Carrowcloghy Tullaghanelicky als Ballyeghnagh 2 Quarters	254000 064000 063000 063000	345000 086000 086000 086000 086000		045000 055000 114000 400000 045000 030000	Sr ffran. Gore Tullaghanelickey \$\neq\$ John Eyres \$\angle\$ Sr ffran Gore \$\angle\$ Thomas Lestrange \$\angle\$ W\$^\mathbf{m}\$ Sands \$\neq\$ Plus Earles of Cork & Arran by \$y^\epsilon\$ name of Muckenagh		
John Donnellan Esqr 1 Cartron Edmund me Conner me Dermot Ô Horan 1 Car Cahir Me Rory O Horan 1 Cart Conner Me Dermot Me Conner O Horan 1 Cartron	Alehanekeigh ¹ 1 Q ^r	006000 006000 007000	011000 010000 011000 011000		001000 }	John Eyres ≄		

¹ Mehanekeigh in Headfort book of S. and D.

Co. Galway: Faighy Parish: Longford Barony

No. of Reference in ye Alpha- bett	Proprietors Names Anno: 1641	Denominations	Number of Acres unpro- ffitable	Numbr, of Acres pro- fittable	No. of profittable Acres disposed of on ye Acts	To whom soe disposed wth their Title whether by Decree, Certificate or Patent, References to ye Record thereof	No, of ye Book or Roll & of ye Page or Skin	No. of ye pfittable Acres remaining undisposed
	John Donnellan Esq ^r ½ a quarter Florence Callenan ½ a quart ^r	Grange Quart ^r called the ½ quart ^r of Lisnegransye The ½ Q ^r of Lisdonnell in Grainge aforesaid	X.	090000	090000	Countiss Mountrath 4		

Co. Galway: Killmolonoge Parish: Longford Barony

Lord of Clanrickard 1 quarter	Cappaghsallagh towne being 4 }	106000	225000	225000	Earle Clanrickard I q W°	p. 29
Idem ½ quarter	Bally als Bowly 2 Quarters		0540.,00	054000	Earle Clanrickard 1 qr W°	
Owen mc Murrogh O Madden I Car Mlaghlin mc Donnell O Madden 1 Cartron Hugh mc Donnell Dorrogh mc Shane Madden 1 Car John als Shane Mc Gilly- duffe O Maddin 1 Cartron	Gortaballane & Shyane als Gorte- lough ½ quarter	044000 015000 014000 015000	044000 015000 014000 015000	089000	Earles of Corke & Arran ∠	
Edmund Bourke Esq r $\frac{1}{2}$ Daniell m o Shane O Madden $\frac{1}{2}$ Car	Fortckagha i Cartron		014000	0330,.00	Earles of Corke and Arran ∠	
Erevan mº Erevan O Corman i Car ½ Cartron John Oge O Dolenn ½ Cartron	Fowermore and Gortgillmurrine 1/2 }		050000	015116 041300 009324	≠ Earles of Corke and Arran ∠	
John Oge ô Dolean ½ Cartron Erevan Mc Erevan O Corman ½ Car	Gortlane als Gorterea r Cartron Common Nº 3½	001000 012000	020000	009000	Earles of Corke and Arran ≠ Earles of Corke and Arran ←	
Daniell me Shane O Madden le of le que John Oge O Dolean 5/6 of le quarter	Cappaghbegg ½ Qur	004.,0.,00	012000	081300	Earles of Corke and Arran 4	p. 30
Daniell Me Shane O Madden A Car	Coure als Care 1 Cartron Common N° 38½ Common N° 38½	025000	033000	044000	Earles of Corke and Arran 4	

181

Co. Galway: Killmolonoge Parish: Longford Barony

of r- e a- t	Proprietors Names Anno: 1641	Denominations	Number of Acres unpro- ffitable	Numbr. of Acres pro- fittable	No. of profittable Acres disposed of on ye Acts	To whom soe disposed wth their Title whether by Decree, Certificate or Patent, References to ye Record thereof	No. of ye Book or Roll & of ye Page or Skin	No. of ye pfittable Acres remaining undisposed
	Daniell Mc Shane O Maddin { r quarter and ½ Cartron {	Derryhewnye 2 quarters Common N° 38½	()	456000				4.
	Owen Mc Daniell O Maddin { Quarter	Common Nº 38½	056000	1600,.00				
	Edmund Bourke Esq* 1 of a Cartron	Common No. 38½	021000	0600,.00	247000	Earles of Corke and Arran 🕏		
	Brassell Mc Donogh O { Maddin ½ Cartron	Common No. 38½	014000	040000	496000 } 025000 }	Earles of Corke and Arran ∠ Coll Garrett Moore		
	Ulick Carragh Bourke $\frac{1}{2}$ { Cartron $\frac{1}{3}$ Cartron	Common Nº 38	023000	066000				
	$\begin{array}{cccc} \text{John Donllean} & \text{Esq}^{\mathtt{r}} & \frac{1}{3} \left\{ \end{array} \right.$	Nomber 38	009000	026000			-	
				808000				
	Erevan M° Erevan O Cor- man ½ of ½ quart John Oge o Dolean 1/12 of ½ quarter John Horne M° Edmund 3/9	Killmlonoge ½ Qu ^r		020000			-	
	of \$\frac{1}{8}\$ of \$\frac{1}{2}\$ Quarter \$\frac{1}{8}\$ Garret mc Murrogh O Maddin 7/9 of \$\frac{1}{8}\$ of \$\frac{1}{2}\$ Quarts \$\frac{1}{2}\$ Idem 6/9 of \$\frac{1}{3}\$ of \$\frac{1}{2}\$ Quarts \$\frac{1}{2}\$		#	026000	057000	Earles of Corke and Arran 4	-	

Co. Galway: Tirenaskragh Parish: Longford Barony

Richard Blake Esq ^r of Kill- cuane 2 q ^{rs}	The state of the s	063000	333000	333000	Earle Clanrickard 2 qrs W°	p. 31
John O Maddin Esq ^r I {	Ceappagh I Q [†]	026000	111000	1450,.00	Earles Corke and Arran	
John o Maddin p rd {	Carrowkelane als Carrowkilline & Carrowindush als Carrowinde-kine 2 Quarters		073000	073000	Countiss Mountrath 4	
John O Maddin I Quarter	Tirrea and Farringawna 1 Quarter	008000	158000	158000	James Darcey #	
Idem I Quarter	Sraigh als Sragh 1 Quarter		062000	{ 062000 033000	Countiss Mountrath ∠ Coll Garrett Moore ∠	
Idem 2 Quarters	Ferryfeingall als Longford and Farringean and Farrintire 2 Qurs		265000	265000	James Darcey #	

Co. Galway : Tirenaskragh Parish : Longford Barony

No. of Refer- ence in ye Alpha- bett	Proprietors Names Anno: 1641	Denominations	Number of Acres unpro- fitable	Numbr. of Acres pro- fittable	No. of profittable Acres disposed of on ye Acts	To whom soe disposed wth their Title whether by Decree, Certificate or Patent, References to ye Record thereof	No, of ye Book or Roll & of ye Page or Skin	No. of ye pfittable Acres remaining undisposed
	Daniell Mc Shane O Maddin I Car: 1/2 Car 1/2 Cartron	Kill als Killtirebrack I Quarter	020000	104000				
	Ulicke Bourke Esqr 1 Car and ½ Cartr		016000	083000				
	Daniell Ivaghery Mc Daniell O Maddin & of a Cartron		005000	009.,000	239000	James Darcey #		
	Ambrose Mc Demcy O } Maddin & Cart }		004000	009.,000				
	Cahell Mc Owen O Maddin	-	007000	018000				
	Farriagh Mc Owen O Maddin }		003000	007000				
				238000				
	Ulick Bourke Esq ^r ½ Quarter {	Ballicashane I Qr	013.,0,,00	085000	1			p. 3
	Daniell M° Shane O Maddin		006000	025000				
	Edmund Bourke Esq* 1 { Cartron		006000	012000	015000	Bryan Madden # John Madden #		
	Owen M ^c Daniell O Maddin		002000	021000	055000	Miles Bourke et als ≠		
	Daniell Evaghery O Maddin		013000	007000	095000	John Daley Plus		
	Ambrose Me Donogh O Madden & Car		004000	007000				
	Cahell Me Owen O Madden 3/9 Car		001000	009000				
	Farriagh Mc Owen O Madden			004000				
	1/9 Car)			170000		And and		
	Daniell Ivaghery O Madden {	Ballinelagg 1 Quart [‡]		059000	{ 023000 036000	John Madden # Countiss Mountrath 4		
	Idem 1 Cartron	Craviagh 1 Cartron		018000	018000	Countiss Mountrath 4		
	Richard Bourke of Killucan	Lisdoonyne r Car		010,,0,.00	{ 010000	Countiss Mountrath ∠ Earle Clanrickard ½ Car W°		
	Erevan Mc Erevan O Cor- man ½ Cartron			011000	011000	Countiss Mountrath 4		

Co. Galway: Lickmollashy Parish: Longford Barony

Earle of Clanrickan Quarter	rd I	Portumna 1 Quart	••	 0040.,00	321000	321,.0,.00	Earle Clanrickard I qr W°		P-33
Idem 1 quarter		Anny 1 Quarter			111000	111000	Earle Clanrickard 1 qr W°		

Co. Galway: Lickmollashy Parish: Longford Barony

No. of Refer- ence in ye Alpha- bett	Proprietors Names Anno: 1641	Denominations	Number of Acres unpro- fitable	Numbr. of Acres pro- nttable	No. of profittable Acres disposed of on ye Acts	To whom soe disposed wth their Title whether by Decree, Certificate or Patent, References to ye Record thereof	No. of ye Book or Roll & of ye Page or Skin	No. of ye pfittable Acres remaining undisposed
	Idem 4 Quart	Tyrihan 4 Quarters	260000	468000	468000	Earle Clanrickard 4 qrs Wo		
	Idem 2 Quarters 1 Cartron	Deere Parke 2 Quarters 1 Car	000000	823000	823000	Earle Clanrickard 2 qrs & 1 Car. W°		
	Idem ½ quarter	Claggernage 1 Qur	000000	111000	111000	Earle Clanrickard I qr W°		
	Idem 3 Cartrons	Beallashrugher 3 Cartrons		122000	122000	Earle Clanrickard 3 Car W°		
	Idem ½ Quart	Pallis & Sunnagh 1 Quarter	241000	132000	132000	Earle Clanrickard I q W°		
	Earle of Clanrickard I {	Dromskarha i Qu ^r		273000	273000	Earle Clanrickard r qr W°	4	
	Idem and John Oge O Dolean and Farigh Me Thomas o Maddin 1 Quarter	Gorteenepeder I Quarter (viz) The ½ quart [‡] of Cnockanlagh- keigh and Gortinmullin and the ½ Quart [‡] of Gortinpadder		166000	83000 014000 069000	Earle Clanrickard ½ q ^r W° Earles of Corke and Arran ≠ Earle of Corke and Arran ←		
	John Herne ½ qur	Leckarrow I Qur		011000) 045000	Earle Clanrickard ≠ W°		
	Ulicke Mannagh Bourke }			011000	022,.0.,00	Earles of Cork and Arran ∠		
	Earle of St Albans 3 of a Quarter			045000				
				067000	j			
- 1	Earle of St Albans 3 Quart	Cowlponry 1 Quart	012000	096000) 096000	Earle Clanrickard & qr W°		
	John Herne 🖁 Quartr		126000	191000	143000 }	Earles of Corke and Arran 4		
				287000	048000	,		
	John Horne 3 Car	Gortneffahye 3 Car		104000	{ 079000 0250.,00	Earles of Corke and Arran ∠ Earles of Corke and Arran ≠		p. 34
		Fargarome ½ Quart [‡] whereof ½ Cartron is called Lisleaghin is Abby Land						
	John Horne & Car	, , , , , , , , , , , , , , , , , , , ,		005000	020000	Earle Clanrickard 1 Car W°		
	Ulick Managh Bourke 4 Car			004000	020000	Earles of Corke and Arran #		
	Earle of St Albans 1 Cartron			009000				
	Thomas Bourke of Pallis }			022000				
				040000				
	Earle of St Albans 1 Cartron	Coolenegerigh 1 Qr		027000) 027000	Earle Clanrickard 1 Car W°		
	John Herne 1 Car 2 Cartrons			041000	027000	Earles of Corke and Arran #		
	Ulicke Mannagh Bourke r }			040.,0,.00	049000 }	Earles of Corke and Arran 4		
	Cartron and hair			108000	005000		-4)	
	Donnogh Mc Dermot O Maddin ½ Quart	Graigegowen ½ Qr		157000	{ 048000 109000	Earles of Corke and Arran & Earles of Corke and Arran A		
	Ulicke Carragh Bourke Esq ^r { 3 Car	Liskmullashy 3 Cartrons		076000	\[\begin{cases} \ \ \ \ \ \ \ \ \ \ \ \ \ \ \ \ \ \ \	Earles of Corke and Arran # Earles of Corke and Arran #		

Co. Galway: Lickmollashy Parish: Longford Barony

o, of efer- nce ye pha- ett	Proprietors Names Anno: 1641	Denominations	Number of Acres unpro- fitable	Numbr. of Acres pro- fittable	No, of profittable Acres disposed of on ye Acts	To whom soe disposed wth their Title whether by Decree, Certificate or Patent, References to ye Record thereof	No. of ye Book or Roll & of ye Page or Skn	No. of ye pfittable Acres remaining undisposed
	John Herne ½ Car Ulick Mannagh p ^{*d} ½ Cartron	Aionynhany i Car		006000	0120.,00	Earles of Corke and Arran \$\notin{\pi}\$		
	Farigh Me Donnogh O Maddin 1 quart	Craggeene i Quart	004000	214000	{ 014000 20000	Earles of Corke and Arran # Earles of Corke and Arran #		p.3
	Idem Farigh ½ quarter	Gortnecloghye 1 quarter	003000	117000	{ 117000 o54000	Earles of Corke and Arran 4		
	Idem ½ Cartron	Gortnenaghye als Gorteenekeagh	019000	060000	1			
	Nicholas Harbet Esqr 3 }		027000	090000	042.,0.,00	Earles of Corke and Arran #		
	$ \begin{array}{cccccccccccccccccccccccccccccccccccc$		014000	040000	120000 }	Earles of Corke and Airan 4		
	John Herne prd 7 of 1 a Cartron		016000	050000				
				240000	.]			
	Sr Richard Blake 1 Quarter	Sunnagh ½ Quart		040000	040000	Earle of Clanrickard W*		
	John Herne the one Moyety { thereof Farrigh Mc Donnogh the other Moyety }	The parcell of Galemtrine I Quarter	003000	021000	} 043000	Earles of Corke and Arran #		
	Dermod Mc Murrogh O Maddin 1 Quart	Oltorte i Quarter		221000	221000	Earles of Corke and Arran ∠		

Co. Galway: Abbygormocane Parish: Longford Barony

	Earle of Clanrickard 3 Quarters	Abbygormocane & Mulishe Abby Land 3 Quarters	678000	678000	Earle of Clanrickard 3 qrs W°		p. 36
	Idem ½ Quarter	Corballybegg (viz) Killoghynan ½ }	095000	095000	Earle of Clanrickard † q W°		
100000	Ambrose M° Teige M° Ambrose O Maddin 1 Cartron	Corballybegg I Cart of yo Said Quarter als Knockane	047000	047000	0.7		
	Bryen Me Daniell O Maddin {	Corballybegg one other Cartron of ye Said Quarter	048000	048000	Sr James Cuffe L		

Co. Galway: Abbygormocane Parish: Longford Barony

	Proprietors Names Anno: 1641	Denominations	Number of Acres unpro- fitable	Numbr. of Acres pro- fittable	No. of profittable Acres disposed of on ye Acts	To whom soe disposed with their Title whether by Decree, Certificate or Patent, References to ye Record thereof	No. of ye Book or Roll & of ye Page or Skin	No. of ye pfittable Acres remaining undisposed
	Earle of Clanrickard 3	Corballymore 4 Quart		097000	1			
3	Ambrose Me Teige O Maddin			076000				
100	Mlaghlin Me John Donnellan Esqr ½ qur			062000	027000	Earle Clanrickard 3 Car W°		
	Donnogh Me Shane Me Donogh O Maddin r			031000	049000	Sr ffran. Gore # Dermott Kennedy #		
-	Walter fitz John Laurence {	In ye Said 4 Quarters called Gortnacarragh	009.,000	047000	067000	Ogan ô Hogan #		
	$\begin{array}{cccc} \text{Nicholas} & M^c & \text{John} & M^c \\ \text{Donogh} & O & \text{Hannyn} & 3 \\ \text{Cartrons} & & \dots & \end{array} $	Called Cooleroe and Gortmoragh & Clonferta	011000	086000	112,.0,.00	Coll Garrett Moore ∠		
	Hugh Carragh M° Donell M° Shaine O Maddin I Cart	In ye Said 4 Quartrs called Liss- moylegarane		034.,0.,00				
	Cart C	,		433000	j			
	Earle of Clanrickard 3 Car. { Cartron { Nicho Mo John Mo Nicho }	Ballyroe & Clarerry and Balladorahan r Qur		067000	067000	Earle Clanrickard 3 Car & 3 of a Car W°		
-	Hanyn of a Cartron			074000		,		y.
	Thomas Mc Redmund Mc Ulicke Bourke 2 Quarters	Gortymaddin 2 Qrs		256000	{ 256000 256000	Earle Clanrickard 2 qrs W Earle West Meath ≠		
	Idem i Cartron	Lorga i Quarter	041000	063000				
	John Blake Esqe i Car	Common /	024000	063000	204000	Nicholas ô Hanyn ‡		
	Nicholas Hanyn M° John M° Donnogh 1 Car and ½ Car	Common	030000	078000	002000	Nicholas Callenan #		
	Jonaike M° Thom. Duffe O Maddin d of a Cartron	Common	009000	047000	0450.,00	1 100		
				251000	J			
	Hugh M° Murrigh M° Mlagh- lin O Maddin 1 Cartron	Ballymahine I Quarter containing	013000	062000				
	Donogh M° Cahagh M° Mlaghlin O Maddin 1/2 Quart*			059.,000	159000	Plus		
	Nicholas Hanyn Mc John Mc Donnogh 1 Cartron			033000				
	The District District	In Cormacke Oge als Castle		099000	099000	Nicholas Hanyn ≄		

Co. Galway: Abbygormocane Parish: Longford Barony

No. of Refer- ence in ye Alpha- bett	Proprietors Names Anno: 1641	Denominations .	Number of Acres unpro- ffitable	Numbr. of Acres pro- fitable	No. of profittable Acres disposed of on ye Acts	To whom soe disposed with their Title whether by Decree, Certificate or Patent, References to ye Record thereof	No. of ye Book or Roll & of ye Page or Skin	No. of ye pfittable Acres remaining undisposed	
	Idem 3 Car ½	Coolemnye 1 Quar		080000	1				
	Nicholas Hanyn me John Me Donogh & Cartron			012000	092,.000	Nicholas Hanyn #			
	7 200.82 2 000.00	H 1		092000					
	John Blake Esq [†] 1 Cartron	Dromlisnepislye I Quarter	0100,.00	066000	1				p. 38
	Nicholas Hanyn Me John Me Donogh ½ Quarter		020000	132000	075000	Ogan ô Hogan ‡ Nicholas Hanyn ‡			
	Daniell Mc Richard Mc Denny O Maddin r			061,.0,.00		,			
	Cartron J			259000					
	John O Maddin Esq* 1 and	Ardrigule 2 Quartr		231000					
	Nicholas Hanyn Mc John Mc Donogh I Car			038000	308000	Edward Lord Bispp. of Clonfert ∠			
	Nicho Me John Me Nicho			039000					
				308000					
	Hugh Mc Murtagh Hanyn	Sunagh r Quart		199000	199000	Nicholas Hanyn ≠			
	Hugh Hanyn ½ Qu ^r	Ceappanaghten I Qu ^r	011000	112000	241000	Nicholas Hanyn #			
	Nichô M° John M° Donnogh O Hanyn ½ Quarter		032000	129000	. }		-		
				241000	- J				
	Idem 1 Cartron	Corbane als Carrowbane I Cartron		0450,.00	045000	Nicholas Hanyn ‡			
	Idem 1 Quarter	Eskerboy i Quart	076000	136000	136000	Murtagh Hannin			
	Nicho Hanyn r Car	Killbegg ½ a Quarter Common N° 28		054000	1				
	John Blake Esq ^e I Cartron	The state of the s	008,.0,.00	055000	126000	Nicholas Hanyn \$		·	
				109000					
	Nicho Hanyne 7 of 1 a Quarter	Liscoyle ½ Quartr		084000					p. 39
	Jonack Mc Thomas Duffe O Madden & of & a Quarter			012000	096000	Nicholas Hanyn #			
ь			9	096000					
	Nicho Hanyn Mo John Mo Nicho i Quarti	Cullagha i Quarti		075000	075000	Ogan O Hogan #			
	Idem 3 Car ½ Car	Tobber als Garrancarse 1 Quarter		146000	1				
	John Blake Esqe ½ Cartron			022000	168000	Sr James Cuffe 4			
				168,.0,,00					

Co. Galway: Abbygormocane Parish: Longford Barony

No. of Rei reuce in ye A phi- bett	Proprietors Names Anno: 1641	Denominations	Number of Acres unpro- ffitable	Numbr, of Acres pro- fittable	No. of profittable Acres disposed of on ye Acts	To whom soc disposed wth their Title whether by Decree, Certificate or Patent, References to ye Record thereof	No. of ye Book or Roll & of ye Page or Skin	No. of ye pfittable Acres remaining undisposed
	Nicho Hanyn Mo John Mo Donogh ½ a Quarter } Walter fitz John Laurence } 1 a Qur	Sunnaghbegg I Qu ^r		116000	245000	Thomas Newgent #		

Co. Galway: Killoran Parish: Longford Barony

Walter Laurence fitz John fitz Walter ½ a quarter	Killoran ı Quart	100000	102000]		1	p. 40
John Bryen fitz Christopher		100000	102000	204000	Sr ffran. Gore ∠		
2 %			204000				
Walter Laurence predict 3 {	Cloonereiligh and Gortvalle 1 } Quart ^r Gortvalle ½ Quart ^r Cloonereiligh ½ Q ^r	II3000 002000	093000	052000 017000 164000	W ^m Bradley ∠ Roger Horan ≠ Ulick Bourke ≠		
John Bryan pred 1 Car		003000	071000	017000	James ffitz W ^m Power ≄		
			234000				
Earle of Clanrickard	Ballinroaine als Carrowvagh 1 Qu ^r		106000] 107000	Earle Clanrickard W°		
John Oge Mc John Mc James Bale & Quarter			165000	164000	Ulick Bourke #		
, ,			2710,,00	106000	Loughlin Donnellan #		
Awly Mc Owen O Madden {	Ballinvroonye and Carronagh I Quart		131000] 131000	John Eyres Esqe ≠		
Walter Me Thomas Kelly			131000	262000	St ffran Gore 4		
2 %)			262000				
Mlaghlin Donnellan Esqe 3 of 1 a Quartr	Baliytranilla Bogganmore and Lis- cacky als Gortevally ½ a Quarter	024000	135000				
Walter Laurence prd }} of a Quarter			048000	183000	Vlick Bourke #		
of a Quarter			002,.0,.00	002000	James ffitz W™ Power ≄		
7 7			185000	J			
Bryan Mc Donnell O Maddin {	Clonlaghane 2 Quarts Ballyowly		127000	Acres Sett of yo	next Side		
Ambrose Me Teige Me Ambrose O Maddin I Qur in Clonlaghan		063000	1910,.00	090000 144000 024000 046000	John Donnel et als ≠ Edward Eyres ∠ John Donnell et als ≠ Sr James Cuffe ∠		p. 41
	Quartr in Ballyowiy being Crowne Land of the Said 2		90000	104000	Peeter Pelly #		
	**************************************		408000				*

Co. Galway : Killoran Parish : Longford Barony

No. of Refer- ence in ye Alpha- bett	Proprietors Names Anno: 1641	Denominations	Number of Acres unpro- fitable	Numbr. of Acres pro- fittable	No. of profittable Acres disposed of on ye Acts	To whom soe disposed wth their Title whether by Decree, Certificate or Patent, References to ye Record thereof	No. of ye Book or Roll & of ye Page or Skin	No. of ye pfittable Acres remaining undisposed
	Brassell Roe M° Shane O Maddin 1 quart	Ballinebrannagh 1 Quarter	}	182000	800000 076000 026000 182000	John Madden ♯ Brazell Madden ♯ Sr James Cuffe ∠ Coll Garrett Moore ∠		
	Earle of Clanrickard ½ a }	Cullenegore ½ a Quartr		077000	077000	Earle Clanrickard ½ q*W		

Co. Galway: Mulick Parish: Longford Barony

John Me Rory Me Conner { O Horan 1 Quarter	Tullagh i Quarter	030000	267000				
			270000				
Idem ½ a Quarter Edmund Me Conner Me Dermod O Horan ½ Car } John Donnellan Esqr ½ Cartron Connor Me Dermod Me Connor O Horan ½ Car. } Cahir Me Rory O Horan ½ Cartron	Carrownefenogye i Qr	30000 004000 005000 005000	033000 033000 035000 033000	186000 042000 } 023232 152000 043 0 00	John Eyres p ^{te} of Derryhorane ♯ Sr ffran. Gore ∠ George Clarike p ^{te} of Derryhoran ‡ Plus charged on John Eyres as above		
			404000)			
John Mc Rory Mc Conner	Derryhorane i Quarter		042000	042000	John Eyres ≄		P. 42
Earle of Claurickard 1	Moyower 1 Quart ^r	010000	042000	0.42000	Earle Claurickard ½ qr W°		
Thom, Pelly ½ Q ^T		010000	042000	0420,.00	Earles of Corke and Arran 4		
			084000]			2
Ea. of Clanrickard Dermot Reogh Mc Conner o Horan 1 Quarter	Derry als Derry Mclena 2 Quarters	028000	132000	132000	Earle Clanrickard 1 qr & 1 W° Earle Clanrickard #		
Ea. of Clanrickard 1 Quarter	Milicke 4 Quart ^{**} called Cearowny- killy i Qu [*] Carrowclare i Q [*] Killm ^c hugh i Qu [*] and Bally- nadehy i Quart	128000	706000	706000	Earle Clanrickard 4 qrs W°		

Co. Galway: Mulick Parish: Longford Barony

f	Proprietors Names Anno: 1641	Denominations	Number of Acres unpro- ffitable	Numbr. of Acres pro- fittable	No. of profittable Acres disposed of on ye Acts	To whom soe disposed wth their Title whether by Decree, Certificate or Patent, References to ye Record thereof	No. of ye Book or Roll & of ye Page or Skin	No. of ye pfittable Acres remaining undisposed
	Ea. of Clanrickard ½ qu ⁷ }	Lismoyfadda 2 Qu ^{rs}	008000	031000]			
	Neale Mc Murtagh Moore		003000	012.,000				•
	Thom. Pelly I Car ½		005000	024000	016000	Coll Garrett Moore ∠		
	Garrett Moore fitz John ½ }		001000	008,,0,,00	033000	Earle Clanrickard ½ q ^r W° Earles of Corke and Arran ∠		
	Donnogh Mc Brassill O }		001000	008000				
	John M ^c W ^m M ^c Conner O Horan ² / ₃ of ¹ / ₂ a Cartron		008000	030,.000				
	Colla Me Rowry o Maddin		003000	0160,.00				
				129000	J			
	Earle of Clanrickard 3	Incherke ½ Quartr	006,.0,.00	032.,0,.00	1	*		
	Teige Me Downy Me Teige O Maddin ½ Car.,		004000	024000	032000	Earle Clanrickard 1 Car W°		
	John Oge O Doellan 3 of a Cartron		004000	016000	065000	Earle, Clanrickard #		
	Ambrose O Maddin ½ Cartron		004000	025000				
				097000	J			
	John Mc Rory Mc Conner O Horan ½ Car }	Camus 1 Cartron (viz.)	007000	027000				
	Edmund Me Connor Me Dermot O Horan 4 of a	Camus r Cartron and in noe }	003000	014000	002324	Earles of Corke and Arran #		
	Conner Mc Dermot Mc Connor O Horan 1 of a Cartron		0040,.00	014000	052116	Earles of Corke and Arran ∠		
	Cartion J			055000				

Bishp of Clonfert 2 Quarters {	Clonfert 2 Qurs No. 22	** *	466000	466000	B Clonfert 2 qrs	P- 44
John Donnellan Esq ^e r Car ½ Cartron } Roger M ^e Molirony o Larkan r Car } Dermot Oge M ^e Dermot O Maddin ¾ Car } Ambrose M ^e Mlaughlin O Maddin ¾ Car }			042000 028000 021000 021000	063000 019000 012000 018000	Bryan Kelly # Mc Loughlin Madden # Plus	

Proprietors Names Anno: 1641	Denominations	Number of Acres unpro- ffitable	Numbr. of Acres pro- fittable	No. of profittable Acres disposed of on ye Acts	To whom see disposed wth their Title whether by Decree, Certificate or Patent, References to ye Record thereof	No. of ye Book or Roll & of ye Page or Skin	No. of ye pfittable Acres remaining undisposed
Ambrose Moole Mc Rory O Maddin 3 Car and ½ Car	Kill Mc Shane 11 Quar	069000 007000 018000	080000	015000	Sr James Cuffe ∠		
Bryan Reagh Mc Rory }		014000	019000	025000	Garrett Moore ≠		
Terence Coghlane Esqe 1/2 Car and 2/3 Cartron	Common N° (53)	007000	069000	024000	Plus		
Murrogh Mc Farrigh O Maddin 1 of a Car		003000	006,.000				
Daniell Mc Feary Mc Rory \ O Maddin 1 of a Cartron		006000	006.,000				
	Johnsh ale Felter v Quarti and 12	200	195000		Laborator in the		
Terence Coghlan I Quarter	Iskagh als Esker I Quartr and 1/2 Quartr	188000	027000	194000	Earles of Corke and Arran #		
Ambrose Moale M ^c Rory O Maddin ½ Qu ^r		096000	086000	083000	Garrett Moore		
John O Maddin Esq ^e ½ a\	Farrenesker ½ a Qur		004000	004000	Earles of Corke and Arran 4		
Quar \int Terence Coghlane $\frac{1}{2}$ q^r	Cullakerne r Quar	007000	058000	1			
Walter fitz Thomas Kelly }	*	004000	028,.000	029000	John Eyres ≠ Edward Lord Bipp of Clonfert ∠		
Murrogh Mc Farrigh O Maddin 2 Car		001000	116000	-	Banaa Bord Bipp or Comerc		
John M° Rory M° Conn* O Horan I Quar. and \$ of a Quarter	Ballyneketly 2 Qu ^{**}	038.,0.,00	0940,.00				
Ambrose O Maddin ; of a }	Common	006000	016000				
Donnogh Mc Brassell O	Common	071000	031000	202 0 00	John Eyres ∠		
Maddin 2/5 of a Qur } Art Mo John Coghlan Owen f	Common	012000	008000	202000	John Byles D		
Duffe Mc Shane and Malaghlin Mc Cahele equally divided 1 of a Quarter		006000	004000				
, , , , , , , , , , , , , , , , , , ,	Common	012000	004000				
	Clonecease 1 Quar. viz		2020,.00		Women - I		
Lord Bip. of Clonfert ½ Quar. and ¼ of a Cartron		020000	128000	032000	Teige Daley ≠ John Eyres ∠		
Huge Oge O Dellaghan 3 of		005000	024000	102000	Edward-Lord Bip.' of Clonfert 4		

No. of Refer- ence in ye Alpha- bett	Proprietors Names Anno: 1641	Denominations	Number of Acres unpro- fitable	Numbr. of Acres pro- fittable	No, of profittable Acres disposed of on ye Acrs	To whom soe disposed wth their Title whether by Decree, Certificate or Patent, References to ye Record thereof	No. of ye Book or Roll & of ye Page or Skin	No. of ye pfittable Acres remaining undisposed
	Thom Pelly & Quartr	Annaghcorba 2 Qurs	136000	0530.,00)			p. 46
	Garrett Moore 1 Qur		272000	105000	029000	John Eyres #		
	Brassell Roe Mc Shane O Maddin I Cartron		068000	027000	079314	John Eyres ∠		
	Walter fitz Thom Kelly		063000	028000	105000	Coll Garrett Moore 4		
	1 Cartron 5			213000	j	4		
	Thomas Pelly ½ Qur	Coolecarttane r Qur	028000	085000)			
	Walter fitz Thomas Kelly	No. 8½	250000 125000	065000				
	Edmund Kelly fitz Thomas	Common Nº 8½	024000	063000	451000	John Eyres 4		
	1 Cartion j	Common Nº 8½	0190,.00	042000				
				451000		-		
	Thom Pelly predict { quar. }	Keyre 1 Quar	090000	030000	050000	John Eyres ∠		
	Garrett Moore 1 qr		070000	025000		0.000		
	Walter fitz Thomas Kelly		064000	020000	025000	Coll Garrett Moore ∠		
	1 Cartron S			075000				
	Walter fitz Thomas Kelly	Rowghan als Rohane 1 Quar		057000	057000	John Eyres ≄	**	
	Hugh O Dellaghane 1 of a			028000	028000	Erasmus Spillman 4		
				085000				
	Walter fitz Thomas Kelly	Lisdavilly 1 Quar		029000	022000	John Eyres ≠		
	Hugh o Dellaghane }			009000	044000	Erasmus Spillman 4		
	Idem Quarter			028000				
				066000				
	Walter fitz Thomas Kelly r Car ½ Car	Cappagh r Quartr	A STATE OF THE PARTY OF THE PAR	058000]			P: 47
	William Mc Teige Mc Mlagh- lin Kelly 1 Car		006000	036000	185000	John Eyres ≠		
	Manny M° Connor Kelly	Nº 8½	004000	030000	028000	Take Brook		
	William Me Teige Me William O Kelly ½ and ⅓ of a Cartron	No 8½	005000 012000 055000	031000 028000 190000	037000	John Eyres L		
				495000				

f	Proprietors Names Anno: 1641	Denominations	Number of Acres unpro- fitable	Numbr. of Acres pro- fittable	No. of profittable Acres disposed of on ye Acts	To whom see disposed wth their Title whether by Decree, Certificate or Patent, References to ye Record thereof	No. of ye Book or Roll & of ye Page or Skin	No. of ye pfittable Acres remaining undisposed
1	Bip. of Clonfert 1 Quart (viz)	Killine 1 Quarter	010000	049000	049000			
	ı Quarter	Rath als Rah I Quart		060000	060000			
	ı Quarter	Corragh als Carrough 1 Qur	002000	123000	123000			
	ı Quarter	Ballyhugh i Quart ^r		058000	058000	B of Clonfert 5 qrs		
	ı Quarter	Claggernigh 1 Quart [*]		085000	085000			
	½ Quarter	Gortnaskemore ½ Qur	010000	034000	034000			
	½ Quarter	Clonesmucke ½ Quartr	006000	044000	044000			3
	Donnogh Me Brassell O Maddin I Quarter and 3	Lissemore 2 Quartrs	119000	140000]			
	of a Cartron John Donnellan Esq ^e 3 Car. ¹ / ₃ of a Car		076000	101000	313000	Earles of Corke and Arran 4		
	$\begin{array}{c} \text{John Oge M}^{\text{o}} \text{ Shane Kittagh} \\ \text{O Maddin } \frac{1}{2} \text{ quarter} \end{array} \bigg\}$		050000	062000		*		
				305000				
	Earle of Clanrickard	Kinaghane 2 Qurs & ½ Qur	017000	192000	1920,.00	Earle of Clanricard 2 Quar & 1/2 qe Wo		
	John Mc Rory Mc Connr o Horan i Car & Car	Feenagh I Quarter		048,.000]			
	Ambrose Meol O Maddin r Car & 3 Car			038000	} 116000	Sr ffran. Gore 4		
	Thomas Pelly I Car			030,.000				
	Ambrose O Maddin 1 Quarter	Caggalla 1 Quarter	323000	061000	061000			
	Bishp of Clonfert ½ Quarter	Bracklone ½ a Qur fee farme	073000	124000	124000	John Eyres Z		
		Killoran I Quarter fee farme	027000	083000	5 041200	John Eyres &		
	}				041200	B of Clonfert		
		Clonekea r Cartron	002000	018000	018000	John Eyres 4		
	Ambrose Meol O Maddin I Quarter	Kincheally als Connakillie i Quartr Bog common	019000	068000	082000	John Eyres ∠		
1				082,.0,.00				
	Ambrose Meol O Maddin 3 } Car Terence Coghlan 1 Car	Killeheragh I Qur		031000 003000 008000	041000	Joyn Eyres ∠		
	Terence Coghlan 1 Car		007000	008000	041000	Joyn Eyres Z		

No, of Refer- ence in ye Alpha- bett	Proprietors Names Anno: 1641	Denominations	Number of Acres unpro- fitable	Numbr. of Acres pro- nitable	No. of profittable Acres disposed of on ye Acts	To whom see disposed wth their Title whether by Decree, Certificate or Patent, References to ye Record thereof	No. of ye Book or Roll & of ye Page or Skin	No. of ye pfittable Acres remaining undisposed
	Terence Coghlan I qr	Killatenagh r Qur	071000	069000	} 048000	John Eyres Plus	÷	
	John O Maddin Esqe & of a	Clonekeavan ı Qur	003000	031000	7			*
	Qur Hugh ô Dellaghane ‡ of a		001000	006000	048000	Garrett Moore ≠		
	Cartron John Laurance Esq* 1 Qu* of a Car		007000	048000	042000	Erasmus Spillman ∠		
	of a Car j			085000	J			
	John O Maddin Esqe ½ a {	Tiryhane ½ a Qu ^r Fierraghmore }		073000	073000	Erasmus Spillman 4		p. 49
	Earle of Clanrickard I Quarter	Oghellbegg I Qur	198000	171000	171000	Earle Clanrickard r qr Wo		
	Hugh o Dellaghane i Quar	Killeunye 1 Qur	016000	081000	098000	Teige Daley ≠		John Eyres ⊗
	John Laurence Esqe } of a		003000	017000	}	John Eyres ≠		John Lyres &
	Quar }			098000	024200	John Byres 4.		
	Hugh ô Dollaghane ½ a	Ballycouse I Qu'	078000	036000	1			
	Quarter Mlaughlin O Maddin ½ a		078000	035000	071000	Teige Daley #		John Eyres ⊗
	Quarter 5			071000	020000	John Eyres #	-	
	John Laurence Esqº 2 { Quarters	Ballymore and Morta 2 Quartrs whereof 1 Quarter is Crowne	470000	474000	\\ \ \ \ \ \ \ \ \ \ \ \ \ \ \ \ \ \ \	Sr Thomas Newcomen ≠		
	John Laurence 2 Qu ^{rs}	Land J Oghillmore 2 Qu ^{rs}	123000	239000	239000 116000 123000	John Lawrence 239 ♯ John Eyres ♯ Coll Garrett Moore ∠		
	Hugh o Dellaghane ½ Cartron	Gortecharda ½ Cartron		011000	011000	Teige Daley # John Eyres #		
	Hugh o Dellaghan {	Gortlinye a parcell by it Self in noe Quar		007000	007000	John Eyres ≄		
	Donnogh Mc Brassell O Maddin 1 Quartr	Killtalastye 3 of a Quarter		059000	059000	John Eyres 4		
	Hugh o Deliaghane i of a Quarter			077000	018.,0,,00	John-Eyres as p ^{te} of Killenelly & Brodella #		
	Hugh o Dellaghane 3 Cart-	Carrowkeanagh 1 Qur being of ye)			2	John France 4		p. 50
	rons 1 of a Car	Parish of Donanoghta & Measured in this Parish		057000	032000	John Eyres ≠ Sr James Cuffe ∠		F1.17
	John Laurence Esqe & of	, , , , , , , , , , , , , , , , , , , ,		010000	035000	James Cune -		
	a Car			067000	033300	Teige Daley #		
	Walter fitz Thomas Kelly I Cartron	Lissgarra i Quarter being of ye Parish of Donanaughta & Measured in this Parish		015000	003000	John Eyres≠		
	Hugh o Dallaghane r Car			017000	014000	John Eyres 4		
	Garrett Moore fitz John 1			018000	018,.0,.00	Coll Garrett Moore		
	Car ½ Car }			050000	J			
					1			

Co. Galway: Clonfert Parish: Longford Barony

d ·	Proprietors Names Anno: 1641	Denominations	Number of Acres unpro- ffitable	Numbr. of Acres pro- fittable	No. of profittable Acres disposed of on ye Acts	To whom see disposed wth their Title whether by Decree, Certificate or Patent, References to ye Record thereof	No. of ye Book or Roll & of ye Page or Skin	No, of ye puttable Acres remaining undisposed
1	Dunagh M ^c Brassell O Maddin	A parcell called Gort M° Walter Measured by it self & in noe Quarter & adjoyning to Lissmore		005000	005000	Sr James Cuffe 4		
	John Me Gilladuffe O Maddin { \frac{1}{2} \text{ Car} Ambrose Moyle O Maddin } \frac{1}{2} \text{ Car}	Killaburesh ½ Quar ^r	013000	013000	052000	Coll Garrett Moore ∠ Garrett Moore ≰		
	Terence Coghlan ½ Car		013000	013000				

Walter fitz Thomas Kelly 1 Quar 1 Car ½ Cartron Edmund Kelly fitz Thom 1 Cartron ½ Cartron Laughlin mc Donnell o Maddin ½ Car Teige Mc ffarigh o Kelly ½ Cartron	Ballymuna als Ballymannagh Gortglasse Cleigh & Gort- gaune 2 Quarters	356000	421000	222000 131000 0680,.00	John Eyres ≠ John Eyres ≠	p. 51
Walter Mc Thom. Kelly 1 Cartron William Teige Mc Mlaghlin o Kelly 2 Car. ½ Car Conner Oge Mc Manny o Kelly 1 Car ½ John O Maddin Esqc 1 Car and ½ Cartron William Mc Teige Mc William O Kelly 1 Car ½ Cartron	Ballymore 2 Quar	010000 255000 153000 153000	066000 023000 165000 099000	063000 003000 462000	John Eyres ♯ Sr James Cuffe ∠ John Eyres ∠ Plus	
John Donnellan Esq ^e i Car and ½ Car John Laurence Esq ^e ½ Cartron William M ^c Teige M ^c Mlaughlin O Kelly i Car William M ^c Teige M ^c William o Kelly i Car	Tirrowane als Trohane i Qu ^r containing containing	033000 013000 010000 013000 021000 021000 021000	033000 002000 011000 002000 022000 002000	096,.000	John Eyres 4	
Walter fitz Thomas Kelly I Quar. I Car John Me Dermod O Kelly Cartrons	Carraghynan als Cleatragh Michile 2 Quarters	080000	096000 171000 070000 241000	151000	John Eyres ∠	

No. of Refer- ence in ye Alpha- bett	Proprietors Names Anno: 1641	Denominations	Number of Acres unpro- ffitable	Numbr. of Acres pro- fittable	No. of profittable Acres disposed of on ye Acts	To whom soe disposed wth their Title whether by Decree, Certificate or Patent, References to ye Record thereof	No. of ye Book or Roll & of ye Page or Skin	No. of ye pfittable Acres remaining undisposed
	Walter fitz Thomas Kelly	Rathcasse als Barnaboy I Quar	007000	054000	\ \ \ \ \ \ \ \ \ \ \ \ \ \ \ \ \ \ \	John Eyres ∠ Loughlin Donnellan 4	£ -	p. 52
	Idem 3 Car ½ Car	Derry als Killogantawe I Quarter		125000	107000 043000 150000	John Eyres # John Eyres # Loughlin Donnellan #		*
	Walter fitz Thomas Kelly	Coolebegg 1 Quarter		078000	{ 059000 019000	John Eyres # John Eyres #		
	Walter fitz Thomas Kelly	Cornimickie alias Cornemuckelly & Shraghoge als Shanray I Quarter		108000		-		
	William Mc Teige O Kelly			041000				
	John O Madden Esq			- 0260,.00	069000	Peeter Power #		
	Owthny als Owny Mc Hugh O Maddin 1/10 of a Quarter			011000	212000	John Eyres ∠		
	Conner M° Hugh O Maddin			0130,.00				
	Conner Oge Mc Manny O Kelly 1 of a Car			013000				

Co. Galway: Doonanoughta Parish: Longford Barony

John O Maddin Esq ^e ² Quarters	Lissmanoddy alias Corballybegg & Carrowinlan alias Carrowin-munye 2 Quarters	099000	112000	112000	Erasmus Spillman ∠ Earle Clanrickard 2 qrs W	p 53
John Laurence Esq ^e 2 { Quarters	Levalle als Lissevally & Glan- durke 2 Quarters	026000	035000	\ \ \ \ \ \ \ \ \ \ \ \ \ \ \ \ \ \ \	Sr ffran Gore ∠ Coll Garrett Moore ∠	
John Maddin Esq ^e 1 Car {	Ballynebod alias Ballynemodagh	014000	069000	069000	John Eyres ∠	
Donnogh Mc Brassell O Maddin 1/9 of a Quar	Doonecunaram als Doone M° }		052000			
Hugh O Dellaghane Esqe			021000			
Teige Mc Duny Mc Hugh			020000	079000	John Eyres 4	
Richard Mc Donnoghboy O Maddin 1 of a Quarter			020,,0,.00	042000	Denniss Madden 4	
John Duffe Mc Rory O\ Maddin 1/18 of a Qur			008000			**************************************
,			121000			
				2 1		

Co. Galway: Doonanoughta Parish: Longford Barony

fer- nce ye pha- ett	Proprietors Names Anno: 1641	Denominations	Number of Acres unpro- flitable	Numbr. of Acres pro- fittable	No. of profittable Acres disposed of on ye Acts	To whom see disposed wth their Title whether by Decree, Certificate or Patent, References to ye Record thereof	No. of ye Book or Roll & of ye Page or Skin	No. of ye pfittable Acres remaining undisposed
	Richard Bourke fitz William Esq ^e 2 Qu ^{rs}	Lissdoane 3 Quartrs	008000	090000	090000	Earle Clanrickard ≠ 2 qrs W°		
	Hugh o Dellaghane Esqe 3 acres called Gortlyne 1 Quart	4	004000	045000	045000	John Eyres 4		
				135000	IJ			
	Earle of Clanrickard 1 Cuarter Thomas Pelly 1 Car	Lissfenno als Lissfinny i Quar	10000	048000		Acres Sett of on ye next Side		
	John Mc Rory Mc Connor		003000	018000				
	Hugh o Dellaghane 1 Car		003000	014000	048000	Earle Clanrickard ½ qr Wo		p.
	Daniell Mc Shaneboy Of Horan 1/16 of a Car J Daniell Oge McKnavin 1/16)		001000	002000	048000	John Eyres Esqe ∠		
	of a Car }		501	0960,.00				
	Garrett Moore 1 Quar	Camgort 1 Quarter		011000	{ 011000 011000	Sr ffran. Gore ∠ Coll Garrett Moore ∠		
	Hugh o Dellaghane 1 Quar	Corballymore i Quar	007000	039000	039000	Erasmus Spillman ∠ John Eyres ∠		
	Hugh o Dellaghane 1 Quarter	Carrowgare als Carrowgare sic 1	002000	057000	057000	John Eyres ∠		
	Donnogh Mc Brassell O\ Maddin \(\frac{1}{3} \) qu^\tau^2/9 of a Quar \(\frac{1}{3} \)	Killenno als Killmigha Bodella & Killdalaffy 2 Quarters		058000	140000	John Eyres ≠		
	John Donnellan Esqe 3 Quar	= Equeconst		049000	107000	John Eyres ∠		
	Hugh Dellaghane r Quar.			140000				
		30		247000				
	John Donnellan Esq ^e 1	Gortnekelly 1 Quar		124000	124000	Earle Clanrickard 1 qr W° ≠		
	Hugh Dellaghane 1 Quar	Cloghbrack and Brodell one Quar		0630,.00	063000	John Eyres ∠		
	Brassell O Maddin Mc Hugh			023000	023000	3-2-4		

Co. Galway : Killtormore Parish : Longford Barony

Nicholas Hanyn Me Jo Me Thomas ½ Quar Cartron		081000	104000		1, , , , , , , , , , , , , , , , , , ,	P. 55
John O Maddin Esqe 1	Car	032000	041000	031000 027000 108000	Earle of Clanrickard ½ Qu [*] ffergus Madden ‡ John Donnell et als ‡	
Rory Mc ffarigh Mc Sh O Maddin 1 Car	ane }	016000	021000	031000	Bryan Me Shane Kelly # Edward Lord Bip' of Clonfert L	
1	· ·					

197

Co. Galway : Killtormore Parish : Longford Barony

No. of Reference in ye Alpha- bett	Proprietors Names Anno: 1641	Denominations	Number of Acres unpro- ffitable	Numbr. of Acres pro- fittable	No. of profittable Acres disposed of on ye Acts	To whom soe disposed wth their Title whether by Decree, Certificate or Patent, References to ye Record thereof	No. of ye Book or Roll & of ye Page or Skin	No. of ye pfittable Acres remaining undisposed
	John O Maddin Esq* ½} Quarter	Clonfehen ½ a Quar. als Clonfagh	006000	078000	} 078000	John Madden #		
	Idem 1 Cartron	Gortrehane I Cartron	012000	081000	\[\begin{pmatrix} 015000 \\ 066000 \\ 028000 \end{pmatrix} \]	John Donnell et als ≄ Ambrose Madden ≠ John Eyres ∠		*
	Idem 1 Cartron	Attegey I Cartron		068000	\[\begin{cases} 051000 \\ 003000 \\ 014000 \end{cases}	John Madden ‡ Peeter Pelly ‡ Ambrose Madden ‡		
	Rory M ^c Dungin O Larkan	Gangin als Dangin 1 Quarter		076000]			
	Bryan Mo Daniell O Maddin			026000				
	Rory Corragh M° Mlaghlin Oge Maddin & of a Car		-	013000	034000	Earle Clanrickard ≠ W° Earles of Corke and Arran ∠		
	Ambrose M° Teige M° Ambrose O Maddin I Cartron			038000				
	Nicholas Hanyn M° John	Cloonfeagh alias Cloonefehin 1 2 3	005000	077000	07700	Edward Lord Bipp of Clonfert ∠		
	John Laurence 1 Quar 1 Cartron 3 of a Cartron	Lissreaghane 2 Qu ^{rs}	014000	025000 143000 046000		Acres Sett of on ye next Side		
	Nicholas Hanyn i Car			132000				p. 56
	Rory Mo Duggin O Lorkan			133000	041000	Earle Clanrickard 1 Car W° John Lawrence \$\pm\$		
	Brassell Roe M° Shane O Maddin 3 of a Car			492000	446000 046000 392000	John Shea ‡ Coll Garrett Moore ∠		
	Colagh M° Mlaghlin O Maddin ½ Quar	Teagh 1 Quar	066000	066000				*
	Rory Mc Molrony O Larkan			045000	044000	Nicholas Callenan # Tirlagh Sheile #		
	Walter Laurence fitz John			006000				
	1 Carron)			117000				
	Roger O Larkan ı Qu ^r	Craughill one Quarter		362000	362000	Dominick Roch #		=
	John M° John Hannyn 1 }	Garrymore ½ a Quar	002000	044000	073000	Tirlagh Sheile ≠		
	Hugh Carragh Mc Donnell Mc Shane O Maddin 1 Car		002000	045000	039000	Murtagh Hanyn ≠		
				089000	-)		*	
	Nich Hannyn ½ Qur	Mote ½ of a Quar	002000	068000	068000	John Madden et als ≠		

Co. Galway: Killtormore Parish: Longford Barony

f	Proprietors Names Anno: 1641	Denominations	Number of Acres unpro- ffitable	Numbr. of Acres pro- fittable	No. of profittable Acres disposed of on ye Acts	To whom soe disposed wth their Title whether by Decree, Certificate or Patent, References to ye Record thereof	No. of ye Book or Roll & of ye Page or Skin	No. of ye plittable Acres remaining undisposed	
1	Walter Laurence 1 Cartron	Cloonenianyne alias Clonnenyne	010000	019000	7				
1	Nicho Hannyn fitz John 1		001000	019000	073000	Earle Clanrickard 2 Car Wº			
	Cahell O Maddin ½ Quar }		074000	059000	073000	John Eyres ≠			
	Walter fitz Thomas Kelly			019000					
				146000					
	Walter Laurence 1 Quarter {	Lissdoogane als Lissgillanane called Skeaghnagoccha r Qur		154000	154000	Dominick Roch #			p.
	Idem 1 Quar & ½ Car and ½ of a Car	Lissdoogane als Lissgannygeagh als Skehaghneky 2 Quar	080,.0,.00	139000	7				
-	John O Maddin Esqe 3 Car & 1 of a Car		015,.000	023000					
	Edmund Roe Mc Edmund		003000	006000	077000	Earle Clanrickard ≠ W°			
1	Walter fitz Thomas Kelly I Car 1/3 of Car being Crowne Land		024000	038000	159000	Dominick Roch #			
	Rory Me Duggin O Larkan	in Duggin als Skeaghnagechye	15000	030000					
				236000					
	Cohagh M° Laughlin O }	Drumnegleine 1 Qu ^p	132000	102,.000	102,.0,.00	Nicholas Callenon ≠			
	Idem 1 Quar	Skeaghcurr I Quar		064000	064000	Nicholas Callenon ≠			
1	John Brian fitz Christopher }	Newtowne als Ballynooe & Dor- rine I Quar	013000	077000)				
1	Idem 1 Car & half	*	036000	038000					
-	Nich o Hannyn fitz John Me Donnogh 3 Car		018000	0180,.00					
	Edmund Me Shane O Mull- vihill { Car		006000	006.,0,.00	077000	Richard Bourke #			
	John Me Donnell o Mull- vihill & Car		006000	006000					
	Donnogh Me William of		906,.000	006000					
	Mullvihill 4 Car }			151000					
	Hugh Carragh Me Don ¹¹ Me Shane O Maddin 1 Cartron	Gornagillagh alias Correnegillagh 1 Car		045000	045000	Dominick Roch #			1
	Idem ½ Cartron	Bellturrick alias Belaturrick 1		028000	13				
	John Donnellan Esq ^e 1	Cartron f		028000	056000	Dominick Roch #			
	Cartron 5			056000					

Co. Galway: Killtormore Parish Longford Barony

No. of Refer- ence in ye Alpha- bett	Proprietors Names Anno: 1641	Denominations	Number of Acres unpro- thtable	Numbr. of Acres pro- fittable	No. of profittable Acres disposed of on ye Acts	To whom soe disposed wth their Title whether by Decree, Certificate or Patent, References to ye Record thereof	No. of ye Book or Roll & of ye Page or Skin	No. of 'ye pfittable Acres remaining undisposed
	Donnogh Me Shane Me Donnogh O Maddin ½ a Quarter	Lisnanynye als Culline ½ a Quarter	012000	075,.0,.00	\begin{cases} 0.55000 \\ 0.06000 \\ 0.69000	John Lawrence ≠ Richard Bourke ≠ Nicholas Ayleward ≠		

Co. Galway: Lusmagh Parish: Longford Barony 1

Donnogh M ^c Brassell O }	Ballinashragh 1 Quar 2	274000	117000				
Idem	Newtowne 2/9	013000	016000				
Dorroghane M ^e Edmond M ^e Cooge and ½ of ¾ of y ^e Island called Inishmahen in y ^e River of Brosnagh claimed by y ^e Said Dor- roghane as peell of New- towne	5/9 of ye Quar. of Newtowne	035000	041000				
Owen Oge M° Oge O Maddin	2/9 of ye Said Quartr	012.,0,.00	016000				
2/9 01 a Quai)			073000				
Donnogh Me Brassill O	1 of Corkrevine Quar.2	032000	046000				p. 59
Owen Oge O Maddin predict	1 of the Said Quarter	031000	046,.0,.00				
Dorohan Me Cooge predict	of ye Said Quartr	032000	045000				
			137000				
Donnogh Mc Brassill predict {	1 of the Quar of Ballylyne als Ballyleary 2	002000	026000				
Owen Oge Mc Owen O	½ of the Said Quartr	003000	026000				
Madden predict	1 of the Said Quar	0020,.00	026000				
			078000				
Garrett Moore fitz John {	of Carrowclogh als Coorclogh 1	002000	019000				
John Donolane Esq	the Said Quarter	002000 I000	019000	066000	Coll Garrett Moore ∠		
Anthony Mc Edmund O Horan	1 of yo Said Quar	004000	040000	}			
Owen Oge O Maddin	₹ of y° Said Quarter	003000	040000	1		-	
			121000				
Teige M° Donnogh M° }	Gortsalle als Gortvally in Mock- nehany i Quar 2	3250.,00	131000	119000	Earles of Corke and Arran 4		
Donogh Me Brassill predict	Fedan 1 Quar 2	117000	019000				

¹ Headfort book has caption: Lushmagh Parish surveyed and likewise returned in the Kings Countie and charged there.

² See MS book of survey and distribution for Kings Co., pp. 40-1. Headfort book for Galway shows Corkrevine disposed to Garret Moore.

Co. Galway : Lusmagh Parish : Longford Barony

	Proprietors Names Anno: 1641	Denominations	Number of Acres unpro- fitable	Numbr. of Acres pro- fittable	No. of profittable Acres disposed of on ye Acts	To whom soe disposed wth their Title whether by Decree, Certificate or Patent, References to ye Record thereof	No. of ye Book or Roll & of ye Page or Skin	No, of ye pfittable Acres remaining undisposed
	Earle of Clanrickard John Lawrence Esq ^e	of Macknahane Qu ^{r1}	044000	016000	016000	Coll Garrett Moore ∠ Earle Clanrickard ⅓ qr W		
		1-6-000	044000	016000		Earle Clanrickard & qr Wo		
	John Donolane Esqe	1	003000	007000	}			
				049000				
	Garrett Moore Esq ^e	Glaster two Quares	546000	371000	371000	Coll Garrett Moore L		1
270.	Idem $\left\{ \right.$	Ballym ^c chowlane 3 Quarters ½ Quar ½ Quar belonging to ye Said Garrett	023000	095000		±		
Mari	Florence Callanan M°	½ Quar ¾ Qur of ye Sa 3 Qurs	032000	132000				
	Thomas Pilley	ı Car. ½ of ye Said 3 Qurs	011000	043000				
· On	Edmund Mc Connor Mc }	I Car ½ Car of y° Said Ballymac-	011000	042,.0,.00				
	Ambrose Muell Me Rory	I Car of Ballymccowlohane	006000	027000				
1	O Maddin }	3		339000				
1	Garrett Moore predict	Cloghanbeg ½ Quar	006000	047000				
1	Idem	Carrocoore ½ Quar	0660.,00	029000				
1	Idem	Liscarrow ½ Quar	W	031000				
1	Idem	Clanduffe als Glanduffe r Quarter	031000	056000			7	
1	Idem	Cloughan 1 Quar		057000				
	Idem	Gortskeagh i Quar		033000	033000	Coll Garrett Moore ∠		
	Idem	Gorteniskin i Quar		050000	} 045216	Coll Garrett Moore ∠		
	Idem	Gortinecannagh 1 Qur		047000	044000	Coll Garrett Moore 4		
	Donnogh M° Brassill O Maddin predict	Leough als Leaugh 1 Quar 2/9 whereof belongs to the Said	010000	0160,.00				
	Owen Oge O Maddin prd Doroghan Mc Cooge prd	Donnogh J 7/18 of ye Said Qur of Leough 7/18 of ye Quar of Leough	023000	039000				
-		*		094000				
	Donnogh Me Brassill Ol Mindin Maddin predict	🖁 of Cappaghlevan qr	1040,.00	085000	028000	Coll Garrett Moore ∠		
1	John Oge Mc Shane Mc	1/3 of the Said Quar	052000	042000	}			
	Ferriagh O Maddin			127000				
	Donogh M° Brassill O	² / ₃ of ½ Quar of Clonohenoge	024000	110000	1			
	John Oge Mc Shane Mc Ferriagh O Maddin	1 of ye Said 1 qr of Clonohenoge	011000	053000				
	J. C. Lanconii			165000	1			

¹ See MS book of survey and distribution for King's Co., pp.40-1.

Co. Galway : Lusmagh Parish : Longford Barony

No. of Refer- ence in ye Alpha- bett	Proprietors Names Anno: 1641	Denominations	Number of Acres unpro- fitable	Numbr. of Acres pro- fittable	No. of profittable Acres disposed of on ye Acts	To whom soe disposed wth their Title whether by Decree, Certificate or Patent, References to ye Record thereof	No. of ye Book or Roll & of ye Page or Skin	No. of ye pfittable Acres remaining undisposed
	Maddin predict	\$\frac{1}{3}\$ of ye \frac{1}{2} qur of Carrocoore \$\frac{1}{3}\$ of \$\frac{1}{2}\$ qr of ye Said Carrocoore \$\frac{1}{3}\$ of \$\frac{1}{2}\$ Quar	010000 010000 014000	002000	022000	Earle Clanrickard 1 qr Wo		

Co. Galway: Tynagh Parish: Longford Barony

Thomas Mc Redmund Mc Ulicke Burke	Pehbrekane and Ballyvallen I Quar		205000	223000	Earle Clanrickard 2 qrs Wo Earle West Meath		p. 62
1			233000				
Thom Burke predict	½ q [†] Gortnegass alias Gortne- gallagh		045000	} 045000	Earle Clanrickard 1 q Wo		
Teige Mc Owen O Rorick in right of his wife	One Car Gortnemanagh		025000	025000	Edmund Herne ≠		
			030000	005000	Plus		
Brassill M° Farriah Kittagh { O Maddin	Touretullagh alias Towrerallagh		055000 7000 4000	0200,.00 0460,.00 0200.00	Earle West Meath # Earle Clanrickard # W Dominick Roch #		
			066000	J			
Brassill Mc Farriagh	Gortentobber 1 Car		022,.000	022000	Dominick Roch ≠		
Brassill Me Farriagh O Maddin	Boholaskea i quar		177000	177000	Thomas Newgent #		
Earle of Clanrickard	Garrane Gortnorollis als Cloon- praske i qur 3 Cartrons		256000	256.,000	Earle Clanrickard 1 qr & 3 Car W°		
Idem	Lisduffe Rathconner and Gortnera als Knockanhy 3 quar	118000	248000	248000	Earle Clanrickard 3 qrs Wo		
Nicho Hanyne fitz John Ross Mc Turlogh Mc Ross o Ferila Dermot o Ferila called	Carrowerra Skehanagh & Raghine 2 quars and half	118000	208000 006000 006000	070000 177000 016000 208000 002000	ffra. Browne 4 ffran. Davock 4 Edmund Herne 4 Earle Clanrickard 2 qrs & ½ Wo Plus		
Rohine Farrell 5			226000				
Earle of Clanrickard	Cappaghkelly ½ qur		055000	062,.0,.00	Earle Clanrickard ½ qr Wº		p. 63
			062000				
Idem Thom Bourke of Pallis Esqe Brassill Me Owen O Maddin	Clonecosha i Car of i q ^r ½ q ^r of Clonecosha q ^r r Car of Clonecosha	031000 061000 31000	051000 056000 19000 029000	085000	Earle Clanrickard 1 Car W° Edmund Herne ‡ Earle West Meath ‡	A.	1
		3,,,,,,,,	133 . 0 00 1	1	250.10		

¹ Total in Headfort book of survey & distribution is 114..o..oo.

Co. Galway : Tynagh Parish : Longford Barony

of c- e a-	Proprietors Names Anno: 1641	Denominations	Number of Acres unpro- fitable	Numbr. of Acres pro- fittable	No. of profittable Acres disposed of on ye Acts	To whom soe disposed wth their Title whether by Decree, Certificate or Patent, References to ye Record thereof	No. of ye Book or Roll & of ye Page or Skin	No. of ye pfittable Acres remaining undisposed
	Thom. Bourke Predict Thom M° Jonack M° Thom Burke Danli O Mullvihill	One qr 3 Car of Knockanquin & Cloongark 2 quarters } \frac{1}{2} Cartron called Gortawly \frac{1}{2} Cartron		170000 013000 004000 013000	206000	Thomas Newgent #		
	Earle of Clanrickard John Lawrence Esqe Donogh Mc Shaen Mc Don- nogh O Maddin	½ Car of Cahir als Caigher i Car in Cahir & Cloonconabeg ½ Cartron in Cahir		026000 027000 027000	027000	Earle Clanrickard 🖁 Car W° Edmund Herne 🗲 Earle West Meath ⊄		
	John Mc Thom. Bourke Ulick Mannagh Bourke Niche Hanyne Mc John Jung Donnogh Mc Cohugh Mc Melaghlin O Maddin John Blake	Clonepreisk & Gortenery 2 Quar being of ye Parish of Dunery & measured in this Parish 1 Cartron 1 Cartron 2 Quarter 3 of a Cartron 1 of a Cartron		022000 021000 048000 014000	048000	Peeter Pelly \$\pm\$ Bryan Madden \$\pm\$ John Wall \$\pm\$ Earle Clanrickard W \$\frac{1}{2}\$ q		

Co. Galway: Killymor Parish: Longford Barony

Edmund Bourke Esqe John Laurance Esqe Dan ¹¹ O Maddin of Derrene- hewny John Me Dan ¹¹ Me Rory O Trassy	½ Cartron of Inga quar ½ quartr. of ye quar aforesaid ½ Cartron of ye qur aforesaid	003000 009000 003000	024000 092000 024000 046000	029000	ffergus Madden ‡ Sr ffran. Gore∠	p. 64
Dan ¹¹ M° Shane O Maddin of Derryhewny	Ballynahiskeragh 4 Quars (viz.) † quar. in ye 4 quarters of Ballynehiskeragh † of Car in Annagh of ye Said 4 Quarters † qr in Carroghbay of ye Said 4 Qrs of Ballynahiskeragh † qr in Annagh of ye Said 4 Quars † quaris in ye Said 4 Quars † quar in Ballynahiskeragh † qr in Pollnehensie of the said 4 quars † car in Liscarr of the Said 4 quars † Car in Killyne of the Said 4 quarrs † Car in Culline of the Said 4 quarters † Car ‡ Car in Killyne in ye Said 4 quarters	05000 016000 018000 004000 5000	100000 056000 129000 060000 100000 101000 140000 044000 059000	107000 040000 041000 129000 100000 101000 181000 019000 140000 030000 030000 059000 069000 032000	John Eagan ‡ Earle Clanrickard ‡° Edm ⁴ Mullone ‡ John Eagan ‡ Earle Clanrickard ½ q ^r W° Earle Clanrickard ½ q ^r W Earle Clanrickard ⅓ q ^r Donnogh Kennedy ‡ Rich ⁴ Martin ‡ Earle Clanrickard ½ q ^r W° James ffitz W m Power ‡ Earle Clanrickard ⅔ Car W° Sr ffran. Gore ∠ ffergus Madden ‡ Nicholas Ayleward ‡ Earle West Meath ‡	

¹ Same total in Headfort book of survey and distribution.

Co. Galway: Killymor Parish: Longford Barony

		and the second			Turish . Hongror			
No. of Refer- ence in ye Alpha- bett	Proprietors Names Anno: 1641	Denominations	Number of Acres unpro- fitable	Numbr. of Acres pro- fittable	No. of profittable Acres disposed of on ye Acts	To whom see disposed wth their Title whether by Decree, Certificate or Patent, References to ve Record thereof	No. of ye Book or Roll & of ye Page or Skin	No. of ye p6ttable Acres remaining undisposed
	Mleaghlin O Maddin of Clare Esq ^r Nichô Hanyne M ^c John M ^c Donnogh	Derrush als Derrow one Cartron and half	006000	174000	011000 040000 004000 049000 136000	ffergus Madden ‡ Donnogh Kennedy ‡ Rich ⁴ Martin ‡ Sr ffran. Gore∠ John Eyres∠		p. 55
	John Maddin Mc Ambrose }	Lisheniska al Cloonconry 2 quar ^{rs}		457000	457000	Donnogh Kennedy #		
	John Maddin p^{rd}	Magherie als Maherymore ½ quar	048000	120000	\ \ \ \ \ \ \ \ \ \ \ \ \ \ \ \ \ \ \	ffergus Madden ‡ Sr ffran. Gore ∠		
	John O Maddin pred	Killiane ½ quar	043.,0.,00	119000	119000	ffergus Madden #		
	Nich ^o Hanyne <i>pred</i> Rory M ^o Farriagh O Maddin	Clownrolish alias Clounish ½ quar ½ Car. of ye Said Clownrolish ½ Car of ye Said Clownrolish	06000	048000	096000	John Eyres Esqe∠		
		=		096000	-[]			
	John Lawrance Esq ^e	1 Quar 1 Car. 1 Car of Garryduffe	049,,0,.00	260,.000	260000	ffergus Madden #		
	John Lawrance Esq ^e	Maherinliskin als Magherinshine		II2000	112000	ffergus Madden 4		
	John Lawrance Esq ^e	Corrogha als Corrogh 3 quar	026,.0,.00	066000	066000	Sr ffran. Gore∠		
		3 Qur of ye Said Corrogha Mota one quar		113000	113000	Earle Clanrickard ≠ W°		
	Clanrickard	Lismehen als Lisduffe one quart		105000	105000	Earle Clanrickard I qr Wo		
	Earle of Clanrickard	Bollaghaghell 3 Car this is measured in ye 4 quarrs of				Earle Clanrickard 3 Car Wo		
	Idem	Ballyneskragh J Magherenlishen ½ Car		0280,.00	028000	Earle Clanrickard ½ Car W°		
	Richd ffitz Wm ffitz Robt Moston	Magherenlishen ½ Car		028000	028000	ffergus Madden ‡		
	Clanrickard	Raghmore 1 Quar	057000	175000	175000	Earle Clanrickard 1 qr W°		2000
	Idem Nich Hanyne	T Car called Ballagh		120,.0,.00	120000	Earle Clanrickard 3 Car Wo		p, 66
		1 Car caned Danagn		172000	052000	Ogan ô Hogan ≰		
	Clanrickard & Thom. Burke fitz John of Pallice	Killymor and Bollybegg		284.,000	246000 019000 019000	Earle Clanrickard ½ qe W° Edmund Herne ‡ Plus		
	Clanrickard	I Car called ye Mill and ye Cartron of Monynamyna		013000	013000	Earle Clanrickard r Car Wº		
	John Me Gilleduffe Me S Richard O Maddin	Ahaneduffemore in ye quar. of Shragh		102000	102.,0,,00	Edmund Herne #		
	Jonack Me Thom. Duffe	Inishdalligne als Inishdilligny 1	141000	149000	{ I42000 007000	Edmund Herne # Donnogh Kennedy #		
	Clanrickard	Ahaneduffbegg als Shaneduffe		033000	033000	Earle Clanrickard r Car Wº		
	Dermot Mc Owny Mc Dermot Nicho Hanyne Mc John predict	Colebane I Car of Shragh Garrynesallagh als Garrinsallagh I Car & 3 Car	019000	059000	\[\begin{pmatrix} 039000 \\ 020000 \\ 052000 \end{pmatrix}	Edmund Herne ≠ Thomas Newgent ≠ Edmund Herne ≠		
	Clanrickard			052000	\[\begin{pmatrix} 052000 \\ 052000 \\ 089000 \end{pmatrix} \]	Earle Clanrickard 3 Car & ½ W° Edmund Herne \$\neq\$ Loughlin Donnellan \$4\$		

Co. Galway : Killymor Parish : Longford Barony

	tors Names b: 1641	Denominations :	Number of Acres unpro- fitable	Numbr. of Acres pro- fittable	No. of profittable Acres disposed of on ye Acts	To whom soe disposed wth their Title whether by Decree, Certificate or Patent, References to ye Record thereof	No. of ye Book or Roll & of ye Page or Skin	No, of ye pfittable Acres remaining undisposed
John Lawra Donogh Mc	C	oncanabegg als Gortiwellin I		007000	028000	Edmund Herne ≠		
Richard Mo	ton fitz W m ½ C	Cartron of ye Same		013000	028000	Earle Clanrickard ≠		

Exp. W.H. Clk. in ye Qt. Rts.

Leitrim ½ Barony containing the parishes of

TEENAGH (TYNAGH) 1			206
DONEREY (DUNIRY)	• •	••	208
LEITRIM	••	••	• •	210
KILLTESKILL 2	·			211
KILLCOOLEY				212
KILLMEENE				213
BALLYNEKILL				214
CLOONRUSH				222
INNISHCALTRAGH		**	•(•)	224

¹ For remainder of this parish see Longford barony, p. 201.

² For remainder of this parish see Longford barony, p. 339.

Co. Galway: Teenagh Parish: Leitrim 1 Barony

No. of Refer- ence in ye Alpha- bett	Proprietors Names Anno: 1641	Denominations	Number of Acres unpro- fitable	Numbr, of Acres pro- fitable	No. of profittable Acres disposed of on ye Acts	To whom soe disposed wth their Title whether by Decree, Certificate or Patent, References to ye Record thereof	No. of ye Book or Roll & of ye Page or Skin	No. of ye pfittable Acres remaining undisposed	
ı C		A Parcell of Bogg in Common to the Towne Land of Crannagh	621000	044000	279000	Conly & Rose Geoghegan # John Burke #			p. 68
2 B	}	whereof 1/15 pte profitable A Parcell of woody Land in Common to Crannagh 1/15 pt wast conteining	022000	313000	002000	Edward Browne #			
С	l	A Parcell of Bog in ye Same 1/15 profitable containing	021000	314000	045000	Antho. ffrench # Dr Dudly Peirce # Maw. Thompson 4			
3	Thomas Bourke of Pallis	Loughanroe & Ballyglasse I Quarter	~	325000	074000 015000 005000 034000 147000 043000 014000	Earle Clanrickard ½ Car W° Edmund Herne ‡ Rose Keogh ‡ Brazill Madden ‡ Morgan Madden ‡	[Acres]		
	John Mc Dermot Rory Curragh	½ & ½ of a Cartron ½ & ½ of a Cartron ½ & ½ of a Cartron ½ & ½ of a Cartron			015000 089000 160000 012000 043000 012000	Anthony ffrench ≠ John Hawes ← Duke of York ← S [†] Hen. Waddington ← Una Eagan ≠ Lord Athenree ≠	113	S [‡] William Scawen ⊗	
9 A	John Me Knavin	Bellana & Tomkin ½ a qu ^r Arrable & pasture Cont	F	094000	069000	John Hawes∠ Duke of York∠ Earle Clanrickard W ½ Car W°	69	Sr W ™ Scawen ⊗	
	Rich ^d Bourke ffz. William Darby M ^c Knavin Bryan M ^c Knavin Donnogh M ^c Knavin	† of a Cartron		570000		Acres Set of before			p. 69
8 A	Earle of Clanrickard Thomas Bourke of Pallis	Munge 1 qur A parcell of Arrable & pasture containing I Cartron Cartron		094000	025000	Lord Athenree ≠ Duke of York John Hawes ∠ Earle Clanrickard 1 Cart W°	47	S [†] William Scawen ⊗	
4 A B	Bryan M° Knavin			158000	147000	Bryan Madden ≠ Rose Keogh ≠ W™ Kelly ≠ Earle Clanrickard ⅓ Cart W°			
5 A	Earle of Clanrick ⁴	of a Cartron		064,,0.,00	064000	Earle Clanrickard 1 Car W°			
6 A	Thomas Bourke of Pallis	Oltardean 1 Cart Arrable & Pasture cont		085000	} 085000	Thomas Newgent ≠			

Co. Galway: Teenagh Parish: Leitrim 1/2 Barony

No. of Refer- ence in ye Alpha- bett	Proprietors Names Anno: 1641	Denominations	Number of Acres unpro- fitable	Numbr. of Acres pro- fittable	No. of profittable Acres disposed of on ye Acts	To whom soe disposed wth their Title whether by Decree, Certificate or Patent, References to ye Record thereof	No. of ye Book or Roll & of ye Page or Skin	No. of ye pfittable Acres remaining undisposed
7 A C	Earle of Clanrickard Dermot Mc Knavin	Lisduffe r Cartron Arrable & pasture Cont A parcell of Bogg in Common wth Munge & Pallis & profitable 1 a Cartron 1 of a Cartron	014000	049000	039000	Lord Athenree ≠ John Mawes ←		p. 70
	Donnogh Mº Knavin	i of a Cartron		052000		Earle Clanrickard ½ Car W°		
II A	Ulick Bourke Dermot Mc Knavin	Gortesillagh ½ qu ^r Arrable & pasture Cont I Cartron		098000	} 098000	Thomas Newgent ≠		
12 A	Earle of Clanrickard Tho. Bourke of Pallis	Barcline ½ a qu ^r Arrable & pasture cont		152000	} 152000	Thomas Newgent $\not\equiv$ Earle Clanrickard $^{\frac{1}{2}}$ Car W°		
[?10] A D	H	Pallis 3 Cartrons & 3 of a Cartron Arrable & pasture cont A parcell of Course Moorish pasture ground 1/12 pt profit	044000	304000				
С		A parcell of Bogg 1/16 pt profit-	015000	0010,.00	310000	Thomas Newgent ≰		
В	T- I - I - I - I - I - I - I - I - I - I	A parcell of Woody Curragh 1/13 pt profitable containing	013000	001000	004000	Anthony ffrench #		
	Thomas Currogh	1 a Cartron of ye Same		310000				
15 A	Earle Clanrickard	Capoughcure I qur		256000	\[\begin{pmatrix} 036000 \\ 256000 \end{pmatrix}	Thomas Newgent \$\notineq\$ Earle Clanrickard 1 qr W^0		p. 71
13 A B	Thomas Bourke of Pallis	Killkarbane ½ qu* A parcell of Arrable Cont A parcell of woody Curragh ½ profitable containing	025000	132000	157000	Thomas Newgent ≠ Anthony ffrench ≠		
		promuent containing		158,.0,.00	158000	Edwd Lord Bipp' of Clonfert ∠		
I4 A A	Thomas Oge Bourke .	Lissinard ½ a qur Arrable & pasture Cont A Parcell of Gleab Land	003000	134000	131000 003000 079000 006000	Thomas Newgent # Anthony ffrench # Thomas Bourke # Gleab Land		
17 A C	Jonack Bourke ffitz Patrick	Garrane and Ballinsmall 1 qu [†] Arrable and pasture		358000	252000	Thomas Newgent ≠ John Hawes ∠		
	Rich ^d Bourke ffz. W ^m .	. I of ye Same		377000				
17½	Earle Clanrickard Earle Clanrickard	Knockaneniven ½ Cartron A parcell of Arrable & Pasture containing		017000	0170,.00	Earle Clanrickard ½ Car W°		
16 A C	Earle Clanrickard	Carrowneoun r Quarter Arrable & Pasture Cont A parcell of Bogg & pr profitable	013000	330000	333000	Earle Clanrickard 1 qr Wo		
		Common Nº 8 in Doonegrey		333000	- J			

Co. Galway: Teenagh Parish: Leitrim 1 Barony

No. of Refer- ence in ye Alpha- bett	Propriet rs Names Anno: 1641	Denominations	Number of Acres unpro- ffitable	Numbr, of Acres pro- fittable	No, of profittable Acres disposed of on ye Acts	To whom soe disposed wth their Title whether by Decree, Certificate or Patent, References to ye Record thereof	No. of ye Book or Roll & of ye Page or Skiu	No, of ye pfittable Acres remaining undisposed
18 A C	Earle Clanrickard	Tynagh 2 qurs Arrable & pasture Cont A parcell of Bogg r/r5 profitable whereof 5 acres are in glip in Severall Spotts	110000	422000 008000 005000	435000	Earle Claurickard 2 qrs W°	[Acres]	P. 72
20 A 19 A		Derrie r quar & ½ and ½ a Cartron Arrable & pasture Cont Derrie Bogg 3 half Cartrons Arrable & pasture Cont	7	31700	396000	ffergus Maddin ≠		a
21 A 23 A C	Rich ⁴ Bourke ffz Edmund	Ballindrumnye ½ a Quarter A pasture & past. Cont Sangarie i Qu ² Arrable & pasture Cont A parcell 1/12 p ⁴ profitable	061000	154000 246000 006000 252000	\begin{cases} 022000 \\ 132000 \\ 135114 \\ \end{cases} 251000 \\ 001000 \\ \end{cases}	Walter Dalton ♯ Coll Carey Dillon ∠ David Power ♯ Plus Earle Clanrickard 1 q* W°	144	John Dury ⊗
22	John Bourke fiz Thomas	Killbeg r qur Arrable & pasture Cont		110000	110000	David Power ≠		

Co. Galway: Donerey Parish: Leitrim ½ Barony

59½ A		Grangemylot Arrable & pasture Cont	002000	134000	134000	Earle Clanrickard 1 q* W°		p. 73
59 A	Idem	Grange i Quarter Arrable & pasture Cont		129000	- 129000	Earle Clanrickard r qr \(\mu W^o \)		
	Thomas Bourke of Pallis	Tamplebannogh I Cartron Arrable & pasture Cont		102000	102000	Walter Dalton ≠	102	John Dury ⊗
	Idem Patrick Mc Kegan	2/5 of a Cartron						
61 A C	Gleabe Land	Balleniskull 10 1 Cartron Arrable & pasture Cont A parcell of Bog & profit	002000	046000	049000	Gleabe Land		
62 A C	Ea. Clanrickard	Lissinecat 1 of a θ Cartron Arrable & pasture Cont A parcell of Boggy pasture 1 part profit Cont	003000	016000 011000	027000	Earle Clanrickard 1 Car W°		

Co. Galway: Donerye Parish: Leitrim 1/2 Barony

No. of Refer- ence in ye Alpha- bett	Proprietors Names Anno: 1641	Denominations	Number of Acres unpro- fitable	Numbr. of Acres pro- fittable	No, of profittable Acres disposed of on ye Acts	To whom soe disposed with their Title whether by Decree, C. rificate or Patent, References to ye Record thereof	No. of ye Book or Roll & of ye Page or Skin	No. of ye pfittable Acres remaining undisposed
63 A B E	Earle Clanrickard	Donerie r Quarter vizt Arrable & pasture Cont Stony grownd \{\frac{1}{4}} p^t wast A parcell of woody Curragh \{\frac{1}{4}} part\} profitable Cont A parcell of Gleabe Cont	015000 060000	216000 044000 020000 001000	2800,.00	Earle Clanrickard 1 q ⁷ W° Gleabe Land		. 5:
64 A	Earle of Clanrick ^d	Lackiban and Clunicastle 2 Quarters Arrable & pasture Cont Gleabe containing		306000	306000	Earle Clanrickard 2 qrs Wo		P-74
641	Idem	A parcell of Bog in Common to N° 18 in y° Parish of Tynagh	053000	014000	}	Conly & Rose Geoghegan #		
65 A E B	Earle Clanrickard	Killederderaowen r quarter vizt Arrable and pasture A parcell of Stony ground t part wast containing	009000 047000 044000	037000 028000 016000 004000	085000	Earle Clanrickard 1 q* W°		
66 A	Earle Clanrickard	Carrowgarrane Arrable & pasture cont I Cartron & \frac{2}{4} of a Cartron I Cartron & \frac{1}{2} a Cartron I Cartron & \frac{1}{2} a Cartron I Cartron & \frac{1}{2} a Cartron		226000	050000	Earle Clanrickard 1 Cart W° ∠ Walter Dalton ‡ James Daley ‡	146	John Dury ⊗
68 A C	Earle of Clanrick ⁴	Clunlua 1 Quarter Arrable & pasture Cont A parcell of Bogg ½ pro	131000	155000	179000	Earle Clanrickard I qr Wo	-	
67 A C	Idem	Carrowcraninogh I Quarter Arrable & pasture Cont A parcell of Bog I/IO pro	014000	101000 002000	103000	Earle of Clanrickard 1 qr W°		
.57	Idem	Ranymacken r Qur Arrable & pasture Cont		109000	} 109000	Earle Clanrickard 1 qr Wo		
58 A		Ballyntrohane 3 Cartrons Arrable & pasture Cont	002000	182000	} 174000 }	Walter Dalton ≠	182	John Dury ⊗ P. 75
A	Earle Clanrickard	Carrowmore I Qu ^I & Arrable & pasture Cont		115000	115000	Earle Clanrickard 1 qr W°		
56 A C	Earle Clanrickard	Carrowstellogh I Qu ^r Arrable & pasture Cont Bog I/I2 profitable Cont		III000 013000	124000	Earle Clanrickard I qr Wo		
	Redmd Bourk ffz Thomas			124000] 124000	David Power #		

Co. Galway: Donerye Parish: Leitrim 1/2 Barony

No, of Refer- ence in ye Alpha- bett	Proprietors Names Anno: 1641	Denominations	Numb r of A res unpro- fitable	Numbr. of Acres pro- fittable	No. of profittable Acres di posed of on ye Acts	To whom see disposed with their Title whether by Decree, Certificate or Patent, References to ye Record thereof	li posed wth their Title Decree, Certificate or or Roll & of ye Book or Roll & of ye Page or Skin	
54 A D	Thomas Bourke of Pallis {	Knockeile I Qur Arrable & pasture Con	008000	106000 008200 004200	119000	Earle of Clanrickard 1 qr W° David Power \$\pm\$		
	Wm Bourke ffz Richd	1 of ye qur & 3 of ye Cart 3 of a Cartron 4 Acres in ye Quarter						
53	Thomas Bourke of Pallis	Toberrbran belonging to Ballintroan	4	023000	023000	David Power #		į

Co. Galway: Leitrim Parish: Leitrim 1/2 Barony

69 A B C	Earle Clanrickard	wast A parcell of Mountain 1/15 pt profitable containing	063000	573000 188000 008200 005000		774200	Earle Clanrickard 2 q ^r W ^o	\ \ \ \ \ \ \ \ \ \ \ \ \ \ \ \ \ \ \	p. 76
71 A	Idem	Leitrim 1 Qu ^r Arrable & pasture Cont		123000	-51	123000	Earle Clanrickard I qr W°		
72 A	Idem	Lisnygree r Qur Arrable & pasture	* 9	141000		141000	Earle Clanrickard I qr W°		
73 A		Carrowkeele i Qur Arrable & Pasture Cont		151000		151000	Earle Clanrickard I qr W°		
[?77] A	Idem	Killine ½ qu ^r Arrable & pasture Cont		075000		075000	Earle Clanrickard I qr Wo		
76 A	Idem	Kyllinacrae 2 Qu ^{rs} Arrable & pasture Cont		229000		229.,0,,00	Earle Clanrickard 2 qrs Wo		
A	Idem	Rafarine ½ Qur Arrable & pasture	059000			059000	Earle Clanrickard ½ qr W°		
75	Earle of Clanrickard	Grallough I Qur Arrable & pasture Cont		122000		122000	Earle Clanrickard 1 qr Wo		
70 A	John Bourke ffz Thomas Walter Mc Couge	Knockaneroe ½ a qu ^r Arrable & pasture 3 half Cartrons ½ a Cartron		095000	3	020000 050000 }	John Bourke ≠ Richard Shea ≠		
70½ A		Ballymeritt ½ a qu ^r Arrable & pasture Cont		077000		037000	Richard Shea # Thomas Newgent #		p. 77
	Mulieri Oge Bourk Redm ⁴ Oge Bourke	I Cartron I Cartron							

Co. Galway: Killteskill Parish: Leitrim ½ Barony

No. of Reference in ye Alpha- bett	Proprietors Names Anno: 1641	Denominations	Number of Acres unpro- fittable	Numbr. of Acres pro- titable	No, of profittable Acres disposed of on ye Acts	To whom soe disposed wth their Title whether by Decree, Certificate or Patent, References to ye Record thereof	No. of ye Book or Roll & of ye Page or Skin	No. of ye pûttable Acres remaining undisposed
78 A	Mulieri Oge Bourke	Sradue Arrable & pasture Comon to Nº 13		019000	001000 }	Rob* Masson # Anthony ffrench #		
79 A	Redm ^d Oge Bourke Idem Mulieri Oge Bourke	Carrindue ½ a qu ^r Arrable & pasture Comon to N° 13 3 half Cartrons 4 of a Cartron		036000	036000	Rob [‡] Masson 		
80	W m Roe Bourke	Traskernagh Glanslat & Gortorin Comon to N° 13 Arrable and pasture I Cartron I Cartron		061000	061000	David Power ≰		
81	Redm ⁴ Oge Bourke	Tormmeretough 1θ Cartron Arrable & pasture Cont Comon to N° 13	001000	028000	027000	David Power \$\pm\$ Plus		
82	× ×	Fearnicrue 1 Cart Arrable & pasture Comon to Nº 13	001000	039000	{ 038000 001000	David Power # Plus		
83 A	Edm ^d Bourke ffitz Thomas Moylerie Oge Bourke W ^m Roe Bourke			073000	073.,000	David Power ≄		
84	Moyler Oge Bourke Rich ^d Oge Bourke John Bodkin	Knockanecarrogh I qu ^r Arrable & pasture I Cartron a Cartorn	001.,0,.00	0790.,00	068000	David Power 女 Richard Shea 女 Plus		
85	Meloughlin M° Breun	A Parcell of Arrable belonging to Knockanecarrogh Cont Comon to Nº 13		009000	} 009,.000	Anthony ffrench \$		p. 78
86 A A		Sracurrine & Leamcon 1 Qur Arrable & pasture Cont A parcell of Gleabe Land Comon to No 13		145000	150000	David Power ≰		
	W ^m Roe Bourke W ^m Grane ffz Edmund Bourke	3 Cartrons 1 Cartron				1		
87	Earle Clanrickard	Ballinlales 3 half Quarters Arrable and pasture Cont Comon to No 13		266000	266000	Earle Clanrickard I qr & ½W°		e e e e
88	Edm ^d Bourke ffz Thomas	Gortgarrow i a qu* Arrable and pasture	001,.0.,00	077000	{ 076000 001000	John Bourke ‡ Anthony ffrench ‡		
89 A	Mullerie Oge Bourke Redm ^d Oge Bourke			1250,.00	\[\begin{pmatrix} 062000 \\ 063000 \end{pmatrix} \]	John Bourke 4 Plus		
С		A Parcell of Mountain in Comon to those Nos 1:2:3:4:5:6:7 8:9:10:11:12 & to No 9:10 in ye Parish of Leitrim being 1/12 part profitable	794000	072000	\ \ \ \ \ \ \ \ \ \ \ \ \ \ \ \ \ \ \	Richard Shee ≠ Sr Hen. Waddington ∠		

Co. Galway: Killcooley Parish: Leitrim 1/2 Barony

No. of Reference in ye Alpha- bett	Proprietors Names Anno: 1641	Denominations	Number of Acres unpro- ffitable	Numbr. of Acres pro- fittable	No. of profittable Acres disposed of on ye Acts	To whom soe disposed wth their Title whether by Decree, Certificate or Patent, References to ye Record thereof	No. of ye Book or Roll & of ye Page or Skin	No. of ye pûttable Acres remaining undisposed
31 A C	John Bourke ffitz Thomas	Curban ½ a qu ^r Arrable & pasture Cont A parcell of Bog r/10 profit Common to N° (3½)	024000	090000	020000	Thomas Newgent # John Bourke #		
32	Edm ^d Duffe Bourke ffitz William Earle of Clanrick ^d Richard Bourke ffitz William	Carrindue als Cloughrosty ½ q ^r Arrable & pasture Cont Comon to N° (3½) r Cartron d of a Cartron d of a Cartron		089000	060000	Lord Athenree ‡ Maw Thompson ∠ Earle Clanrickard † Car W°		p. 79
33 A	Richard Bourke ffz William	Killcolly I Qur Arrable & pasture A parcell of Bog in Comon wth Ballydogan in the Parish of Killmin I/15 part profitable Common in No (3½)	176000	156000	169000	Earle Clanrickard 1 qr Wo		
35 A C B		Ballyday r Qur Arrable and pasture Bog & pt profitable Bog 6 part profitable Common to No (3½)	006000	109000 001000 003000	113000	Earle Clanrickard 1 qr Wº		
34 A B		Ballynostall I q ^r Arrable and pasture Bog I/Io part profitable Comon Nº (3½)	039000	105000 1000 004000	110000	Earle Clanrickard 1 qr Wº		
30	Richard Bourke ffitz William	Carrowmore r Qu ^r Arrable and pasture Comon in No (3½)		134000	} 134000	Earle Clanrickard 1 q* W°		
29 A C	Idem	Carrowroe 1 qu ^r Arrable & pasture A parcell of Bog 1 part profitable containing	011000	063000	065000	Earle Clanrickard 1 q W°		
24	John Bourke ffz Thomas	Arenegoughough ½ qu* Arrable & pasture Common to N° (3½)		074000	074000	David Power #		p. 80
26	Earle of Clanrickard	Part of the Parish of Abbygorma- can in the Barony of Longford runs into this ½ Baro of Leitrim Ballafinton I Quarter Arrable & pasture Cont		249000	249000	Earle Clanrickard 1 qt W°		
27 A C	Earle of Clanrickard	Shanballough I qr Arrable & pasture A parcell of Bog I/Io pro	CONT. 40 CONT. FERRIS	161000	164000	Earle Clanrickard r q* W*		

Co. Galway: Killcooley Parish: Leitrim 1/2 Barony

No. of Refer- ence in ye Alpha- bett	Proprietors Names Anno: 1641	Denominations	Number of Acres uppro- fitable	Numbr. of Acres pro- fittable	No. of profittable Acres disposed of on ye Acts	To whom soe disposed wth their Title whether by Decree, Certificate or Patent, References to ye Record thereof	No. of ye Book or Roll & of ye Page or Skin	No. of ye pfittable Acres remaining undisposed
28 A C D	Idem	Ballanen r qr & ½ Arrable & pasture Cont A parcell of Bogg 1/10 part profitable A parcell of Course pasture ½ profitable in Controversie	022000	345000 003000 011000 359000	200000	Loughlin Donnellan 4 John Eyres ≠ Earle Clanrickard r q ^r ½ W ^o		
25	John Bourke ffz Thomas	Kybride r qr Arrable and pasture containing		138000	138000	Thomas Newgent ≠		

Co. Galway: Killmeene Parish: Leitrim 1/2 Barony

52	John Bourke	. The Cartron of Glaunty & ye Cartron of Cloghbrack all arrable and pasture		073000	} 073000	John Bourke ♯		p. 81
51	Earle of Clanrickard .	Loghananaffe i Cartron of ye qu [†] of Clogharosty all Arrable & pasture		044000	} 044000	John Bourke ≠		
50	Edm ^d Bourke	. Tonereagh I Cartron all Arrable & pasture		046000	026000 024000	John Bourke ♯ W ^m Dolphine ♯		
49		A wast Bog in Comon to ye Lands under ye Nos of 3:6 & 5 wast	042000					
48		Rathfarney r qur & Lissafooka ½ qur all Arrable & pasture Comon to N° 4		237000	} 237000	Earle Clanrickard 1 qr & ½ W°		
47 A B	Rich ^d Bourke	Annaghbreedy i qur Arrable & pasture	009000	110000	127000	Earle Clanrickard I qr Wo		
		Common in Nº 4		127000				
46	Earle Clanrickard .	Ballygibbon r qur All Arrable & pasture		099000	099000	Earle Clanrickard I q W°		
46 A B		Knockbarroone ½ a qu ^r & Cahirrobert ½ a qu ^r Arrable & pasture A parcell of Bogg	003000	197000	209,.000	Earle Clanrickard I qr Wo		
1			3,	209000				
41	Rich ^d Oge Bourke .	. Trascurna i Cart & a ½ All Arrable & pasture		033000		Acres Sett of on younext Side	-	
					043000	David Power #		p. 82
		A peece of Moorish pasture Common to ye 3 Cartrons of Trascurna Marked wth No 9: &	010000	010000	010000	Rob [‡] Masson ≠		
		ro being ½ profitable Cont		043000	J			
43		Trascurna i Cartron & a half all Arrable & pasture containing		026.,0,,00				
		A peece of Arrable lying Distant under ye Same No of 10 Comon in No 9½		005000	31000	David Bourke #	*	

Co. Galway: Killmeene Parish: Leitrim 1/2 Barony

No. of Refer- ence in ye Alpha- bett	Proprietors Names Anno : 1641		Denominations	Number of Acres unpro- fitable	Numbr, of Acres pro- fittable	No, of profittable Acres disposed of on ye Acts	To whom soe disposed with their Title whether by Decree, Certificate or Patent, References to ye Record thereof	No. of ye Book or Roll & of ye Page or Skin	No. of ye pfittable Acres remaining undisposed
42	Edm ^d Oge Bourke		Gortshannaveale i Cartron Arrable & pasture		024000	\ \ \ \ \ \ \ \ \ \ \ \ \ \ \ \ \ \ \	David Power #		
41	Earle Clanrickard	• •	Carhvardneroe i Cartron All arrable & pasture		031000	{ 057000 031000	Loughlin Donnellan ≠ Earle Clanrickard 1 Car W°		
40	Earle Clanrickard		Carrowmore i qu' Arrable & pasture Cont		162000	} 162000	Earle Clanrickard 1 qr W°		
39 A B	Arch Bishop of Tuam	••	Killmeene 2 qu ^{*s} Arrable and pasture Parcell of Moorish and Boggy ground & p ^t prof	029000	356000	362000	AB of Tuam		
			Comon to No (16)		362000				
A B	Earle of Clanrickard	••	Arrable & pasture]		133000	183000	Earle Clanrickard 1 qr W°		
D			A peece of Arrable wth Some Short Heath amongst it 1 part wast	024000	050000	100000	George ffrench #		
38			Bogg (all wast) in Comon to the Lands under No 14 & 15 Cont	077000	183000				

168	Earle Clanrickard	Cloodagaffe r Qur Arrable & pasture Cont		201000	201000		p. 83
167		Wast Bog belonging to the Same containing	24000				
165		Wood & Stony pasture 1/10 part profitable contain	282000	032000	032000	Earle Clanrickard I qur Wº	
166		Turfie Moore belonging to ye Same	047000	003000	003000		
164		Arrable & pasture to the Same belonging		016000	016000		
163		Wast Bogg belonging to ye Same containing	61000	000000	J		
171	Earle Clanrickard	Rosmore als Cloonowen r qr Intermixt wth Stones 1/16 part wast containing	017000	261,.000	261000		
170		Woody & Rocky pasture belonging to ye Said qur 1/10 profitable Cont	077000	009000	009000	Earle Clanrickard 1 q [‡] W ^o	
172		Wast Bog belonging to ye Same Cont	186000			The state of the s	
173		Curragh & woody pasture 1/10 profitable containing part	083000	009000	009000		

No. of Reference in ve	Proprietors Names Anno: 1641	Denominations	Number of Acres unpro-	Numbr. of Acres pro-	No. of profittable Acres disposed of	To whom soe disposed wth their Title whether by Decree, Certificate or	No. of ye Book or Roll & of ye Page	No. of ye pfittable Acres remaining
Alpha- bett			ffitable	fittable	on ye Acts	Patent, References to ye Record thereof	or Skin	undisposed
175	Ea. Clanrickard	Knockaneleackan als Kisseperrickyne i qu' Arrable & pasture Cont		117000	117000	Earle Clanrickard I qr W°		
176		Wood good for Timber also pasture	016000	0050.,00	005000			p. 84
174		Mountaine pasture belonging to the Same 1/20 pt profitable	77000	004000	004000	Earle Clanrickard		
177	Ea. Clanrickard	Linn als Connerreogh 1 qu ^r Arrable & pasture Common N° (17:18 & 19)						
178		Pasturable Bog belonging to the Same ½ profitable	019000	005000	005000			
169		Wast Bog in Comon to the 2 Qurs of Rossmore & Cloondagaffe	273000				-	
179		Great Oaken wood profitable for Timber & good pasture belonging to ye 2 Qurs of Lynn & Knockanlackan & pt profitable	148000	050000	050000	Earle Clanrickard 1 qr W°		
180	,	Mountain pasture called Slewaghte being in Comon to ye Said 2 qu's 1/20 profitable	4985000	262000	262000			
181		Oaken wood called Ruose very good for Timber 1/12 pt profitable containing Comon to ye Said 2 qure	319000	029000	029000			
158	Jnº Mº Jonack Bourke Hubbt Mº Shane Bourke Jonack Oge Mº Thomas Edmd Mº Tibbot & Thomas Mº Edmund proprs	Derricragg good Mountain pasture wth Thicketts of good oaken wood belonging to ye peell called Clooncoe undr No (21) profitable containing	306000	028000	007000 021000 016000	Edmund Bourke ♯ Sr Hen. Waddington ∠ Coll Garrett Moore ∠		
161		Clooncoe woody and mountain pasture the wood being profitable for Timber belonging in Comon to ye Severall parcells undr No53:54:55:56:79:82:85 & 86 1/12 pt being profitable	188000	017000	017000	Sr Henry Waddington ∠		p. 85
160		A Parcell of Arrable in the Said Clooncoe containing		030000	030000			
159		Two Small parcells of Mountainous pasture belonging to ye Said Clooncoe 1½ pt profitable	038000	004000	004000	Edmund Bourke ≠		
162		Wast Bog belonging to no particular Land containing	1019000					
150	Moyler Bourke Me Richard proprs	Oaken wood called Cloonquose good for Timber belonging to ye qur of Tully under No (42)	301000	026000	{ 025,.000 001000	Richard Martin #		
A		A Mountain past intermixt wth woods belonging to the Said qur 1/12 part profitable containing	302000	027000	026000	Richard Martin #		

Co. Galway: Ballinekill Parish: Leitrim 1/2 Barony

No. of Refer- ence in ye Alpha-	Proprietors Names Anno: 1641	Denominations	Number of Acres unpro- fitable	Numbr. of Acres pro- fittable	No. of profittable Acres disposed of on ye Acts	To whom see disposed wth their Title whether by Decree, Certificate or Patent, References to ye Record thereof	No. of ye Book or Roll & of ye Page or Skin	No. of ye pfittable Acres remaining undisposed
bett								
151		Mountain past belonging in Comon to ye Qur of Ballegowen undr No (41) 1/12 part profit containing	398000	036000	{ 011000 025000	Peeter Ayleward ≠ Sr Henry Waddington ∠		
152	Feogh M ^c Shane Bourke Edm ^d Duffe M ^c Rickard Walt ^r M ^c Ulick and Moyler Bourke M ^c Hub-	Derrileahane a parcell of woody and Mountainous pasture be- longing to ye qr of Lisnenackry pt of No 40 1/10 part profitable	138000	015000		Peeter Ayleward ≄	,	p. 86
A	bert proprs	Mountain pasture 1/12 part profit- able containing	042000	004000	019000	recter Ayleward 4		
		able containing		019000				
153		Derrileahane another parcell of woody & Mountainous pasture belonging in Comon to ye quarter of Bealanegar under No (65) (66) (68) & (72) 1/12 pt	114000	010000		*		
A		A Mountaine pasture belonging to ye Said Derrileahan 1/12 part profitable containing	014000	001.,2,,00	017000	Peeter Aylenard ≰		
В		A parcell of woody & Mountainous pasture belonging to ye Said	020,.0,.00	002200				
С		Derrileahan 1/12 prof Another poell of Mountain pasture 1/10 part profitable	026000	003,.000				
154	Feogh M ^c Shane Bourke & Edm ^d Duffe M ^c W ^m Bourke prop ^r	Dromneveagh & Boheleak woody & Mountainous pasture 1/16 part profitable belonging in Comon to ye qur of Cappyconny undr No (39) containing	301000	020,,0,,00	004000	S* Henry Waddington ∠ John Whaley ∠		
155	Earle of Clanrickard & James Mc Thomas Bourke proprs	Dromencotty woody & Mountain- ous pasture 1/20 pt profitable belonging in Comon to ye 2 qrs of Leccarrow Mc Dermocroe & Lisseenebehorna undr Ne (36) & (37) containing	089000	005000	002000	Sr Henry Waddington ∠ Earle Clanrickard		p. 87
156	Gillieduffe Mc Henry Bourke Rick ^d Mc William Bourke Proprs	A parcell of Oake wood good for Timber & pasture 1/12 part profit belonging to ye 2 Qurs & a half of Tullagh & Ballinlogha under No (34) & (35) cont	130000	012.,0,,00	0120.,00	Sr Henry Waddington ∠		
157	Earle of Clanrickard ffeogh M ^c Shane Bourke Edm ^d Duffe M ^c William Bourke Rickard M ^c William Gilli- duffe M ^c Henry & James Thomas Proprietors	Mountaine pasture pt of Slewaghte belonging in Common to ye Severall parcells undr No 35: 36: 37: 38 & 39 whereof 1/20 part is profitable	1904000	100000	036000	Earle Clanrickard ≠ Peeter Ayleward ≠		
109		Ballenlogha ½ qr Arrable & pas-		038000	7			
D	Rick ⁴ M ^c Will Bourke	Mixt pasture belonging to the	022000	004000	042,.0,.00	Peeter Ayleward ≠		
		Said ½ qr ¼ part profirable } Comon No 32 & 33		042000				
110	Gilleduffe M ^c Henry 5/6 p ^t Rick ^d m ^c William Bourke	Tully ½ a Quarter Arrable & pasture containing		051000		P.		
D	₫ pt	Mixt Heathy pasture } part	011000	002000	053000	Peeter Ayleward \$\pm\$		
		profitable containing ∫ Comon in N° 32:33		053000				

Co. Galway: Ballynekill Parish: Leitrim ½ Barony

No. of Refer- ence in ye Alpha- bett	Proprietors Names Anno: 1641	Denominations	Number of Acres unpro- ffitable	Numbr. of Acres pro- fittable	No, of profittable Acres disposed of on ye Acts	To whom see disposed wth their Title whether by Decree, Certificate or Patent, References to ye Record thereof	No. of ye Book or Roll & of ye Page or Skin	No. of ye pfittable A.res remaining undisposed
D [5111]	Earle Clanrickard proprietor	Leccarrow M° Dermotroe Arrable & pasture Cont . } Mixt Heathy pasture & part profitable containing . } Common N° 31:33	015000	051000 003000	054000	Earle Clanrickard ½ qr W°		p. 88
112 D	James Me Tho. Bourke	Lissinebihorna ½ Qur Arrable & pasture Cont Heathy mixt pasture ½ part profit- able containing	010000	039000 002000	041000	Peeter Ayleward ≠		
130 D	Edm Duffe M W Bourke	Cappiconny ½ qu* Arrable & pasture	020,.000	084000	034000	Nicholas White ≄ Peeter Ayleward ≄		
131 D	Edm ^d Duffe M ^o W ^m Bourke & ffeogh M ^o Shane Bourke Equall prop ⁷⁸	Cappiconny another ½ Qur Arrable & pasture Cont Pasture intermixt wth heath ½ part profitable containing	a	038000	014000 020000 004000 004000	ffeagh Bourke ♯ Edmund Bourke ♯ Rich ⁴ Martin ♯ Sr Hen. Waddington ∠		
132 D	Rick ^d M ^c Redmond Bourke ½ a qu ^r Redm ^d More Bourke one Cartron and Shane M ^c David r θ Cartron	Lishnenackry Arrable & pasture wth a Corn Mill Cont	034000	111000	125000	Peeter Ayleward #		
146	Edm ⁴ M ^c Tho ^s Bourke Moyler Oge Bourke & Redm ⁴ Oge Bourke equall propriet ^{rs}	Ballegowen I qur wth a Corn Mill Arrable & pasture cont		1470,.00				p. 89
В		Heathy & mixt pasture { part } profitable Cont Mountain pasture { part profitable containing Comon N° 27	040000	004000	161. 0,.00	Peeter Ayleward \$		
147	Moyler Mc Rickd Bourke	Tully i Qur Arrable and pasture } Cont Comon in Nº 45		117000	117000	Peeter Ayleward ‡ Earle Clanrickard 1 qr4 Wo	,	
45		Knockewanny i Quarter Arrable and pasture containing. Comon in N° 45		115000	} 115000	Peeter Ayleward ≠		± ± ± ± ± ± ± ± ± ± ± ± ± ± ± ± ± ± ±
144 S	Rick ^d Bourke ffz S ^r William.	. Shanvally ½ qur parcell of ye Quarter of Garriclohye Arrable & pasture Rocky Arrable pasture ½ parts profitable containing Comon in No 45	005,.0,.00	078000	087000	Earle Clanrickard 1 qr Wº		
148	Earle Clanrickard and others	Great Oaken wood intermixt wth mountain pasture to profitable Comon to No 42:43:	249.,0.,00	013000	013000	Peeter Aylward ≉		

					1	1	1 1	
No. of Refer- ence in ye Alpha- bett	. Proprietors Names Anno: 1641	Denominations	Number of Acres unpro- fitable	Numbr. of Acres pro- fittable	No. of profittable Acres disposed of on ye Acts	To whom soe disposed wth their Title whether by Decree, Certificate or Patent, References to ye Record thereof	No. of ye Book or Roll & of ye Page or Skin	No. of ye pfittable Acres remaining undisposed
149	Earle Clanrickard	Oaken wood & Curragh Pasture belonging to the qur of Coolefin undr No 48 12 profitable Cont	174.,0,,00	016.,0.,00	} 016000	Earle Clanrickard		
142		Wast Bogg & Mosse belonging to the said quarter containing	11200					p. 90
143	Earle Clanrickard	Coolifin 1 Qur Arrable & pasture Cont		199000	} 1990,.00	Earle Clanrickard 1 qr Wo		
141 B	W m Bourke I Cart Oliverus Bourk I θ	Coilmore ½ a qur Arrable & pasture cont Wast Bog belonging to the Said \		104000				
C		½ qur Cont Meadow containing Course pasture ½ pt pro.	014000	033000	144000	Henry Greeneway 4		
				144000				
1411	Earle Clanrickard	Coilemore anoth parcell 1/2 a qur Arr' & good pasture cont		116000	\[\begin{pmatrix} 058000 \\ 027000 \\ 031000 \end{pmatrix} \]	Earle Clanrickard ½ q ^r W ^o Dr Dudley Peirce ‡ Henry Greeneway ∠		
В		Wast Curragh	003000		(031000	nomy Grocatinay =		
140		Garriclohye 3 part of a quarter Arrable & pasture cont		087000	{ 040000 047000	Henry Greeneway ∠ Earle Clanrickard ⅓ qr Wo		
139	Earle Clanrickard 1 Cart Thomas M°Shane Bourk of Lishenarde $\frac{2}{3}$ of a Cart & & Dom Lynch $\frac{1}{3}$ of a Cart	Rossgannye ½ Quarter Arrable & pasture ½ profitable Curragh pasture ½ part profitable	051,.0,.00	138000	071000	Earle Clanrickard i Car W* Henry Greeneway ∠ Thonas Bourk 4-		
	& Dom Lynch & or a cart	Curragn pasture Tg part promable		142000	050000	Thomas Double 4		
138	Hubbert McShaene	Gortnemona }		061000	1)			
D		½ a Quart Containing Mixt pasture ½ profit	010000	010000	076000	Nicholas White #		
2		Meadow overflown in Winter ½ p*	012000	005000	025000	Thomas Bourke 4		
		Comon in Nº 20:21:22:23:24:		076000				
					- 3		*	
137	John McIonack Bourke	Lishludderane ½ a Qur Arrable and pasture containing		073000				p.91
A		Shrubby & Mixt pasture ½ profitable contain	033000	033000	110000	Peeter Ayleward ≠		
D		Meadow overflown in Winter 1 part profitable Cont	008000	004000	125000	Henry Bourke 4		
		Comon Nº 20 : 21 : 22 : 23 : 24 : & 89		110000				
136		Bearnaboy 3 Cartrons Arrable and			12			
130		pasture Comon No. 20 : 21 : 22 : 23 :		1410,.00	141000	Nicholas White #		
		24, & 89			162000	Henry Bourke 4		
136 <u>1</u>	Ea. Clanrickard	Lisnecooly I & parcells of ye qur of Bearneboy Arrable & good pasture cont		037000	{ 037000	Nicholas White ≠		
		Comon in N° 20 : 21 : 22 : 23 }		178000	{ 044000 178000	Richard Martin ‡ Earle Clanrickard i Car W°		
121		Toamon r Quart Arrable & pasture containing wth Some Shrubb ½ wast		160000	{ 160000	Earle of Clanrickard r qr W•		

No. of Refer- ence in ye Alpha- bett	Proprietors Names Anno: 1641	Denominations	Number of Acres unpro- ffitable	Numbr. of Acres pro- fittable	No. of profittable Acres disposed of on ye Acts	To whom see disposed wth their Title whether by De ree, C rtificate or Patent, References to ye Record thereof	No. of ye Book or Roll & of ye Page or Skin	No. of ye pfittable A.res remaining undisposed
120		Toamon another Qu ^r called Sod Arrable and pasture containing		247000				
В		Wett Curragh to the Same belonging $\frac{1}{20}$ part profitable	062000	250,.000	250.,000	Earle Clanrickard i qr W•		ŷ.
119	Earle Clanrickard	Carrowerom 1 qr Intermixt wth)			· J			
D		Stones & hashell Shrubbs 10 pt of ye whole being wast containing Shrubby & Course pasture 1/8 pt	016000	322000	062000	Earle Clanrickard r qr Wo		
В	Earle Clanrickard	profitable Cont Mountaine pasture belonging to ye	235000	012000	012000			p. 92
w		Said qu ^r ¹ / ₂₀ profit	060000	012000	012000	Earle Clanrickard r qr		
ВВ		Another parcell of Mountain pasture belonging to ye Said	071000	005000	005000			
		quarter 1/2 pt profit containing		413000				*
117	Earle Clanrickard	Killegowly I qur A parcell of course Arrable pasture intermixt with Shrubs y'o pt wast containing	009000	181000				
В		Mountain pasture to ye Same belonging whereof 1 part is	240000	022000	207000	Earle Clanrickard i q* W°		
w		profitable Cont Woody pasture belonging to the Said qur & part profitable	031.,0.,00	207000				
122	Ja. M° Tho. Bourke & Gilleduffe M° Henry Bourke equall proprs	Tworsmttane & Gortgarve i a quarter Arrable & past Cont		061000	661000	John Bourke ≄		
123	Edm ⁴ Duffe M ^c W ^m Bourke	Carrowleary ½ qu² Arrable & pasture		074000	074000	Nicholas White ≄	-	
135	Dominick Lynch Merchant	Ballenooe ½ a qur Arrable & pasture containing		057000	023000	Nicho. White # Peeter Ayleward #		
134	Redm ^d More Bourk	Killine ½ a qur Arrable & pasture containing		064000	064000	Nicholas White ≠		p. 9;
133	Moyler Bourke ffitz Hubbert	Garranpadine parcell of ye qur of Bealanegarr 1 Cartron Arrable & pasture containing Comon in No 29		026000	} 026000	Peeter Ayleward 4		
	ffeogh McShane Bourke .	. Pallanegare ½ a quarter Arrable & pasture containing		142000	} 142000	Pecter Ayleward 4		
124	Edm ^d Duffe M ^c Rick ^d ¹ / ₄ of an acre ffeogh McShane Bourk ³ / ₄ of an acre Shane M ^c David I Cartron & I/Io of an acre Tho. M ^c Shane Bourke Esq ^r ³ / ₂ p ^{ts} of an acre Redm ^d Oge Bourke ¹ / ₄ part of an acre Dominick Lynch ¹ / ₄ part of an acre and Rich ^d McRedm ^d I/Io part of an acre	Lishenisk t qur Arrable & pasture containing		088000	{ 088000 022000	Nicholas White ≠ Coll Garrett Moore 4		

No. of Refer- ence in ye Alpha- bett	Proprietors Names Anno: 1641	Denominations	Number of Acres unpro- ffitable	Numbr. of Acres pro- fittable	No. of profittable Acres disposed of on ye Acts	To whom soe disposed with their Title whether by Decree, Certificate or Patent, References to ye Rec rd thereof	No. of ye Book or Roll & of ye Page or Skin	No. of ye pfittable Acres remaining undisposed
125	Walter M°Ulick	Craigg ½ a qu ^r Arrable & pasture containing		075000	} 075.,000	Peeter Ayleward #		
126	Feogh MeShane Bourk & Moyler Bourke ffitz Hubbert Equall proprs	Two parcells of Arrable linked together called Gortnehirmessan containing		015000	} 015000	Peeter Ayleward #		
127	Feogh McShaen Bourke	Killinedaegh i Cartron Arrable & past. Cont		012000	\[\begin{pmatrix} 024000 \\ 012000 \end{pmatrix} \]	Nicholas White ≠ Coll Garret Moore ∠		p.91
113	Earle Clanrickard &c	Carrowgellane r qu ^r Arrable & pasture Cont		127000	\ \ \ \ \ \ \ \ \ \ \ \ \ \ \ \ \ \ \	John Bourke ≄ Eliz Bourke et als ≄		
129	Edm ^d Duffe M ^c Rickard Bourke	Gortnekille r Cartron of the quartr of Bealanegarr Arrable and pasture containing		037 000	032000	Peeter Ayleward ≠ Plus		
114	Earle Clanrickard	Knockdrommore als Knockadrom parcell of y° 4 qurs of Ballenekill Arrable & pasture		125.,0,,00	125000	Earle Clanrickard 1 q Wo		
115		Carrowroe & pt of a qur whereon ye Castle Bawne & Church of Ballynekill Stands Arrable and pasture containing		041000	041000	Peeter Ayleward \$\pm\$		
A		Gleabe Land Arrable		005000	0050,.00	Gleabe Land		
108	Earle Clanrickard § pts of an acre Ino Bourke McMoyler I Cartron & § pt of an acre Rickard Bourke McEdwa Leah I Cart § of	Carrowroe § of a qu [*] and § p ^{ts} of an Acre parcell of ye Towne Land of Balilenekill arrable & pasture containing	38	149000	075000	Peter Ayleward charged wth Qt Rt Earle Clanrickard 3 Qr Wo		
A	an acre	Arrable & pasture belonging to ye			130000	Peeter Ayleward ≠		
В		S ^d qu ^r Heathy pasture belonging to the	027000	042000				
		Said qr ; profitable Cont		205000	149000	Redmond Bourke 4		
116	Earle Clanrickard	Barroige I Cart Arrable & pasture Cont		030000	050000 030000 030000	Redmond Bourke 4 Earle Clanrickard 1 Car W° Loughlin Donnellan 4		p. 95
91	Idem	Dromkeary als Aillekeolane I qur Arrable & pasture Cont		288000				
D		Course & intermixt past } part	059.,000	012000	117000	Richard Power ≠ Peeter Avleward ≠		
В		Mountaine pasture belonging to ye Said qur 2 part profitable	831000	044000	117000	Earle of Clanrickard 1 qr Wo		
				344000				
92	Earle Clanrickard	Cappagh 1 qu [†]			3	1		
D		Arrable & pasture Cont Heathy & rough pasture 12 part	086000	198000		Earle Clanrickard 1 qr Wo		
В		profitable containing A great parcell of Mountaine pas-	1355000	0710,.00	078000	Giles Bourke ≠		
		ture 1/20 part profitable		277000	092000	Garrett Bourke et als ≰		
107	Ionack Oge McThomas Bourke proprietor being of non age ye Lands is in his Mothers possession	Craigginmore % pts of a Qur Arrable and pasture containing Comon in Nº 20: 21: 22: 23: 24 & 89		076000	077000	Thomas Bourke \$\pm\$ Earle Clanrickard \$\frac{2}{3}\$ q*W*		Robert Mason ⊗

No. of Refer- ence in ve Alpha- bett	Proprietors Names Anno; 1841	Denominations	Number of Acres unpro- ffitable	Numbr. of Acres pro- fittable	No. of profittable Acres disposed of on ye Acts	To whom soe disposed with their Title whether by Decree, Certificate or Patent, References to ye Record thereof	No. of ye Book or Roll & of ye Page or Skin	No. of ye pfittable Acres remaining undisposed
106	Feagh Bourke ½ a Cartron & pts of a Cartron Walter McUlick ¼ of a Cart Edmd Duffe McRichd ½ pts of ½ a Cartron & Moyler Bourke fiz Hubbert ¼ of ½ θ	Killymoyglasse ½ a qur Arrable & pasture Cout Heathe & mixt pasture belonging to y° Said ½ quarter ½ part profit Cont Comon N° 93	012000	027000	046000	W™ Bourke ‡ Patrick Bourke ‡		*
D	Gilleduffe McRich Bourke	Another ½ qu*called Killmoyglasse Arrable & pasture Cont Mixt & Heathy past ½ part profitable containing Comon in N° 93	030000	010000	}	Acres set of before		p. 96
98	Thomas McEdmund Bourke	Lissinteige ½ a qur Parcell of ye Qur of Moyglasse Arrable and pasture Comon No. 20:21:22:23:24 & 93		075000	051000 011000 009000 004000	W ^m Bourke ≠ John Bourke ≠ W ^m Bourke Plus		
99 D A	Edm ^d M ^c Tibbot Bourke	Moyglasse ½ a qur Arrable and pasture containing Moorish pasture belonging to the ½ qur ½ pt profitable Cont Arrable and pasture belonging to the Said ½ Qur Cont	027000	059000	082,.0,.00	W™ Bourke ‡		
104	Dominick Lynch	Comon in N° 20:21:22:23:24 24 & 93 Gorteengappoge d of a qu* Arrable and past containing		034000	} 017000 017000	Thomas Bourke 女 John Bourke 女		Robert Mason ⊗
103 B		Cragginbeg ½ a qu ^r Arrable & pasture containing Mountaine pasture belonging to the Said ½ qu ^r containing Common in N° 20: 21: 22: 23: 24 & 89	015000	053000	} 060000	Nicholas White ≠		
102 B W	Hubbert McShane Bourke	Leangooh & Gorteeneyeank 1 Quarter Arrable and pasture Moorish pasture part profitable Wast Bog belonging to the Said qur Cont Comon in No. 20: 21: 22: 23 & 24	014000 045000	116000	118000	Murtagh Hogan #		p. 97
M 110	Ea. Clanrickard &c	Bearncoille r qur Arrable and pasture containing Woody and mixt Mountain pasture	134000	062000	\[\begin{array}{c} 041000 \\ 013000 \\ 027000 \\ 020000 \\ \ \ \ \ \ \ \ \ \ \ \ \ \ \	Murtagh Hogan ♯ Maw. Thompson ∠ Earle Clanrickard 3 Car W° Loughlin Donnellan ∮		
101	Ionack Oge McThomas proprietor but now the Lands is in the Mothers possession	Leangooh ½ qur Arrable and pasture containing		032000				
AA D		Course Arrable and pasture belonging to ye Said ½ qur ½ pis profitable containing Course pasture ½ pi profitable Common in No 89	002000	024000	060000	Sr Henry Waddington ∠		
95	Clan McShaene proprietor	Great Mountain Comon to Severall parcells under $ \begin{array}{c} N \circ 53 : 54 : 55 : 56 : 79 : 84 : 85 \\ & 86 \cdot 20 p^{t} profitable \end{array} $	1259000	067000	\[\begin{pmatrix} 023000 \\ 044000 \\ 013000 \\ 015000 \\ \end{pmatrix}	Dominick Meade # Richard Martin # Henry Bourke #		

No. of Reference in ye Alpha- bett	Proprietors Names Anno: 1641	Denominations	Number of Acres unpro- fitable	Numbr. of Acres pro- fittable	No. of profittable Acres disposed of on ye Acts	To whom soe disposed wth their Title whether by Decree, Certificate or Patent, References to ye Record thereof	No. of ye Book or Roll & of ye Page or Skin	No. of ye pfittable Acres remaining undisposed
93		Mountain parcell in controversie between quarter of Cappagh undr No 78 and the Mountain of the Parish of Killeenedeena of ye half Barony of Loughreagh whereof ½ part profit the Moyety whereof containes	111000	006000	} 006000	Earle Clanrickard		p.98
94		Mountain pasture in controversy between ye Mountain of Clan MeShean unde No 89 and the Mountaines of the Parish of Killeenedeema 20 part profitable th 1 thereof containes	491000	026000	} 026000	Dominick Meade ≠		
96	Earle Clanrickard	Mountain pasture common to ye qur of Bearnecoill undr No (87) whereof $\frac{1}{2^{10}}$ pt profitable cont	1961000	104000	034000	Dominick Meade ‡ Earle Clanrickard		
97		Mountain pasture in Comon to ye 2 qu's of Moyglass & Killmoyglasse undr No 80: 81: 82: 83 whereof \(\frac{1}{20} \) part profitable containing	3594000	189,.0.,00	065000 008000 165000 016000	John Bourke # Richd Martin # Plus		

Co. Galway: Cloonrush Parish: Leitrim 1/2 Barony

189	Edmund Duffe McRickard	A parcell of Arrable in ye qur of \		1 15		1	T T	î .	p.99
223	Bourke	Killederrine Cont		013000					P.93
		Comon in No. 24		013				-	
188	Feogh Bourke	Meadow in the Said Quartr Cont.		017000					
1020400		Common in 24							
190		A parcell of Arrable and pasture						N	
		in the Said qu'		238000		*			
		Common in No. 24				1			
186	Edmund Duffe McRichard	A Small particular of the Said							
		quarter Arrable and pasture Cont		012000					
200	DOUGHT WATCHER IT IN MAIN	Common in Nº 24							
187	Walter McUlick & Moyler	Another particular of ye Said qur		007000					
0	Bourk ffz Hubbert proprs	Arrable and pasture containing							
185	Feogh Bourke	Parcell of the Said Quarter Arrable							
.0.		and pasture containing		087000					
184	,	Meadow pasture parcell of ye Said		1		Acres Set of on ye next Side			
		Qur Cont S Common in No. 24		020.,0,,00		Acres Set of on y hext side		_	
		Curragh pasture containing							
192	Feogh Bourke 11/12 pts	Another Small particular of ye Sd							
-2-	Moyler Bourke	Qur Arrable and pasture con-		005000	2 1 3	- K			
4	Bourke ffitz Hubb! 11/12	taining			£				
	parts	Comon in 24			f				
191	Feogh Bourke	Another pticular of ye Said qual			i		1		p.100
		Arrable and pasture		003000	i				
	AND A SAME OF STREET	Common in Nº 24		1997	9				
194	Dominick Lynch ? parts	Another parcell of the Said quarter							
	John McIonack Bourk 1	Arrable and pasture		101000					
. 335	part	Common in Nº 24				200 200 200 200 100			
193		Another parcell of the Said quarter		047000	352100	Earle of Corke and Arran ≠			
		Arrable and pasture				Total of Contract Annual A			
182	Ino McIonack Bourk &	Another percell of the Cold and			322300	Earle of Corke and Arran 4			
102	Ionack Oge McThomas	Another parcell of the Said qu ^r Arrable & pasture		328000	208000	Henry Bourke 4		195	
	Bourke 2 pts Edmd Me	Allable & pasture		328000	200000	Helly Bourke.			
	Tibbot & Thomas Mc	N .						1	
	Edmd 2 parts equall								
	proprietrs parts equal						3		
		A parcell of wast Bogg belonging							
		to the next precedent prticular	030000		Ē			U.S. San	
		containing	- West direction of the						
		Common in Nº 24		878000		#			
	l.			II)	Į.		1	

223

Co. Galway: Cloonrush Parish: Leitrim ½ Barony

No of Refer- ence in ye Alpha- bett	Proprietors Names Anno: 1641	Denominations	Number of Acres unpro- fitable	Numbr. of Acres pro- fittable	No, of profittable Acres disposed of on ye Acts	To whom see disposed wth their Title whether by Decree, Certificate or Patent, References to ye Record thereof	No. of ye Book or Roll & of ye Page or Skin	No. of ye pfittable Acres remaining undisposed
195	Hubbert M°Shane Bourke ½ part of y° qu² Redmª M° William Bourk ¾ & 1/15 part of ¾ In° M°Ionack Bourk & Ionack Oge M° Thomas Bourke ¾ part the rest in equall proportions betwixt Richard M° Red- mond Shane M°David Dominick Lynch & Gilleduffe M°Richard	Drommean 1 qur Arrable and pasture wast woody Curragh belonging to ye Said Quarter	053000	45100	086000	Earle of Corke and Arran ≠ Earle of Corke and Arran ∠		
202	Hubb ^t M ^c Shane Bourke In ^c M ^c Ionack & Ionack Oge M ^c Thomas equall prop ^{ts}	Graiggerry Heathy & woody pasture 1/20 part } profitable	209,.0,.00	00,,00,110	00000	Rob* Rochford #		
204	Richard McRedmd † part ye rest equally betwixt Shane Mc David & Dominick Lynch	Gortneskreen Mountain pasture 1/12 part profitable Cont	138000	013000	013000	Rob [‡] Rochford 		p. tor
203	Earle of Clanrickard	Wood called Derene being pt of Ballenroane 1 qur Mountain pasture 1/20 pt being profitable containing	168000	0090,.00	0090.,00	Earle Clanrickard 4		
201		Mountain pasture in Controversie between Qur of Ballenroane and the Mountaines of the Qur of Cloonrush & Meelick 1/20 pt pfit	093000	0050,.00	005000	Earle Clanrickard ∠		
200	Earle Clanrickard	$\left. \begin{array}{c} \text{Mountain pasture belonging to} \\ \text{the qu}^{\mathtt{r}} \text{ of Ballinroane 1/12 pt} \\ \text{profitable Cont} \end{array} \right\}$	1134000	1040.,00	1040,.00	Earle Clanrickard /		
w		A parcell of Oaken wood and Course pasture 1/12 part profitable Cont	055000	006000	006000	Earle Clanrickard ∠		
198	Ea. Clanrickard	Course Arrab' belonging to ye Said Quarter of Ballinroane 1/30 wast containing	08000	249000	249000	Earle Claurickard I Qr 4		
D		Wast Curragh belonging to the Said Quarter	038000					
w		Parcell of Oaken wood good for Timber belonging to the Sd Qur 1 pt profitable	103000	035000	019000	John Butler ≠ ∠ Earle Clanrickard ∠		
197	Edm ^d Bourke M ^c Richard	Meelick ½ a Quarter Arrable and pasture containing		160,,0,,00	030000	John Butler #		p. 102
E		Shrubby and Course Arrable and pasture belonging to ye Said	014000	015000	089000	Gerrald Browne # Richard Martin #		
A		$\frac{1}{2}$ quarter $\frac{1}{2}$ profit Gleabe Arrable & pasture con-	*********	001000	015000	Coll Cary Dillon 4		
		taining 5		176000		Earle Clanrickard ½ qr We		
196	Earle Clanrickard	Cloonrush ½ a qr Arrable and pasture containing		159000				
E		Shrubby & Course Arrable & pasture 10 wast con-	002,,0,,00	015000	174000	Earle Clanrickard ½ Qu' Wo		
		taining		174000				

p. 104

Co. Galway: Cloonrush Parish: Leitrim 1/2 Barony


No. of Refer- ence in ye Alpha- bett	Proprietors Names Anno: 1641	Denominations	Number of Acres unpro- flitable	Numbr, of Acres pro- fittable	No. of profittable Acres disposed of on ye Acts	To whom soe disposed with their Title whether by Decree, Certificate or Patent, References to ye Record thereof	No. of ye Book or Roll & of ye Page or Skin	No. of ye pfittable Acres remaining undisposed
1881 1881	Ino McIonack Bourke Ionack Oge McThomas Edmd Mc Tibbott Thomas Mc Edmund Dominick Lynch Edmd Duffe McRichd Moyler Bourke ffz Hubbert & Feogh McShane Bourke	A parcell of the Island called Ollenmore Arrable and good pasture containing The one Moyety of the Island called Ollenmore appurtenant to the Severall particulars of ye Said proprietors in ye quarter of Killederreene first reserving to the Earle of Clanrickard 3 acres in ye said Island all arrable & good pasture containing		054000	008000 042.,116 062.,224 021.,000	John Burke 4 Earle of Corke & Arran 4 Earle of Corke & Arran 4 Henry Bourke 4		
196	Redmond McRickard Oge Bourke	The Island called Farrhill belonging to the ½ qur of Meelick Arrable & pasture containing		0050.,00	} 005000	Earle Clanrickard		р. 103

Co. Galway: Innishcaltragh Parish: Leitrim 1/2 Barony

205		Great Mountain pasture in Comon to the 4 qurs of Balleshanevohye als Killtrateere 1/20 profitable	2698000	142000	} 292000	Thomas Ceely #
	Redmund Bourke M°Redmond Oge	Cloonobirne A parcell of Oake wood good for Timber being part of the qu ⁷ of Cooldorogh & part profitable	118000	017000	084000	Earle Ossory Pat past in County Clare & The Quitt Rent charged
В		Mountain pasture part of Cloone-} birne 1/12 pt profitable	184000	016000		accordingly at Munster Rate being the greater Rent
		bithe 1/12 p. profitable		034000		the greater from
211	Earle of Corke	Drommartee 1 Qur Great wood and Mountain pasture 1 profitable	783000	1230.,00	123000	
210		Arrable and pasture belonging to the said Quarter		031000	031000	Earle of Corke a protestant
213	Earle of Corke	The Island called Innishcaltragh belonging to ye Said quarter Arrable and pasture containing Comon No. (r)		019000	0190 .00	
209	Rory McConnor	Cloontyoughter 1/2 qur woody & course Heathy pasture 1/12 pt pfitable Cont Comon No. 1: 182:	019000	198.,000		
D		Wast Curragh belonging the Said	019000		165000	Earle of Ossory by ye Name of Clounty past as in ye County of Clare
w		Dry & woody past ½ profitable	013000	013000	046000	Plus past to Earle of Ossory & charged as above
	8			211000		

Co. Galway: Innishealtragh Parish: Leitrim 1/2 Barony

No. of Reference in ye Alpha- bett	Proprietors Names Anno: 1641	Denominations	Number of Acres unpro- ffitable	Numbr. of Acres pro- fittable	No. of profittable Acres disposed of on ye Acts	To whom soe disposed wth their Title whether by Decree, Certificate or Patent, References to ye Record thereof	No. of ye Book or Roll & of ye Page or Skin	No. of ye pfittable Acres remaining undisposed
208 W	Shane McMickenn	Cloonteoaghter ½ qur Arrable and pasture containing Comon in No. (1) Dry pasture intermixt with Oaken woods for Timber ½ part profit able containing Wast Bog Cont	338ooo o16ooo	072000 018000 005000	014000 045000 086000 095000	Dominick Meade # Richard Martin # Earle of Ossory past in Pat. In County Clare 4		p. 105
B A W BB	Redm ⁴ Bourke M°Richard Oge ½ q ^r Donnell McCon Marra ½ qr	Cooldorogh r Quarter Arrable and pasture containing Comon No. (r) of this Mixt pasture belonging to the Said quarter † profitable A Spott of Arrable belonging to the Said quarter Woody pasture belonging to the Said quarter Woody pasture belonging to the Said quarter Another peece of intermixt pasture belonging to the said Quarter † profitable	046.,000	126000 035000 015000 004000 005000	133000	Earle Ossory past in County of Clare by ye name of Coogie ½ qr ∠ Earle of Ossory past in ye County of Clare Dominick Meade	}	
206	Lord Clanmorris 10 Redmd Bourk McRickard Oge 1 Cart Onnora Ny Sheeda & Laughlin McConmea 1 Cartron equall Proprs	Killrateere t qur Course Arrable and intermixt wth woods & Heath 1/15 part wast	025.,0.,00	349000	135200	Thomas Ceely ≠ Dominick Meade ≠		p. 106
В	Loghlin M°Conmea & Donnell Roe McConmarra 1 Car' Coheires	Another Spott of Arrable belonging to ye Said qur Cont Heathy pasture † profitable	076000	031000	157000	Thomas Ceely ≠ Earle Clanrickard 1 Cart W∘		



Barony of Dunkellin

containing the parishes of

KILLYHIGNEY (K	ILLEENE	EN)		228
KILLELLY		**	• •	229
BALLYNECOURT				231
DROMMUCKROOE	(DRUMA)	COO)		232
KILLOGILLINE		100	**	234
KILLCONERIN				237
LICKERICK (LICK	ERRIG)			239
ORANEMORE	**	3434	* *	241
KILCHREEST			7.1.	244
KILLORA	**			246
ARDRAHIN		g.e.;*;		247
KILLINVARRA	14:41	••	200	252
KILLCOLGAN	**			254
STRADBALLY				256

Co. Galway : Killyhigney Parish : Dunkellin Barony

No. of Refer- ence in ye Alpha- bett	Proprietors Names Anno: 1641	Denominations	Number of Acres unpro- fitable	Numbr. of Acres pro- fittable	No, of profittable Acres disposed of on ye Acts	To whom soe disposed wth their Title whether by Decree, Certificate or Patent, References to ye Record thereof	No. of ye Book or Roll & of ye Page or Skin	No. of ye pfittable Acres remaining undisposed
5	Ionack McUlick McRedmond Bourke 50 ½ 0 ½ of ½0 &	Caherforvas 2 Qu ^{rs}	051000	650000				p.ro8
6	1/10 of ½ Cartron	Turla No. 6	071000	036000	060000	Bryan Killekelly # Peeter Blake # John Bourke #		
5	Tibot McWilliam McRickard Bourk 1 Car	ibm in Caherforvas	009000	119000	509000	Hugh Geoghegan # Marcus Lynch #		
6	l	Turlagh Comon No. 6 Comon No. 5	014000	007000	042000	Marcus Browne # Dymphna Arthur &c. # Sr Henry Lynch #		
5	Tibot McShane McEdmd Bourk 1 Cartron 1/10 of	ibm In Caherforvas	006000	095000	121000	James Power \$\pm\$ Sr Henry Waddington \$\pm\$		
6	3 Cartrons	Turla Comon to No. 6	013000	006000				
5 6	Edm ^d McIonack McUlick Bourke & of Cartron & 1/10	ibm in Caherforvas Comon to Nº 6	004000	066000				
	of 3 θ			1020,.000				
3	Ionack McRedmond Mc Ionack Bourke 3 of a Cartron	Clonydonoghoe 2 Qu ^{rg}			}			
6	Carron	ibm in Clonedonnaghy Turla Comon to Nº 6	000.,000	019000				
	Hubert McRedmund Mc Redmd Bourke 1 of a Cartron	ibm in Clonedonnaghy Turla Comon to Nº 6	004000	019000	122000	Bryan Magennis # John Shea #		
	Moyler McRedmund Mc Ionack Bourke 1/8 of a Cartron	ibm in Clonnedonnaghy Turla Comon to Nº 6	000,.000	019000				
	Walter McRedmund Mc { Ionack Bourke I Cartron	ibm in Clonnedonnaghy Turlagh Comon to Nº 6	004000	054000				
				1250,.00				
7	Ionack McUlick McJohn Bourk 1 Cartron	Knockatowre ½ Qu ^r			040000	1		
	{	ibm in Knockatowre als Knocka-	001000	022.,0,.00	041000	Arthur ffrench #		
	Walter Brown ffz Thomas Esqr i Cartron	Comon No. 7 ibm in Knockatowre		037000		Acres Set of before		р. 109
				081000	.]]			
9	Walter Browne fiz Thomas {	Monyteige 1 Qu ^r ibm Monyteige Turla Comon to N° 9	021000	096000	193000	Thomas Smith ≠		
	Edm ^d McRedm ^d McWilliam Bourk	In Monyteige ½ Quart [‡] Turla Comon to N° 9	029000	097000	016000	Sr Henry Waddington ∠		
				209000				
4	Edmund Bourke Esqr {	Creggananta 2 Qurs In Creggananta 2 Qurs Comon No 6 Comon No 9:8	0280,.00 107000 008000	498000 053000 008000	559000	James Power ≠		

229

Co. Galway : Killyhigney Parish : Dunkellin Barony

No. of Reference in ye Alpha- bett	Proprietors Names Anno: 1641	Denominations	Number of Acres unpro- fitable	Numbr. of Acres pro- fittable	No. of profittable Acres disposed of on ye Acts	To whom soe disposed wth their Title whether by Decree, Certificate or Patent, References to ye Record thereof	No. of ye Book or Roll & of ye Page or Skin	No. of ye pûttable Acres remaining undi posed
· 1	Earle Clanrickard and St Albans	Fahy McTibbot I Qur In Fahy McTibbot Quartr Turla Comon to No 6	013000	188000	215000	Earle Clanrickard I Quar L Wo		*
2	Earle Clanrickard & St. Albans	Gortgannine & Killyhiny 2 Qu ^{rs} Turlogh Comon to N° 6	014000	310000	337000	Earle Clanrickard 2 qrs ∠ Wo		
2	Nicholas O Nelly Viccar	Gleab Land called Gortaghglisse part of ye 2 Qurs of Killihigny		002.,000	002000	G Land		
8	Walter Browne ffz Thomas	Carrownacross als Knocknecrossye ½ Qur	004000	040600	{ 040090 040090	Maw. Thompson ∠ Duke Yorke ∠ q ^r		

Co. Galway : Killelly Parish : Dunkellin Barony

1	Earle of Clanrickard & St.	Dunkellin 6 Qurs		1	791000	Earle Clanrickard 6 qrs ∠ Wo		p.110
19 19	Albans	(viz ^t) Knockrathboy i Qu ^r Ringrennane i Qu ^r Rowbehagh 3 Qu ^{rs} Carrowneaslane i Qu ^r	2900,.00	791000	791000	George ffrench ≠		P.1110
I	Earle of Clanrickard	Cargin 4 Qurs	110000	236000	236000	Earle Clanrickard 4 qrs ∠ Wo		
21	Idem John McGerrald Mc Galla)	Killylye 2 Qurs	034000	231000	237000	Earle Clanrickard 2 qr ∠ W°		
	Kelly			237000	023000	John Morgan 4	0.00	
				237.101.00	004000	Nicholas Browne ≠		
18	Earle of Clanrickard	Garranedarragh 1 Cartron		053000	053090	Earle Clanrickard 1 Car ∠ W°		
	Edmund Bourk Esq*	Carrowkeele i Qu ^r	044000	081,.000	071000 010000	Marcus Browne 4 Andw Browne 81 3-		
	Henry ffrench fiz Walter	Lebally 2 Qurs	114000	164000	164000	John Lynch ffitz Geoffry ≉		
	Walter McMoyler McHubert { Bourke fiz Moyler	Leballyconner 2 Qu ^{rs} called Ballegnoykan 1 Qu ^r & Knocanecarragh 1 Qu ^r	038000	168.,0,.00	085000 085000 083000	Sr Henry Waddington ∠ Edward ffitz Gerrald ≄ Dymphny Arthur ≄		
15		Carrowmanihine in Loughreagh Barony of the above 2 Qurs		125000	062200 062200 125000	Fdward ffitz Gerrald # Sr Henry Lynch # Redmond Bourke #		
	John McGerrald McShane McGillakelly 3 Cartrons	Cahervher als Cahirviller in Kil- tartan Barony	011000	214000				
	ffrancis Blake r Car	ibm		042000	256000	Edward ffitz Gerrald #		
				256000				
16		Caherilangy 1 Qur in Kiltartan Baro pt of Rahassney	075000	074000	\ \ \ \ \ \ \ \ \ \ \ \ \ \ \ \ \ \ \	Robert ffrench \$\pm\$ Edward ffitz Gerrald \$\pm\$		

Co. Galway : Killelly Parish : Dunkellin Barony

No. of Reference in ye Alpha- bett	Proprietors Names Anno: 1641	Denominations	Number of Acres unpro- fitable	Numbr. of Acres pro- fittable	No. of profittable Acres disposed of on ye Acts	To whom see disposed wth their Title whether by Decree, Certificate or Patent, References to ye Record thereof	No. of ye Book or Roll & of ye Page or Skin	No. of ye pfittable Acres remaining undisposed
	John M°Brien M°Teige O Heine ½ Bar Gilleduff M°David M° \ Dermod O Shaghness	Rahmoyle ½ Qur in Kiltartan Barony ibm	008000	015000	059000	Robert ffrench ≱		р.111
	Dermod O Shaghness { Teige McBryen McTeige } O Heine	ibm	007000	015000				
2	Dermot McGulladuffe McPatrick McConnellan I	Rahassane ibm	008.,0,.00	033000	033000			
	\mathbb{W}^{m} MeWilliam MeDonnogh \mathbb{M}^{n} Connellan \mathbb{I}^{n} \mathbb{I}^{n}	ibm	010,.000	043000	043000			
	Gillernew MeW m Me Donnnogh ô Connellan 1 of a Cartron	ibm in Rahassane	02000	008000	008000			
	Turlogh McBryen McBryen ô Heine & Cartron	ibm	002000	004000	004000	Robert ffrench ≰	•	
	Doñogh McShane Duffe O Connellan & Car. wanting	ibm	0030.,00	007000	007000			
	Edm ^d Darragh McIonack Bourke & wanting &	ibm	003000	007000	007000			
	ffrancis McEdmund O Heine	ibm	001.,0,.00	004000	004000			
	Coogelly McEdmund McRory ô Heine & Car Edmd McBryen McCogilly	ibm	001000	004000	004000			
	ô Heine ‡ θ Bryen McHugh McBryen		003000	008000	008000			p. 11:
	ő Heyne ¼ Čar Hughboy McOwen Mantagh ↑ O Heyne ⅙ Car	ibm	003000	008000	008000			
	John McDermot McIonack ô Cullenagh	ibm		002000	002000			
21	Rickard McTibbot Mc Hubbert & of ½ Car	Killilly ½ Quarter	002000	001000	001000	Robert ffrench ≠		
2.	James McWalter McTibbott Davoge 1 of 1 Cartron	Idem		001000	001,,0,,00			
	Henry McRickard McTibbott Davoge 1/10 of ½ Cartron	Idem	002,.000	001000	001000			
	Rickard McTibbot Mc Rickard Davoge	Idem	002000	140000	001000			

Co. Galway : Ballynecourt Parish : Dunkellin Barony

No. of Refer- ence in ye Alpha- bett	Proprietors Names Anno: 1641	Denominations	Number of Acres unpro- ffitable	Numbr. of Acres pro- fittable	No. of profittable Acros disposed of on ye Acts	To whom soe disposed wth their Title whether by Decree, Certificate or Patent, References to ye Record thereof	No. of ye Book or Roll & of ye Page or Skin	No. of ye püttable Acres remaining undisposed
291	Thomas L ^d Viscount Clanmorris William M ^c Hubert M ^c W ^m	Cregannae 4 Qurs Shanballywater	149000	453000	421000	Earle Clanrickard 3 qrs W° W m Shaw ≠		p.113
	Bourke	Qur Iland Nº 17 } parcell Nº 19 Turlagh Comon Nº 19	018000 023000	019000	141000	John Browne #		
276	Sr Richard Blake	Balleamannagh i Qu ^r Two Parcells Turlogh N° 20	125000	484000 054000 008000	409000	Marcus Lynch ≠ Robert Blake ≠		
288	Sr Rich ^d Blake	Killcamyne als Ardfree I Qu ^I Turla Comon N° 19	007000	243000	} 250000	Robert Blake #		
	Sr Dom. Brown	Coolerahy 2 Qurs	037000	074000	047000	Countiss Mountrath ∠		*
	Henry ffz Walter ffrench Esq ^r	In Coolerahy Cont No	038000	076000	053000 } 074000 105000	Jeoffry Browne ∠ John Browne ≄		
277	Earle Clanrickard	Ballynecourt 2 Qu ^{rs} vizt. Skeghnelogher als Stealeconnogher als Carrowconnogher I q ^r called Carrowmore & Moniterdovill	002000	347000				
	Sr Rich ^d Blake	In Carrowconnogher Common Nº 2:3	1 2 2	083000		Acres Sett of on ye next Side		
	Idem	In Sheeleknougher 1/96 qr						
	William M ^c Hubert M ^c William Bourke	In Sheelknougher Common N° 2 & 3	COLUMN ASSESSMENT ASSESSMENT	100000				
	Henry McWilliam Cosgrave	In Carrowconnoghr als Sheeleknough Comon N° 2 & 3	01.,0,,00	013000				p. 114
	Sr Tho: Blake	In Carrowconnough ^r Comon N° 3 & 2	01.,0,,00	030000	116.,0.,00	Robert Blake #		
	Bryen McTeige McDonnell ô Conner ½ of ½ of a θ	In Carrowconnough ^r		003000	304000	Dr Robert Gorges ∠		
	Daniell Oge M°Tho. M°Donnell ô Connor ½ of ⅓ of θ	In Carrowconnougher		005000	047000	Sr Thomas Blake Earle Clanrickard 1 qr W°		
	Rahell McOwenboy ô Connor {	In Carrowconnough ^r		003000				
	Teige McHugh ô Connor 1/96 qur	In Carrowconnough		003000				
	Katherine Ny Connor 1 of 1 of 2 of a Cartron	In Carrowconnough ^r		003.,000				
				689000			1	

Co. Galway : Ballynecourt Parish : Dunkellin Barony

	Sr Rich ⁴ Blake ² of a Qur Rich ⁴ McThomas Roe Mc	Garrane 1 Qur vizt Turla	V	1	Acres pro- fittable	on ye Acts	whether by Decree, Certificate or Patent, References to ye Record thereof	No. of ye Book or Roli & of ye Page or Skin	Acres remaining undisposed
	Rickard & q ^r Ricka McMoyler McEdmund			003000	223000 056000	223.,0.,00	Robert Blake ≠ Dr Robert Gorges ∠		
	∦ d _r				335000	J			
36	Earle Clanrickard ½ qr	Lishmalin ½ qr	**		051000	} 051000	Earle Clanrickard ½ qr W°		
	Sr Rich ^d Blake	Moylun als Inchequor ½ Qu'r	}	8000	0910,.00	} 079037 011303	Robert Blake # Robert Blake #		
84	James McHugh McTeige	Ballynecloghy I Qur Turla Comon N° 19 Idem	::	004000	141000 004000		Acres Sett of on ye next Side		4
	Callagh McTeige McHugh	Idem			011,.0,.00				
	Owen McTeige Mc Owen O Conner	In Ballynecloghy Qu*	}		0120,.00				
	Dermot McArt McOwen ô Conner	In Ballynecloghy Qur Parcell Comon to N° 19	**		0120,.00				
	John Mc Laughling Mc Murtagh & Conner }	Comon No. 19	}		026000	371000	Robert Blake ≠ Dr Robert Gorges ∠		
	Rickard McHugh McRickard ô Conner Thomas Mc Rickard Mc	In Ballynecloghy Qur Comon to No 19 In Ballynecloghy Qur	}		026000	010000	Plus		
	Turlagh ô Conner Donnogh ô Halloran 1/16 qr	Comon N° 19 In Ballynecloghy Qur			026000				
	Thomas McRickard McCahir	Comon Nº 19 In Ballynecloghy Qur Comon Nº 19	}		0260,.00				
	Cahell Me Shane Roe Me Cahell ô Connor 1/32 Qur				013000				
	Sr Richard Blake	In Ballynecloghy 2 Qu ^{rs} Two Turloghs Comon No 19	}		081000				
T.		Parcell	••		002000				

Co. Galway : Drommuckrooe Parish : Dunkellin Barony

Co. Galway : Drommuckrooe Parish : Dunkellin Barony

No. of Reference in ye Alpha- bett	Proprietors Names Anno: 1641	Denominations	Number of Acres unpro- fitable	Numbr, of Acres pro- fittable	No, of profittable Acres disposed of on ye Acts	To whom soe disposed wth their Title whether by Decree, Certificate or Patent, References to ye Record thereof	No. of ye Book or Roll & of ye Page or Skin	No, of ye pfittable Acres remaining undisposed
5	Idem	Ballinderrymore & Ballinderrybegge I Qur	5000	051000				
7	ı Cartron	Gleabe		006.,0,,00				*
	ffrancis Blake Esq ^r	Idem	003.,0.,00	040000	26. 20.20			
	John McGerrald	Idem	004000	049000	064000			
	John ffrench ffz Edmund 1/24 θ	Idem	001000	002000	004000	Jeoffrey ffrench ≠		
1683	Oliver Martin $\frac{1}{2} \theta$	Idem	002000	025090	040000)		
	William Martin ffz William $\frac{1}{2} \theta$	Idem	003000	025000	006000	Issedorus Lynch ‡ Walter Taylor Prot		
	Oliver ffz Robert ffz Peirce Lynch 1/12 of ½ Cartron	Idem	001000	002.,0.,00	030000	maner rayior riov		
5 7	Teige M° Murrogh M° William M° Gillekally	Idem	001.,0,,00	002000				
	Edm ^d M° Edmund M° William M°Gillekally $\frac{1}{\theta}$	Idem	001000	211000				
	Sr Robuck Lynch Bart 7 of Quarter	Iland Edye ½ of a Qur		099000				
	Richard Oge Perroll	Idem		113000	113000	Dr Robert Gorges ∠		
I	ffrancis Blake Esq ^r ² / ₃ θ	Rinegillane 3 θs	005000	058000)			
	Margrett Ny James Ny Gillekelly $\frac{n}{2}$ θ	Idem	005000	058000	116000	Jeoffry ffrench ≄		
3	Margrett Ny James Ny Gillekelly i Cart	Ballyvollane ½ Qu ^r		045000				p.117
	Stephen Kirwan i of a Cartron	Idem	003000	016000				
4		In Ballyvollane ½ Qur		007000	015000	Arthur ffrench ≄		
	John ffrench ffz William ½ of ½ θ	Idem	001,,0,,00	004000	063000	Arthur monon 4		
	Oliver fitz Robert ffz Peirce \ Lynch \frac{1}{8} θ	Common Nº 3	The second second second second	006000				
	Teige McMurrogh McWmMc Gallekelly & of a Cartron	Common N° 3	The second second second	006000				
	Edm ^d M°Edmund M° William M°Gillekelly & of a Cartron	Idem	SALVEY CO. CO. CO.	008000				
				092000				

Co. Galway : Drommuckrooe Parish : Dunkellin Barony

No. of Refer- ence in ye Alpha- bett	Proprietors Names Anno: 1641		Denomination	is	Number of Acres unpro- fitable	Numbr. of Acres pro- fittable	No. of profittable Acres disposed of on ye Acts	To whom soe disposed wth their Title whether by Decree, Certificate or Patent, References to ye Record thereof	No. of ye Book or Roll & of ye Page or Skin	No. of ye pfittable Acres remaining undisposed
2	David flitz John Ny ffeagh ô Lane ½ & § # wanting 1/10	Killyne ½	Quarter			019000				
	Stephen Kirwan $\frac{7}{8}$ of θ	Idem	**			028000				
	Margrett Ny James Ny Gillykelly 1/10 of ½ Qur	Idem	**			005000	068000	Arthur ffrench ≠		
	ffrancis Blake ½ Cartron	Idem	••			016000				
						068000				

Co. Galway : Killogilline Parish : Dunkellin Barony

23	Sr Robuck Lynch Baronet ² Qurs	Knocknamanagh & Carrynanclogh belonging to the Abby of Knock- moy 4 Quarters	186000	290000 }	John Morgan ∠		р.178
12	Sr Rich ^d Blake Kn ^t & fferdoragh McWillm 2 Qu ^{rs} {	Carrownaglogh i Qur }	290000	025000	Charles Morgan ‡ Nicholas Bourke ‡ Miles Bourke 4		
21	Edm ^d Bourk Esq ^r ¹ / ₃ of ¹ / ₂ Qu ^r	Imlagh ½ a Qur	045000				
	Thomas McConnor McThos Brenan & of a Cartron	Idem	024000				
	Morrogh McGillykelly & flardoragh Bourke & of & Qur	Idem	046000	139000	Richard Power # Miles Bourke 4-		
	ffardoragh McWalter Mc Hubert Bourke 2 of 1 Quarter	Idem	024000				
	4	Ballilin 4 Qrs vizt Gortnacloghy als Ballygowen 3 Cartrons	139 000]			
19	John Oge Moore Esq ^r ι θ ‡ θ	In Ballilin	031000	031000			20
20	Edmund McDavy Costelloe ½ of ¾ θ	In Gortnecloy Part of Ballilin 4 Qurs	008000	008000	Andrew Diele 4		
	John McEdmund Oge Mc Costelloe to of the Cartron Cartron	Idem	008000	008000	Andrew Blake \$		
	Henry McEdmund McCostello & of & of a Cartron		008000	008000			
	John McWalter McEdmund McCostelloe 1 Cartron & 1 Acre	Idem	008.,0,,00	008.,0,.00			p. 119
	David McWalter McEdmd McCostelloe & of & 0	. Idem	008000	008000	Andrew Blake ≠		
	Thomas McDowaltagh McCostelloe and Moyler McCowalto McCostelloe 1/10	Idem in Ballylin for the King 4 acres	003000	003000			
	of \(\frac{3}{2}\theta\)	X X	077000				
	*		1			9	

Co. Galway : Killogilline Parish : Dunkellin Barony

No. of Refer- ence in ye Alpha- bett	Proprietors Names Anno: 1641	Denominations	Number of Acres unpro- ffitable	Numbr. of Acres pro- fittable	No. of profittable Acres disposed of on ye Acts	To whom soe disposed wth their Title whether by Decree, Certificate or Patent, References to ye Record thereof	No. of ye Book or Roll & of ye Page or Skin	No. of ye pfittable Acres remaining undisposed
13	Ulick Oge M°Ulick M°Shane M°Ulick \{ of a Cartron	Ballynesragh I Car		007000	}			1
	Ulick Moyle M° Tibbot Bourke, ½ θ ½ θ	Idem		007000	027000	Andrew Blake #		**
	Shane McOge Mc William Bourke McShane 1 Cartron	Idem		013000	027000	Duke of Yorke ∠ qr		
18	John McWilliam McConnor	Shanner ½ Quarter		043000	043000	Andrew Blake ≠		
	McGillela ½ Qu [₹]				043000	Duke of Yorke ∠ qr		
17	Teige M°William M° Teige M° Gillelea	Ballymannagh }		063000				
8	Redmund McOge McRichard Bourke	Lickeene als Towerclore ½ Qu*		051000	201000	Richard Power # Duke Yorke # Oliver Martin et als #		
16	M° Richard Savage	Leggane ½ qu ^r		050000	016000	Onver Martin et als 4		
14 5 15	Rickard fiz David fiz Walter Bourke & of \(\frac{1}{2} \) Quarter Walter fiz David fiz Walter Bourk \(\frac{1}{2} \) of \(\frac{1}{2} \) Qur \(\frac{11}{2} \); W^m fiz Ionack fiz W^m Bourke \(\frac{1}{2} \) of \(\frac{1}{2} \) of \(\frac{1}{2} \) \(\frac{11}{2} \);	Gortgoen i Cartron Ballylin als Caherishancarragh 1/2 Quarter Cahirnesplanky i Cartron		037000	\[\begin{array}{c} 024000 \\ 029000 \\ 029000 \\ 037000 \end{array}	Andrew Blake # Richard Power # Richard Power # Duke Yorke # qr	*	p. 120
6 7 & 4	Bourke & of & qr 11 a: Moyler Me Rickard Bourk & of & qr 11 a: Redmd MeRickard Oge Bourke Edmd Me Henry Me Ionack	Killogillin als Knockbreaghan ½ q [‡] \ Syfin & Ballynegrew 1 Quarter	004000	051000	{ 020000 } 051000 }	Richard Power #		
	Bourke 1 Car. Morish Lynch ½ θ ¼ θ & 1/12 θ	Idem		0340.,00				
	Rickard M°Ionack M°William Bourke ½ & 1/12 of a θ	Idem		013000	052000	Moyler Bourke #		
	John Oge M° Thomas M° Shane Oge Bourke & Cartron	Idem	0290.,00	027000	007000	Countess ffingall #		
	Redm ^d Oge M ^c Redm ^d M ^c Shane ½ θ	Idem	009000	002000	014000	Earle Clanrickard & Car W		
	$\begin{array}{c} \text{ffardoragh } M^{\circ} \text{ Walter } M^{\circ} \\ \text{Hubert Bourke } \frac{1}{2} \theta \frac{2}{3} \theta \end{array} \right\}$	In Gortinasrahy & Ballynegrew		014000				
	Redm ^d McRick ^d Bourk M ^c Rick ^d Sassonagh pred ^t ½ θ	Called Cahergall		0280,.00				
				225000	J			
2	Moyler Oge Mc Moyler Mc Henry Bourke 1 Cartron & 3 & 1/12 wanting 1/7 part	Moiculla 1 Qu ¹		070000	033000	George ffrench ♯		
	Ionack McMoyler Mc Hen. Bourke & qr want 1/7	Idem		060000	091000	Sr Henry Waddington ∠		
	Ionack Mc Moyler Mc Rickd	Idem		052000	091000	Henry Bourke 4		

Co. Galway : Killogilline Parish : Dunkellin Barony

No. of Refer- ence in ye Alpha- bett	Proprietors Names Anno: 1641	Denominations .	Number of Acres unpro- ffitable	Numbr. of Acres pro- fittable	No. of profittable Acres disposed of on ye Acts	To whom soe disposed wth their Title whether by Decree, Certificate or Patent, References to ye Record thereof	No. of ye Book or Roll & of ye Page or Skin	No. of ye pfittable Acres remaining undisposed
1	Edm ^d M ^c Henry M ^c Ionack Bourk ½ q ^r	Carromannagh als Carrowmoney		051000	041,.000	George ffrench ≄		p. 121
	John Lenan $\frac{1}{3} \theta$	Idem		010000	067 0 00	Sr Henry Waddington ∠		
	L ⁴ of Clanmorris ½ q ^r ½ θ	Idem		041000	61000	5. Henry Waddington 2		
			-	102000	041000	Earle Clanrickard 1 Car & ½ Wo		
3	William M ^c Shane M ^c Thomas M ^c Couge § θ	Ballinvonin 2 qrs		026000				
	Rick ^d M ^e Thomas M ^e Shane Cooge ½ θ	Idem		019000				
	Redmund M° Thomas M° Shane M° Cooge ½ Cartron	Idem		019000	2			
	Rory als Roger Me William Me Shane ô Hoghogan ½	Idem		023000				
	& $1/12 \theta$ Lord Clanmorris 6 acres	73			010,.000	Earle Clanrickard † Car Wo		
	esteemed $\frac{1}{4} \theta$	1aem		010000	207 0 00	Sr Henry Waddington L		
	Hugh Mc William Mc Shane }	Idem		0190,.00	307000	5- Henry Waddington 2		
	William Mc Donogh Mc William Mc Shane ô Hoghogan I $\theta \ \frac{1}{4} \ \theta$	Idem		047000				
	Rick ^d M ^c Henry M ^c Rick ^d Cooge ½ Car.	Idem		019000				
	Redmund Mo Moyler Mo Rickard Cooge & Cartron	Idem		013.,0,,00				
1	Ulick Oge M° Ulick M° Shane Bourke 1/12 θ	Idem		003000				p. 12:
	John M ^c Moyler Bourke 1 }	Idem		047000		Acres Set of before		
	Walter M° Ulick M° Walter Cooge I $\theta \frac{1}{2} \theta \frac{1}{2} \theta$	Idem		072000				
	Cooge 1 0 3 0 3 0			317000				
II	Rickard Bourke ffz William Esq ^r	Carrowstillagh I Quarter of ye 4 Quarters of Ballyagarane ye other 3 Quarters in ye Parish of Iserkelly (both should be in Loughreagh ½ Baro		074000	074000	Earle Claurickard I qr Wo		
10	Henry Mc Shane Oge Bourke	Cahercoyleyer als Cregreny 1 Qur		040,.0,.00	040000			() () () () () () () () () ()
	Redmund Oge M ^c Redmund M ^c Shane Bourke I θ & $\frac{1}{2}$ θ	Idem		040000	040000			
	Ulick Oge M° Ulick M° Shane Bourke ∦ θ	Idem		009000	009000	Richard Power #		
	fferdaragh M ^c Walter M ^c Hubert Bourke ⅓ θ	Idem		009.,0,.00	009000			
	James Mc Gerrald Mc Shane	Idem		009000	009.,000			
	Oge Bourke			107000				

Co. Galway : Killogilline Parish : Dunkellin Barony

No. of Refer- ence in ye Alpha- bett	Proprietors Names Anno: 1641	Denominations	Number of Acres unpro- ffitable	Numbr, of Acres pro- fittable	No, of profittable Acres disposed of on ye Acts	To whom soe disposed wth their Title whether by Decree, Certificate or Patent, References to ye Record thereof	No. of ye Book or Roll & of ye Page or Skin	No. of y e pfittable Acres remaining undisposed
9	John Oge Me Thomas Me Shane Oge Bourk	Leekill ½ Quarter		037000	037000	Richard Power #		p. 123

Co. Galway : Killconerin Parish : Dunkellin Barony

	1 7 1 1 1 01		122 F	2 13		(D) (0) (1) 2 (W)	94 4	
41	Lord visc* Clanmorris	Rathgorgin in Athenree ½ Barony }	078000	4630.,00	463000	Earle Clanrickard 4 qrs ∠ W	[Acres]	<u>.</u>
40	Walter als Dorohan M° Ulick Oge M° Hub† Bourke	Moyode 2 Quarters in Athenree	1090,,00	364000		3		
39	Edmd Oge McEdmund Mc Ulick Bourke 1:qr	The other half of ye Castle called Carrowmorenecarragh	022000	261000	625000	Duke of Yorke 4	620	Sr William Scawen ⊗
	Onca Dourse 1.q	Carrowmorenecarragn		625000				
	Lord of Clanmorris	Killconnerin I Car whereof one Moyety Gleab		016000		*		
	The Viccar	Idem		016000	032000	Earle Clanrickard ½ Car ∠ W		
				032000				
36	Earle of Clanrickard	Ballynacoyle 5 & ½ qrs vizt Gortgevan 1 Car		059000	059000	Earle Clanrickard 1 Car ∠ W		
35	Oliver Mc Rickd Mc Thomas Bourke ½ 0	In Cappagh ½ Car		02700	027000	Andrew Blake #		p. 124
	Ionack Mc Hubert Mc Moyler Bourk & Cartron	In Cappagh the other ½ Cartron		027000	027000	George ffrench #		
42	Lord of Clanmorris	Carrane als Shartrade ½ Qur		066000	066.,0,,00	Earle Clanrickard ½ qr Wo		
44	Ino Mc Redma Ellevy Mc Hubert Bourke	Kearrownemorsagh ½ Quarter		133000	133000	James Darcey #		
50	Earle Clanmorris	Lissnadrisly & Lisslissy ½ a qr	033000	100000	100000	Earle Clanrickard ½ qr Wo		
48	Earle of Clanmorris $\frac{1}{3}$ of $\frac{1}{2}$ q^r	Ratherin ½ a qur vizt		1				
	Earle of Clanmorris $\frac{1}{3}$ of $\frac{1}{2}$ q^r	Idem	0020.,00	017000	018000	Earle Clanrickard 1 of 1 4 Wo		
	Hubert Mc Ionack Mc Tibbot Bourke ½ Cartron	Idem		015000				
	Tibot Me Ionack Me Tibot Bourke 1/9 of ½ qr	Idem		005000	036,.000	Arthur Denny 4		
	Rick ^d M ^c Moyler M ^c Rick ^d Bourke ½ ½ q ^r	Idem	002000	017000				
	Donne 3 3 d.			054000				
49	L ^d Clanmorris	Cahernalle ½ Qur	004000	061000	061.,0.,00	Earle Clanrickard ½ qr Wo		
47	Rick ^d M ^c Moyler M ^c Bourke 1 Cartron	Skehargan als Shregan ½ Quarter wanting 1/7th		036000	036,,0,.00			
	Henry Mc Moyler Mc Henry Bourke ½ Cartron	Idem		015000	015000	James Darcey #		

Co. Galway : Killconerin Parish : Dunkellin Barony

No. of Refer- ence in ye Alpha- bett	Proprietors Names Anno: 1641	Denominations .	Number of Acres unpro- ffitable	Numbr, of Acres pro- fittable	No, of profittable Acres disposed of on ye Acts	To whom see disposed wth their Title whether by Decree, Certificate or Patent, References to ye Record thereof	No, of ye Book or Roll & of ye Page or Skin	No. of ye pfittable Acres remaining undisposed
	Hubert Me Ionack Bourk	Idem		009000	009000			p. 125
	Tibot M° Ionack M° Tibot Bourke	Idem		003000	003000	James Darcey #		
46	Rick ^d M ^c Moyler M ^c Rick ^d Bourke	Caherkillin ½ Qur		026000	026000	James Darcey 4 Bryan Magenniss 4		
	Henry Mc Moyler Mc Henry Bourke	Idem		026000	006000	George ffrench # Ellin & Morriss Gibbon #		
	Dourke			052000				
45	Rick ^d M ^c Moyler M ^c Rick ^d Bourke	Sheancastle 3 of ½ qr vizt ½ in Ruin & ½ in Knockglohy 1/7 wanting in both	10000	065000	} 065000	James Darcey #		
38	John McKeadagh McWilliam Tressy 🖁 θ wanting $1/7$	Cregaturrla ½ Qu* wanting 1/7 p*		021000				
	L ^d visc ^t Clanmorris ½ θ wanting r/7th	Idm This Cartron measurd wth Killcoverin & Carran ½ quartr						
	Colla McSwinny in Right of his wife Unna Bourke ½ θ	Idem	003000	027000	096000	Walter Blake #		
	Henry Mc Redmd Mc Henry Bourke ½ θ	Idem	003000	027000				
	Redm ^d Oge M ^c Redm ^d Bourke ¼ θ	Idem		009000				
37	L ^d vic ^t Clanmorris $\frac{1}{3}$ of $\frac{1}{2}$ q ^r wanting 1/7th	Gairclone ½ Qur wanting 1/7	001000	0290,.00	030000	Earle Clanrickard ½ qr Wo		
	John McKedagh McWilliam	Idem	001000	061000	015000	George ffrench ≠		
	Trassy f of f qr wanting 1/7			090000	045000	Walter Blake #		
52	L ^d visc ^t Clonmorris	Bellanahewly 1 Quarter in Lough- reagh ½ Barony		155000	{ 155000 155000	George ffrench ‡ Earle Clanrick 1 qr W°		p. 126
	Idem 1 Qur	Ballynagyragh & Caherkinenvy 4 Quarters viz ^t]			
51		Kearowreagh i Qur		155000	155000	Earle Clanrickard I qI Wo		
43		Liasonlandoony als Lissondon ½ qr in Loughreagh ½ Barony		061,.0,.00	061,.0,.00	Earle Clanrickard ½ qr Wo		
		Cahergornan 1 Car	002,.000	012.,0.,00	012,,0.,00	Earle Clantickard I Car Wº		
	Lord Clanmorris	Trynaccoylye & Bonelydorragh		023000	033000	Earle Clanrickard I Car Wº		
22	Moyler Mc Shane Mc Ionack Bourke 1 Cartron	In Coyle 1 Cartron	002000	056000	056000	George ffrench #		
23		Garrymore als Bwolydorogh 3 of Car Comon N° 24;21		0420,.00	{ 042000 021000	Duke Yorke ∠ Walter Blake ‡	ac 42	Sr W™ Scawen ⊗

Co. Galway : Killconerin Parish : Dunkellin Barony

No. of Refer- ence in ye Alpha- bett	Proprietors Names Anno: 1641	Denominations	Number of Acres unpro- ffitable	Numbr. of Acres pro- fittable	No. of profittable Acres disposed of on ye Acts	To whom see disposed wth their Title whether by Decree, Certificate or Patent, References to ye Record thereof or Skin	No. of ye pfittable Acres remaining undisposed
34	Oliver M°Rickard M°Thomas Bourke ½ qr & β θ	Carrinduffe & Shanvallye ½ a Qu² } and ½ of a Quarter } Common N° 29	008000	046000	053000	Duke Yorke ∠	Sr W™ Scawen ⊗
	Ionack Mc Hubert Mc Moyler Bourke 3 of a Cartron	Bwolydorragh 3 of a Cartron Common N° 30	001000	017000 002000	019000	Duke Yorke ∠	Sr William Scawen ⊗
	Moyler Oge M° Moyler M° Henry Bourke ⅓ qr & ⅙ θ	Caherhenrye & Gortycorrye 1 of a qr & 1 0	0070.,00	034000	041000	Duke Yorke 4	Sr W™ Scawen ⊗
30 31	Andrew Browne ffz Oliver I Car	Garranecoyle i Cartron No. 30 Clogh Ilan		021000	023000	Duke Yorke ∠	p.127 Sr William Scawen ⊗
	Hubert M° Henry M° Hubert Bourke 1 θ	Carryglasse als Cahergovan i Car	005000 Ballinagiragh	028000	028,.0,.00	Duke of Yorke 4	I I I I I I I I I I I I I I I I I I I

Co. Galway : Lickerick Parish : Dunkellin Barony

74		Belacurhaine i q ^r in Loughreagh Barony Carnanagoihy i Cartron Clanteige i Cartron	07000	178000	178000	Earle Clanrickard 1 qr 2 Car Wo		
72 & 73 71	$\left\{ \right.$	Tullyhubain 2 qrs in Loughreagh ½ Barony Bawen 1 Quarter ffieragh 1 Quarter Losmolalorne als Lissinlaghlin ½ qr		292000	292000	Earle Clanrickard 2 qrs Wo		
	Earle of St Albans L ⁴ visc ⁴ Clanmorris	Buiackin ½ a Qur Idem	011000	057000	197000	Earle Clanrickard ½ q ^r ∠ W ^o George ffrench ‡		
75	Hubert Me Ionack Bourk	Carrownoe ½ a Qur	017000	030000	030.,0,,00	Earle Clanrickard ½ qr W•	p.	128
70	Lord of Clanmorris	Fieraghmore I q ^t	020.,0,,00	123000	123000	Earle Clanrickard 1 qr Wo		
69		Dunsandallone r Qur in Lough-	010000	136000	136000	Earle Clanrickard I qr Wo		
68		Carrowbane ½ q ^r in Loughreagh		064000	} 064000	Earle Clanrickard & qr Wo		
!	Earle Clanrickard	Cahirballynow ½ qr in Loughreagh }		064000	} 064000	Earle Clanrickard ½ qr Wo		

Co. Galway : Lickerick Parish : Dunkellin Barony

No. of Refer- ence in ye Alpha- bett	Proprietors Names Anno: 1641	Denominations	Number of Acres unpro- ffitable	Numbr. of Acres pro- fittable	No. of profittable Acres disposed of on ye Acts	To whom soe disposed wth their Title whether by Decree, Certificate or Patent, References to ye Record thereof	No. of ye Book or Roll & of ye Page or Skin	No. of ye pfittable Acres remaining undisposed
	Edm ^d M ^c William M ^c Henry Bourke 1 θ wanting 1/7	Carrownagorr & Ballynagowre 1/2		025000				
	Moyler Oge Mc Moyler Mc Henry Bourke	Common containing		001000	092000	S [‡] Thomas Newcomen ≠		
		Common containing		001000	92			
				921000				
65		Culiny ½ a Quarter			007000	Richard Martin #		
	$\left. \begin{array}{c} \operatorname{Redm^d\ Oge\ M^c\ Redm^d\ M^c} \\ \operatorname{Henry\ Bourke\ r\ } \theta \end{array} \right\}$	Idem		037000	031000	John Shea #		
		Common Nº 65		001000	038000	Sr Thomas Newcomen \$		
				0380,.00	J			
64	Moyler Oge McMoyler Mc Henry Bourke	Ballinacreggy als Isherclerhaine		122000				н
61		Caheraninra 1½ acre are Gleabe						
		Cahirdavaine \$ of a qr Ballincreggy ½ qr }	024000	068000				
		Gortnatinlea 1½ acre			208000	Sr Thomas Newcomen 4		
	Ionock Mc Moyler Mc Rickard Bourke 3 qr wanting 2 acres	ibm	016000	041000	060000	John Shea #		
	Ionk Mc Moy Mc Hen. Bourk	ibm	008,.0.,00	025000				
			-	256000				
62		Derryhuahoyibeg ½ Qur	1 1 2)			p.129
	Moyler Oge M ^c Moyler M ^c Hen. Bourke 1 θ		010000	036000	078000	Sr Thomas Newcomen # Richard Martin #		
63	Ionack Mc Moyler Mc Henry Bourke I 0	ibm	018000	043000	032000	Henry Bourke 4		
				079000				
53	Earle of Clanrickard	Derryhuahoylmore als Derryhowermore ½ qr	0460,.00	090000	090000	Earle Clanrickard ½ q ^r W°		
55		Lehcoyle 1 Cartron	001000	053000	053000	Earle Clanrickard I Car W°		

Co. Galway : Lickerick Parish : Dunkellin Barony

No. of Reference in ye Alpha- bett	Proprietors Names Anno: 1641	Denominations	Number of Acres unpro- ifitable	Numbr, of Acres pro- fittable	No. of profittable Acres disposed of on ye Acres	To whom soe disposed wth their Title whether by Decree, Cartificate or Patent, References to ye Record thereof	No. of ye Book or Roll & of ye Page or Skin	No. of ye pfittable Acres remaining undisposed
)	Lickerrigg 2 Qurs			1			
54	Doroghan M ^e Ulick Oge Bourke ½ θ	In Crossderry	006000	017000		Duke Yorke 4		
	Teige Me William Oge O Shaghnesse $\frac{1}{2}$ θ	In Crossderry	006000	017000 022000 023000	017000	Duke Yorke 4		Sr William Scawen ⊗
57	James Oge M° Hugh O Shaghnessey I θ½ θ	In Classeganny ½ qr	022000	072000 024000 023000	072000 024000 126000	Duke Yorke ∠ Walter Blake ≠		
	}	Gleab called Culla part of Glashe- ganny		001,,0,,00	001000	C Land		
	Dermot als Gilladuffe Me Teige Me William O Shaghnussey ½ θ	{In Chasheganny	011000	036000	036000	Duke Yorke ∠		Sr William Scawen ⊗
56 58	Murtagh M ^c Teige M ^c William O Shaghnussy ½ θ	In Chasheganny ½ q ^r In Chasheganny Cartron	003.,000	008000	031000	Duke Yourke ∠		J
59	Mlaughlin M ^c Bryen M ^c William ô Shaghnussy ½ θ 1/12 θ	In ye $\frac{1}{2}$ of a θ called Cahower	15000	023000	0230.,00	Duke of Yorke ∠ qr		
60	Le visct Clanmorris 1 qr	Culdona		080000	085000	Earle Clanrickard ½ qr W		p.130
				369000				

Co. Galway : Oranemore Parish : Dunkellin Barony

15 11 12	Earle Clanrickard	Oranemore & Maniduffe 4 Qu ^{rs} viz ^t Gortnapora 1 q ^r Glanskale als Glankeele 1 quarter Carna- monish 1 q ^r Cregreah 1 Cart Knockoran 1 q ^r & Monyduffe 1 Quart ^r	534000	614000	032000	Dr Robert Gorges Moniduffe ∠ Donnogh Kelly ∠	
	$ \begin{array}{ccc} \text{fflorence} & \text{Nelly fitz fflorence} \\ \mathbf{z}/6 & \boldsymbol{\theta} \end{array} \right\}$	ibm	009000	013000	614000	Earle Clanrickard 5 qrs	
	Edmund Roe M° Walter Bourke $\frac{1}{\theta}$ θ	ibm	004.,0.,00	007000			
	William M° William M° Edm ^d Bourke ½ θ	ibm	006000	644000			
14	Earle of Clanrickard	Monymore 2 qrs	221.,000	326000	326000	Earle Clanrickard 2 qrs Wo	p. 131
7	John Blake als Cadell	Kiltullagh 2 Quartrs Mamdane 2 Qr }	158000	201,.0,,00			
	Nicholas Blake alias Caddell q q r	ibm	158000	403000	403.,0,,00	Hugh Molloy ≠	
		Moynadane 2 Qurs (ante					

Co. Galway : Oranemore Parish : Dunkellin Barony

No. of Refer- ence in ye Alpha- bett	Proprietors Names Anno: 1641	Denominations .	Number of Acres unpro- ffitable	Numbr, of Acres pro- fittable	No. of profittable Acres disposed of on ye Acts	To whom soe disposed wth their Title whether by Decree, Certificate or Patent, References to ye Record thereof	No. of ye Book or Roll & of ye Page or Skin	No. of ye pfittable Acres remaining undisposed
10	Nicholas ffz Nicholas Ashy	Garranespigidane 2 Quarters	43000	198000				
18	David Ballagh fiz John fiz Rick ^a Bourke I θ & $\frac{1}{4}$ θ	In Rabane	004000	037000	014000	Richard Martin Hugh Molloy		
9	John Lynch ffz Anthony ½ Cartron	In Ardane Ilin	024000	023000	106000	John Morgan L Plus		
9	Rickard Mc Ulick Mc Rickd Bourke 1 0 1 0	Ardaneven & Tuorin	034000	034000				
	Henry Mc Tibbott Mc Davy Bourke 3 0	of Polpoy	034000	0340,.00	}			
9	Edm ^d M ^c Tibot M ^c David Bourke ‡ θ	Ardaneevin & Tuorin	001000	007000				
	Hubert Duffe Mc Rickd Mc David Bourke 1 0	Idem	002000	014000		*		
18	John Oge M° Bryen O Kerney	In Rabane		003000				
10	Mathew Keating & Hugh ffallon Me Donogh 1 of a parcell called Drominey	In Garranspiggidane	001000	355000				
16	Ulick Mc Moyler Mc Rickard Bourke	Rinville 2 Quarters called Caher negaron	10,.000	099000	}			p. 132
17	½ q ^r wanting 1/9 part	Turla Comon No. 17 & ½		003000				
	Andrew Lynch flitz William $\{$ I θ wanting I/9 part $\{$	Parcell	005000	049000				
	2	Turla Comon Nº 17 & 1/2		001000				
	William Mc Hubert Mc { William Bourk 1/3 1/2 qr	Idem called Toberandan	003000	037000				10
	Tibot Me Sheron Me S	Turla Comon Nº 17 & ½ Idem in Rinville		001000	098000	Robert Blake #		2
	Redmund Bourk 1/3 1/2 qr	Turla Common Nº 17 & ½	3431.41.193	001000	398000	Dr Robert Goges ∠		
	Sr Robuck Lynch r θ {	Idem Turla Comon Nº 17 & ½		059000				
	Thomas McDavid McThomas { Bourke 1/2 1/2 qr	In Rinville 1 & $\frac{1}{2}$ q ^r Turla Common No. 17 & $\frac{1}{2}$	100	037000				
	Andrew Tyerny M° Rickd { M° Teige I θ	in the ½ qr Turla Comon No. 17 & ½		059000				
	Edm ^d M ^c Henry M ^c Rick ^d Bourk ½ of ½ q ^r		003000	037000				
	Hubert boy Mc Henry Mc {	called Gortnerahardy I θ Turla Comon N° 17 & $\frac{1}{2}$	20,000,000,000,000,000	053000				
	Edmund M ^c William M ^c John Bourke ‡ θ	called Gortatomkin	001000	018000				
				496000				

Co. Galway : Oranemore Parish : Dunkellin Barony

No. of Refer- ence in ye Alpha- bett	Proprietors Names Anno: 1641	Denominations	Number of Acres unpro- ffitable	Numbr. of Acres pro- fittable	No. of profittable Acres disposed of on ye Acts	To whom see disposed with their Title whether by Decree, Certificate or Patent, References to ye Record thereof	No. of ye Book or Roll & of ye Page or Skin	No. of ye pfittable Acres remaining undisposed
19	Jn° Lynch ffz Anthony Oliver Grome ffz Martin Jn° M°Walter M°Rickd Bourke Redmd M°Walter M°Thomas Bourke	Roscam i Qur ½ this qr in Gallway Liberties i \theta & \frac{2}{3}\theta \\ \frac{2}{3}\thet	024000 025000 018000 018000 018000	071000 034000 069000 033000 046000 046000	045000	John Whaley ∠ Bipp of Meath et als ∠		p. 133
			152000	332000]			
2		Carrowbrowne $\frac{1}{2}$ q ^r the other $\frac{1}{2}$ q ^r infra	147000	055000	} 055000	Jeoffry Browne #		*
13		Oranbegg 4 Qurs Parcell of ye Abby of Knockmoy			244000	James ffrench ≠		
	Sr Rickard Blake 2 Quarters		435000	366000	366000	Robert Blake #		
	Sr Robuck Lynch 2 Quarters	ibm	435000	365000	121,.0,.00	Plus		
			2	731000				
		Killoghter ½ qr this is ye other ½ qr of Carrowbrown	98000	037000	0550.,00	Earle Clanrickard by ye \ \frac{1}{2} qr W name of Ballyandowla \}		
	Sr Dominick Brown & & ½ qr	ibm called Gortepory	049000	018000				
31 32	Sr Thomas Blake I qr	Menlagh 1 Quarter	768000	118000	} 118000	Sr Thomas Blake #		
5 6	Andrew Brown ffz Dominick 5θ and $\frac{1}{2}$ the Castle	Killin 2 Quarters in ye new Liberties of Gallway	071000	066o00 125o00	138000	Sr Henry Lynch # Hugh Molloy #		
	Tibbot McCollo Bourke 3θ & $\frac{1}{2}$ the Castle	ibm	034000	275000	191,.0,.00	ffran: Browne 4		
4	Cr Dobust I - 1	Ballybret r Qur						p. 134
1	Sr Robuck Lynch 3 Cartrons & 1/12 of a θ			088000				
5				076000	028000	Richard Martin # Sr Henry Lynch #		
	Tibot Me Collo Bourk 1/7 of	ibm	0080,.00	047000	180000	B of Meath et als 4		
	took Me Cono Bourk 1/7 of t	ibm ,.	003000	017000	020000	ffran: Browne 4		
				228000)			
	Earle of Clanrickard 1 qr	Tireleenn 1 Qur	200 0 00	120 0 00	720	Earle Clanrickard 1 qr Wo		
	100 M 100 M 100	Castlegare old Libties	300000	130000	13000	Earle Clanrickard 1 q Wo		
4		Carrowgariffe 1 qr in ye new)	042000	095000	095000	The second of th		
		Liberties	112000	037000	} 037000	Earle Clanrickard 1 qr Wo		
1	Idem	Pollgare & Corveigh ½ Qur	038000	046000	046000	Earle Clanrickard ½ qr Wo	1	

Co. Galway : Oranemore Parish : Dunkellin Barony

No. of Refer- ence in ye Alpha- bett	Proprietors Names Anno: 1641	Denominations	Number of Acres unpro- fitable	Numbr. of Acres pro- fittable	No. of profittable Acres disposed of on ye Acts	To whom see disposed wth their Title whether by Decree, Certificate or Patent, References to ye Record thereof	No. of ye Book or Roll & of ye Page or Skin	No. of ye pfittable Acres remaining undisposed
28 8	Michaell Lynch ffitz { Steephen	Collagh 2 Qurs in Knockvoyle- drishah qr in Glanbolle qr	090000	049000 081000	130000	E. Clanrickard W°		
32		Gortacalla I Cart of Killeighter que quantitie	307000	029000 148000 069000	029000	Earle Clanrickard I Car W° John Whaley ∠ George ffrench ≠ Earle Clanrickard 3 Car W°		
Í	Earle of Clanrickard 10 1/100 Ulick McRickard McMoyler Bourke 1 of 1 of Quarter	Killcriste and Gortnamakan I Quarter }	009000	049,.000		Acres Sett of on ye next Side		

Co. Galway : Killechriste Parish : Dunkellin Barony

L ^d visc ^t Clanmorris	ibm	006000	030000	072000	Earle Clanrickard 3 Car & 3 W	p. 153
Edmund McHenry McIonack } Bourk § of θ	ibm called Reskneclea	006000	030000	074000	David Power ≄	
Morrish Lynch $\frac{1}{3} \theta$	ibm	003000	015000	018000	Richard Martin ≠	
$\left. \begin{array}{ccc} \text{Richard} & \text{M°Ionack} & \text{M°} \\ \text{William Bourk } \frac{1}{3} \; \theta & \end{array} \right\}$	ibm in Tenile	003000	015000			
Ionack Mc Hubert Mc Edmund Bourke & 0	ibm	003000	015000			
			164000			
Earle of Clanrickard 1 qur	Ballingarry 2 Qurs vizt Cloghmoyle I qur and Gortroe I qur I qur of these quarters is in ye Parish of Killconwickny in the ½ Barony of Loughreagh		0360,.00			
John Lennan 1 θ	ibm Cloghmoile		027,.000	049000	Earle Clanrickard i Car ∠W°	
Ulick Mc Rickard Mc Moyler Bourke & quarter	ibm Cloghmoyle		018000			
Morish Lynch $\frac{1}{3} \theta$	ibm Cloghmoyle		009000	165000	Patrick Bellew #	
Ionack Mc Hubert Mc Edma Bourke & qr	ibm Cloghmoyle		018000			
John Lennan Mc Brien 1	ibm in Gortroe		014000	}		
Cartron Thirlagh Lennan ffitz Brien	ibm in Gortroe and Ballingarry		013000			
Lord viset Clanmorris 1	ibm in Gortroe		013000			
James Lynch ffz Rowland { ffz Peirce ½ θ	ibm in Gortroe and Ballingarry		0130.,00			p. 136
John Me Redmund Me Redmund Bourke 1 qr	ibm in Ballinegarry	00010	053000		Acres Sett of before	
			214000			

245

Co. Galway : Killechriste Parish : Dunkellin Barony

No. of Refer- ence in ye lpha- bett	Proprietors Names Anno: 1641	Denominations	Number of Acres unpro- ffitable	Numbr. of Acres pro- fittable	No. of profittable Acres disposed of on ye Acts	To whom soe disposed wth their Title whether by Decree, Certificate or Patent, References to ye Record thereof	No. of ye Book or Roll & of ye Page or Skin	No. of ye pfittable Acres remaining undisposed
8		Ballychiddy 1 q ^r)			×
	Edmund McHenry McIonack Bourk 1 0 3 0	Idem	007000	0450,.00				
	Morish Lynch $\frac{1}{3} \theta$	ibm in Ballychiddy	001000	009000				
	Earle of Clanrickard $\frac{1}{3} \theta$	ibm	001000	009000	050000	Countiss of ffingall #		
	John Lennan M ^c Brien $\frac{1}{6}$ θ	ibm		005.,0,.00	040090	Maw: Thompson ≠		
	Rickard Me Ionack Me William Bourk & 0 & 0	ibm called Gortnkirk	0040,.00	013000	018000	Earle Clanrickard r Car W° Duke of Yorke \angle q ^r		
	Moyleroge M ^c Moyler M ^c Moyler Bourke ⅓ θ	ibm	001000	009000	105,,0.,00	Duke of Torse = q		
	La visct Clanmorris	ibm	001000	009000				
	Ulick M° Rickard M° Moyler Bourk ⅓ θ	ibm	001000	009000				
				108000				
6		Coilebaghla ½ qr			i i			
	Earle Clanrickard I θ	ibm	019000	028000				
	Lord viscount Clanmorris	ibm	0120.,00	029000	057000	Earle Clanrickard ½ qr Wo		
	I Cartron			057000				
4	Earle Clanrickard 2 qrs	Ballinchurra 2 qrs in Loughreagh	158000	348000	{ 348000	Earle Clanrickard 2 qrs Wo		p.137
5	Sr Richard Blake r qr	Gortnacannagh i Quarter Cont N° 5 }	330000 013000	169,.000] 171000	Peeter Power #		
				171000				
10		Killine & Poleboy 2 qrs whereof ½ qr in ye Parish of Killennan						
	Hugh M° Brien M° Hugh O \ Moeny 3θ & ½ θ & ½ of ½ θ }	ibm all but I/Io Castle	017000	100000				
	John Lennan I $\theta & \frac{1}{2} \theta$	ibm	009000	041000	} 165000	Duke of Yorke∠		Henry Pierce ⊗
	Keavas M ^c fflorence M ^c Keavas Tully $\frac{1}{2} \theta \frac{1}{8}$ of $\frac{1}{2} \theta$	ibm	003.,0,,00	016000	103	Duke of Total		Titaly Titles &
	Rickard Me Tibot Me Red- mund Bourke 10 1/10 of 10	ibm	001000	008000			1 - 1	
				165000				
9	Rickard M° Hubt M° Ulick Bourk ½ qr	Kearrowbegg r q* in Loughreagh }		039000)			
	Walter als Doraghan M^c Rickard Bourk $\frac{1}{2}\theta$	ibm		010000	039,.0,.00	Nathaniel Hurd &c. 4	39 ac 3	
	Ulick Curragh Bourke Esq ^r	ibm		010,.0,.00	039000	Dudley Peirse Miles Bourke #		
	Moyler Mc Shane Mc William Mc Hubt Bourke	ibm		019000				
				078000				

Co. Galway : Killora Parish : Dunkellin Barony

No. of Refer- ence in ye Alpha- bett	Proprietors Names Anno: 1641	Denominations	Number of Acres unpro- ffitable	Numbr. of Acres pro- fittable	No. of profittable Acres disposed of on ye Acts	To whom soe disposed wth their Title whether by Decree, Certificate or Patent, References to ye Record thereof	No. of ye Book or Roll & of ye Page or Skin	No. of ye pfittable Acres remainin undisposed
20	Earle of Clanrickard	Rowroe i Quarter Rowbegg i Quarter	026000	595000	5970,.00	Earle Clanrickard 2 qrs Wo		p. 138
18	Idem Earle	Garrannikoll 1 Quarter	009000	092000	} 092000	Earle Clanrickard i qr Wo		
19	Idem	Leccarrow ½ Qur	015000	056000	} 056000	Earle Clanrickard ½ qr Wo		
26	Idem	Lisnaghouse 1 Cartron in Killcoan }		026,.000	} 026000	Earle Clanrickard i Car Wo		
15	Idem	Bellanamaniny 1 Quarter in Kill- coan 4 qrs more Gleabe i bd		089000	089000	Earle Clanrickard 1 qr W° C Land		
	Idem	Lissoaregem als Lissonorgan	21	051000	} 051000	Sr Henry Waddington ∠ Earle Clanrickard ½ qr Wo		
14	Idem	Lissiloghra als Lissilorgan ½		051000	} 051000	Earle Clanrickard ½ qr Wo		
II	Idem	Carrowkeele i Qur in Cahervile 4 qrs vizt Ballymore i Qur Ballinmony i Qur Caherdangin i Qur	175000	989000	98900	Earle Clanrickard 4 qrs Wo		
16	Conly Tully	Carrnantomas i Cartron in Killora		022,.0,.00	{ 022000 022000	Earle Clanrickard i Car W° John Shea ‡		
12	L ^d visc ^t Clanmorris ² / ₃ θ	Killora ½ a Quarter		028000	028000	Earle Clanrickard 🖁 Car Wo		
	Edm ^d M ^c Henry M ^c Ionacke Bourke ½ θ Thomas M ^c Ulick M ^c Moyler Bourke ½ θ	ibm in Killora		011000	011000	Sr Henry Waddington ∠		
	Edm ^d M ^c Hubert M ^c Edmund Bourke ½ of ½ a Cartron	ibm		007000	007000			p. 139
	Thomas O Money or the Heires of Davy Me Red-mund Oge Bourke 3 of 1 a Cartron	ibm		014000	014000	Sr Henry Waddington ∠		
21	John M° William M° Connor M° Killilea r q²	Killcuane I Qur in the 4 Qurs of Killcoan	ŏ13ooo	129000	129000	Charles Morgan 4		
10	Moyler M ^c Moyler M ^c Shane Shoy ½ q ^r	Ballymoglish als Ballymoglasse	005000	162000	1			
	Rickard M ^c Shane M ^c Edmund Shoy $1\theta \frac{1}{2}\theta$	ibm		122000	324000	Dymphna Arthur et als #		
	Redmund M ^c Edm ^d M ^c Shane Shoy $\frac{1}{2} \theta$	ibm	001000	040000	001000	John Shea #		
			la .	324000		1		

Co. Galway : Killora Parish : Dunkellin Barony

o. of Refer- ence n ye lpha- bett	Proprietors Names Anno: 1641	Denominations	Number of Acres unpro- ffitable	Number, of Acres pro- fittable	No. of profittable Acres disposed of on ye Acts	To whom soe disposed wth their Title whether by Decree, Certificate or Patent, References to ye Record thereof	No. of ye Book or Roll & of ye Page or Skin	No. of ye pfittable Acres remaining undisposed
13		Aggard 1 Qu ^r in Killtartan Bar ^o			1			
	Morrish Lynch $\frac{1}{2} \theta \& \frac{1}{4} \theta$	ibm	017000	056000				
		Common Nº 13	000000	002000				
	$\begin{array}{c} \operatorname{Edmund} \operatorname{M}^{\circ}\operatorname{Henry} \operatorname{M}^{\circ}\operatorname{Ionack} \\ \operatorname{Bourk} \ \frac{1}{2} \ \& \ \frac{1}{4} \ \theta \end{array} \right\}$	ibm	017000	055000	299000	Sr Henry Waddington ∠		
	Tirlogh M° Coggilla ô Heyne $\left\{\begin{array}{cccc} 1 & \theta & \mathbf{k} & \mathbf{k} & \theta \end{array}\right.$	ibm ½ yº Milli }	028000	993000				

Co. Galway : Ardrahin Parish : Dunkellin Barony

Earle of S [‡] Albans {	Ardrahen i Qur Common Nº 43 parcell Nº 36	0640.,00	262000 0060.00 0590.00 327000	059000 268000	Oliver Martin ≠ Earle Clanrickard i q W°	p. 140
Idem	Carrowgarrow 1 Qu ²	067000	209000	209000	Earle Clanrickard 1 qr Wo	
Idem 2 qrs & 3 θs	Cargeclary 3 qrs Cregcley 2 qrs No 29 Clogley No 19	045000	221000 015000	236000	Earle Clanrickard 2 qrs 3 Car Wo	
Constance M° Shane M° Voghny M° Gillekelly I	called Caherkrea	011000	006000	006000	Oliver Martin #	
$\begin{array}{c} RickardM^oThomasM^oRick^d \\ Bourke\frac{1}{2}q^r \end{array} \bigg\{$	Kingeltagh part of Ballymeacrath		056000	056000	John Morgan ∠	
Edmund Bourke	Ballinrath 3 qrs vizt Castle Qur Cirowroge ½ qur Rathmoile I qur Knockanenartan ½ quarter N° 43	280000	333000	004000	Donnogh Kelly ∠ Alex* Piggott ∠	
Idem	Cullenagh 1 Qu ^r	035000	081000	081000	Oliver Martin et als ≠	
John Oge M° William M° Shane Oge Bourke 4 Qurs	Cloghrokey 4 qrs vizt Carne I qur Coologh als Killogg I Qur Leggan I Quartr Tonahy I Quarter	074000	325000	162000 115000 055000	Sr Henry Waddington ∠ Donnogh Kelly ∠	
John Oge M° William M° } Shane Oge Bourk	Fedane 2 Qurs	018000	060000	060000	Donnogh Kelly 4	

Co. Galway : Ardrahin Parish : Dunkellin Barony

No. of Reference in ye Alpha- bett	Proprietors Names Anno: 1641	Denominations	Number of Acres unpro- fitable	Numbr. of Acres pro- fittable	No. of profittable Acres disposed of on ye Acts	To whom soe disposed wth their Title whether by Decree, Certificate or Patent, References to ye Record thereof	No. of ye Book or Roll & of ye Page or Skin	No. of ye pfittable Acres remaining undisposed
	George Yelverton in right of his wife Kate Yelverton als Donnellan $\frac{1}{2}$ θ	Carrowmorrogh ibm	011000	019000				p. 141
	$ \begin{array}{cccccccccccccccccccccccccccccccccccc$	<i>ibm</i> N° (43) } · · · · · ·	011000	019000	082000	Nathaniell Hurd ∠		
	Edward ffz Edmund Brown $\frac{1}{2}$	ibm	011000	0190,.00	}			
	Conly Tully and his wife Mary Tully $\frac{1}{2} \theta$	ibm	011000	019000				
	William Oge M° William M° \ Shane Oge Bourke ½ θ	Rathcroskry I Qur Nº (43)	012000	034000	194000	Dymphna Arthur et als≠ John Shea≠		
	Moyler M° Shane M° Ionacke Bourk 1 quarter	ibm		154000	1940,.00	Sr Henry Waddington ∠		
	Sr Robuck Lynch	Roanemore r θ		026000	026000	Oliver Martin et als #		
	Earle of S [†] Albans	Mannyn i Qur parcell		134000	139000	Earle Clanrickard 2 qxs Wo Sx Henry Waddington L		
	Edmund Bourke $\operatorname{Esq}^{\mathfrak{r}} \frac{1}{2} \operatorname{q}^{\mathfrak{r}}$	Rathbanemore & Rathbane 2 Qurs viz ⁴	013000	057000	057000	Charles Morgan #		
		In Rathbanebeg	006,.000	006000	{ 006000 006000	Charles Morgan # firan Browne 4-		
	Edmund Oge Mc Edmund Mc Ulick Bourke I qr	In Rathbanemore	017000	076000	} 076000	Charles Morgan \$\pm\$		
	Ionacke Mc Thomas Bourke I θ $\frac{1}{2}$ θ	In Rathbanebeg	018000	019000	019000	Charles Morgan ≠		p. 14
	Ulick Carragh Bourk Esq ^r	Moninacoggily als Monine r q ^r in Loughreagh ½ Barony		155000	- { 155000 155000	John Hawes L Duke Yorke L W		Sr William Scawen ⊗
	Earle of Clanrickard $\frac{1}{2} \theta$.	. ibm	003000	021000	021200	Oliver Martin et als #		
	S^{x} Robuck Lynch $rac{1}{2}$ $ heta$. ibm	. 002000	022000	021200	Earle Clanrickard ½ Car Wo		
	Ulick Carragh Bourke ½ qr	Greanagh I Qur in Loughreagh	007000	071000	070200	Morriss Thompson &c∠		
	Garrett Mc Hubert Bourke	ibm	007000	070000	070200	Anthony McCooge W	8.	
	Ionk Me Tho Bourk Esqr	Ballenrowany 1 q [†] in Loughreag	099000	094000	\{\ \ 047000 \\ 047000 \\ \ \ \ \ \ \ \ \ \ \ \ \ \ \ \	Duke Yorke ∠ gw Maw Thompson ∠		William Scawen ⊗

Co. Galway : Ardrahin Parish : Dunkellin Barony

No. of Refer- ence in ye Alpha- bett	Proprietors Names Anno: 1641	Denominations	Number of Acres unpro- ffitable	Numbr. of Acres pro- fittable	No. of profittable Acres disposed of on ye Acts	To whom see disposed wth their Title whether by Decree, Certificate or Patent, References to ye Record thereof	No. of ye Book or Roll & of ye Page or Skin	No. of ye pittable Acres remaining undisposed
	Moyler Mc John Mc Ionacke Bourke ½ qr	Ballanagh i q²	012,.000	055000	055000	Peeter Blake ‡	4-1	
	Sr Richard Blake ½ qr	ibm	012000	055000	055000	Garrett Moore∠		
	Sr Richd Blake 1 qr	Corbally I QuI and ½ qI in Lissine ibm	380ooo 370ooo	242000 025000 002000	267000	Garrett Moore∠ Peeter Blake Richard Martin #		
	Redmund M° Shane M° { Redmund Bourk 1 θ	In Lissine ½ q ^t	062000	049000				p. 14
	William ffitz Rickd ffitz Hubert Bourk 1 Cartron	ibm Parcell Comon Nº 13	061000	048000	105000	John Hawes 4		
	John Oge M. William M. Shane Oge Bourk ½ qr	Sunnagh ½ Qu [†] in Kiltartan }	0180,.00	042000	} 042000	Oliver Martin ≠		
	Bpp of Clonfert	Knivina als Killmonine I Qu' }	050,.0.,00	135000	139000	B of Clonfert I qr		
	Ionacke M° Thomas Bourke Esq ^r 1θ & ‡θ	Rathaulwaine als Rathanlane 2 θ wanting $\frac{1}{8}$ of a θ	016000	059000	091000	Oliver Martin ≄		
	John Oge M° W M° Shane Oge Bourke ½ θ ½ θ	ibm	006000	032000	032000	ffran Browne 4		
	Ionack Mº Thomas Bourke { Esquire 1 qr	Tullyery i Qur No 40	047,.000	143000 006000	149000	Oliver Martin ≠		
	Ionack Mc Thomas Bourke S	Ballenvaraskala r q² in Kiltartan Baro	44000	097000	{ 097000	Oliver Martin #		
	Idem	T No T		047000	047000	Oliver Martin #		
	Earle of St Albans	Ballimarckaghanimore 2 qrs in Kiltartan Baro	006000	097000	{ 097000	Earle Clanrickard 2 qr W°		
	Edmd Bourke Esqr 1 qr	Caherduffe 1 Qu'		055000	7 055000	Donnogh Kelly ≠		
	Cosny Me Rickard Me Cosny Me Gillekelly 1 of 1 qr	ibm	016000	016000	016000			p. 1.
	John Oge McWill m Mc Shane Oge Bourke 1 qr 1 qr	ibm	0480,.00	048000	048000	Donnogh Kelly #		

Co. Galway : Ardrahin Parish : Dunkellin Barony

of ier- ce ye ha- tt	Proprietors Names Anno: 1641	Denominations	Number of Acres unpro- flitable	Numbr. of Acres pro- fittable	No. of profittable A res disposed of on ye Acts	To whom see disposed wth their Title whether by Decree, Certificate or Patent, References to ye Record thereof	No. of ye Book or Roll & of ye Page or Skin	No. of ye pfittable Acres remaining undisposed
	Henry Me Tibbot Me Moyler { Bourke ½ Cartron	Ballymarkaghanebeg I Qur in Kiltartan ½ Barony		007000				
	George Yelverton in right of his wife Kate Yelverton als } Donnellan 3 \theta \frac{1}{2} \theta	ibm		053000	060000	John Morgan L		
	Donnellan 3 V 2 V			060000				
				5				
	George Yelverton in right of his wife Kate Yelverton als Donnellan 5 θ ^s	Ballymackduffe 2 qrs	011000	164000				
	Conly Tully & Mary his Wife $\begin{cases} 1 & \theta \end{cases}$	called Lissmolatery		086000	202000	Charles Morgan #		
	Edward ffz Edmund Browne	called Lissmolatery	002000	033000	009000	John Shea≠		
	I Cartron \int Sr Richard Blake I θ	called Cahernicky	002000	033000	072000	John Morgan Z		
	o mand bank iv	cancer Gallerinery	002.10.100	316000	013000	George ffrench #	-	
					J			
	Rog ^z O Shaghnessy 2 q ^{zs}	Ballenduffe 2 Qurs	069000	145000	145000	W™ Oge Shaghnussey ‡		10
	George Yelverton in Right of his wife Kate Yelverton als }	Ballyglary als Ballycleara ½ qr in \		073000	60000	John Killekelly #	4	
	Donellan ½ qr	Kiltartan Barony			013000	George ffrench \$		
	Earle of St Albans 1 qr	Rathine 2 Qurs	. 003000	176000	7 176000	Earle Clanrickard 1 qr W°		I
	John Oge Me William MeShane Oge Bourke 1 qr	ibm	. 004000	070000	042000	Bryan Killekelly ≠		
	Donnogh M ^c Teige Enorgus M ^c Gillerna 1 θ	ibm		054000	018000			
	Dermod Oge ô ffahy I θ .	. ibm		054000	024000 5	John Killekelly ‡ John Bourke ‡ ffran Browne 4		
				354000				
		Crannagh r q ^r rθ in Kiltartan Barony						
	Hugh boy Mo Hugh Owen Mantagh ô Heyne I Cartron	called Knockroe .	. 005000	028000				
	Connor M°Brien M°Hughboy ô Heyne 1 θ	called Logharny	. 005000	028000				
	Bryen M° Hugh M° Bryen o Heyne I θ	called Gortenure	. 005000	028000		q* Bipp Clonfert Augmentacon		
	George McEdmund McOwen δ Heyne r θ	called Fearenmenterspellane .	. 005000	028000				
	Oliver Martin Esqr I θ .	. called Gortenesen	. 005000	0280,,00				
				140000				

Co. Galway : Ardrahin Parish : Dunkellin Barony

	Proprietors Names Anno: 1641	Denominations	Number of Acres unpro- fitable	Numbr. of Acres pro- fittable	No. of profittable Acres disposed of on ye Acts	To whom see disposed wth their Title whether by Decree, Certificate or Patent, References to ye Record thereof	No, of ye Book or Roll & of ye Page or Skin	No. of ye phttable Acres remaining undisposed
1		Sessye I Quarter in Kiltartan Barony)			
1	Hugh Boy McHugh McOwen Mantagh ô Heyne r θ viz ^t ffert $\frac{1}{2}$ Cart & Laghtien $\frac{1}{2}$ θ	ibm	019000	057000		Acres Sett of on ye next Side		*
f	Horence M ^c fflorence M ^c Bryen ô Heyne ½	called Loughanleigh	009000	028.,0.,00				p. 14
3	Bryen M° Hugh M° Bryen ô Heyne ½ θ	called Gortetobber	009000	028000	064000	Henry Ivers Sesse L	x l	
f	florence M° Bryen M° Bryen δ Heyne ½ θ		009000	028000	024000	S ^z Henry Waddington ∠ Roger O Shaghnussey ≠		
1	Brien ô Heyne M° fflan M° } Hugh boy ½ θ		009000	028000				
(Oliver Martin Esq ^τ I θ		019000	057000				
				226000				
	Had be Walled Walled	Knockaloydegain 2 Cartrons wanting ½ of ½ of θ in Kiltartan		*	1			
1	Hugh boy M° Hugh M° Owen Mantagh δ Heyne $\frac{3}{4}$ θ & $\frac{1}{4}$ of the Commons	ibm	009000	035000				
1	fflan als fflorence McEdmund } 6 Heyne 3 of 1 if a Cart	ibm	0030.,00	010000	092.,000	Bryan Killkelly ‡		
1	Bryen M ^c Hugh M ^c Bryen δ Heyne ½ θ	ibm	003000	012000				
	Oliver Martin Esqr 3 of 1 ye Commons	ibm	009000	035000				У.
				092000				
		Caherglossain 3 θs in Kiltartan Barony			1			
	ffair M° Hugh M° Coogilla δ Heyne I θ	ibm	004000	059000		Acres Sett of on ye next Side		
1000	$ \begin{array}{cccc} \text{John M}^{\text{c}} & \text{Donnogh M}^{\text{c}} & \text{M}^{\text{c}} \\ \text{Thomas O Nellan } \frac{1}{2} & \theta \end{array} \right\} $	ibm	002000	029000				p. 1
1	Oliver Martin Esq † $\frac{1}{2}$ θ	ibm	002000	029000	176000	W™ Knight ∠		
1	James Lynch ffitz Rowland ffitz Peirce	ibm	003000	059000	-			
				176000	- }			
9	Teotonious Lynch 3 qrs &	Drumharsney 2 qrs & ½ a qr vizt Caherhagertan 1 Quarter Loghanleagh ½ qr	303000	307000	S 232000	W™ Tuite ≠	72 ac	William Shaw ⊗
200	The Lady Lynch hath these Lands for life	Carrow McMurrogh ½ quarter Polliturchullin 1½ qr	939333333	3-1	075000	John Morgan		
	S* Robuck Lynch	. Carraghiteig als Carrateige 1 Qur	040000	232000	{ 145000	W ^m Tuite ♯ Joseph Sall ♯ Walter Taylor ᠘	145	William Sha₩ ⊗

Co. Galway : Ardrahin Parish : Dunkellin Barony

o. of tefer- ence n ye lpha- bett	Proprietors Names Anno: 1641		Denomination .	ns		Number of Acres unpro- fitable	Numbr. of Acres pro- fittable	No, of profittable Acres disposed of on ye Acts	To whom soe disposed wth their Title whether by Decree Certificate or Patent, References to ye Record thereof	No. of ye Book or Roll & of ye Page or Skin	No. of ye pfittable Acres remaining undisposed
	Sr Robuck Lynch ½ θ	Cloone	ehenry and Rab	rone ½ a	Qur	011000	ó11ooo	1			
	Earle of S ^t Albans $\frac{1}{2}$ θ	ibm	**		4.41	011000	011000	011000	Earle Clanrickard ½ Car W°		
	Edward ffz Edmund Browne $\left\{\begin{array}{cc} \frac{1}{2} & \theta \end{array}\right.$	ibm	77/			011000	011000	033000	Oliver Martin \$\pm\$		
	Conly Tully and his wife Mary } a Cartron	ibm		**		011000	011000				

Co. Galway : Killinvarra Parish : Dunkellin Barony

	Rinenowle als Rinnovale 2 Cartrons & a half						p. 148
Gregory Nolan I θ	ibm	054000	013000	029000	100		
John M ^c Gerrald M ^c Shane M ^c Gillakelly I θ & $\frac{1}{2}$ θ	ibm	041000	041000	025000	Arthur French ≠		
ffrancis Blake $\frac{1}{2} \theta$							
Y The state of the			054000				
John Mc Gerrald Mc Shane	Cloghballymore $1 \theta \& \frac{1}{2} \theta$ in Rinenowle ibm	056000	056000	1			
M ^c Gillekelly ½ θ	Common	007000	003000				
ffrancis Blake $\frac{1}{2}$ θ		095000	064000	014000	Arthur ffrench ≠		
	Nº (84)	007000	008000	132000	Robuck ffrench ≠		
			136000)			
Earle of Clanrick ^d	Turrindrissagh 5 Cartrons	348000	209000	209000	Earle Clanrickard 5 Car W°		
	Ballycleary 3 Qurs vide ye other qr in Ardraghan Parish of ye 4 qrs			1			
Hugh Me Donnogh Me John	In Knockvalleneley 3 Cartrons	095000	095000				
M° Gillekelly 2 θ & 3 θ 1	In Coolenecreanagh	012000	026,,0,.00		Acres Sett of on ye next Side		
L ^d Clanmorris	ibm in Lissnelane 1 θ Coolenecarragh ½ θ	019000	019000				
L- Clamiorris	parcell	007000	014000				
		040000	047000				
Cosney Me Rickard Me Cosney Gillekelly ½ qur	Gortroe i Cartron Lissereagh i Cartron	053000	090000				p. 149
Murtagh Mc fflyn Mc Hugh { Mc Gillekelly 1 Cart	In Knockvalleclery 3θ }	024000	024000	019000	Oliver Martin 4		
Dermot McHugh McMurtagh McGillekelly	ibm	024000	024000		Earle Clanrickard 1 Car & ½ W°		
William Shaghness Esq ^r τ θ	ibm		03500	040000			
John Me Gerrald Me Shane	ibm in Gortboy		016000	167000	Arthur ffrench #		
M° Gillekelly ⅓ θ	1,1		230,131,23	007000		1	

Co. Galway : Killinvarra Parish : Dunkellin Barony

No. of Refer- ence in ye Alpha- bett	Proprietors Names Anno: 1641	Denominations	Number of Acres unpro- fitable	Numbr. of Acres pro- fittable	No. of profittable Acres disposed of on ye Acts	To whom soe disposed wth their Title whether by Decree, Certificate or Patent, References to ye Record thereof	No. of ye Book or Roll & of ye Page or Skin	No. of ye pfittable Acres remaining undisposed
	Richard M ^c fferriagh M ^c Richard McGillekelly ½ θ			016000	095000 }	Robuck ffrench ≠	ë. ⊕	
	Hugh M ^c Brien Revagh M ^c Gillekelly $\frac{1}{3}$ θ	ibm in Gortboy		016000	058000	Joseph Sall 4		4
	Idem 1 θ	called Lissinure	014000	021000	062000	ffarragh ô Heyne ‡ George ffrench Lissinure ‡		
	Earle Clanrickard	ibm called Turindaly	047000	024000	021000	Earle Clanrickard 1 Car W°		
	Oliver Martin I θ	ibm called Shanballymore and Sessereagh	020000	0230,.00		Earle Claimickard 1 Car #		
	*	Joseph II.		490000	j	3		
	Earle of Clanrickard 1 Cartron	Lissyreagh 3 θ	035000	012000	1			
	Idem Hugh McBrien Mc \	ibm	035000	012000	037000	Earle Clanrickard I Car W°		
	Gillekelly 1 Cart	7			033000	Robuck ffrench #		
	Oliver Martin I θ	ibm	041000	013000				
				037000	J			
	James Darcey Esq $^{\rm r}$ I θ	Killinvarra I θ		056000	056000	Robuck ffrench #		p. 150
	Idm Oliver Martin I θ {	Killinhugh 3 \thetas & 1 \theta & \frac{1}{2} in \\ Cloghbuoly	040000	040000	127000	Robuck ffrench ≠		*
	Gregory Nolan	ibm	040000	040000	043000	George ffrench #		
	L ^d of Clanmorris or Gregory \	ibm	030000	140000	073000	Ellin and Morrise Gibbon #		
	Notan 1 0			220000	043000	Joseph Sall≠		
	Idem John McGerrald M ^c { Shane & 1 θ & ½ θ	Cloghbuoly 3 θ s excepting $1\frac{1}{2}$ θ s Measured wth Killinhugh	018000	085000	050000	George ffrench ♯ Earle Clanrickard 1 Car & ½ 5/6 & W°		
	Hugh Me Donnogh Me John Gillakelly ½ qr	Ballymore i qr		124000] 124000	Robuck ffrench #		
	Earle of Clanrickard		019000	077000	077000	Earle Clanrickard ½ qr W°		
				201000				
	Cosney M° Rickard M° 5	Kemsellagh als Keimsellagh	026000	078000	1			
	Cosney Mc Gillakelly ½ qr	ı Qur						
	John ffrench ffz Edmund 1/6 }	ibm	002000	006000	TTT 0 00)			
	Oliver Lynch ffz Robert 1 and 1 Cartron	ibm in Brackloneiter	001000	006000	024000	Robuck ffrench #		
	Teig M ^c Murrogh M ^c Gillakelly $\frac{1}{6}$ of $\frac{1}{2}$ θ	ibm	001000	006000	033000	John Morgan Z		
	Sr Richard Blake ½ Cartron	ibm	006000	030000	007000	Earle Clanrickard & Car W°		
	John M ^c Gerrald $\frac{3}{3}$ θ L ^d of Clanmorris $\frac{1}{3}$ θ	ibm in Bracklooneighter	004000	019000				p. 151
	ffrancis Blake $\frac{1}{2}$ θ	ibm	006000	030000		Acres Sett of before		
		»		175000				

Co. Galway : Killcolgan Parish : Dunkellin Barony

No. of Refer- ence in ye Alpha- bett	Proprietors Names Anno: 1641	Denominations	Number of Acres unpro- fitable	Numbr. of Acres pro- fittable	No. of profittable Acres disposed of on ye Acts	To whom soe disposed wth their Title whether by Decree, Certificate or Patent, References to ye Record thereof	No. of ye Book or Roll & of ye Page or Skin	No. of ye pfittable Acres remaining undisposed
37 32 38	Gregory Nolan 2 θ Stephen ffitz Rich ^d Kirwan }	Carrowkelly 30s I Cartron called Loghan 49 Catron called Mase 24 ibm		049000 024000 030000	015000 043000 020000 040000	Arthur ffrench ≠ Sr Henry Lynch ≠		
35 36	Gregory Nolan 2 θs	$ \begin{array}{cccccccccccccccccccccccccccccccccccc$		064000	023000 }	Arthur ffrench 4		
34	William & Shaghnesse Esq ^r } r Cartron	called Cartrounehalle }	*	029000	0300.00 5	James ffitz W m Power \$\pm\$ Sr Henry Lync'i \$\pm\$		
32	Idem William 1 θ	Moilrock 1 Qur	082000	028000) 028000	Jeoffry ffrench 4		
	Cosney Me Donnogh Me Rickard Me Gillekelly I Cartron	ibm		064000				p. 152
33	Murtagh Mc Gillakelly Mc fflan Mc Hugh 1 Cartron	In Knockanemilick	006000	019000	040000			
32	Dermot Me Hugh Me Murtagh Me Gillakelly ½ θ	In Loghan Cartron		049000	087000	Jeoffry ffrench #		
	John M°Gerrald M°Gillakelly }	<i>ibm</i>	007000	049000				
33	Edmund Mc Edmd Mc Gillakelly 3 of 1 d	In Knockanemilicke ,.	004000	012000				
	Stephen Kirwan ½ Cartron	ibm	002,.000	004000				
				225000				
	Earle of Clanrick ^d 3 Cartrons	Dowes I Quarter Carraghidow ½ q ^I Killdons I Cartron	055000	314 000				
28	L ^d Clanmorris ½ θ	In Mongan #	074000	032000				
	Shane M ^c Gerrald M ^c Shane M ^c Gillakelly ½ θ	ibm	037000	0160,.00	046000	Robuck ffrench #		
. 1.	John ffrench ffitz Edward }	In Mongan	006000	002000	320000	Earle Clanrickard 3 Car Wo		
	Oliver Lynch ffitz Robert ffz Peirce 1/24 of a Cartron	ibm	006,,0,.00	0020,.00				
				366000	. J			
29		Ballycollow 1 Cartron			1			p. 153
	Cosney Mc Rickard Mc			021000	040000	Nicholas Browne ≠		
	Cosney M° Gillakelly ⅓ θ } Lord of Clanmorris 1/9 Cart \			007000	016000	James ffitz W™ Power ≠		
	Idem Shane Mc Gerrald 3			035000	007000	Earle Clanrickard ½ Car Wo		
	wanting 1/9			063000				

Co. Galway : Killcolgan Parish : Dunkellin Barony

No. of Refer- ence in ye Alpha- bett	Proprietors Names Anno: 1641	Denominations	Number of Acres unpro- fitable	Numbr. of Acres pro- fittable	No. of profittable Acres disposed of on ye Acts	To whom soe disposed wth their Title whether by Decree, Certificate or Patent, References to ye Record thereof	No. of ye Book or Roll & of ye Page or Skin	No. of ye pfittable Acres remaining undisposed
26	Shane M° Murtagh M° Teige O Lane d qur firancis Blake d of a Quarter & 1 Cartron Edmd Bourke Esqrd quarter David M° Shane M° ffeagh O Lane 1 & d & 9/10 of d d Shane M° Cosney in right	Killeenmuntertean ¹ als Killine I Quarter	002000	030000 049000 030000 080000	202000	James Underwood ∠		
25 26 22 & 23	Earle Clanrickard	Killcollgan & Cregboy 2 Quarters Cahupeake 1 Quarter Kilternane 2 Quarters	006000	1130 000	1130000	Earle Clanrickard 5 qrs Wo		
39	Teig M° Brien M° Teige β Heyne I θ	Carnanboodane † qr in Kiltartan Barony		024000	024000	Nicholas Browne ‡ John Morgan ∠		
	John Me Brien Me Teige O Heyne i Cartron	ibm		023000	023000	Nicholas Browne ≄ John Morgan ∠		p. 154
	Edmund Oge Mc Redmund Mc Ulick Bourke 1 qr & ½ qr Walter Mc Moyler Mc Hubert Bourke ½ Quarter	Levally Iconnor 2 Quarters in Loughreagh ½ Barony viz ^t Caherbane ½ q ^r Cregduffe & ffanareogh r q ^r		244000	083000	Dymphna Arthur et als ≠ S [‡] Henry Waddington ∠		
9	Earle Clanrickard ½ Quarter Walter als Doroghan M° Ulick M° Hubert Bourke	Carrowmore r qr		092000	092000	Earle Clanrickard ½ q ^r W° Sr Henry Waddington ∠		
	once We Hapert Bourke	ibm		195000	103000	Dymphna Arthur et als ≠		
8	John ffitz Thomas ffz Shane Oge Bourke ½ qur Moyler Mc Shane Mc Ionack	Shreive als Shrueighter & Shrue- oughter i qr		104000	213000	Sr Henry Waddington ∠		
	Bourke ½ qur			211000				
12	Edmund Burke Esqr ½ qr	Liskin 2 qr in the Parish of Ard- rahan called Knigeltagh in Bally McGragh wchis 4 Quarters		111000	111000	Walter Taylor ½ q ^r		

1 So in text but ? recte Killeenmunterlean.

Co. Galway : Stradbally Parish : Dunkellin Barony

No. of Reference in ye Alpha- bett	Proprietors Names Anno: 1641	Denominations	Number of Acres unpro- fitable	Numbr. of Acres pro- fittable	No. of profittable Acres disposed of on ye Acts	To whom see disposed wth their Title whether by Decree, Certificate or Patent, References to ye Record thereof	No. of ye Book or Roll & of ye Page or Skin	No. of ye pfittable Acres remaining undisposed
	Earle Clanrickard ½ q ^r Margaret Ny James M° Gillekelly 1 θ & ½ θ wanting ½ θ Stephen Kerowan ⅓ of a Cartron Sr Robuck Lynch ⅓ of a Cartron William ffitz William Martin ffz Rob' 1 θ & ¾ θ	Teereowen 2 Qurs called Coolene grosse ibm ibm		048000 052000 010000 047000	163000	Arthur ffrench ≠ George ffrench ≠ Earle Clanrickard ½ qr W°		p. 155
	In Nelly ² / ₃ ds θ Earle Clanrick ^d 3 q ^{rs} & ² / ₃ of a q ^r	Stradbally 4 qrs		017000				
257 258 260 256	Sr Robuck Lynch ½ qr	Rewlehan § qr Renroe r Qur Carrowmannagh r qr and Rahenna r Cart Comon No. 2	167000	043000 002000 376000	331000	Earle Clanrickard 3 qrs & 2 qr Wo Jeoffry ffrench Rahena \$\pm\$		
252 263 264 265 251	Edm ^d Bourke Esq ^r	Killcornan 6 qrs vizt Garryduff r Quarter ffanamore r Qur Gortard r qr Tormonroe 2 qrs Monyboha r Quarter	576000	606000	510000 048000 606000	Ulick Bourke ≠ Garrett Moore ∠ Ulick Bourke ≠		
262 265½ 266	Hen ffrench ffz Walter 1 qr	The state of the s	500 - 20	085000	\[\begin{pmatrix} 085000 \\ 075000 \\ 108000 \end{pmatrix} \]	Joseph Ormesby # qr John Shea #		

Ex. p. W. H. Clk. in ye Qt. Rts.

Killyan ½ Barony containing the parishes of

	BALLENEKILI		 	258
Section of the last	KILLYAN	 	 	258
7	TEAGHBOY1	 	 ••	260
15 VIII S W.	KILLORORAN	 18.9	 261,	264
	ATHLEAGE ¹	 **	 • •	263

1 See also Books of Survey & Distribution, vol. i (Co. Roscommon), p. 109 (remainder of Taghboy par.) and p. 123 (remainder of Athleague par.)

Co. Galway : Ballenekill Parish : Killyan 1 Barony

No. of Refer- ence in ye Alpha- bett	Proprietors Names Anno: 1641	Denominations .	Number of Acres unpro- fitable	Numbr. of Acres pro- fittable	No. of profittable Acres disposed of on ye Acts	To whom soe disposed wth their Title whether by Decree, Certificate or Patent, References to ye Record thereof	No. of ye Book or Roll & of ye Page or Skin	No. of ye pfittable Acres remaining undisposed
7		Balloniassie 3 Cartrons		137000	{ 116000	Alex ^d Betagh # S ^r Mawrice Hurley # Patrick Bellew #		p. 158
12		Criganalue ½ Qur A parcell adjoyning	014000	064000	} 064000 015000	Nicho: & Mary Netterville # Sr Morriss Hurley #		
8		Longford ½ a qur A parcell of Bogg in Comon	037000	IIIooo	} 111000	Nicho: & Mary Netterville ≠		
10		Clondale † pt of a qur		052000	052000	John Browne #		
9		Castlegare 3 of a qr	047000	280000	{ 006000 }	John Browne ≠		
5		Belinakille & Creggan	070000	486000	\[\begin{pmatrix} 008000 \\ 040000 \\ 440000 \end{pmatrix} \]	Oliver Plunkett # Patrick Bellew # John Browne #		
1		Clonrolygh ½ a qr	032000	107000	{ 020000 } 087000 }	John Browne ≠		
2		Clonlorin 1 qur	034000	144000	145000	John Browne ≠		
4		A Parcell of wast Bogg in Comon	058000	=				1
3		A Parcell of wast Bogg	712000					
6		Carrownagaple one qu*	012,.000	162000	\[\begin{pmatrix} 060000 \\ 082000 \\ 020000 \end{pmatrix} \]	Alex ^d Beatagh # Nicho: & Mary Nettervill # Patrick Bellew		
51/2		Carrownagaine 1 of a qur		016000	016000	John Browne ≠		

Co. Galway : Killyan Parish : Killyan 1/2 Barony

1				To the state of th	084000	W™ Clinch ≠	[Acres]	
30		Clonyscarberie I qu ^I	143000	442000	250000	Coll John Kelly Christo: Whikecomb #		H.H. Di l. a
29		A parcell of Bog in Common	110000	012000	084000	John Sutton and John Wall John Kelly Note Note to be a light of the second of the	34	Hollow Blades ⊗
27		A parcell of wast Bogg	155000		020000 008000 012000 }	Nicho: & Mary Netterville & Gerrald Dillon &	-	
25	Richd Betagh	Carrowmore 3 qu ^r	040000	159000	140000 019000 140000	W™ Clinch ≠ Gerrald Dillon ≠ John Sutton & John Wall ≠	140	Hollow Blades ⊗
26	Walter Browne ffitz Thomas In the Diminicle	Parcell of Gleabe	009000	073000 019000 001000	073000 073000 019000	John Sutton & John Wall \$\psi\$ W \(^m\) Clinch \$\psi\$ Hen: Dodwell Plus	73	Hollow Blades ⊗ p. 159
				093000	001.101.00	1,000		A CONTRACTOR OF THE CONTRACTOR
23		Shanvallyline & Morish als Carrowroe 3 Car }	014000	211000	054000	Andw Kent # Nicholas Stoakes #		
	In ye Diminicle	Common	314000 042000	026000	011000 039000 054000 152000	Garrett Dillon # Thomas White # John Cheevers Nicho: & Mary Netterville #	32	Hollow Blades ⊗
				242000	005000	Sr Morriss Hurley 4 Edm ^a Kel.y 4		

Co. Galway : Killyan Parish : Killyan 1 Barony

No. of Reference in ye Alpha- bett	Proprietors Names Anno: 1641	Denominations	Number of Acres unpro- ffitable	Numbr. of Acres pro- fittable	No. of profittable Acres disposed of on ye Acts	To whom soe disposed with their Title whether by Decree, Certificate or Patent, References to ye Record thereof	No. of ye Book or Roll & of ye Page or Skin	No. of ye pfittable Acres remaining undisposed
15	Rich ^d Betagh Walter Browne Teige M ^c Connor Oge M ^c Connor more ô Kelly	Caherbernagh ½ a qur called Lisnebrone } called Tonenacarra Common called Ganiemore ½ θ	009000	031000 063000 001000 032000	115200 115200 010000 001000	W ^m Clinch ≠ John Sutton & John Wall ≠ Gerrald Dillon ≠ Plus	[Acres]	Hollow Blades ⊗
14	Thomas Lynch ffz Stephens & Kate Lynch widdow to Stephen Lynch Deceased	Carhownafrevy I qur A Parcell of Bog in Common	118,.000	287000	{ 266000 266000 022200	W ^m Clinch ≠ John Sutton & John Wall ≠ Nicho: & John Nettervile ≠	266	Hollow Blades ⊗
16	Hugh M° Bryen Callough ô Kelly Teige M° Connor Oge M° Connor more ô Kelly	Rowlagh i Cartron & Leghcarrow } i Cartron Bogg No io In the Same	044000	037000		Acres Sett of on yo Next Side		
	Eguaghan M° Bryen ô Kelly { W ** M° Laughlin ô Kelly } Rich d Betagh	In the Same Common In the Same Common In the Same Common	018000	039000 001000 012000 001000 352000 008000	452000	Nicho: & Mary Netterville 4.		p• 160
17	Rich ^d Betagh & Teige Kelly { of Gallagh { Idem &c	Leccarrowmonterdony ½ qur }	1038000	318000	\[\begin{aligned} 001000 \\ 317000 \\ \end{aligned} \]	Sr Morrish Hurley # Nicho: & Mary Nettervile # Sr Maw: Hurley #		
22	q. this Share in Shanballyline aforesaid John Kelly Esqr	Lissegellevane Carrowroe p ^t of Moyrish 1 Cartron	034000	029000	141000 054000 029000	John Sutton & John Wall ≠ Thomas White ≠ Dudley Peirce ≠	141	Hollow Blades ⊗
		Bogg & Common N° 13 Idem N° 2½ Common 19 & 16 Common N° 1 Common N° 2	004000	008000	054000	Coll John Kelly L		
21	Jnº Kelly Esqr ½ qur Donnogh Mº Hugh Carragh ô Kelly Mº Shane Gyles als Syly Kelly MºHugh	Ballynecorra I q ^r † Cart. of Pollenetry † Cart Skepard † Cart Tonnekillan † Cart of Ballintesan	002000	018000 102000 008000 051000 051000	130000 034000 041000 126000 035000	John Kelly ∠ John Cheevers ‡ Nicho: & Mary Nettervile ‡ Andrew Kent ‡ Dudley Peirce	34	Hollow Blades ⊗
20		A Parcell of Bogg in Comon	1368000	099000	099000	Andrew Kent ≠		

Co. Galway: Killyan Parish: Killyan 1 Barony

No. of Refer- ence in ye Alpha- bett	Proprietors Names Anno: 1641	Denominations	Number of Acres unpro- fitable	Numbr. of Acres pro- fittable	No. of profittable Acres disposed of on ye Acts	To whom see disposed wth their Title whether by Decree, Certificate or Patent, References to ye Record thereof	No. of ye Book or Roll & of ye Page or Skin	No. of ye pfittable Acres remaining undisposed
32	Donnogh Mc Bren Duodally } ô Kelly i Cartron	Finglasse I Quart ^I called Lisbragy Common	105000	088000		Acres Sett of on ye next Side	[Acres]	
33	Edm ^d M ^c ffeogh M ^c Shane ô Kelly I θ Teig M ^c Connor ô Kelly I Cartron	the Same In Cregganegrogy	105000	088000 008000 081000				р. 16
		Comon Nº 19	012000	004000				
	Equaghan M ^c Brien ô Kelly I Cartron	In the Same A parcell of woody Comon Bogg	105000	082000	379000	John Sutton & John Wall ≠	203	Hollow Blades ⊗
		D055	444000	379000				
31	Teige M ^c Connor ô Kelly	Bleneguosse ½ qu ^r	024000	137000 008000 002000	137000	John Cheevers #	137	Hollow Blades ⊗
				147000	010000	Plus		
19		Cluonsenny 3 half θ s	142009 157000	048000	016000 029000 029000 023000	Conner Grana Kelly # John Cheevers Dr Dudley Peirce # Ceely Kelly #	29	Hollow Blades €
	Hugh M° Colla M° Thurlo ô Kelly ½ qr ½ Cartron	Treaghill Corraghboy Shanvally-more i Quarter Common	122.,0.,00	120000	{J			
	John Kelly M ^c Mullrony M ^c Teige 1 θ	Common	003000	047000	157000	Coll John Kelly ∠		
	John Kelly Esqr ½ Cartron	Common	024000	026000				
	*		198000	299000				
		Woods in Comon to ye Lands of Lissarogy Creganarogy Bellana- corr Shanballyline and Crewroe called by the names of Cappagh Eskeragh Derrekipp Clonkeene Millegorman Killclogh Clon- finoge Borebannagh Cregans & Killacouse	360000	040000	040900	Thomas White #		

Co. Galway : Teaghboy Parish : Killyan 1 Barony

77 67	Torrene parcell 014000 Bohill 08000	072000	072000	Hugh Kelly ‡ Marcus Wickcombe ‡	p. 162
78	A Parcell of Land in Common to ye Towne of Muckluone	027000	027000	Sr Maw. Hurley ≱	
82	Ballincurry r qur	135000	135000	Hubbert Kelly #	
		275000			*

KILLERORAN PARISH

Co. Galway : Teaghboy Parish : Killyan ½ Barony

No. of Refer- ence in ye Alpha- bett	Proprietors Names Anno: 1641	Denominations	Number of Acres unpro- fitable	Numbr. of Acres pro- fittable	No. of profittable Acres disposed of on ye Acts	To whom soe disposed wth their Title whether by Decree, Certificate or Patent, References to ye Record thereof	No. of ye Book or Roll & of ye Page or Skin	No. of ye pfittable Acres remaining undisposed
79		Calldragh ½ qr		108000	108000	Hubbert Kelly #		
801		A Controversie betwixt Caldragh and Slightmoney		009000	{ 009000	Hubbert Kelly #		*
78		A Parcell of wett woody pasture	006000	002,.0,.00	002.,0,.00	Hubbert Kelly #		
81		Slattmony ½ qr	012000	082000	082000	Hubbert Kelly ≠		
83	Hugh M ^c Mlaughlin M ^c James ffallon q ^r Com Roscomon	Derryfadda ½ Car Bogg Common N° 56	003000	049000	} { 049000	Hubbert Kelly ‡		
84		Derrymuckna Parcell	027000	028000	\$ 001000	Sr Mawrise Hurley #	ļ .	
621		A wast Bogg	028000		027000	Hubbert Kelly #		
				278000				

Co. Galway : Killororan Parish : Killyan 1/2 Barony

57 55	Earle of S ^t Albans .		Ballagar als Corry & Rosbrien 1 qu ^r	}	251000	309000	309000	Earle Clanrickard 1 qr W°	р. 163
60	Earle of St Albans .		Killroran ı Qur & ı θ		194000	233000	233000	Earle Clanrickard 1 qr & 1 Car Wo	
59 58	Earle of St. Albans .		Drynan I qu ^r & I θ I Cartron & $\frac{1}{2}$ Cartron		073000	105000	028000		
56	John Kelly	:	ı Cartron		049000	082000	072000	John Kelly ≄	
	Richard Betagh		ı Cartron	• •	049000	058000	020000		
	Edm ^d M ^c Donnogh ô Kelly .		½ Cartron		025000	030000	102.,0,,00	Earle Clanrickard 1 Car & ½ Wo	
	Donnogh McColla ô Kelly ,	·	½ Cartron		024000	029000	020000	Loghlin Kelly & Colla ffallan ≠ Coll John Kelly Drynan ∠	
	Hugh Mc Brien Mc Hugh	}	½ Cartron	* *	024000	030000	020000	James Donnellan	
	, and a second				244000	334000	*		
54			Clonlyne I Qu ^I			7			
	John Kelly Esqr		1 & 1 of a Cartron	• •	027000	025000			
	Teige Mc Connor Kelly .		$\frac{1}{4}$ & $\frac{1}{6}$ of a Cartron		027000	025000			
	Richd Betagh Esqr .	*	ı Cartron		080000	057000	200000	John Kelly ≠	
	Thomas Lynch Esq ^r .		ı Cartron	**	080,,0,.00	057000	025000	Coli John Kelly Z	
	Daniell McTeige & Morrishy .		½ Cartron & 3 of a Cartron	n	059000	047000	026000	Plus	
	Thomas M^{c} Hugh δ Monyne .		dof a Cart	4.4	026000	020000			
Ì	Patrick Mc Thomas Mc Patrick ô Morishy	}	⅓ of a Cart		026.,0,.00	020000			
	,				325000	251000			
53	John Kelly		Aghemuck $t \theta$ whereof Gortr is Parcel	- >	215000	1760,.00	176000	Coll John Kelly 4	

Co. Galway : Killororan Parish : Killyan 1 Barony

-		I					1	
No, of Refer- ence in ye Alpha- bett	Proprietors Names Anno: 1641	Denominations	Number of Acres unpro- fitable	Numbr. of Acres pro- fittable	No. of profittable Acres disposed of on ye Acts	To wnom soe disposed wth their Title whether by Decree, Certificate or Patent, References to ye Record thereof	No. of ye Book or Roll & of ye Page or Skin	No. of ye pfittable Acres remaining undisposed
48	John Kelly	Tullyroe i Quarter ½ a quartr Common Bogg Common N° 26 Bogg Common N° 34 Tully als Tullybegg 3 Cart Common N° 26 Parcell N° 34 Comon N° 45	001000 074000 091000 007000 074000 091000	094000 003000 002000 119000 004000		Acres Set of on ye next Side		
47 52	Donnogh Me Brien Me Laughlin Oge & Kelly Earle of Clanrickard Charga above with Tullyroe	called Lismackteige I θ Bogg Common N° 26 Tullybegg	001000 046000 038000	041000	094000 043000 041000	Coll John Kelly Tullybegg ∠ Ea: Clanrickard ½ qr Wo Denniss Clarke ‡ John Kelly ‡		p. 164
			482000	263000		3		
61	John Kelly Esq ^r	Muckena § of a qr I Cartron & § of a Cartron Common No 26 Common No 56	021000 051000 1680 00	117000	117000	Sr Maw: Hurley \$		
	Donnogh M° Colla M° Hugh ô Kelly	\(\frac{1}{2} \) of 2 \(\frac{3}{2} \) of a qu ^T Common N° 56 Common N° 26	010000 084000 025000	058000	117000	Coll John Kelly 4		
	Hugh Mc Brien Mc Hugh	1 of 2 of a qur	010000	059000				
			478000	234000				
	Earle of St Albans Edmd Me Donnogh Me ffarriagh ô Kelly } ffarriagh Me Rory Me Owen ô Kelly }	of Iskermurry and of Iskermoy	126000	042000 005000 069000	130000 027000 021000	Earle Clanrickard 1 Car & ½ W° Jasper ffrench in Poulenemuck ‡ George ffrench ‡		
		being Comons belonging to Pollenemucky	003000 005000 252000	005000 070000 002000 002000	005000	Sr Morriss Hurley # John Cheevers Capt M W John Kelly 4	[Acres] 34	Hollow Blades ⊗
	James Donnellan Esqr	Nº 10	004000	020000 018000 040000				
			494000	316000				
73 72 71	James Donellan Esq ^r	Cordrum parcell Pollenemuck $\frac{1}{2}$ θ Ballenmooremenlagh &	003000	019000	019000 027000 \$ 062000	Plus Mr Justice Donnellan a Prot: ½ Cart. Jasper ffrench ≠ Earle Clanrickard 1 Car ½ Wo		p. 165
74		Ballgortatreene i θ & a half β Cordruman & Colvanagh 3 Q^{rs}	005000	122000	{ 100000 022.,000	W ^m Kelly ≠ Justice Donnellan prot: 1 Cart		

Co. Galway : Killororan Parish : Killyan 1/2 Barony

N					l marine	1:	i i	
No. of Refer- ence in ye Alpha- bett	Proprietors Names Anno: 1641	Denominations	Number of Acres unpro- ffitable	Numbr. of Acres pro- fittable	No. of profittable Acres disposed of on ye Acts	To whom soe disposed with their Title whether by Decree, Certificate or Patent, References to ye Record thereof	No. of ye Book or Roll & of ye Page or Skin	No. of ye pfittable Acres remaining undisposed
74 ¹ / ₂		Lea Cartron belonging to y^e 3 θs of Ballenemoore		009000	{ 009000	Capt ⁿ W ^m Kelly		
75	James Donnallan Esq ^r	Ballinvogher ½ qr & Gortecousan ½ Cartron Bogg N° 56	003000	054000	023000	Sr Morriss Hurley # John Kelly #		*
	John Mc Mullrony Mc Teige {	I θ & a ½ Cartron Common Nº 68	006000	161000 004000	086000	Capt ⁿ W ^m Kelly ≠ Justice Donnellan prot 2 Cart		
			324000	219000				
70		Cornanty I θart)			
	Edm ^d M ^o Donnogh M ^o ffarriagh ô Kelly	½ Cartron Parcell Bogg	017000	081000	161000	Jasper ffrench ≰		
	John Mc Mullrony Mc Teige }	½ Cartron	017000	080000	001000	George ffrench ≠		
			286000	162000		2		
68		Skremurry parcell	012000	019000) 009000	Coll John Kelly 4		
67		Clonebrickes pcell	011000	097000	\$ 097000	Coll John Kelly 4		
66		Killehestra parcell		053000	053000	Coll John Kelly 4		
69		Dufference parcell	013000	066000	066000	Jasper ffrench #		
681		A wast Bogg	168000		006000	Sr Morriss Hurley ≰		
64		Treghill 1 Cartron	002000	148000	142000	Christo: Wickombe # Marcus Wickombe #		
65		Corraghboy 3 Cartrons		146000	146000	Coll John Kelly 4		
63		A Bog in Common	826000	029000	029,,0,,00	Coll John Kelly L		p. 166
46		Killnereagh & Agherahar I Qur) whereof ½ qur of Tullyroe before }	102 0 00	204 0 00	J 102000	Coll John Kelly Agharaher 4		
		menconed is pt	103000	204000	102000	Coll John Kelly Killnereagh ∠		
521		Bogg in Common	729000					
36		Bogg in Common	378000		2			
49		Wett Bogg	114000					

Co. Galway : Athleage Parish : Killyan 1/2 Barony

44	Earle of St. Albans	Clonrough 1 Qur (viz*) 3 Cart Common No 34 More by ye Distribucon	••	063000	144000 041000	092000	Coll Jon Kelly 1 Cart & ½ Earle Clanrickard 3 Car Wo
				099000	185000		

Co.: Galway Athleage Parish: Killyan 1/2 Barony

No. of Reference in ye Alpha- bett	Proprietors Names Anno: 1641	Denominations	Number of Acres unpro- ffitable	Numbr, of Acres pro- fittable	No. of profittable Acres disposed of on ye Acts	To whom see disposed wth their Title whether by Decree, Certificate or Patent, References to ye Record thereof	No, of ye Book or Roll & of ye Page or Skin	No. of ye pfittable Acres remaining undisposed
45	Rory M° Donnell M° Phelim of Kelly Edm ⁴ M° Telge of Kelly of Com Roscomon	Calldragh 1 Cart ½ Cart called Bonfaddenboy Bogg N° 34 Common N° 25 In Caldragh Cart pt of Clonerough } ½ θ Common N° 25 Common N° 34	024000 014000 015000 024000	035000	092000	Coll John Kelly ← Marcus Browne ‡		p. 167
50 \ & 51 }	Earle of S ^t Albans John Kelly Esq ^r	Darra ½ Qur 1 Cartron called Shraghmungort Common N° 34 Common N° 45 1 Cart called Garroe als Garrowra als Darrowra	046000 029000 002000	044000	044000	Earle Clanrickard I Car W° Coll John Kelly 4		
42	Teige Oge M ^c Teige Redm ^d ô Kelly	Coolespadden & Ballanadacker } Bog Comon No 34	046000 074000	060000	060000	Sr Edward Ormesby L		
43	Idem	Coolecannon als Clonycanye τ θ Bogg Common N° 34	020000 045000	062000	062000	Sr Edw ^d Ormesby ∠ Sr Maw. Hurley ≠		
34	5	Monesternyleagh i Cartron Bog Comon No 34 Bog Comon No 26	290000 046000 038000	250000	} 250000	Coll John Kelly 4		


Co. Galway : Killororan Parish : Killyan ½ Barony

38		Corboughlyn ½ qr	1	T			1	p. 168
	John Kelly Esq ^r	part of Ballyloughdacker qur	026000	0520.,00	052.,000	Coll John Kelly 4		
	Edm ^d M ^c Donnogh M ^c ffarriagh ô Kelly	Comon Nº 34	015000 036000 252000	036000	046000	Sr Edward Ormesby 4		
			387000	098000				

Co. Galway : Killororan Parish : Killyan ½ Barony

No. of Refer- ence in ye Alpha- bett	Proprietors Names Anno: 1641	Denominations —	Number of Acres unpro- fitable	Numbr. of Acres pro- fittable	No. of profittable Acres disposed of on ye Acts	To whom see disposed with their Title whether by Decree, Certificate or Patent, References to ye Record thereof	No. of ye Book or Roll & of ye Page or Skin	No. of ye pfittable Acres remaining undisposed
41	Edm ^d Donnogh M ^e ffarriagh }	Ballygad ½ qur	084000	108000 002000 001000	106000	Sr Edward Ormesby L plus		•
39	Edm ^d M ^c Donnogh M ^c ffarriagh ô Kelly Sr Ulick Bourke Bar ^t W ^m John M ^c William	Corncasky ½ qur ¾ of Cartron	016000	033000 052000 0010.00 0040.00	085000	Sir Edward ()rmesby L. plus		
5 35½ 37 40		A Mountain called Slewmurry A wast Bogg A wast Bogg in Common A wast Bogg	773000	237000	023000 068000 136000 010000	Coll John Kelly L Sr Edward Ormesby L past in Teaquin Baro plus		

Ex. p. W. H. Clk. in yo Qt. Rts.



Barony of Teaquin' containing the parishes of

Ų	MOYLAGH	**		**	268
	BALLYMCWARD	**			272
	CLONKINECARROLE	(CLON	NKEEN)		275
*	KNOCKMOY (ABBEY	KNOC	KMOY)	**	277
	KILLOSOLLAN		2.4		279
	KILLOSCOBOE				282

¹For remainder of barony see p. 173

TIAQUIN BARONY

No. of Reference in ye Alpha- bett	Proprictors Names Anno: 1641	Denominations	Number of Acres unpro- fitable	Numbr. of Acres pro- fittable	No. of profittable Acres disposed of on ye Acts	To whom see disposed wth their Title whether by Detree, Certificate or Patent, References to ye Record thereof	No. of ye Book or Roll & of ye Page or Skin	No. of ye pfittable Acres remaining undisposed
A B C D	Dillon	Liscloonemeltog ½ a quarter Arrable and Pasture Wast Bog Meadow Timber Underwood ¾ prof	000000	094000 000000 030000 003000	059000	Sr Henry Slingesbey \$\pm\$ ffran: Keogh \$\psi\$ Christopher Bellew \$\pm\$		p. 170
A B C	Thomas Lynch	Balladerny ½ Qu [†] Arrable & Pasture Timber mixt w th und wood } profitable } Meadow	0120,.00	051000 006000 029000	086000	Sr Henry Slingsbv 4		
3 A B C	Teige O Kelly I θ & ½ θ Rich d Betagh I Cart	Bowhinune r Qr Arrable and Pasture Wast Bogg Timber with Shrub ½ profit	097000	201000	255000	Roger Bellew ≉		
4 A B	Walt Browne	Treanreagh I Qr Arrable and Pasture Turfe Bog	Tarabata da caraci	076.,000	031000	Christo. Bellew ≠ Roger Bellew ≠		
5 A B	Rich ^d Betagh and others	Carragarragh 1 Qr vizt Arrable and Pasture Wast Bogg	2221 4 12	133000	} 133000 133000	Sr Nicholas Plunkett a Lease ♯ Patrick Bellew ♯		
6 A B C D	Teige O Kelly and others Fardoragh MeTeige O Kelly Owen MeHugh O Kelly 1 of a qr	Arrable & Pasture	211000 059000	339000 015000 008000 362000	358000	Patrick Bellew ≠		
7 A B C	Will™ Kelly, Hugh Kelly equall divided	Clomalgy i Qr arrable and Pasture		145000	077000	ffran: Browne 4 Patrick Bellew #		p. 171
8 A B C	Richard Bush & \theta Donell M°Bryen & qr & the & of a Cartron Richard Betagh Conner M° Ireagh	Bogg	635000	413000	230000	Redmond Bourke 4 Sr Henry Slingsby \$\delta\$ Marcus Browne \$\delta\$	1	
9 A B C	Laughlyn ô Kelly	Tomeree 1 Qr Arrable and Pasture Wast Bogg	085000	335000	3380,.00	Samuell ffoxon 4		

-						1 - 11 - 11 - 1		
No. of Reference in ye Alpha- bett	Proprietors Names Anno: 1641	Denominations	Number of Acres unpro- fitable	Numbr. of Acres pro- fittable	No. of profittable Acres disposed of on ye Acts	To whom see disposed with their Title whether by Decree, Certificate or Patent, References to ye Record thereof	No. of ye Book or Roll & of ye Page or Skin	No. of ye pfittable Acres remaining undisposed
A B	Hugh & William O Kelly equally divided	Carrowkeele 1 Qr Arrable and Pasture Heathy Pasture 1 profitble	017000	075000 006000	051200 029200	John Bodkin ≠ Patrick Bodkin ≠ Samuell floxon ≠		
n A	Conner & Kelly	Arrable and Pasture		087000	040000	ffran Browne 4		
В		Two parcells of heathy } profitable	036000	009000	696.,0.,00	Patrick Bellew #		
12 A B	Thos Linch 1 θ Laughlin O Kelly 1 θ Hugh O Kelly 1 θ Will m O Kelly 1 θ	Arrable and Pasture	093.,0,.00	163000	048200 145200 048000	John Bodkin ≠ Patrick Bodkin ≠ firan: Browne 4		
13	Tho ⁵ Lynch 1 Cart Will ^m Kelly ¹ / ₂ Q ²	Loghmerrick I Qr vizt]			
A B C D	Laughlin Kelly I Cart	Arrable and Pasture	057000 021000 021000	203000 016000 007000 000000	057200 060000 117227	John Bodkin ≠ Patrick Bodkin ≠ Samuell ffoxon ≠		p. 172
				231000	j	*		
14 A B	Edm ^d o Kelly $\frac{1}{3}$ Cart Donogh o Kelly $\frac{1}{3}$ θ Conner o Conner $\frac{1}{4}$ θ Teige o Concanan $\frac{1}{3}$ of $\frac{1}{2}$ q^r	Arrable and Pasture	081000	418000	092000 032000 088000	S ^r Edward Ormesby ∠ Henry Challencr ‡ Jeofiry ffrench ‡		
C & C E. F. G	Edmond ô Concannon 1/20 of $3\frac{1}{8}$ q^{T8} Hugh Kelly I θ & $\frac{1}{8}$ p^t of a θ Thos Kelly I θ & $\frac{1}{8}$ p^t .	Pasturable Bog 1/15 profit ^{ble} Two Parcells of Meadow	019000	001,.2,.00 021,.0,.00 002,.0,.00	285.,000	Sr Henry Slingsby 4 Redmond Bourke 4		
	Ioreagh O Kelly ½ of a θ Jo: O Kelly ½ & ↓ of a θ the ½ pt of the ⅓ of a θ and ye ¼ of ye ⅙ of a Cart	*		4970,.00				
15 A B	Edmund ô Conner i Cart Murtagh ô Concannon i Cart	Loghnamonagh ½ a Quarter Arrable and Pasture Heathy Pasture ½ profitble	147000	187000	216,.0,.00	Henry Beatagh ≠		
	21.12			21600	J			
16 A B	John ô Concannon Will m reogh ô Concannon equally divided	Glananora 1 a Qr Arrable and Pasture Heathy Pasture 1 profitble	106,.0,.00	101000	032000	Mathew Lynch ≠		
				128000	096000	James Lynch et als #		
17	Edmond & Murtogh ô Concannon equally divided	Carrowcornovragh ½ Quarter						
A B C D		Arrable and Pasture	157000	027000	066000	Thomas Lynch et als ≠		
E F		profitable Pasturable Bog 1/15 profitble Heath ½ profitable	017000	0120,.00	066000	Lord Trimleston 🖈		
				162000	030000	Plus		

No. of Refer- ence in ye Alpha- bett	Proprietors Names Anno: 1641	Denominations	Number of Acres impro- fitable	Numbr. of Acres pro- fittable	No. of profittable Acres disposed of on ye Acts	To whom see disposed with their Title whether by Decree, Certificate or Patent, References to ye Record thereof	No. of ye Book or Roll & of ye Page or Skin	No, of ye pfittable Acres remaining undisposed
21		Glebe Land 4 acres profitable arable		004000	004000	G Land		
18 A B 19	John and Will m reogh O Concannon Moylaghmore	Ballynemri ½ Qr Arrable and Pasture Heathy Pasture ½ profitble A Controversie of heathy Pasture ½ profitable ½ qr Loghnamangy	2II000 025,.000	103000 055000 0060,.00	0410,.00	Mathew Lynch ≠ James Lynch et als ≠		P. 173
20 A B & E C D		Moylaghmore 4 Quarters Arrable and Pasture Two Parcells of heathy Pastre † profitable Pasturable Bog 1/20 profit ble high wood † profit ble	536000 101000 022000	432000 268000 005200 007200 713000	006100 019000 018300	Mathew Lynch ≠ Patrick Bellew ≠ James Lynch et als ≠ John Blake ≠		
22 A B	L ⁴ Clanmorris ³ of a Cartron Teige Kelly ¹ / ₄ of a Cart W ^m Chanter ¹ / ₄ of a Cart John Manning ¹ / ₅ & ² / ₅ of a Cart Hugh Manning ¹ / ₄ p ¹ / ₅ of a Cart & 1/18 p ¹ / ₅ of a Cart William Tully 1 Cart & ² / ₅ p ¹⁸ / ₅ of a Cart	Strasellagh I Qr Arrable and Pasture	185000	149000 062000 211000	052000	Earle Clanrickard I Car W° Mathew ffrench ∠ Mathew ffrench ∠		
23	Hugh O Maning	Tonragee r Quarter Arrable and Pasture . Heathy Pasture ½ profitble Wast Bog Wet high wood ½ profitable More by Distribution Bk	413000	155000 103000 006300 029100	101000	Mathew ffrench 4		
24 A B & D	Lawrence Bodkin ½ of the ¾ of the q ⁷ Lord Clanmorris & Rich ⁴ Burke 3/20 of the rest of ¾	Coylemoylan r Qr Arrable and pasture	0220,.00	242000 002000 017000 001000	013000 157000 025000 029000 055000	Earle Clanrickard ½ Car W° Nicholas ffrench ‡ George ffrench ‡ Mathew ffrench ∠		
25	Lord Clanmorris ½ quarter John Manning % of ½ Qr Teige o Kelly ½ Cartr. Hugh O Manning ½ of ½ Qr	Derryglassan r Quartr Heathy Pasture mixt wth Some 30 acres of arrable the rest ‡ profitable Shruby Pasture ‡ profitble	211000	093000	055200	Earle Clanrickard ½ q ^t W° Henry Beatagh ≠ Euellin & Patrick ffrench ≠		p. 174

No. of Refer- ence in ye Alpha- bett	Proprietors Names Anno: 1641	Denominations	Number of Acres uppro- fitable	Numbr. of Acres pro- fittable	No. of profittable Acres disposed of on ye Acts	To whom see disposed with their Title whether by Decree, Certificate or Patent, References to ye Record thereof	No. of ye Book or Roll & of ye Page or Skin	No, of ye pfittable Acres remaining undisposed
26	Hugh ô Manning Tully Thomas ½ Qr wanting ½ part William Chambers ¼ part of a Quartr William O Manning % parts of a Cartron Edmond Soule ¼ part of a quarter Donock O Manning 1/20 part of a Quarter Donogh O Moyle O Manning 1/20 pt of a quarter	Arrable and Pasture	153000	354000 051000 006200	412,.0.,00	Lord Trimlestone ≄		
27	[French]	A Controversic of Heathy Pasture in ye ½ Qr of Caroleagh ½ profitble	049,.000	016000	016000	Euellin and Patrick		
28		A Parcell of Mountain Common to the 2 Qrs of Garbelly & pt profitable	056000	011.,000	011000	Plus		
29		A Parcell of wast Bog in Comon between ye Qr of Tereglassan & the ½ Qr of Knockapolecrisian Somewhat profitable about ye Edges and 1/20 profitable	338000	017000	017000	Plus		
30	L ^d Clanmorris ¹ / ₄ p ^t Dono: O Kelly the rest	Knockaposecrissian ½ quarter Arrable and Pasture		1510,.00	071000	Euellin and Patrick ffrench \$\neq\$ George ffrench by y* name of Polerislane \$\neq\$		
31 A B & C	Lord Clanmorris	Carrowleagh ½ Quarter Arrable & pasture Two parcells of Heathy pasture ‡ part profitable	043000	086000 017000	097000	Earle Clanrickard ½ q* W°		p. 175
32 A	Lawrence Bodkin	Grarabrissell ½ q [‡] Arrable & pasture		141000	141,.0,.00	L ^d Trimlestowne ≠ Roger Jones ∠		
33 A	Lord Clanmorris	Knockancornimada ½ q ^r Arrable and pasture		036.,0,.00	036000	Earle Clanrickard 1 qr W°		
34 A	Lord Clanmorris	Turloghgarrandana ½ a Qur Arrable and pasture		070,.0,.00	070000	Earle Clanrickard ½ qr W°		
35 A	Lord Clanmorris ‡ p* Donogh ô Kelly the rest	Fereboy ½ Quarter Arrable & pasture		054000	{ 027000 027000	Euellin and Patrick ffrench ≠ Earle Clanrickard 1 Car W°		
36 A	Lawrence Bodkin	Carroferekin ½ Qu ^r Arrable & Pasture		048.,0.,00	048000	L ^d Trimlestowne ≠ Roger Jones ∠		
37 A	Lord Clanmorris	Gortinclogh ½ qu ^r Arrable & pasture		058000	058000	Earle Clanrickard ½ q* W°		

Co. Galway : Moylagh Parish : Teaquin Barony

No. of Reference in ye Alpha- bett	Proprietors Names Anno: 1841	Denominations	Number of Acres unpro- fitable	Numbr. of Acres pro- fittable	No. of profittable Acres disposed of on ye Acts	To whom see disposed with their Title whether by Decree, Certificate or Patent, References to ye Record thereof	No. af ye Book or Roll & of ye Page or Skin	No. of ye pfittable Acres remaining undisposed
38 A	William & Kelly	Corrandow ½ pt of 2 Qrs Arrable & pasture Heathy pasture ½ profitable	010,.0.,00	070000	073000	Eucllin and Patrick ffrench \$\psi\$		
39 A B C	Teige O Kelly	Killebegg \$ part of the 2 Quarters of Caldrolidecan Arrable & pasture Heathy pasture \$\frac{1}{2}\$ profitable Shrubby pasture \$\frac{1}{2}\$ profitable	:37000	033000 013000 010000	056,.0.,00	Euelin and Patrick ffrench \$\neq\$		
40 A B C D		Downan } part of the 2 Quarters of Caldrolydecan Arrable and pasture	069000	113000 004000 004000	121000	Euclin & Patrick ffrench \$		

Co. Galway : Ballymeward Parish : Teaquin Barony

A B C & C	Teig O Kelly ½ qr James Michell 1 Cart Nich: Kennedy ½ Cart Gilla Patrick ô Morris ½ Cartron	Moynure I Quart ^r Arrable and pasture Heathy pasture ¹ / ₃ profitable Two parcells of Bogg 1/20 profitable }	088000	242,.0,.00 044,.0,.00 004,.0,.00	290000	Thomas Louelace ∠	p. 176
A B C D	Teige ô Kelly 3 Car & the $\frac{2}{3}$ of the $\frac{1}{4}$ of a Cart Nich: Kennedy $\frac{1}{2}$ Cart James Michell $\frac{1}{4}$ of a Car Donnogh ô Kelly $\frac{2}{6}$ of $\frac{1}{4}$ of a Cartron	Danie alas assectation	223	085000 001000 004000 020000	090,.000	Sr Henry Slingesby Edward Lord Bipp of Clonfert	
3 A B C D	Teige O Kelly of Gallagh	Ardrow & Ranahan 2 Quarters Arrable & pasture Shrubby pasture 40 ac Arr rest ½ wast Bogg 1/20 profitable Heathy pasture ½ profitable	072000 060000 057000	216000 256000 003000 028000	334	Coll Garrett Moore 4 John floster # James Daley # Christo Betagh # James ffrench #	
A A B C	Teig ô Kelly 3 half Car & ½ of a Cartron James Michell ½ a Cartron & ½ of a Cartron Nich. Kennedy 1½ Car.	Lesmeloghlan r Qur Arrable and pasture Heathy pasture frontable Heathy pasture profitable	049000	060000 025000 044000	023.,0.,00	James firench \$\pm\$ ffrederick Trench \$\pm\$	

Co. Galway : Ballymeward Parish : Teaquin Barony

No. of Refer- ence in ye Alpha- bett	Proprietors Names Anno: 1641	Denominations	Number of Acres unpro- fitable	Numbr. of Acres pro- fittable	No. of profittable Acres disposed of on ye Acts	To whom soe disposed wth their Title whether by Decree, Certificate or Patent, References to ye Record thereof	No. of ye Book or Roll & of ye Page or Skin	No, of ye pfittable Acres remaining undisposed
5 A B C D	Tully Higgan ½ qr & ½ pt of ye other ½ qr Nich. ½ Cartron rest belonging to Loghlin Higgin	Kibnewde I Qur Arrable and pasture	0100,.00 0480,.00	225000 020000 016000 261000	043000 015000 121000 082000	James Daley &c \$\psi\$ Nicholas firench \$\psi\$ James ffrench \$\psi\$ Euellin Donnellan et als \$\psi\$	[Acres]	*
A B C D	Tully Higgin \(\frac{1}{2} \) part of a q ^r Loghlin \(\hat{0} \) Higgin \(\frac{1}{3} \) Car. Loghlin \(\hat{0} \) Higgin \(\frac{1}{3} \) Car Loghlin \(\hat{0} \) Higgin \(\frac{1}{3} \) Car Andrew Lynch \(\frac{1}{6} \) p ^t of \(\frac{1}{2} \) ye rest of y ^e \(\frac{1}{2} \) q ^r belonges to Hugh \(\hat{0} \) Kelly 2 Car \(\frac{3}{4} \) of a Car.	Killoane r Quarter Arrable and pasture	154000 034000 011000	353000 017000 003000 373000	027000 053000 026000 042000 225000 373000	Earle Clanrickard ½ Car W° Eliz. Taaffe ‡ Nicholas ffrench ‡ John Bodkin ‡ James Talbott et als ‡ Richard Dillon ‡	225	Hollow Blades ⊗
7 A B C	L ⁴ Clanmorris ½ Car. Connor O Kelly 1½ Cart. Donogh ô Kelly ½ Cart	Gortine I Qur Arrable & pasture Wast Bogg Shrubby wood & profitable	082000	2360,.00	$ \begin{cases} 0300.00 \\ 0250.00 \\ 0280.00 \end{cases} $ $ \begin{cases} 0990.00 \\ 0840.00 \\ 0260.00 \end{cases} $	Earle Clanrickard ½ Cart W° Gerrald Dillon ≠ Sr ffran Gore ∠ Maw: Archdeacon ≠ James Daly by y° name of Cappoghloskie ≠		p. 177
8 A B	L ^d Clanmorris I Cart & ½ & ½ of a Quarter Hugh ô Kelly ½ of ½ a q ^r Donogh O Kelly ½ Car	Creran r Qur Arrable & pasture Wast Bogg A shrubby Boggy pasture } profitable	096000	255000	096000 017000 026000 098000 020000	Earle Clanrickard 1 Car & ½ & ½ W° Gerrald Dillon ≠ James Daly by y° Name of Ardroe Teige Kelly ≠		
9 A B C D	L ^d Clanmorris 1 Car & ½ Connor ô Kelly 1½ Car Donnogh Kelly y ^e like	Corsgagh i Quarter Arrable and pasture Pasturable Bog i/20 profit. Heath 1/3 profitable Shrubby wood 1/4 profitable	311000 012000 010100	362000 016200 006100 003300 388200	117000 097000 063000 063000 048000 063000	Arthur Upton 4 Earle Clanrickard ½ Cart W° John Shea ‡ James Daley ‡ John Shea ‡ Garrett Moore y° same past to John Shea above		
A B C	John McSwyny 3 half Car Edm ⁴ ô Kelly ¾ of a Car Teige O Dally rest of the Quarter	Marwood i Qu [†] Arrable & pasture	345000 012000	401000 038000 006000	171000 280000	Thomas Louelace ∠ Richard Barnewell ‡		
A B C	Rich ⁴ Martin Lawyer	Carroholy ½ Qur Arrable and pasture		154000 019000 005000	002000	Anthony ffrench ≠ Redmond Magrath ≠	178	John Trench ⊗
12 A B C	Rich ⁴ M ^e ffarro ô Kelly ¹ / ₆ part Jn ⁶ boy Carbro Kelly ¹ / ₅ p ⁴ L ⁴ Clanmorris 1/10 part Will. Oge ¹ / ₅ part		018000	160000 009000 006000	017000 080000 078000	Earle Clanrickard ⅓ q ^r W° Anthony ffrench ≄ Arthur Upton ∠		

Co. Galway : Ballymeward Parish : Teaquin Barony

No. of Refer- ence in ye Alpha- bett	Proprietors Names Anno: 1641	Denominations	Number of Acres unpro- fitable	Numbr, of Acres pro- fittable	No. of profittable Acres disposed of on ye Acts	To whom soe disposed wth their Title whether by Decree, Certificate of Patent, References to ye Record thereof	No. of ye Book or Roll & of ye Page or Skin	No. of ye pfittable Acres remaining undisposed
A B C D E	Loghlin Kelly of Aghram	Dereleagh 2 Qurs Arrable and pasture	046000 071000 113000 004000	492000 002200 024000 056200 004000	579000	Duke of Ormond 4		
14	Hugh M°Ward	Ballymeward 2 Qurs I Cartron & ye \(\frac{1}{3} \) pt of \(\frac{1}{2} \) a Car & \(\frac{1}{2} \) pt of a Cart & \(\frac{1}{2} \) pt of ye \(\frac{1}{2} \) pt of a Qur and ye 2/II pts of a Qur Mortgaged to Richd Moilyn						p. 178
	Rich ^d Martin	½ a Cart & ½ pt of ½ Cartron & the 1/20 pt of Quarts & 1/40 pt of a Quarter						
	Teig Keogh Kelly	½ a Cartron & ½ pt of ½ Car & the ½ pt of a Qur & ye ½ part of a Cart & ½ of a quar & ye 1/20 pt of a qr			}			
	Rich ^d Dullon Mortgadge of half and therest to Ennis M°Ward	of the Cartron of ye Mill & 1/2 of 1/2 a Cartron			400000	Arthur Upton ∠		
В & C		Arrable pasture Two parcells of Heathy pasture } † profitable	086000	457000	074000	Richard Martin #		
D		Wast Bogg	026000	513000	049000	Richard Dillon 4		
15	Teige ô Kelly $\frac{1}{2}$ of q^{r} .	. Killminett 1 Qu ¹			- 1			
A B C 16	W ^m ô Kelly $\frac{1}{3}$ part L ^d Clanmorris $\frac{1}{3}$ of a qu ^r .	. Arrable & pasture		130000	047000	Earle Clanrickard ⅓ q ^r W° Hugh & Slisly Kelly ≠		
10	20.			141000				
A B C	Christopher Pettett	Monenehelty ½ a Qur Arrable & pasture Shrubby Pasture ½ wast Heathy pasture ½ profitable		066000	061000	Hugh & Sisley Kelly #		
		Treatiny passine 3 prontable	. 012.,000	085000	025000	Jeoffry Pendergast \$\psi\$		
17 A B C	Loughlin O Kelly I Car Teige Keagh Kelly I Car Christoph [‡] Pettit I Car	Lescube 3 Cartrons Arrable & pasture Bogg 1/20 profitable Heathy pasture ‡ profit	. 021000	063000 001000 005000	070000	Hugh & Sisley Kelly ≠		p. 179
		8 88 5 5		069000				
18 A		Scarrid 1 of a qr Arrable & pasture		052000	052000	Duke of Ormond 4		
19 A B	Bpp Clonfert	. Kilcoonagh ½ Quart ^r Arrable & pasture Bogg 1/20 profitable		093000	096000	B of Clonfert 1 qr		
				096000				

Co. Galway: Ballymcward Parish: Teaquin Barony

No. of Refer- ence in ye Alpha- bett	Proprietors Names Anno: 1641	Denominations	Number of Acres unpro- ffitable	Numbr. of Acres pro- fittable	No. of profittable Acres disposed of on ye Acts	To whom soe disposed wth their Title whether by Decree, Certificate or Patent, References to ye Record thereof	No. of ye Book or Roll & of ye Page or Skin	No. of ye pfittable Acres remaniing undisposed
20 A B C D	Christoph Pettit Teig Keath Kelly	The state of the s	059000 006200 027200	271000 005000 006200 001200	204000	Garrett Dillon Arthur Upton Plus		*
21 A B C	Laughlin ô Kelly	Annagh I Qu ^r Arrable and pasture Bogg I/20 profitable Wast Bogg	083000	478000 004000 482000	482000	Duke of Ormond ∠		
22 A B		Controversie between ye proprietors of ye qr of Chymore and the qr of Annagh Turf Bogg 1/15 profitable Good pasture	028000	002000	011000	Edward Lynch ffitz Peeter \$\pm\$ Anthony Browne et als \$\pm\$		
23 A B D		Clymore I Qur Arrable and pasture Two parcells of Heath 1/2 profit Wast Bogg	031000	1110,.00 0160.00	057000	Edward Lynch ffitz Peeter ‡ Anthony Browne et als ‡		
24 A	Rich ^d Dillon Laughlin ô Kelly	Gortiruine 1 Qur Arrable & pasture		080000	040000	Anthony Browne et als #		
25 A B D		Lescune 2 Qu ⁷⁸ Arrable and pasture Two parcells of Bogg 1/20 profit Heathy Pasture ‡ profitable	061000 028000	226000	238000	Ann Marchioness of Clanrickard 2 q ^r Earle Clanrickard 2 q ^{rs} W°		p. 180
26		A Parcell of Gleabe Land being in the two p ^{ts} of Ballymeward Arrable and Pasture		238000	G Land			

Co. Galway : Clonkinecarrole Parish : Teaquin Barony

C R Course Course B Bogg I Bogg I	& Pasture pasture ½ profitable pasture ½ profitable /30 profitable /40 profitable /20 pasture ½ profitable /40 profitable	358000 017000 007000 002000 013000 005000 001000 403000	W ^m Brabason ≠ Earle Clanrickard ½ q ^r Arthur Upton ∠ Plus
-----------------------------------	---	--	--

Co. Galway : Clonkinecarrole Parish : Teaquin Barony

No. of Reference in ye Alpha- bett	Proprietors Names Anno: 1641	Denominations	Number of Acres unpro- fitable	Numbr. of Acres pro- fittable	No. of profittable Acres disposed of on ye Acts	To whom see disposed wth their Title whether by Decree, Certificate or Patent, References to ye Record thereof	No. of ye Book or Roll & of ye Page or Skin	No. of ye pfittable Acres remaining undisposed
A X B P R S K	W m ô Kelly 5/6 p ts of a q t Hugh ô Kelly & part Torne out {	Sheehane ½ of a Qur Arrable Another parcell of Arrable Boggy 1/12 pt profitable Another peell of Bog 1/12 prof. Pasture ½ profitable Wood pasture ½ profitable Bogg 1/30 profitable	003000 002000 003000 300000	038000 005000 001000 001000 008000 008000 0100000	049000	W ^m Brabason ≠ Nicholas ffrench ≠		p. 181
3 A B Y C W X	Connor ô Kelly 3 Car Connor McDonnogh ô Kelly 1 Cartron	Ballyglasse I Qu ¹ Arrable Bogg I/30 profitable Another parcell of Bogg ½ profitable Another peell of Bog I/10 prof. Short wood pasture ½ profit. A parcell of Bogg I/30 profit.		345000	0860,.00	Irrill ffarrell ≠ W ^m Brabason ≠		
4 A W X B R K S I	Teig ô Dally 5/6 parts Hugh ô Kelly & part	Gortnalone I Qur Arrable and pasture Short wood ½ profitable Another parcell short wood ½ part profitable Bogg I/10 part profitable Bogg wast Bogg I/16 profitable Shrubby pasture ½ profitable Arrable Bogg ½ profitable	017000 005200 013000 074000	156000 008000 002200 001000 006200	060000	John Shea ≄ Arthur Upton ∠		
A B P C X W Y	ð Kelly i part Connor ð Kelly i part	Sheehane ½ of a qr Shanballymore ½ More of a qr Part Arrable Bogg 1/20 part profitable Bogg 1/12 pt profitable Course pasture ½ profitable Course pasture ½ profitable Wood ½ profitable Arrable Arrable	015000	085000 004200 001200 003000 002200 012200 004000 073000	014000	Irrill ffarrell # Nicholas ffrench # Plus		p. 182
A B K R C	Lady Clanmorris ½ qr Connor McDonnogh ở Kelly ½ a Quarter	Clonkine 1 Quart Arrable Wast Bogg Another Bogg ½ profitable Another Bogg 1/30 profitable Course pasture ½ profitable	100000 049000 175000 042000	177000 007000 006000 022000 203000	101000	Sr ffran Gore ∠ Maw. Archdeacon ‡ Plus		

277

Co. Galway: Clonkinecarrole Parish: Teaquin Barony

No. of Refer- ence in ye Alpha- bett	Proprietors Names Anno: 1641	Denominations	Number of Acres unpro- ffitable	Numbr. of Acres pro- fittable	No. of profittable Acres disposed of on ye Acts	To whom soe disposed wth their Title whether by Decree, Certificate or Patent, References to ye Record thereof	No. of ye Book or Roll & of ye Page or Skin	No. of ye pfittable Acres remaining undisposed
7 A B C Y W X M E O H I	Bourke Clanmorris	Carrowmore & Ballychloane 2 Qurs Arrable Bogg ½ part profitable Course pasture ½ profitable Bogg 1/20 profitable Wast Bogg Bogg 1/10 profitable Bogg wast Pasture ½ profitable Pasture ½ profitable Another peell pasture ½ profitable I Pasture ½ part profitable	030000 019000 062000 226000 0178000 013000 007000 002000 006000	224000 005000 009000 003000 002000 006200 007200 002000 003000 262000	262000	Earle Clanrickard 2 qrs W°		
8 A W B C K N O	Lady Clanmorris &c	Lenareagh I Qur Arrable High wood wth Some Shrubs 1 } A parcell of Bog 1/30 profit Course heathy pasture 1 profit Bogg 1/30 profitable Course pasture 1 profitable Bogg 1/12 profitable Another parcell of Bogg 1 profitable Bogg 1/2 profitable Another parcell of Bogg 1 profitable Bogg 1/2 profitable	135000 164000 045000 089000 011000 021000 072000	258000 067000 006000 006200 003000 004000 002000 004300 000I00 351200	175000	Earle Clanrickard ½ qr W James Daley ≠ Arthur Upton ∠		7.183

Co. Galway : Knockmoy Parish : Teaquin Barony

A C B D	Sr Thomas Blake	Knockmoy i Qur Arrable Meadow & pasture Course pasture \(\frac{1}{2} \) profitable Bogg \(\frac{1}{2} \) profitable Meadow	026000	146000 014000 014000 019000	193000	Walter Blake ∠	
2 A S W C A P B	Sr Thomas Blake Torne out	Cullagh 4 Qurs Arrable & pasture Pasture ½ profitable Wood wast ½ profitable Course pasture ¾ profitable Parcell Arrable Course pasture ¾ profitable Parcell in Controversie ⅓ profitable Another parcell in controversie ⅓ profitable Another Small parcell in Controversie ¾ profitable	008000	690000 009000 157000 100000 024000	1033000	Walter Blake Z	p. 184

Co. Galway : Knockmoy Parish : Teaquin Barony

No. of Refer- ence in ye Alpha- bett	Proprietors Names Anno: 1641	Denominations	Number of Acres unpro- fitable	Numbr, of Acres pro- fittable	No. of profittable Acres disposed of on ye Acts	To whom soe disposed wth their Title whether by Decree, Certificate or Patent, References to ye Record thereof	No. of ye Book or Roll & of ye Page or Skin	No. of ye pfittable Acres remaining undisposed
3 A B	Sr Thomas Blake	Feigh r Quarter Arrable pasture Bogg 1/30 part profitable	398000	135000	149000	Walter Blake ∠		
4 A B	Walter Brown	Feigh I Qur Arrable and pasture Parcell Bog I/Io profitable	006000	143000 001000 144000	144000	Nicholas Browne ‡		
5 CTPBFWRKC	Walter Brown	Moyne I Qur Arrable and Pasture Course pasture \(\frac{1}{3} \) profitable Course pasture \(\frac{1}{3} \) profitable Course pasture \(\frac{1}{3} \) profitable Bog I/16 profitable Wood \(\frac{1}{3} \) profitable Bogg I/16 profitable Course pasture \(\frac{1}{3} \) profitable A parcell in Controversie	016000 040000 038000 042000	260000 008000 002000 019000 003000 011000 004000	326.,000	Nicholas Browne ≄		
6 A W X C K E T R F Y	Walter Browne	Newtowne 4 Qurs Arrable and Pasture Wood ½ wast Wood ½ profitable Course pasture ½ profitable Parcell of wood profitable Turfe Bogg ½ profitable Another parcell ½ profit. Course pasture ½ profitable A parcell of Controversie ½ profitable A parcell of Controversie ½ profitable A parcell of Controversie ½ profitable Bogg 1/30 profitable	064000 014000 167000 003200 003200 002000 058000	612000 128000 0140.00 0830.00 0160.00 000200 0010.00 0010.00 0290.00 040.00 030.00	877000	Nicholas Browne ≠ James Darcey ≠		p. 185
7 A C B R W K X Y E X		Coulurhe & Drissighane 2 Quis Arrable Course pasture 1 profitable Course pasture 2 profitable Course pasture 2 profitable Wood profitable Arrable Arrable Wood profitable Bogg 1/30 part profitable I Car. Course past. 1 profit:	232000 029000 223000	145000 077200 029200 074200 085000 014000 093000 054000 004200 004200	107000 185000 218000 071000	Robert Kirwan ‡ Robert Blake ‡ James Lynch ‡ Mathew Lynch ‡		

Co. Galway : Killosollan Parish : Teaquin Barony

No. of Refer- ence in ye Alpha- bett	Proprietors Names Anno: 1641	Denominations	Number of Acres unpro- fitable	Numbr. of Acres pro- fittable	No. of profittable Acres disposed of on ye Acts	To whom soe disposed wth their Title whether by Decree, Certificate or Patent, References to ye Record thereof	No. of ye Book or Roll & of ye Page or Skin	No. of ye pfittable Acres remaining undisposed
A B		Kinolare i Qur and a half Arrable and Pasture Pasturable Heath & Bogg † profitable	100000	238000	288000	John Bellew et als≠		p. 186
A B	Tho. Lynch ½ a Car Teige M°Egan ½ Car, Rich ^d Betagh I Car Edm ^d Egan I Car Donnogh Kelly I Car.	Carrowkeele I Qur Arrable Pasturable profitable	081.,000	156000 027000 183000	183000	John Bellew et als≠		
3 A B	Ea. of Clanrickard	Lisleagh r Qur Arrable and Pasture	Bar ^o . Killconnell	123000 008000 131000	131000	Earle Clanrickard r qr W° Rich ⁴ Dillon 4-		
4 A	Rich ^d Dillon	Liskelly ½ Qur Arrable and Pasture	₹).	045000	045000	Richard Dillon 4 John Bellew		
5	Teig Kelly 3 Cartrons Teige McEggan	Glanloghra I Qu ^I I Car. Arrable and Pasture		080.,0,.00	080000	John Bellew et als ≠		
6	Rorey Kelly & pt thereof Coochy Kelly & pts	Cappaghvarroge ½ a Qur This ½ Qur is half Arrable and good Pasture Heath & Bogg ¼ profitable	082000	109200 027000 136200	136000	Thomas Louelace &c ∠		
7	Teig Kelly r Cart & 1/3 of a Cartron Donogh Moile Kelly r Cartron Rory Kelly one Cartron and 2/3 of a Cartron	Cappaghvarroge Arrable and Pasture Pasturable heath & Bogg profitable	1490,.00	100000	150000	Thomas Louelace &c∠		
8 A B	Teige Kelly	Gallagh ½ Qur Arrable and Pasture Bogg 1/10 profitable		173000	174000	Thomas Louelace &c 4		p. 187
9 A B W C	Teige Kelly 1 part Donogh M°Hugh Kelly 3 parts	Lehinagh ½ Qur Arrable and Pasture Heath & Boggy Pasture ‡ profitable Underwood Pasture ½ prof. Bogg 1/10 profitable	162000 010000 018000	294000 041000 005000 002000	0010,.00	George ffrench ♯ Thomas Louelace ∠		

Co. Galway : Killosollan Parish : Teaquin Barony

of fer- ce ye ha- ett	Proprietors Names Anno: 1641	Denominations	Number of Acres unpro- flitable	Numbr. of Acres pro- fittable	No. of profittable Acres disposed of on ye Acts	To whom soe disposed wth their Title whether by Decree, Certificate or Patent, References to ye Record thereof	No. of ye Book or Roll & of ye Page or Skin	No. of ye pfittable Acres remaining undisposed
0	L ^d Clanmorris 1 Car and a ½ Cartron	Crannagh 1 Qur						
3	William Kelly ½ Cart Teige Kelly ½ Qu*	m c m m 1 1 m c1 11	022000	088000	099000	Earle Clanrickard 1 Car & ½ W° Thomas Louelace &c ∠		
				099000	J			
	Teige & William Kelly .	Legan ½ Quarter Arrable & Pasture		068000	64000	John Bellew et als \$\pm\$ Sr Henry Slingsbey \$\pm\$		
		Corrgirryboy ½ Qur		1000 0 00	1			
		Arrable and Pasture Pasturable Bogg & profit.	044000	133000	144000	Sr Henry Slingesby 4		
	// //			144000		*		
	Teig Kelly 🖁	Loghan ½ Qu* Arrable and Pasture		056000	056000	Sr Henry Slingsby #		
	W.	Graganevdoge ½ Qu ^r Arrable and pasture		060000				
		Pasturable Bog Turf ½ profit	003000	003000	063000	Sr Henry Slingsby ≠		
				063000	-]			
		Graganevidoge other ½ Qr Arrable and Pasture		061000		Sr Henry Slingsby 4		
		Pasturable Bog ‡ profitable	029000	070000	070000	5. Helly Singsby 4		
			7		-)			
5	Rorey Kelly .	One third Arrable	030000	023000	038000	Sr Henry Slingsby ≠		1
				038000				
,	B L ^d Bpp Elphin	. Killosallan 4 Qurs				"		
	o app appar	Arrable & pasture		409000				
		Pasturable Heath & Bogg † profitable	449000	112200	319000	Sr Henry Slingsby #		
	1 1 1 1 1 1	Pasturable und wood prof Pasturable Mountain prof Bogg 1/15 profitable	173000	020000	638000	Richard Dillon 4		
		Pasturable undrwood 1 prof underwood 1 profitable	008000	004000		= '		
				634000				
3		Heathy Pasture in Controversy between the Quarter of Col-						
		traghnapally & Gortinemona 1 profit.	012000	004000	004000	George ffrench \$\pm\$		
	Rich ^d Dillon	. Caltraghnapallis als Carnanan i Quarter			1			
	*	Arrable & pasture Turf Bogg of ye Same pasturable		065000				
		& profitable Arrable & pasture Heath pasture mixt with good		089000	175000	Sr Henry Slingsby ≠		
		pasture 1 profitable	060,.0,.00	021000				
				175000		100 - 100 - 200	1	

Co. Galway : Killosollan Parish : Teaquin Barony

No. of Refer- ence in ye Alpha- bett	Proprietors Names Anno: 1641	Denominations	Number of Acres unpro- ffitable	Numbr, of Acres pro- fittable	No. of profittable Acres disposed of on ye Acts	To whom soe disposed wth their Title whether by Decree, Certificate or Patent, References to ye Record thereof	No. of ye Book or Roll & of ye Page or Skin	No. of ye pfittable Acres remaining undisposed
20 A	Christoph ^r Pettit	Gortinniova i Car Heath pasture mixt wth good pasture 1 profitable Arrable	043000	015000 011000	026000	George ffrench ≠		*:
21	Rich ^d Dillon ,	Bar° Killconnell Heath in Controversie between y° Quartr of Lughma & Gurtinnora 1 profitable	003,,0.,00	001000	001000	S* Henry Slingsby #		
22	Rich ⁴ Dillon	Baro Killconnell Lughina i Quarter Arrable and pasture mixt wth Heathy pasture 80 acres 1 profitable	040000	149000	149000	Richard Dillon 4		p. 189
23 B	Rich ⁴ Dillon and Christoph ^r Pettit	Heathy Pasture in controversie between the qr of Lughina } profitable Turf Bogg } profitable	004000	002000	004000	Jasper ffrench #		
24	Earle Clanrickard	Levarhunadalur ½ Qur Arrable and pasture		070000	\[\begin{pmatrix} 070000 \\ 070000 \\ \ \ \ \ \ \ \ \ \ \ \ \ \ \	Earle Clanrickard 1 q* W° Richard Dillon 4		
25 A B	Rich ^d Dillon	Carryarry I Qur Arrable and pascure	046000	090000 046000	108000	Richard Dillon 4 Richard Dillon 4		
26 B		Clogher 5 Car Arrable and pasture Bogg 1/10 profitable	102000	375000 oir000 386000	386	Jasper ffrench ≄		
27	Christoph ^r Pettit	Listorley & Shanballyhoy r Qu* Arrable and pasture		158000	006000	George ffrench # Murragh Teirna #		
28 B		Bar o Tirconnell [So] Cloone-cleue & Iskerwolegrene 2 Car. Arrable and pasture	015000	036000	052000	Jasper ffrench ≠		
29	Earle Clanrickard	Cartronahinduff r Car Arrable and pasture		022.,0,,00	{ 022000 022000	Earle Clanrickard 1 Car W° Richard Dillon 4		
30	Teige Keagh Kelly	Cloonahalloonagh i Car Arrable and pasture		028.,0,,00	028.,000	Jasper ffrench ≠		p. 190 John Trench — 28000 ⊗ [Acres]
31	Christoph ^r Pettit	Gortevalley Gornapish & Cloona- nowle 3 Cartrons Arrable & pasture		105000	105000	Jasper ffrench ≠		

Co. Galway : Killosollan Parish : Teaquin Barony

No. of Refer- ence in ye Alpha- bett	Proprietors Names Anno: 1641	Denominations	Number of Acres unpro- ffitable	Numbr. of Acres pro- fittable	No. of profittable Acres disposed of on ye Acts	To whom see disposed with their Title whether by Decree, Certificate or Patent, References to ye Record thereof	No. of ye Book or Roll & of ye Page or Skin	No. of ye pfittable Acres remaining undisposed
32 B	Teige Keagh Kelly 2 Car Donnogh ô Lyne 1 Car	Cartron-keele Lisnagappagh & Lisanisk 3 Car Arrable and pasture	158000	124000 023000	043000	Walter Blake ∠ Erasmus Spillman ∠		
33 B	Earle Clanrickard	Shroohanafosta r Car Arrable and pasture Pasturable Turf Bog ‡ profit	030000	051000	061,.0,.00	Earle Clanrickard 1 Car W° Richard Dillon 4		

Co. Galway : Killoscoboe Parish : Teaquin Barony

A B	John & Maning of Morlogh	TO CONTRACT OF THE PROPERTY OF	012000	2290,.00	229.,0,,00	Math ffrench ∠	p. 191
A B	Coñor ô Kelly		III000	145000	019000 029000 032000 029000	Patrick Bellew #	
				182000	056000		
A B C	*	Bogg 1/20 profitable	0170.,00 042.,0.,00	120000 001000 021000	067000	Carbrey Kelly ≠ Patrick Bellew ≠	
				141000	007		
4 A B & C D E	L ⁴ Clanmorris ² parts rest Teig 6 Maning	Eskerow I Qur Arrable and pasture Two parcells of wast Bogg Pasturable Bog I/I2 profit High open wood mixt wth	II20,.00 0100.00	339000	234000	Earle Clanrickard & of a qur W°	
-		Shrubs ½ profitable	}	351000	117000	Patrick Bellew ⅓ qr ≠	
5 A B	Teige & Kelly of Gallagh	Dogg vice profitable	078000	092000	096000	Mathew ffrench ∠	
				096000			
6 A	W m Kelly ffz Hugh	Corrgeryeater ½ Qur Arrable and pasture		057000	059000	Mathew ffrench 4	
7 A	L ^d Clanmorris	Ballenesorough 1 Qur Arrable and pasture		217000	{ 108200 072000 108200	Earle Clanrickard 1 Car W° Mathew Lynch # Richard Dillon #	

283

Co. Galway : Killoscoboe Parish : Teaquin Barony

No. of Refer- ence in ye Alpha- bett	Progrietors Names Anno: 1641	Denominations	Number of Acres unpro- fitable	Numbr. of Acres pro- fittable	No, of profittable Acres disposed of on ye Acts	To whom soe disposed wth their Title whether by Decree, Certificate or Patent, References to ye Record thereof	No. of ye Book or Roll & of ye Page or Skin	No. of ye plittable Acres remaining undisposed
A B C	Law. Bodkin 1½ Qu² L ⁴ Clanmorris 1½ Car Hugh ô Maning 1 Car Jnº Kelly § of a Cartron the heires of Dermot ô Morris the rest	Ballynegrasbeny 2 qrs Arrable and pasture	008000 066000	3440,.00 0010.00 0220.00 3670.00	007000 249000 }	Nicholas ffrench # Mathew ffrench # Earle Clanrickard 1 Car W°		**
9 A B C	Hugh ô Maning ½ pt Teige ô Maning & John Oage ½ part Donnogh ô Maning ½ pt	Menloghoter ½ Qur Arrable and Pasture	021000	141,.000 001,.0.00 002,.0.00 1440.,00	144000	Mathew ffrench ∠	*	p. 192
10 A	AB Bpp Tuam	Kilfilgy I Cartron Arrable & Pasture		018000	018,,0,,00	AB of Tuam		
A B		Meniogheater ½ Qu² Arrable & Pasture	026000	121000	129000	Mathew ffrench ∠ George ffrench ⊅		
A B C	Tho. Maning ½ pt John Maning ¾ of ½ and ½ of ye other ½ Teige ô Kelly of Gallagh ½ of the ½ Donogh ô Maning ¾ of the ½ Teige ô Maning MeDonnell Reagh ½ of ½ part Hugh ô Maning ⅙ of ½ of it	Commons of Menlogh Arrable & Pasture Bog 1/20 profitable Heathy ½ profitable	015I00 008I00	111000 000300 003300	115000	Mathew ffrench ∠		
A B C D	Tho. Maning r Cartron Jnº Maning t of t qr Hugh ô Maning t of t qr Donogh ô Maning t of t qr Teige ô Maning t of d qr Teige ô Kelly of Gallagh r Cartron	Crosseater r Qu* Arrable and pasture Course heathy Boggy pasture r/10 profitable Wast Bogg Controversie of Course Heath r/10 Profitable }	074000 089000 031000	096000	107000	Mathew ffrench 4		
14 A B	Thomas & Maning	Crossoter 1 Qu* Arrable and Pasture	269.,0.,00	145000 008220 153220	154,.000	Mathew ffrench ∠		p. 193
A B C	William McEgan	Knockavilly 3 half Quarters Arrable and Pasture Bogg 1/20 profitable Heathy Pasture 3 profitable	028000	145000 001200 002200	009000	James ffrench ≠ Mathew ffrench ∠		

Co. Galway : Killoscoboe Parish : Tiaquin Barony

No. of Refer- ence in ye Alpha- bett	Proprietors Names Anno: 1641	Denominations	Number of Acres unpro- fitable	Numbr. of Acres pro- fittable	No, of profittable Acres disposed of on ye Acts	To whom soe disposed wth their Title whether by Decree, Certificate or Patent, References to ye Record thereof	No, of ye Book or Roll & of ye Page or Skin	No. of ye pfittable Acres remaining undisposed
16 A B C D	Thomas Lynch ffz Sleven	Monning 3 Qurs & ½ Arrable and Pasture Heathy Pasture mixt wth Shrubb ½ profitable Bogg 1/20 profitable Heathy pasture ½ profit.	118000 028000 012000	163000 059000 002000 004000	228000	James ffrench ≄		
17 A B	Catling ô Maning ½ qr William Challener i Car Hugh ô Maning ffz Thomas i Cartron	Ogheloghell I Qu* Arrable and Pasture	E 60 5 5	178000 001000	048000 001000 004000 110000 116000	Mathew ffrench ≠ James ffrench ≠ George ffrench ≠ Thomas Manin ≠ Nicholas ffrench ≠		
18		A Parcell of Gleab Land Arrable and Pasture in the Quarter of Escarrow		004000	004000	Č Land		

Ex. p. W. H. Clerk in y. Qt. Rts.

Barony of Dunmore

containing the parishes of

	TUAM .		• •	**	• •	286
	DOWNEMORE1.				A1.	291
	ADDERGOOLE .				293,	298
Υ.	LISKEWY (LISE	KEEVY)			4040	300
	KILLCONLEY		• •	**		304
	KILBYNON					307

¹ For remainder of this parish see p. 171

Co. Galway : Tuam Parish : Dunmore Barony

o. of Refer- ence n ye dpha- bett	Proprietors Names Anno: 1641	Denominations	Number of Acres unpro- ffitable	Numbr. of Acres pro- fittable	No. of profittable Acres disposed of on ye Acts	To whom see disposed with their Title whether by Decree, Certificate or Patent, References to ye Record thereof	No, of ye Book or Roll & of ye Page or Skin	No. of ye pfittable Acres remaining undisposed
3	Bipp Tuam	East Quarter		224000	224000	AB of Tuam		p. 195
	Bipp Tuam	West Quarter		269000	269000	AB of Tuam		
	Earle Clanrickard	Arglonane i Qu ^r	•	089000	089000	Earle Clanrickard r qr W°		
4	Sr Dom: Browne & Henry ffrench	Kilcloghan i Qu'	The second of th	234000	234000	Lord Kingston ∠		
5	Sr Dom. Brown and Henry ffrench	Lissenarne i Qur Arrable & pasture		102,,0,,00	102000	Lord Kingston ∠		
6	L ^d Brimingham r Car Patrick Darcey r Car Walter Sherard 2 Car Martin ffrench 3 Car			149000	038000	Gerrald Dillon ≠ Martin Kirrewan ≠		
7	3	Ardahuma 1 Qur Arrable and pasture		083000	083000	Earle Clanrickard 1 q* W*		
8	L ⁴ Brimingham	Arrable and pasture	. 047000	463000	463000	Martin Kirrewan #		
9	L ^d Clanrickard	Arrable and pasture	. 143000	066000	066000	Earle Clanrickard I qr W°		
10		I Cartron	004,.0,.00	030000 024000 031000 045000	030000	AD of Tuam 1 Car Marcus Kirrewan 4		
				130000	030000	Marcus Browne ≠		
II	C#A			139000	139000	Martin Kirrewan ≠		p. 19
12		Clonmogh I Qur Arrable & pasture Wast Bogg	018.,0.,00	0670.,00	054000	Gerrald Dillon by ye name of Clo	moyle ≉	
13	Patrick Darcey	. Gortuassonare i Qur Arrable and pasture		1480,.00	148000	Gerrald Dillon ≠	[Acres]	Edw ^d Crow ⊗
14		777	081.,000	209000	209000	James Bodkin ≄		
		- Cardena		008000	008000	Dominick Browne ♯ James Bodkin ♯		
15	Patrick Dorcey	. Killelanebeg i Qu ^r Arrable and pasture		077000	077000	James Bodkin≠		
16	L ^d Brimigham James Lallis	Wast Bogg	036000	086000	\[\begin{cases} 063000 \\ 005000 \\ 018000 \end{cases} \]	Lord Athenree ≠ W™ Higgin ≠ Loughlin Conner ≠		

¹ p. 194 blank in text, save for the list of parishes (as on p. 285 of this volume), which is a modern addition in pencil.

Co. Galway : Tuam Parish : Dunmore Barony

No. of Refer- ence in ye Alpha- bett	Proprietors Names Anno: 1641	Denominations	Number of _ Acres unpro- intable	Numbr. of Acres pro- fittable	No. of profittable Acres disposed of on ye Acts To whom soe disposed with their Title whether by Decree, Certificate or Patent, References to ye Record thereof or Ski		No. of ye Book or Roll & of ye Page or Skin	No. of ye pfittable Acres remaining undisposed
17	James Lawlyes	Carrowcasiane I Qur Arrable and pasture	010000	1250.,00] 125000	Gerrald Dillon ≠	[Acres] 125	Edw ^d Crow ⊗
18		Lisuale I Qur Arrable and pasture Wast Bogg	035000	060000	060000	Loughlin Conner #		
19 A C		Lisuale r Quarter & a half A parcell in Controversie Another parcell of ye Same being Turlogh ½ wast	032000	085000	084000	Oliver Browne # George ffrench #		p. 197
20	L ⁴ Brimigham and Edm ⁴ Brimingham	Gilloges r Qur Arrable and pasture	036000	0510.,00	011000 044000 038000	Oliver Browne \$\neq\$ Gerrald Dillon et als \$\neq\$ W \$^m\$ Higgin \$\neq\$		
21	Rich ⁴ Birmingham	Morle r Qur Arrable and pasture		054.,0,.00	054000	Martin Kirrewan ≠		
26 A B C D	L ⁴ Birmingham	Oughluske I Qur Arrable and pasture	014000 009200 added 013200	043000 004000 009200 014000 013200	010000	Gerrald Dillon ≠ Lord Athenree ≠ Plus		
28	Donnell Lawlles	Ranamary r Qur Arrable and pasture		138000	138000	Joseph Nollan≠		
29 A	Idem	Caronalaghy Ara. & Pa r qr Wast Bog of ye Same	017000	067000	} 0090.00 058000 119000	Gerrald Dillon ≠ Richard Joyce ≠ Lord Bermingham ←		
30 A B C	L ^d Birmingham	Killelanemore I Qur Arrable and pasture Wast Bog	The second second second	097000	097000	Richard Joyce		
$\left. \begin{smallmatrix} 31\\ A\\ C\\ D \end{smallmatrix} \right\}$	L ^d Birmingham	Grage i Qu' Arrable and pasture Wast Bog	1999 923 1992	076000	076000	Lord Athenree ≠	7	
32	L ^d Birmingham	Carrowreough 1 Qu ⁷ Arrable & pasture Wast Bog	010,,0.,00	181.,0.,00	055000	Joseph Nollan et als ≠ Gibbon ffitz Gibbon ≠		
33	Earle Clanrickard	Carrowtanlask r qur Rough pasture wast	036000	1460,.00	\[\begin{pmatrix} 004000 \\ 068000 \\ 024000 \\ 050000 \end{pmatrix} \]	Lord Athenree ≠ Earle Clanrickard ⅓ q* W°		p. 198
34	Marcus Kirrewan fiz Dominick	Rahogart i Qur Heathy pasture 1 wast	021000	106000	106,,0,.00	Lord Athenree ≠		
36 A	L ^d Birmingham	Shanuahlaske r Qur Arrable and pasture	The second was been	114000	084000	Lord Athenree ≠ George ffrench ≠		*

Co. Galway : Tuam Parish : Dunmore Barony

Refer- ence in ye Alpha- bett	Proprietors Names Anno: 1641	Denominations	Number of Acres unpro- flitable	Numbr, of Acres pro- fittable	No. of profittable Acres disposed of on ye Acts	To whom see disposed wth their Title whether by Derree, Certificate or Patent, References to ye Record thereof	No, of ye Book or Roll & of ye Page or Skin	No. of ye pfittable Acres remaining undisposed
38	L ^d Birmingham	Dromaskin i Qur Arrable and pasture		1430,.00	143000			
40	L ⁴ Birmingham	Rahogart r Qur Heathy pasture wast 1/4	. 030.,0,.00	092000	092,,0,,00	Lord Athenree ≠		
41		Knockuallorie i Quart ^r Arrable & pasture mixt ½ wast	048000	144000	144000			
42		Kilnacorse i Car Pasture		062000	062,,0,.00	Gibbon ffitz Gibbon ≠		
A D		Poulnafuke I Car Arrable and pasture Wast Bogg Woody pasture 1 profit	. 126000	046000	047000	Gibbon ffitz Gibbon ≠		
				047000				
45	Tho. Birmingham	r Cart. of Poulenafrube Arrable and pasture Another parcell profit.	. 033000	156000 028000	1840,.00	Gibbon ffitz Gibbon ≠		
			-	184.,0,,00				
46	John McWilliam & others		. 033000	281000	282000	Gibbon ffitz Gibbon ♯		р. 1
47	Lord Birmingham	Thonreough $\frac{2}{3}$ of a Q^r Heathy pasture $\frac{1}{4}$ wast	034000	104000	104000			
48	John Birmingham		. 027000	082000	082000	Lord Athenree #		
49 A C D	Severall Kellyes	Arrable & pasture A parcell of woody past. † part profitable	139000	120000 040000 002000	162000	Lord Athenree ≠		
	*			162000				
D A C		The state of the s	157000	270000	} 277000	Sr Robert Holmes et als ≠		
				277000				
51	Leaghually als		054,.000	249000	056000 063000 020000	Sisley Kelly et als ‡ W ^m Higgins et als ‡		
52		Knockinboy 1 Qur			010000 035000 036000 029000	Nicholas Birmingham ≠ Rickard Mcc Wm Bourke ≠		
		Arrable and pasture Pasturable wood ½ profit.	078000	141000	1		+	
				167000	167000	Sr Robert Holmes et als ≠		

Co. Galway : Tuam Parish : Dunmore Barony

No. of Refer- ence in ye Alpha- bett	Proprietors Names Anno: 1641	Denominations	Number of Acres unpro- fitable	Numbr, of Acres pro- titable	No. of profittable Acres disposed of on ye Acts	To whom soe disposed with their Title whether by Decree, Certificate or Patent, References to ye Record thereof	No. of ye Book or Roll & of ye Page or Skin	No. of ye pfittable Acres remaining undisposed
53 A C A D E		Killvallacowe Arrable and pasture Woody pasture 1/2 profit Bogg Another Bogg Another Bogg	069000 012000 015000 020900	048000	958000	Lord Athenree ≠		
				058,,000		· #		
54	Callow M°Bryan Kelly Teig ô Kelly	Killnaknock r Qur Arrable and pasture		138000	\[\begin{cases} 0.35000 \\ 0.79000 \\ 0.23000 \\ 0.45000 \\ 0.16000 \end{cases} \end{cases} \]	Andrew Blake ≠ W ^m Higgins ≠ Plus		
55 A D	Rich ⁴ Birmingham	Bellanglory r Qu* Heathy pasture † profit Parcell of Bogg 1/10 profit Gleab Land	SARAM LONG DESIGNATION OF THE PARTY OF THE P	183000 002000 003000	188000	W™ Higgins ≠		p, 200
				188.,0,.00				
56	L ^d Birmingham	Gortnaskeghy i Qui Arrable & Pasture	089000	207000	213000	Lord Athenree ≠		
57		Bogg in Comon 1/20 profitable Cont	130000	007000	001000	Plus		
58	L ^d Birmingham	Clonnagarbe i Qur Arrable & pasture		076000	076000	Lord Athenree #		
59 A:C		Drum 1 Quarter Rough Pasture & wast Parcell of Bog 1/10 profit	021200	107209	114000	Gerrald Dilion ≠	Acres	
				114000	J		Acres	Edward Wilson ⊗
60	James Rally ½ q ^r ½ q ^r Walter Birmingham ½ q ^r John Keruan ½ p ^t of a q ^r	Niarde 1 Quart Arrable and pasture		066000				
B W		Bogg 1/10 profitable The grazing ½ wast		002200	091000	Gerrald Dillon #)	
				078200	012000	Plus		
61		Bogg in Comon	035000 081000	016000			1	
				025000	.]]			
62	James Lallis Walter Birmingham John Kerreuan 4 of a q ^r	Arrable and pasture		119000	119000	Thomas Deane #		
63	James Lallis & others	Carrogerrin 1 Qur Arrable and pasture		142000	034000 047000 009000 060000 022000	Thomast Deane \$\pm\$ Margare Bermingham \$\pm\$ Anthony Browne et als \$\pm\$ ffran Blake \$\pm\$ Thomas Ruish et als \$\pm\$		p. 201

Co. Galway : Tuam Parish : Dunmore Barony

No. of Refer- ence 1 ye Alpha- bett	Proprietors Names Anno: 1641	Denominations	Number of Acres unpro- ffitable	Numbr, of Acres pro- fittable	No. of profittable Acres disposed of on ye Acts	To whom see disposed wth their Title whether by Decree, Certificate or Patent, References to ye Record thereof	No. of ye Book or Roll & of ye Page or Skin	No. of ye pfittable Acres remaining undisposed
64	L ⁴ Clanrickard	Roynkippin r Qu ^r Arrable and pasture Wast	071000	061000	061000	Earle Clanrickard 1 qr W°		
65	John Kiruan Sr Dominick Browne Provest of Tuam Archdeacon & See of Tuam	Farmabox 1 Qur Arrable and Pasture		149000	034000	Lord Kingston ∠ AD of Tuam ¾ of a q ^r		
67		Tireboy named 2 Qurs Arrable and pasture		124000	040000	Lord Kingston ∠ AD of Tuam		
66		Tuam Town		054000	\$ 008000	Lord Kingston ∠		
68	See of Tuam	Killalounty I Qur		159000	046000	AD of Tuam AB of Tuam 1 qr		
69	See of Tuam	Clonfush 2 Qurs		215000	159000	AB of Tuam r qr		
Og.				213	215000	AB of Tuam 2 qrs		
	See of Tuam	Kilelan I Quarter Arrable and pasture	025000	095000	098000	AB of Tuam 1 qr		
				098000				
71 C A		Togher 1 Quarter Arrable and pasture		127000 011200 017200	156000	Sr James Cuffe 4		
			3	156000				
72 A	[Melaghlin mc Donnogh mc Keane etc.] ¹	Lackin ½ Quarter Arrable and pasture	047000	057000	065000	Sr James Cuffe ∠		
	4 1			105000	040000	Plus		
73 A		Carrownamone ½ Qur Arrable and pasture	042.,0,,00	044000	086000	Sr James Cuffe 4		p. 202
				086000	-]			
74 A	[Henry mc Richard mc Moyler Burke etc.] ¹	Clandaran r Qur Arrable and pasture A Turlogh belonging to the 1 profitable	019000	142000	148000	Sr James Cuffe ∠		
	The second has been dead to be a second has b			148000	-]			
76 A		Clonalkeragh 2 Qurs Arrable and pasture	016,.000	091000				
		Laurence III		096200	105200	AB of Tuam 2 qrs		
75 A		Bogg in Comon A parcell belonging † pro.	046000	009000				

¹ Names supplied from Headfort book of survey and distribution.

Co. Galway : Downemore pt Parish : Dunmore Barony

7								
No. of Reference in ye Alpha- bett	Proprietors Names Anno: 1641	Denominations	Number of Acres unpro- ffitable	Numbr. of Acres pro- fittable	No. of profittable Acres disposed of on ye Acts	To whom soe disposed wth their Title whether by Decree, Certificate or Patent, References to ye Record thereof	No. of ye Book or Roll & of ye Page or Skin	No. of ye pfittable Acres remaining undisposed
43	L ^d Birmingham	Knockauane i Qu ^r A parcell ‡ wast Wast Bogg	031000	095000	095000	Lord Athenree ≄		p. 203
39	L ^d Birmingham	Knocknehout I Qur Course heathy pasture ½ wast	030000	031000	031000	Lord Athenree ≠		
35 A	L ^d Birmingham	Beagh I Qu ^I Bogg Land 1 profitable Profitable pasture	063000	021000	049000	Joseph Nollan et als ≠		
				061000	012000	James Browne ≠		
27 A C	L ⁴ Birmingham 3 Car Edm ⁴ Birmingham 1 Car	Beagh I Qur & 3 Cartrons Arrable and pasture Wast Bogg	0430,.00	143000	014000 073000 027000	W™ Higgins ‡ Loughlin Conner ‡		
6		Garrane ye other Qur Rough pasture profitable unprofitable	023000	118000	070000	James Browne ‡ Anthony ffrench ‡ Marcus Browne ‡		
22		Terlogh in Comon Arrable & past ½ prof	927000	028000	038000	Andrew Blake ≠		
24	L ^d Birmingham	Lissone I Qur		049000	049000			
25		Clonurack i Qur Arrable and pasture		101000	101000	Lord Athenree \$		
37	L4 Birmingham	Garrandaragh 1 Qu ¹ Arrable and pasture		091000	091000	26		
I A A A	Nalor boy Birmingham	Connogher 3 qrs & ½ Arrable and Meadow	150000 027000 043000	451000	451000	Martin Kirwan ≄		p. 204
2	La Arch Bpp of Tuam	Kinnekenelly 2 Qurs Mixt Lands woods Boggs &c † profitable	174000	350000	350000	AB of Tuam 2 qrs		
3 BB A C	James M° Costy 1/3 Teige M° Costy 1/3	Carrohan 2 Qurs Arrable and pasture	274000	1640,.00 055000 0200.00 239000	018000 239000	Loughlin Conner ‡ Martin Kirwan ‡ George Stanton ‡		
4 A	Phillom Mc Costy 1/8 L ⁴ Brimigham	Ballinrush 2 Qurs Arrable Land Wast Bogg 1/20 profitable	084000	189000 004000	004000 024000 045000 100000 020000	Gerrald Dillon ≠ Matthew Hore ≠		

Co. Galway : Downemore Parish : Donmore Barony

No. of Refer-		1						
ence in ye Alpha- bett	Proprietors Names Anno: 1641	Denominations .	Number of Acres unpro- titable	Numbr, of Acres pro- fittable	No. of profittable Acres disposed of on ye Acts	To whom soe disposed with their Title whether by Decree, Certificate or Patent, References to ye Record thereof	No. of ye Book or Roll & of ye Page or Skin	No. of ye pfittable Acres remaining undisposed
5	James Brimingham ½ a qu ^r Earle Clanrickard ½ q ^r	Dawras i Qur Arrable Land		106000	053000 004000 049000	Mathew Hore ≠ James Bodkin ≠ Earle Clanrickard and ½ qr W°		
6 A B	L ^d Clanrickard	Carrorugh I Qur Arrable Land Heath Land & pt profital Clayme by Patrick Dorcey of 2 Acres Land	022900	102000 006000 002000	110000	Earle Clanrickard 1 qr W°		
7	Patrick Darcey	Carronngarry 1 Quarter Arrable Land		028000	028000	W™ Bourke ≄		
8	L ^d Clanrickard I Car. Bryan ô Highen I Car. Hugh ô Higgen I Car. Tulley ô Higgen I Car.	Carronanan 1 Quarter Arrable & pasture		057000	012,.0,.00 001,.0,.00 044.000	Earle Clanrickard 1 Car W° Gerrald Dillon ≠ W ^m Bourke ≠		p. 205
9 A	L ⁴ Birmingham	Carobeg I Qur Arrable and pasture Church Land		056000	056000	James Bodkin ≰ Gerrald Dillon ≠		
A B C	Edw ^d Brimingham	Knockvallyvestel a Towne Arrable and pasture Wast Bogg 1/20 profitable		407000	146000 100000 103000 001000 002000	Lord Athenree ≠ James Bodkin ≠		
11		Rushferane 1 Qu ^r Arrable Land		105000	{ 044000 } 061000 }	Lord Athenree ≠		
12	L ^d Brimingham	Clonngarre i Qur Arrable & pasture		059.,0,.00	059000	Lord Athenree #		
13	James Mc Corta feall .	Carohoota i Qu ^r Arrable Land		029000	029000	Mathew Hore #		
13½	In Idergull Pa. Edw ^d Bermingham &c	A great wast Bogg Lying between Carrahoota, Clongarra & Rash- ferane 1/30 profitable	1140,.00	004000	004000	Gerrald Dillon ≠		
14		Arcloune & Carro Thomas 2 Qurs Profitable Land		161000	} 161000	AB of Tuam 2 qrs		THE PERSON
15 B	James Me Costye	. Garrocrowhan 1 Qu ¹ Land ² / ₈ profitable & better Bogg & Shrub ¹ / ₂ profitable	025000	051000	0800,.00	George Stanton by ye Name of Ca	rrowternan ‡	
				081.,0,.00	001.,0,,00	George ffrench #		

Co. Galway : Addergoole Parish : Dunmore Barony

No. of Refer- ence in ye Alpha- bett	Proprietors Names Anno: 1641	Denominations	Number of Acres unpro- fitable	Numbr. of Acres pro- fittable	No, of profittable Acres disposed of on ye Acis	To whom see disposed with their Title whether by Decree, Certificate or Patent, References to ye Record thereof	No. of ye Book or Roll & of ye Page or Skin	No. of ye pfittable Acres remaining undisposed
16	L ^d Brimingham	Cunjolta and Shanvallymore 2 Qu ^{rs} Woody Land & Bogg ½ pro	404000	404000	} 404000	Martin Kirwan≠		p. 206
171		Course Past Land \{ \profitable \. \}	032000	005000	004000	Gerrald Dillon # George ffrench #	5ac	Edwa Crow 6

Co. Galway : Downemore Parish : Dunmore Barony

17	Moyler boy Brimingh m		Cloundargan ½ Qur Meadow & Bog ½ profit	047000	082,.2,.00	08700	o W ™ Higgins ≠		
18	Moyler Me Costo Richd Boy Me Costo	• •	Leagh I Quarter Woods arrable & pasture profitable	385000	386000	0350.		m #	
A			Wood & profitable	027000	005000	3			
					391000	0170.		L	
19	L ^d Birmingham	5.53	Adergoole Good Land Som Bog 10 Acres Wast	0100.,00	067.,0.,00	{ 0580. 0080. 0010.	.oo Sr Oliver St George	4	p. 207
20			Downemore als Culternoneene Town Land Meadow and Boggs 40 Acres wast	0.40	600 0 00				
A			A great wast Bogg wth two Dyrins of Pasture except what	284000	622000	635,.0.			
A			may be accounted wast Wast Bog 130 profitable	055000	002000	6260.	.oo Sr George St George	<i>L</i>	
A C		u	Wood Land 1/10 profitable	020000	0020 00				
					626.,000				
21	Richa Mo Costo Moyler Mo Costo		Darero i Quarter Profitable Land		090000	0900.	.00 George Stanton #		
22			Clounagh & Qur Arrable Land		089.,0.,00	<pre></pre>			
23			A great wast Bogg 1/40 part profitable	198000	005000	\ \ \ \ \ \ \ \ \ \ \ \ \ \ \ \ \ \ \	.00 Gerrald Dillon #	4	
24			Killeslew I Our						
			Arrable Land 20 ac wast	020000	133000)	37.47		
A			A Gleab Bogg	100000		} 1330.	.oo Mathew Hore #		
25	L ^d Brimingham	5	Dumbally 5 half qrs			0250.			
В		1	Good Land 20 acres wast Wast Bogg 1/30 profitable	020000	284.,000	0640.			
1000	n	3	100 TOPR THE FORWARDS **	2321131133		1780.			V
A		1	A difference claymed to be of } Tuam Parish	FF-13	008.,0,,00	1	Acres Set of before		p. 208
					294000				
		- 1							

Co. Galway : Downemore Parish : Dunmore Barony

1	10-11-30-11-10-10-10-10-10-10-10-10-10-10-10-10	I I	-	1			1	1 - 1 - 1 - 1 - 1 - 1 - 1 - 1 - 1 - 1 -
No. of Refer- ence in ye Alpha- bett	Proprietors Names Anno: 1641	Denominations .	Number of Acres unpro- ffitable	Numbt, of Acres pro- fittable	No. of profittable Acres disposed of on ye Acts	To whom soe disposed wth their Title whether by Decree, Certificate or Patent, References to ye Record thereof	No. of ye Book or Roll & of ye Page or Skin	No. of ye pfittable Acres remaining undisposed
26	Jesper Kirowan	Syllehane Town Land Good Lands wth a Turf Bog 40 Acres wast	040000	444000	198000 080000 113000 035000 018000	Mathew Hore≠ John Vaughan ←		
27	L ^d Brimingham	Caronacley I Qur Arrable & pasture 10 Acres wast	010000	109000	109000	Sr George St George 4		
28	L ^d Brimingham	Raghe ½ Quarter Arr. and Shrubby Pasture 10 acres wast	010000	078000	{ 018000 005000 060000	Mathew Hore ≠ W ^m Higgins ≠ S ^r George S ^t George ∠		
28½	L ⁴ Brimingham	Caronkilleene 1 Qur Pasturable Sheep Ground 15 acres Wast	015000	195000	\begin{cases} 0.26000 \\ 149000 \\ 0.20000	Richard Martin ≠ John Vaughan ∠ Mathew Hore ≠		
29	L ^d Birmingham	Knockinagad ½ Qur Arrable 20 acres wast	0200,.00	0610,.00	061000	Lord Bermingham Nominee & Sr George St George &		
29½		A Bog in Comon to Caronuckey &c \ 1/30 profitable	058000	002000	002000	Gerrald Dillon # Sr Oliver St George #		
					J 602.,660	5 Oliver 5 George 4		
30 A A		Manus I Qur Arrable and pasture Wast Bogg Another Small Bogg	045000	1700,.00	001000	Sr Oliver St George # Sr George St George L Lord Bermingham Nominee L		
				170000	170000	Lord Berningham Nominee 2		
31	L ^d Birmingham	Granshoe I Qu ^r Arrable & pesture 30 ac wast	030000	190000	190000	L ^d Birmingham Nominee ∠ Sr George St George ∠		p. 209
32	L ^d Brimingham	. Carrocullin 1 Qur Pasture Land 30 ac wast	030000	088000	088000	Lord Bermingham Nominee ∠ Sr George St George ∠		19 Ta
33	L ^d Brimingham	. Caracanashawnes 1 Quarter Arrable & pasture 20 Acres wast	020.,000	101000	060000 041000 041000	Lord Athenree Sr George St George ∠ Lord Bermingham Nominee ∠		
34		A parcell of Abby Land called the Acres		009000	009000			
35		A parcell of Land called More Good Land		008000	008000	St George St George 4		
36	Elick Lynch	. Gurtnumraher A parcell of Abby Land Arrable		017000	017000			
					-			
37	Edw ^d Brimingham .	. Farrinahirohan ½ Cartron Good Land		034000	034000	Lord Bermingham Nominee ∠ Sr George St George ∠		0.
38	Parson & Viccars .	. Gleab called Gortemple		008000	008000	G Land	Ų	

Co. Galway : Downemore Parish : Dunmore Barony

No. of Refer- ence in ye Alpha- bett	Proprietors Names Anno: 1641	Denominations	Number of Acres unpro- fitable	Numbr. of Acres pro- fittable	No. of profittable Acres disposed of on ye Acts	To whom soe disposed wth their Title whether by Decree, Certificate or Patent, References to ye Record thereof	No. of ye Book or Roll & of ye Page or Skin	No, of ye pûttable Acres remaining undisposed
39	Ulick & Andrew Lynch	A Parcell of Abby Land called Gortareene Arrable		005000	005000			
40	Andrew & Elick Lynch	Grandrebegg Parcell Abby Land		064000	064000	Sr George St George L		(**)
41	Lord Brimingham	Carronview & Carronsure 2 Qurs Arrable & pasture 40 Acres wast	040000	260000	260000	L ⁴ Bermingham Nominee ∠ Sr George St George ∠		
42 A	Ellick Lynch,	Faranacrounce pcell of Abby Land profitable Land Wast Bogg of the Same	016000	018.,0.,00	018000	Sr George St George ∠		p. 210
43 B	L ⁴ Brimingham	Shrohele r Qur Arrable & Pasture Meadow 🖁 profitable	009000	0760,.00	094000	L ^d Bermingham Nominee ∠ S ^t George S ^t George ∠		
44	L ^d Brimingham	Clonkean I Qur Course Mountain Pasture ½ profitable	138000	138000	138000 138000	Lord Bermingham Nominee ∠ Sr George St George ∠		
45 A B C	Hubert boy Mc Costo	Lisdough I Qu ^r Arrable Tall woods ½ profitable Course mountain ½ profitable	033000	117000 033000 020200	037000	Phillip Purcell ≠ Lord Kingston ∠		
46 A B C	Edw ^d Brimingham Hubert boy Bourke	Carawana i Qur Arrable Tall woods ‡ profitable Course Mountain ‡ profitable	023200	098000 023200 016200	137000	Lord Kingston ∠ Gerrald Dillon ≠		
47 A B C	Moyler M° Costo § Hubert boy M° Costo §	Drumbane r Qur Arrable & pasture Tall woods ½ profitable Course Mountain ½ profit	037000	122000 037000 015000	156000	Andrew Blake ♯ Sr George St George ∠ Peirce Butler ♯		
48	Rich ^d M ^c Shaen	Flascobegge r Qur Course Maintaine wth Some Tall woods ½ profitable	205000	206000	158.,0,,00	Phillip Purcell ≠ Lord Kingston ∠		
49 A B		Moneantawny I Quarter Pasture Mountain wth woods § profitable Wast Bogg Bogg 1/20 profitable	142000 031000 029000	284000	192000	Ulick Lynch ≠ Nicholas Lynch ≠		

Co. Galway : Downemore Parish : Dunmore Barony

No. of Refer- ence in ye Alpha- bett	Proprietors Names Anno: 1641	Denominations	Number of Acres unpro- fitable	Numbr, of Acres pro- fittable	No. of profittable Acres disposed of on ye Acts	To whom soe disposed with their Title whether by Docree, Certificate or Patent, References to ye Record in reof	No. of ye Book or Roll & of ye Page or Skin	No. of ye pfittable Acres remaining undisposed
50 B	William Mc Shane	Attaffin r Cart Good Land A difference of Carrow & Bushes \ claymed by Redm ^d Bourke \ profitable	004000	051000	052000	W™ Bourke ≠		p. 211
51 A	Redm ^d Bourke	Ballydowhee 3 Cartrons Arrable and pasture Mountain § profitable Parcell of Wast Bogs	091000	182,.000	078000	Ulick Lynch ≠		
52	Hubert boy Bourk	Barnchilia als Knockinamohill i Quarter Mountain Past 3 profit	166000	333000	300,.000	Ulick and Nicholas Lynch ‡ Nicholas Lynch ‡		
53 B	Redmund Burke	Tuberneghtoge ½ Qur Arrable & Heathy Pasture 15 Acres wast Arrable Land Claymed by Ellick Lynch	015000	133000	021000	Ulick and Nicholas Lynch ‡ Ulick Lynch ‡ Richard Joyce ‡		
54 A B	Hubert boy Burke	Killowney r Qur Arrable and pasture Carrow & over flown Meadow } profitable Meadow and Arrable More	044000	249000 015000 009000 015000	287000	Andrew Creane et als ≠		
55	Edw ^d Brimingham	Adergoole 1 Qur Good Land 15 acres wast	015000	121,.0,.00	060000 002000 017000 042000	Lord Athenree ≄ Sr Oliver St George ∠		
56	L ^d Brimingham	Lissibroder 1 Qu* Good Land Heathy Past 20 acres wast	0200,.00	170000	170000	Lord Bermingham Nominee ∠ Lord Athenree ≰		
56₺	L ^d Brimgingham	A great wast Bogg	125000					p. 212
57	L ^d Brimgingham	1 Cood Land		***	1	Corrold Dillon 4		
A		Wast Bogg belonging to the	015000	045000	026.,000	Gerrald Dillon ≠ W™ Higgins ≠		
58	L ^d & Edw ^d Brimgingham	Carawaceden i Qur Arrable & Pasture	3.3.3.3.30	221.,0.,00	024000	Mathew Hore ≠ W ^m Higgins ≠		
59	John Kelly and Gilduffe Kelly	Caronagur ½ Qur Arrable & Pasture ro ac wast	010,.0,.00	133000	} 133000	Mathew Hore ≠		
59½	L ^d Brimgingham and others	Wast Bogg Comon to Carrougar Carrowaadem & Carrontrely	055000					
60	Redm ^d Burke	Carroroe i Quarter		2007/2007/2007	1	C. Toll II		
A B	Richard Burke	Heathy Mountain 1 profit Course Heathy Bog 1/18 profit Bog in Difference	144000 015000 013000	144000	0380,.00	Sr Robt Holmes ≠	[Acres]	
				145000	107000	Elizabeth Bourke #	108	James Bourke ⊗
					1-3		1	

Co. Galway : Downemore Parish : Dunmore Barony

No. of Refer- ence in ye Alpha- bett	Proprietors Names Anno: 1641	Denominations	Number of Acres unpro- fitable	Numbr. of Acres pro- fittable	No. of profittable Acres disposed of on ye Acts	To whom soe disposed wth their Title whether by Decree, Certificate or Patent, References to ye Record thereof	No. of ye Book or Roll & of ye Page or Skin	No. of ye pfittable Acres remaining undisposed
61	Redm ^d Burke John Kelly	Pollikerhee ½ Qur Arrable Land	The state of the s	090000	} 090000	Garrett Purcell #	[Acres]	*
	Jnº MºWalter a Cartron & 1 of a Cartron Gilduffe & Jnº Kelly 3 quarters of a Cartron	Dunbrent ½ Qur Arrable & Shrubby past	015000	085000	085000	Garrett Purcell ≠		
A		Wast Bogg	009000]	Garrete Farcen 4.		
63 B	W ^m M ^c Shane Bourke	3½ Qurs Profitable Land Heath & Bogg 1/10 profitable	034000	242000	138000	Mathew Hore ≠		
A		Wast Bogg	043000	246000	108000	W™ Bourke ≠	108	James Bourke ⊗
				240000	J			24 746
64 A A	Redmund Bourke	Gurtin Longhamloham and Clonmore 3½ Qurs Arrable and good pasture	•					p. 213
вв		§ profitable {		2390.,00	295000	Morrish Power #	332	Jame: Power ⊗¹
С		Pasture ½ profitable Bogg 1/20 profitable	075000	075000	032000	Richard Power #		
		½ profitable	001000	001000				
641	W ^m M ^c Shaen Burke	A great wast Bogg 1/40 profitable	396000	010,.0,.00	J			
643	L ^d Brimingham and Ulick Burke	Bogg I/40 profitable	263000	007000	007000	Garrett Purcell ≰		
	W™ M° Shaen Burke	A great Wast Bogg	264000	006000	007000	Andrew Blake #		
				013000	J			
65	S* Ulick Bourke	Pasture Arrable and Meadow 30 acres wast	030000	293000				
A	Y.	Arrable Land belonging to ye Abbey of Downemore		055000	348000	Andrew Creane et als ≠		
				348000				
66	W ^m Shaen Bourke				1			
В		Course Mountain Pasture 1/3 profitable A difference claymed by	079000	039000	039000	Mathew Hore #		
В		Redmund Burke to Lough-		0040.,00	004000	Plus		
				043000	-			
67 B		Killawoher i Qu ^r Arrable and pasture ² / ₃ profitable B Wast Bogg	105000	210000		Mawrice Power 4	213	James Bourke ⊗
В		Wood in ye Bogg ½ profit	002000	007000	217000	Mawrice Power 4	213	James Double of
		A TOTAL TOTAL CONTROL		217000	-]	7		

1? recte James Bourke

Co. Galway : Downemore Parish : Dunmore Barony

No. of Refer- ence in ye Alpha- bett	Proprietors Names Anno: 1641	Denominations	Number of Acres unpro- ffitable	Numbr. of Acres pro- fittable	No. of profittable Acres disposed of on ye Acts	To whom see disposed wth their Title whether by Decree, Certificate or Patent, References to ye Record thereof	No. of ye Book or Roll & of ye Page or Skin	No, of ye pfittable Acres remaining undisposed	
67½	Connor Higgan	Thumodowhan r Qur Arrable Land grofitable Controversie	064000	129000	035000	Morrish Power ≠ W™ Higgins et als ≠ Dermott Moran ≠	35 ac	James Bourke ⊗	p. 214
68 A A A B	Redmund Burke	Cappana and Cappatrana I Qr & ½ Land most part profitable but 30 acres wast Wast Bogg Controversie of Bogg betwixt 67½ & 68 I/I5 profit.	030000 168000 022000	378000	104000 045000 054000 042000 080000 100000	Sr George St George ∠ John and Thomas Connell W™ ffanning #			
69	Sr Hugh Bourke	A Great Wast Bog	216000)				
70	S ^r Elick Burke	Lissyonnor i Qu' Good Land Boggy Pasture 30 acres wast	030.,000	166000	050000	Andrew Laffan ≠ Sr George St George ∠			
7 ^I A	Hubert Burke	Castlenrugh I Quartr Except Bogg all profitable Wast Bogg	073000	146000	1460,.00	Andrew Laffan			
72 A B C		Knockanbrae I Qur Arrable Land Course Mountain & profit A difference of ye Same Mountain	047.,0.,00	0720.,00 047000 019000	138000	Sr George St George ∠			
	Davey Muran 3 ffeaffy McTeige 3								
	Hugh Burke 2½ Car Redmund Burke a Car.	. Flaskomore 1 Qur Heath and Pasture Land ½ profitable	100,.0,.00	101000	1000,.00	Lord Kingston ∠ Plus			

Co. Galway : Addergoole* Parish : Dunmore Barony

1	Earle of Clanrickard	Miltowne ½ Quarter Arrable and Pasture	068000	0680,.00	Earle Clanrickard ½ qr W°			p. 215
2	James and John Brimingham	Miltowne ye other half Quarter Arrable and Pasture	068,.0,.00	\[\begin{pmatrix} 013000 \\ 043000 \\ 012000 \end{pmatrix} \]	W™ Higgins et als ‡ Martin Kirrewan ‡ George ffrench ‡	10 ac	John Bourke ⊗	
3	Redm ^d Brimingham	Gourtelowragh I Cartron Arrable and Pasture	0310.,00	031000	Martin Kirwan≠			
4		A Turfe Bogg in Comon 1/16 cogoooo	002.,0,.00	002.,0,,00	Gerrald Dillon #			
5	Bryan obikin	Cloonecrosse 1 Cart Arrable and Pasture	039000	} 039000	Martin Kirwan ≠			
6	Earle of Clanrickard	Cloonecrosse ½ q ^r Arrable & pasture	053000	} 053000	Earle Clanrickard ≠ W°			

^{*} Other forms used in headings are Addergoolle and Addergull. See also p. 293 for portion of this parish.

Galway : Addergoole Parish : Dunmore Barony

-		F. Committee of the Com		100		* 72 22 2 2 2 2 2 2 2 2 2 2 2 2 2 2 2 2		· · · · · · · · · · · · · · · · · · ·
No. of Refer- ence in ye Alpha- bett	Proprietors Names Anno: 1641	Denominations	Number of Acres unpro- fitable	Numbr. of Acres pro- fittable	No. of profittable Acres disposed of ony e Acts	To whom see disposed wth their Title whether by Decree, Certificate or Patent, References to ye Record thereof	No. of ye Book or Roll & of ye Page or Skin	No. of ye pfittable Acres remaining undisposed
7	Edm ^d obbykin	Lack I Quarter Arrable and pasture		128000	046000	Edward Hopkins ≠	13 ac	Edw ^d Crow ⊗
A B		and Island Meadow Controversie		001000	013000	Gerrald Dillon ≠		*
8		A Bogg in Comon being	120000		J 073000	Loughlin Conner ≠		
9 A C		Cloonrane ½ Towne Arrable and pasture Heath ¼ profitable Heathy Bogg 1/10 profitable	008000	193000 003000 010000	057000	Nicholas Bermingham ≄		
				206000	149000	Martin Kirwan ≠		
10 A	Moyler Bermingham	Cloondroone ½ a Town Arrable and pasture A Bogg betwixt Mayo and Gallway		0940,.00	094000	Martin Kirwan ≠		p. 216
11 A	Moyler Bermingham	Corvelick I Qu ^r Arrable and Pasture	0240,.00	066000	016000 033000 018000 003000	ffeagh Kelly # Edmund Hopkins # W ** Higins # Gerrald Dillon #		
12 B		Lisnecloghnebeg r Quart Arrable and Pasture		080000	082000	W™ Higgins ≠		
13 B	Moyler Bermingham	Liscoyle 1 Quart Arrable and pasture	The same and the s	054000 001000	020000	W ^m Higgins ≠		
14		Lissrickard 1 Qu ^r Arrable & Pasture		059000	059000	W™ Higgins ‡		
15 C	Tully ô Higgan	Coolacnelough I Qu ^I Arrable and pasture Bogg I/Io profitable		094900	095000	Martin Kirwan ≄		
				096000	001000	George ffrench #		
16		A Bogg in Comon	087000					0
17	Earle Clanrickard	Gortmacowell ½ Qu [†] Arrable and Pasture		068,.000	} 068000	Earle Clanrickard ½ qr W°		
18	Earle Clanrickard L ^d Brimingham	Ellin ½ Quarter Arrable and Pasture		079000	\[\begin{pmatrix} 036000 \\ 007000 \\ 036000 \end{pmatrix} \]	Fdward Gough ≰ Earle Clanrickard 1 Car W°		
19	John Brimingham	Drum ½ Qur Arrable and Pasture		054000	054000	Edward Gough ≉		p. 217
20	Earle of Clanrickard	Drum ½ Qur Arrable and Pasture		053000	053000	Earle Clanrickard ½ qr W°		

300

Co. Galway : Addergoole Parish : Dunmore Barony

No. of Refer- ence in ye Alpha- bett	Proprietors Names Anno: 1641	Denominations	Number of Acres unpro- ffitable	Numbr. of Acres pro- fittable	No. of profittable Acres disposed of on ye Acts	To whom see disposed wth their Title whether by Decree, Certificate or Patent, References to ye Record thereof	No, of ye Book or Roll & of ye Page or Skin	No. of ye pfittable Acres remaining undisposed
21 A B	Sr Dominick Brown & Henry ffrench	Killerneene ½ Qur Arrable and Pasture Mountain r/10 profitable Bogg	019000	035000 002000 001000	037000	Edward Gough # Anthony Browne et als #		
B C A	Hugh ô Higgan	Polliturick 1 Qu* Arrable and pasture 1/12 profitable Bogg Bogg 1/12 profitable Bogg 1/12 profitable Bogg 1/12 profitable	004200 004200 008100 025200	104000 000200 000200 000300 002200	108000	Edward Gough ≠		
23 A B C		Immerackley I Qur Arrable and Pasture Island pt pasturable Said to belong to ye Dean of Tuam Currogh of ye Same 1 profitable A Bogg I/10 profitable A Mountain I/10 profitable	003000 008200 017000	108,.000 035000 001000 001200 002000	040000	Patrick ffrench \$\pm\$ George ffrench \$\pm\$		

Co. Galway : Liskewy Parish : Dunmore Barony

A B C	James Brimingham	Gortnenarroe i Qur Arrable and pasture Turff Bogg 1/12 profitable Another parcell of Turfe Bogg 1/16 profitable Currough 1/2 profitable	035000 038000 017000	078000 003100 002100 003200	087000	Edward Gough ≉	p. 218
2 A	Earle Clanrickard	Cloinfess als Knockinnarowre i Qur Arrable and Pasture One parcell of Bogg ½ profitable	018000	088000 001300 089300	089300	Earle Clanrickard 1 Qu' W°	
3 A	Earle of Clanrickard	Creene 1 Quarter Arrable and pasture Parcell of Bogg in Comon 12 profitable	005000	043000	044000	Earle Clanrickard ½ q ^r W°	
A C B D E	Earle of Clanrickard .	Coole ½ quarter Arrable and pasture Parcell of Meadow by Bog Side Parcell of Currough ½ pro A Little Parcell of Arrable A Parcell of Bogg ½ pro A Little parcell of Bogg 1/12 Profitable	002000 011000 001000	033000 0020.00 000200 004000 001000 000200	041000	Earle Clanrickard ½ qr W°	

Co. Galway : Liskewy Parish : Dunmore Barony

No. of Reference in ye Alpha- bett	Proprietors Names Anno: 1641	Denominations	Number of Acres unpro- fitable	Numbr. of Acres pro- fittable	No. of profittable Acres disposed of on ye Acts	To whom soe disposed wth their Title whether by Decree, Certificate or Patent, References to ye Record thereof	No. of ye Book or Roll & of ye Page or Skin	No. of ye pfittable Acres remaining undisposed
A B C D	Earle Clanrickard & others	Carromore I Qu ^T Arrable and Pasture Turf Bogg 1/10 profitable Mountain ½ profitable Little pcell of Arrable Parcell of Currough ½ profit	011000	053000 002000 002000 001000	058000	Dominick Louelock #	[Acres]	Hollow Blades ⊗
				058000		* V		
	Patrick Darcey 1 Hugh Bryan and Tully Higgin have 3 1	Curroaderry 1 Qu ^r Arrable and Pasture A parcell of Shrubby Pasture ½ } profitable A parcell of Mountain 1/10 part }	011000	082000 011000	093000	Edward Gough ≠		
		profitable		096000	003000	Plus		
7		Bog in Comon to Coole Quarter Carramore & Carroughbinboly q ^r ½ prof	019000	001300	001300	Gerrald Dillon #		p. 219
8	Redm ^d Brimingham 3 Car.	Carronvolare 1 Qur)			
A B	Edm ^d Brimingham 1 Car.	Arrable and Pasture A parcell of Currough † Profitable A parcell of woody pasture † profitable	011000	070.,000 004000 006000	087000	Edward Gough \$\pm\$		
c		Bog belonging to ye Same 12	036000	003200				
D		Wast Bogg to profitable	043000	002200	-			
9 A	Earle of Clanrickard	Curraneboghy I Quart Arrable and Pasture	099000	088000	088000	Edward Gough \$		
A B	Earle Clanrickard	Carronegee I Qur Arrable and Pasture Bogg 12 profitable Another Bog 2 profitable	037000	075000 003200 001200	080000	Earle Clanrickard 1 qr W°		
11	Bpp of Tuam	Fennoone 2 Qurs vizt ffennoone 1 Qur and Carrobegg 1 Quarter undivided	-					
A B		Arrable and Pasture A parcell of Arrable whereon ye Town Stands A parcell of Arrable by ye great		181000 011000		Acres Sett of on ye next Side		
c		Lough Another Little parcell of Arrable		002000				
D		of ye Same Lough A Long Parcell of Pasture by ye hill } profitable	034000	034000				
E F G H I K L	÷.	Mountain Bogg & profitable Currough & Bogg & profit Arrable adjoyning to the Carrough Mountain & profitable Turlogh or Meadow & prof Mountain & profitable Another Mountain & prof	075000 007000 154000	013000 0040.00 0060.00 0110.00 0040.00 0220.00 0020.00	364000	AB of Tuam 2 qrs		p. 220

Co. Galway : Liskewy Parish : Dunmore Barony

No. of Refer- ence in ye Alpha- bett	Proprietors Names Anno: 1641	Denominations	Number of Acres unpro- fitable	Numbr. of Acres pro- fittable	No. of profittable Acres disposed of on ye Acts	To whom soe disposed with their Title whether by Decree, Certificate or Patent, References to ye Record thereof	No. of ye Book or Roll & of ye Page or Skin	No. of ye pfittable Acres remaining undisposed
M O P Q R		Another Parcell of Mountain † profitable Another Parcell of Mount † profitable Turf Bogg by ye Town 1/10 profitable Another Parcell Turf Bogg 1/10 profitable Mountain Pasture † pro. Another parcell of Mountain † profitable	004000 002000 004000 004000 017000 010000	001000 001000 001000 001000 006000 002000 364000				
A B C D E F G H I	Bpp of Tuam	Owlter 2 Qu ¹⁸ Arrable and Pasture Arrable Mountain ½ profitable	048000 007000 004000 005000 012000 061000 018000	195000 027000 007000 004000 001000 001000 012000 004000 001000	255090	AB of Tuam 2 qrs		
13	Dean & Provost of Tuam	Island or Parcell of Meadow in Controversie in Addercoole pish pt of ye ½ Town Land of Lesskewy		030000	030000	George ffrench ‡	_	
14	John Brimingham	Bannoher 1 Car: Arrable and Meadow Bannoher 3 Cartrons		037000	019000 047000	Dominick Louelock ≠ Thomas Lynch et als ≠	[Acres]	Hollow Blades ⊗
A	Tuny Higgan	Arrable and Pasture 3 profitable Wast Bogg	041000 017000	124,.0.,00	073000	Peeter Lynch ‡		
16	Earle Clanrickard	Carroward ½ qr Arrable and Pasture		015000	015000	Earle Clanrickard 1 qr W°		
17	Earle of Clanrickard ½ a Cartron Bryan ô Higgan ½ Car. Tully Higgan ½ Cart	Carroward ½ Qur Arrable and Pasture		019000	005000	Earle Clanrickard ½ Car W° Gerrald Dillon ≠ W ^m Bourke ≠	-	p. 221
18	Bryan ô Higgan ½ a Cartron . Hugh ô Higgan ½ Car. Tully Higgan ½ Car. Earle Clanrickard ½ Car .			043000	031000	W ^m Bourke ⊈ Earle Clanrickard ½ Car W°		
19	Rich ^d Bourke	Clogher I Qu [‡]		040,.000	{ 004000 036000	W ^m Bourke ≠ James Bodkin ≠	4 ac	John Bourke ⊗
20	Dean & Provost of Tuam .	Killprassoge r Qur Arrable and Pasture		1410.,00	141000	D of Tuam r qr		

Galway : Liskewy Parish : Dunmore Barony

No. of Refer- ence in ye Alpha- bett	Proprietors Names Anno: 1641	Denomination s	Number of Acres unpro- flitable	Numbr. of Acres pro- fittable	No. of profittable Acres disposed of on ye Acts	To whom soe disposed wth their Title whether by Decree, Certificate or Patent, References to ye Record thereof	No. of ye Book or Roil & of ye Page or Skin	No. of ye pfittable Acres remaining undisposed
21 A B	Patrick Darcey	Mullanderry ½ Qur Arrable and Pasture	008000	019000	022000	Peeter Lynch #		
22 A	Dominick Browne	Classeganey ½ Qu [†] Arrable and Pasture	038,.0,.00	0420,.00	} 046000	Peeter Lynch ≠		
23	Patrick Darcey John Blake	Arrable & pasture Cleduffe I Cartron		010000	016.,0.,00	James Bodkin ≄		
25 A B C D	Sr Dom Brown	Carronecell ½ Qur Arrable and Pasture	005000 003000 015000 020000	022000 005000 004000 003000	036000	Peeter Lynch ≠ Jeoffry Browne Nomine ∠		
A B C D E F G H I	Dean and Provost of Tuam	Killinleagh 2 Qurs Carrandrickad 1 Quarter Killgourea one Quarter undivided Arrable and Pasture Short Heathy Pasture Parcell of Mountain 1 profitable. Parcell of Mountain Pasture 1 Profitable Parcell of Brush wood 1 profitable Meadow A Parcell of Wast Bog. Turf Bogg 1 profitable Turf Bogg 2 profitable Severall Parcells of Meadow 1 profitable Pasture and Meadow	044000	229000 013000 005000 004000 005000 006000 002000 003000 004000	272000	D of Tuam 2 qrs		p. 222
27 A B C D		Leskewy ½ Town Land Church Land Arrable and Pasture A Parcell of Turlogh ⅓ Profitable Mountain ⅙ profitable Another Parcell of Turlogh ⅙ part Profitable Gleab Land belonging to the Viccar	025000 143000 020000	121000 013000 021000 009000 002000	167000	D of Tuam ½ qr		

Co. Galway : Liskewy Parish : Dunmore Barony

No. of Refer- ence in ye Alpha- bett	Proprietors Names Anno: 1641	Denominations	Number of Acres unpro- fitable	Numbr, of Acres pro- fittable	No. of profittable Acres disposed of on ye Acts	To whom soe disposed wth their Title whether by Decree, Certificate or Patent, References to ye Record thereof	No, of ye Book or Roll & of ye Page or Skin	No. of ye pfittable Acres remaining undisposed
28		Wast Bogg in Comon	091000					
29 A B	Bryan Higgin High Higgin Tulley Higgen	Cluncurrey ½ Qur Arrable Pasture Little Parcell of Bogg Parcell of Heathy Pasture ½ pt Profitable	002000	054000	052000	Loughlin Conner ≠ Loughlin Conner ≠		
30 A B C	Patrick Darcey	Clunnecurrey ½ Qur Arrable and Pasture Mountain Pasture ‡ pro. Turf Bogg ‡ profitable Parcell of Comon 1/12 profit	019000 015000 001000	030000 006000 003000 000100	038.,000	W™ Bourke ≠ Plus	B	p. 223
31 A B C		Tonnemoyle r Qur Abby Land Arr & Pastur Heathy Pasture profit Mountain Pasture profitable Parcell of Currough Profitable	012000	084000 004000 004000	0920,.00	Earle Clanrickard 1 q W°		

Co. Galway : Killconley Parish : Dunmore Barony

A B C	Rich ⁴ Bourke &c,	Clonnemoylan ½ Qu ^r Arr' & Pasture ½ p ^t wast Shrubby Pasture ½ p ^t wast Wast Bogg	011000 002000 078000	060000	054000 015000 071000	Gerrald Dillon ≠ Lucas Taaffe ≠ ffran: Blake ≠	[Acres] 54	Edw ⁴ Crow ⊗
A B C D E	Waltr Brimingham ½ Town Richd Burk ½ of ye Town Redmund boy Bourk ¼ of ye Towne	Cloneglasse ½ Town Land Arrable and Pasture Course wett woody Pasture ⅓ Wast Course woody Pasture ⅓ wast Course Wett bog 1/20 profitable Wett Woody Pasture ⅙ profit	007000 001000 155000 002000	227000 037000 007000 008000 001000	074000 205000 001000 070000	Mathew Hore ≠ George ffrench ≠ Lucas Taaffe ∠		p. 224
3	Walter Blake	Derryherke Island belonging to ye Qur of Clonbare Wett woody & profitable	016000	0020,.00	002000	Mathew Hore ≠		
4 A B C D E F	Waiter Blake	Clonbarre r Qur Arrable and Pasture Turf Bogg r/ro profitable Arrable and Pasture Course wett woody Past † pro. Pasturable Bogg r/ro profit. Pasturable Bogg r/ro profit.	004000 035000 041000 011000	105000 001000 035000 007000 002000 001000	150000	Andrew Blake ≠ Vallentine Browne ≠		

Co. Galway : Killconley Parish : Dunmore Barony

No. of Refer- ence in ye Alpha- bett	Proprietors Names Anno: 1641	Denominations	Number of Acres unpro- fitable	Numbr. of Acres pro- fittable	No. of profittable Acres disposed of on ye Acts	To whom soe disposed wth their Title whether by Decree, Certificate or Patent, References to ye Record thereof	No. of ye Book or Roll & of ye Page or Skin	No. of ye pfittable Acres remaining undisposed
5 A B C	L ^d Bpp of Tuam	Clonsheene ½ Towne Land Arrable and Pasture Wett Currough ½ profit Bogg 1/20 Profitable	004000	181000 001000 003000	185000	AB of Tuam ½ qr		i ,
A B C D E F G H I K		Kiltanway 4 Qurs undistinguished Arrable Meadow & Pasture Arrable Meadow & past Course Wett Bogg 1/12 prof. A Parcell of Bogg 1/12 prof. Course Wett Bogg 1/30 profit. An Island called Derrymy Billrogh 4 wast A Wett called Derryman Arrable and Pasture 4 Dry Heathy Pasture 2 wast Arrable and Pasture Arrable and Pasture Arrable and Pasture	011000 022000 172000 001000	100000 044000 001000 002000 006000 006000 037000 102000 041000 041000	4220.,00	B of Meath 4 qrs		
7 A B C D	L ^d Clanrickard	Ardorre ½ a Town Arrable and Pasture Heathy Pasture between the County of Mayo and Gallway Another Controversie of the Same Heathy pasture Heathy pasture ½ profit	120000	173000 009200 005200 039000	227000	Earle Clanrickard 2 qr W°		p. 225
8 A B C D E F		Tuberrkey I Town Land Arrable and Pasture Course Heathy Pasture I/IO profitable Arrable and pasture Heathy Pasture I/IO profit. Heathy Pasture I/IO profit. Heathy Pasture I/IO profit.	135000 046000 014000 029000	380000 015000 056000 005000 001200 003000	460000	Martin Kirwan ≠ Lucas Taaffe et uxor ∠		
9 A B C D	Earle Clanrickard .	Vrcloyne ½ Town Land Arrable and Pasture Course Heathy Pasture 1/12 Profitable Arrable and Pasture Course Heathy Pasture 1/12 Profitable Profitable	056000	034000 005000 115000 006000	160000	Earle Clanrickard 2 qrs W°		
10	Cocoghery & Higgan .	Behigh ½ Quarter Arrable & Pasture		078000	{ 078000 070000	ffrancis Blake 4 Lucas Taaffe		
A B	Jnº & Tho Brimingham .	Ballenegagh I Qur Arrable and Pasture	028000	105000	119000	Dominick Browne ♯ Coll Garrett Moore ∠		

Co. Galway : Killconley Parish : Dunmore Barony

No. of Refer- ence in ye Alpha- bett	Proprietors Names Anno: 1641	Denominations	Number of Acres unpro- fitable	Numbr. of Acres pro- fittable	No. of profittable Acres disposed of on ye Acts	To whom soe disposed wth their Title whether by Decree, Certificate or Patent, References to ye Record thereof	No. of ye Book or Roll & of ye Page or Skin	No. of ye pfittable Acres remaining undisposed
A B	Walterin Hubert als Droughan	Pollynerin 3 Car. Arrable and Pasture Dry Heathy Pasture 1/8 pro	028000	073000 014000	063000	W™ Bourke ♯ Anthony ffrench ♯		
13 A B	Edm ⁴ Brimingham	Pollinerryn i Cartron Arrable and Pasture Dry Heathy Pasture 1 prof	015000	020000	014000	Peeter Lynch ≠ Anthony ffallon ≠		p. 226
14	See of Tuam	Parcell of Gleab Land belonging to ye Church of Killconley Arrable		0080,.00	008000	G Land		
15	See of Tuam	Another Parcell of Gleab Arrable and Pasture		005000	005000	G Land		
16	Rich ^d Bourke	Caroluffe 3 Cartrons Arrable and Pasture		073000	{ 073000 073000	Anthony ffallon Lucas Taaffe		
A B C	Waltr Brimingham 4 part Gilleallin ô Higgan 3 parts	Derrygressell 1 Car. Dry Heathy Pasture \(\frac{1}{4} \) part wast Arrable and Pasture Arrable and Pasture	005000	016000 001000 007000	033000	W ^m Bourke ≠		
		Arrable and Pasture		034000	001000	Plus		
18	Gillcollin O Higgan	Clontin ½ Quarter Arrable and Pasture	*	068000	} 068000	W™ Bourke ≠		
19 A B	Waltr Brimingham	Gortenuran i Car Arrable and Pasture Controversie between N° 18 & N° 19		018000	019000			
20	Cacogery ô Higgan 🖁 parts Gillcollin ô Higgan 🖁 part Walt'r Briminghan 🖁 part	Lissduffe I Cartron Arrable and Pasture		024000	024000	Mary and Michaell Lynch ≠		
21	Nich. Oge Lynch 3 parts James Brimingham the other 1 part	Tubberoe ½ Quarter Arrable and Pasture		046,,0,,00	3 046000			
22	Rich ⁴ Burke	Shahurney ½ Qur Arrable and Pasture		067000	067000 067000	Lucas Taaffe ∠ Mary and Michaell Lynch ≄		p. 227
23	Gillcollin ô Higgan No. 18 Walt [*] Brimingham N°. 19	A Parcell in Comon to No. 18:19 & 21 Arrable and Pasture		003000	003000	Lucas Taaffe ∠ Mary and Michaell Lynch ≠		
4	Nich Oge Lynch Ja: Brimingham	A Wast Bogg only in Summer Pasturable 1/30 profitable be- longing to No. 1:2:3:4:5 10:12:17:18:21:22	1380.,0.,00	047000	047000	Mary and Michaell Lynch ≠		

Co. Galway : Kilbynon Parish : Dunmore Barony

No. of Reference in ye Alpha- bett	Proprietors Names Anno: 1641	Denominations	Number of Acres unpro- ffitable	Numbr. of Acres pro- fittable	No. of profittable Acres disposed of on ye Acts	To whom soe disposed wth their Title whether by Decree, Certificate or Patent, References to ye Record thereof	No. of ye Book or Roll & of ye Page or Skin	No. of ye pfittable Acres remaining undisposed
ı	Nich. Oge Lynch .	Caughery I Car of ye qr of Ballaboy Course Shrubby pasture & wast	007000	050000	34000	Loughlin Conner ≠		
2	Idem	Ballaboy I Quarter of the ½ Town of Clonecoyleway All pasture		073000	073000	Loughlin Conner ≠ Luces Taaffe ∠		•
3	Nich: Oge Lynch 1/3 Ja: Brimingham 2/3	. Mullagh I Quart of the Same Arrable and Pasture		132000	} 132000	Giles and ffran: Browne ≰		
4	Bpp of Tuam .	. Kilbynon 4 Qurs Arrable & Pasture Bogg r/ro profitable	ARTON SORE CONTRACTOR	408000	416000	AB of Tuam 4 qrs		p. 228
5 A B	Bpp of Tuam	. 'Cloneaskeragh belonging to ye Town of Kilbynon Course woody Pasture \(\frac{1}{8} \) pro. Bogg 1/10 profitable	. 063000	009000	009000	AB of Tuam		_
6 A B	Rich [®] Bourke	. Tonelegey ½ Qur Arrable Meadow & Past Controversie between Kilbynon & Tonelogey		052000	045000	Loughlin Conner ‡ Martin Kirwan ‡ Lucas Taaffe ∠		
7 A B		Beallegaddy ½ Qur Arrable and Pasture A Controversic between Kilbynon & Beallegaddy	•	0610.,00	061,.0,.00	Martin Kirwan ≠		
8 A B	T COL 11 1	. Killcreene 2 Qu ¹⁸ . Arrable and Pasture . Land overflown in Winter .	000000000000000000000000000000000000000	119000	126000	Earle Clanrickard 2 qrs W°		
9 A B C	Ea. Clanrickard N° 9 & 10	. Kilkreene 2 Qu*s other of Abby Land Arrable & Pasture Mountain Pasture * prof: Heathy Pasture * profit A Course Wast Bogg	. 003000	191000 006000 020000	217000	Earle Clanrickard 2 qrs W°		
	Lawrence Bodkin	Clarent I Out of Miles I and		217000			,	
10		Clarewoter ½ Qur of Abby Land Arrable Meadow & Pasture		040000	040000	ffrancis Blake \$		
A B	Earle Clanrickard	Clareiter 1 Quarter pt of ye Town Land of ffearlagh- avre Abby Land Arrable Meadow & pasture A Gleab Turf Bogg		030000	030000	Earle Clanrickard ½ qr W°		
12 A	Ea: of Clanrickard	Gortincoppull ½ Qu ^r p ^t of ffarlagh- more Abby Land Arrable & Pasture		039000	39000	Earle Clanrickard I q W°		p. 229

Co. Galway : Kilbynon Parish : Dunmore Barony


No. of Refer- ence in ye Alpha- bett	Proprietors Names Anno: 1641	Denominations	Number of Acres unpro- ffitable	Numbr, of Acres pro- fittable	No. of profittable Acres disposed of on ye Acts	To whom see disposed wth their Title whether by Decree, Certificate or Patent, References to ye Record thereof	No. of ye Book or Roll & of ye Page or Skin	No. of ye pfittable Acres remaining undisposed
A B C D	Earle Clanrickard	Lisnecreeve I Quarter part of ffarlaghmore Abby Land Arrable & Pasture A Controversie between Lisne- creeve and ye qr of Knockaun- nigeran Another Controversie to the Same Course Heathy Pasture 1 Profitable		060000 003000 001000 001000	065000	Earle Clanrickard 1 q* W°		
14 A B	Ea: of Clanrickard	Turlaghgacone r Qur part of ffarlaghmore Arrable Meadow &c Controversie between this quarter & ye ½ Qur Tyron Arrable & Pasture	}	058000 003000	061000	Earle Clanrickard 1 qr W°	5	
15 A B	Earle Clanrickard	Carrowbeath I Qur Part of Farlaghmore Arrable and Pasture Course Heathy Past & wast . Wast Bogg	073 0 00	108000 016000	124,.0,.00	Earle Clanrickard 1 qr W°		
16 A B	Edm ^d M ^c Ionnin	Knockangeran ½ Qur Arrable and Pasture Wast Dry Heathy Pasture ½ part Profitable	012000	014000	016200	ffrancis Blake ≠		
17	Ea; Clanrickard	An Island belonging to ye Towne Land of ffarlaghmore	}	003000	003000	Earle Clanrickard		
18	Earle Clanrickard	A Parcell of Land Comon to yo Town Land of Farlaghmore	}	005000	005000	Earle Clanrickard	9	p. 230
19	Redm ^d M ^e Ionnin	Sillian ı Quarter Arrable & Pasture	•	094000	994000	ffrancis Blake #		
20 A B C	Walter Brimingham	Lissmegin ½ Qur Arrable Meadow & Past A Controversie between Sillian and Lissmegin Arrable &c Another Controversie between the Qur of Tyran & this ½ Arrable & Past	Λ	045,.0,.00	050000	ffrancis Blake #		
21 A C	Redm ⁴ Ionnin	Tysan r Qur Carraghan ½ Qur Arrable Meadow & past Course Dry Heathy Mount & part Profitable	020000	116000	120000	ffrancis Blake ≠		

Co. Galway : Kilbynon Parish : Dunmore Barony

No. of Refer- ence in ye Alpha- bett	Proprietors Names Anno: 1641	Denominations	Number of Acres unpro- fitable	Numbr. of Acres pro- fittable	No. of profittable Acres disposed of on ye Acts	To whom see disposed wth their Title whether by Decree, Certificate or Patent, References to ye Record thereof	No. of ye Book or Roll & of ye Page or Skin	No. of ye pfittable Acres remaining undisposed
A B C D E F		Lissnany I Qu ^T Arrable Meadow & past Course Dry heathy Mount Pasture & part profit A Controversie lying between ye 2 Parishes of Liskeway & Kilbynon & part profitable Mountain & profitable Arrable and Pasture Controversie between ye Qu ^T of Droughly & Lissnany Dry heathy Mountain Pasture part of ye Same Controversie & profit	005000 034000 a 012000	094000 083000 001000 007000 024000	072200	ffrancis Blake ≠ Pecter Kirwan ≠		
23 A B	Redm ^d M ^c Ionnin	Lisline 1 Quarter Arrable and Pasture Course dry heathy Mount Pasture & profitable	030000	062,.000	068000	ffran: Biake ≠		
24 A B C	Rich ⁴ Burke	Monogeran Arrable Meadow & Past Dry Mountain Pasture & profitable Dry Heathy Mountain & profitable	023000	075000 004220 003000	082000	Dominick Browne ≠		p. 231
25		A Parcell Pasturable Bogg belonging to the Qurs adjoyning Bogg 1/12 profitable	100000	009000	009000	Domínick Browne ≠		
26		A Parcell of wast Bogg belonging to the Qurs adjoying A Parcell of wast Bogg belonging to ye Qurs adjoyning	452000					
29 A B C	Arch: Bpp: Tuam	Carrowclorin ½ Qu ^T Arrable Meadow & Past als Said to be part of the Town Land of Kilbynon Cours Meadow A Controversie between ye Parishes of Bellcharchatt & Kilbynon being a Small range of Meadow and Wast Bogg	017000	051000	056000	AB of Tuam ½ qr		

Exd. p W. H. Clk. in ye Qt. Rts.

¹ For items 22-25 Headfort Book of survey and distribution shows Redmd. McRickard McTibbott McJenyne Burke as '1641 proprietor'.



A41 1 D	KILTULLOGH	**	 	31
Athenree ½ Barony	KILLREKILL'	**	 	31
containing the parishes of	ATHENREE		 **	31

¹ Kilreekil is in the modern barony of Leitrim.

Co. Galway : Kiltullogh Parish : Athenree 1/2 Barony

No. of Refer- ence in ye Alpha- bett	Proprietors Names Anno: 1641	Denominations	Number of Acres unpro- flitable	Numbr. of Acres pro- fittable	No. of profittable Acres disposed of on ye Acts	To whom see disposed wth their Title whether by Decree, Certificate or Patent, References to ye Record thereof	No. of ye Book or Roll & of ye Page or Skin	No. of ye pfittable Acres remaining undisposed
38 B	Lord of Clanmorris	Bruskagh }		046000	048000	Daniell Galavan ≄		p. 234
D e W		A Derry ½ profit Another Derry ½ pfit A Wood called Cappagrana ⅓ pfit	177314 002000 001000 061114	016020 002000 001000 030220	0480,.00	Earle of Clanrickard ½ qr W°		
				096000				
39	Earle of St Albans	The Quarter of Garrenebrannoge		079000	079000	Earle of Clanrickard I qr W°		
4º B	Richard M° Moyler	The ½ Quarter of Currogh A peece of Wast Bog in Comon to these 2 Quarters	124.,000	151000	043000 096000 012000	John Bourke ‡ Steephen Deane ‡ Donnogh Kelly ∠		
A B H		Carhinlea ½ Qr Arrable Bog 1/10 th profitable Heath ¼ profitable A variance about pasture	021216 013114	094000 002104 006226 004000	107010	Coll Garrett Moore 4		
42	Demost O Dales	Carrownekillow Quarter		107010		Call County Wasse (
A B W A	Donnogh O Dalye .	Arrable A Wast Bog Two Woods 1/8 pfit Another peece of arrable	318000 055114	027226 003114	205000	Coll Garrett Moore ∠ James Daley ‡		
				206000	.[]			
43 B B	Donnell McSwinie	Killtullogh called Garreduffe Kreg 2 Quartrs Arrable Two Bogs 1/10 pfitable	102216	208000	219124	James Darcey ≠		
H A & B		Is a parcell of Heath ½ profitable Two peeces of Gleab	016000	008000	008000	James Darcey #		p. 23
				232124	005000	Gleab Land		
44	Earle of St Albans .	. Crequile ½ Qur		41 4 14	1			
С		Arrable The Tirlogh § profit	004100	082000	090000	Earle Clanrickard ½ qr W° ∠		
45	The Same	. Poletulan Qur		138000	138000	Earle Clanrickard 1 q W° L		
46	The Same	. The 2 Qurs of Lisnekerkie and		088000)			
A h v h	The Same	A peece of Arrable	048000	0210.,00 024000 003000				
L B		profitable A Thirlogh # profit A peece of Bog # pfit	001000 040100 042124	001000 012300 010216	1601,.16	Earle Clanrickard 2 qrs W° L		
		No. of the last of		160116	-]			
47	The Same .	. Killarrow r Qr		162000	162000	Earle Clanrickard I q W ~ L		

Co. Galway : Kiltullogh Parish : Athenree 1/2 Barony

No. of Refer- ence in ye Alpha- bett	Proprietors Names Anno: 1641	Denominations		Number of Acres unpro- flitable	Numbr. of Acres pro- fittable	No. of profittable Acres disposed of on ye Acts	To whom soe disposed wth their Title whether by Decree, Certificate or Patent, References to ye Record thereof	No. of ye Book or Roll & of ye Page or Skin	No. of ye pfittable Acres remaining undisposed
48 B p h a B	Ulick Burke of Isherkelly	Ranafullatrie r Quarter A peece of wast Bogg A peece of good pasts A peece of heath ½ pr A peece of Arrable Another peece of Bogg	g o	069000	070000 025000 011226 004022 001032	112000	John Darcey ≠ John Daley 4-		•
49 H B	Earle of St Albans	Glasshegannie i Quart ^r Heath ¹ / ₃ profitable A Bog in Common be and Killarrow 1/12 j	etween it	016000 046300	035000 008000 004100	0470,.00	Margeret Morriss		
50 B	Earle of St Albans	Carrowkeele i Quarter A Bog † profitable	,	067232	180000 016108	} 196108	Earle Clanrickard 1 qr W°∠		p. 236
51 52 H	The Same	Knockerdally I Quarter Farlie I Quart Heath ½ profitable		026000	056000	} o56ooo	Earle of Clanrickard 1 q W° Earle Clanrickard 1 q W°		
53	William Oge Dolphin Esq ^r and Donnogh o Daly	Turoe 1 Quartr		-	147000	} 008000	Mary Morrise ≠ Art Geoghegan ≠		
54 B	Earle of S ⁴ Albans Edm ⁴ Dolphin fitz James	Lisnegaple 1 Qu* Bog 🖁 profitable Killeene ½ Qu*		029216	161000 008000 169000	169000	Earle Clanrickard 1 q [₹] W° Robert Rochford ≠		
56 B	Donnell Swinnie	Killeskreagh ½ Quartz Wast Bog A varience between Lisnegaple		198000	1140,.00	\[\begin{align*} 006000 \\ 047000 \end{align*} \] \[120000 \]	Art Geoghegan # James Darcey # Plus		
b 57	Earle of S [‡] Albans	Bog 1/10 profitable Bracklonebeg ½ Quartr		025032	002308	001000			
H		A varience between it a kreagh \(\frac{1}{3}\) profitable A Peece of Heath \(\frac{1}{2}\)	}	003000	003000 000114	067000	Earle Clanrickard W° John Daley W		
58 A B	Earle of S ^t Albans	Lisquile r Qur A peece of Arrable Bog 1 profitable	** **		137000 014000 003000	077000	John Daley ½ qr 4 Earle Clanrickard 1 qr W° John Daley 4		P• 237

p. 238

Co. Galway Kiltullogh: Parish: Athenree & Barony

	No. of ye pfittable Acres remaining undisposed	No. of ye Book or Roll & of ye Page or Skin	To whom see disposed wth their Title whether by Decree, Certificate or Patent, References to ye Record thereof	No. of profittable Acres disposed of on ye Acts	Numbr. of Acres pro- fittable	Number of Acres unpro- fitable	Denominations	Proprietors Names Anno: 1641	No. of Refer- ence in ye Alpha- bett
59 The Same Ballyworrie	4		Earle Clanrickard 1 qr W°	074000		087000	Ballyworrie A parcell of wast Bog	The Same	59 B

60 B	Sr Richard Blake Knt ½ and McUlick Oge Wall the other	Cahirnegarrie I Quartr A peece of Wast Bog	069000	233000	233000	Rob [‡] Blake ∠
61 B b u		Kilbought ½ Qur A peece of Bog ½ pro: Another peece of Bog ½ profitable is a peece of Bog ½ part in variance between Kilbaught and Droughty A peece of Land lying within Droughty belonging to the Abby	024000	074000 012000 002000 001000	090000	Earle Clanrickard ½ q ^r W
62 b P A b A		Droughtie I Quart Bog the profitable pasture as good arrable Arrable Land called Gortneneck Another Bog the promotion of the About of Killvaught in the possing of the Earle of Stalbans A peece of Land belonging to yet Stalbans	040000	153000 010000 010000 008000 002000	005000	Rob¹ Rochford ≠ Robert Blake ≠ Robert Blake ∠
63 B	Sr Richard Blake .	Emlagh 1 Qur	010000	135000	136000	Rob [‡] Blake ≠
64 65	Sr Richard Blake .	. Coolfadda i Qur		167000	167000	Robert Blake ≠
67 B & B	John Wall McUlick .	Knockanrickard Cahirkellin Carrowboy & Carnamore Gortneside r Cartron	012000	043000	049000	Robert Blake ∠

Co. Galway : Killrekill Parish : Athenree 1/2 Barony

69 ST F 70 The 8 66 The	Richard Blak Kn [‡] ne Same ne Same arle of S [‡] Albans		Coolinie r Qur & Carhinduffe ½ Quarter A varience in Bog ½ profitable A peece of wast Bog Knockanekillin ½ Quarter Drumnecourt r Quarter A peece of wast Bogg belonging to it Knockanerikard r Quarter and	004000	152000 002000 154000 074000	074000	Earle of Clanrickard 1 qr ½ W° ∠	p. 239.
70 B The B	ne Same		Drumnecourt I Quarter A peece of wast Bogg belonging to it	038000	074000	074000		
70 The B	ne Same		Drumnecourt I Quarter A peece of wast Bogg belonging to it	038000		074000		
B 66 The	ne Same	***	A peece of wast Bogg belonging to it	038000	123000	}		
		**	Knockanerikard r Overter and] 123000	Robert Blake 4	
71 Ear	arle of St Albans		the 1 Quarter of Cahirkillin and the Cartron of Carnamore		164000	} 164000	Rob ^t Blake	
			The Cartron of Carnanmore arrable		053000	} 053000	Earle Clanrickard 1 Car W°	
72 The	he Same		Lecarrownegappoge two half Quartrs and Garrybohally		132000	} 132000	Earle Clanrickard 1 qr W° 4	
73 Sr 3	Richard Blake	• •	Meanes I Qu ^I		086000	086000	Robert Blake ∠	
74 The	he Same		A parcell of Gleab lying within }		006000	} 006009	Gleabe Land	
75 The	he Same		Lissenuskie and Glanmeen both		100000	1		
В		• •	Bog † profitable	007000	, 002000	102000	Robert Blake #	
					102000			
76 Pet	eter Wall	••	Carra 1 Quartr being part of the Parish of Killoran Bog ‡ profitable	065000	152000	173000	Sr Arthur fforbus ∠	p. 240
			variance in Course pasture { profitable }	016000	173000			
77 Ric	ichard Bourke		The Cartron of Lekertie		035000	035000	Earle Clanrickard 1 Car W° ∠	
	dem		Coolcorchie of the Parish of the			1		
79 Ear	arle of St Albans	***	Abby of Gormagan 1 Quart ¹ } Pallace 1 Qu ² }		116000] 116000] 160000	Earle Clanrickard 1 Quar W°	
			the Bog thereof being wast	022,.0,.00		- }	Earle of Clanrickard by ye name 4 of ye Two Quars of finure W°	
80 The	he Same	4.	Carrowenclevy 1 The Heath thereof 4/5 profitable Bog thereof ½ profit	0230,,00	143000 092000 002000	237	or you two Quart or minute w	
					237000			
81 Pet B v	eter Wall	34.4	Bog Ith profitable a variance between it and	014000	065000	069000	Duke of Yorke ∠ qr	
			Carrowencleir & profitable heretofore depassured in Common	005000	002,.0,.00	075000	Sr Arthur fforbus ∠	

¹ Carrowenclery in Alphabet, p. xxx.

Co. Galway: Killrekill Parish: Athenree 1 Barony

No. of Reference in ye Alpha- bett	Pr prietors Names Anno: 1641	Denominations	Number of Acres unpro- ffitable	Numbr. of Acres pro- fittable	No. of profittable Acres disposed of on ye Acts	To whom soe disposed wth their Title whether by Decree, Certificate or Patent, References to ye Record thereof	No. of ye Book or Roll & of ye Page or Skin	No. of ye pfittable Acres remaining undisposed
v	Laughlin Donnellan .	Another variance in pasture 1 profitable between it and Garrybohaly	005000	005000	005000	Plus		
82		Carrowentubber ½ Quarter A variance between it and ye \ Quarter of Menes being No 13		072000	074000	Art: Geoghegan 4		p.24I
83 B A v	Laughlin o Donnellan .	Clonmeane I Qur on ye North Side a peece of Bog ½ pro A peece of Arrable lying within the Said Bog Is a variance between it and Bellanelere being Course pasture ½ profitable On the South west Side a peece	003000	197000 001000 002000 003000	162000	Walter Wall ≠ Art Geoghegan ≠		
		of wast Bogg on the East Side a peece of wast Bog	064000	203000				
8 ₄ u	Sr Richard Blak	A variance between it and Ballydonnell 1 profitable	0030,.00	088000	001000	Robert Rochford ≠ Rob* Blake ∠		
85 86 A	Idem Idem	Carrowetubber I Qur Carrowboy I Qur a peece of Arrable lying between two Bogs Noted 2. BB called		102000	102000	Robt Blake ∠ Acres set of on ye next Side		
B & B		Lisnanune Two Boggs 3th profit a varience in arrable Land between it and Corra of the parish Killyan	052000	013000	003000	Robert Rochford # Robt Blake		P. 242
87	Sr Rich ⁴ Blake & John Donnellan ½	Glaneskebey I Quarter		087000				
h v b	An week	heath thereof 1 pro a variance in heath 1 profit between it and Shanballyroe A Bog whereof 1/18 part profitable	022000	011,.000	057000	Art Geoghegan ≠ George ffrench ≠ Rob [‡] Blake ∠		
89 B	Earle of St Albans .	. Carrowmore 1 Quarter Wast Bogg	165000	141.,0,,00	141000	Earle Clanrickard 1 qr W°		
90 B B C	The Same	Bellagare 2 Qurs and 1 Quart called Knockanewollan a peece of wast Bog another peece of wast Bog being part of the same Bogg a Little parcell of Bog included within the Same \$\frac{1}{2}\$ profitable heath \$\frac{1}{2}\$ profitable	123000 059000 001000 024000	522000 001000 012000 535000	535000	Earle Clanrickard 2 qrs W°		

Co. Galway : Athenree Parish : Athenree 1/2 Barony

No. of Refer- ence in ye Alpha- bett	Proprietors Names Anno: 1641	Denominations	Number of Acres unpro- ffitable	Numbr. of Acres pro- fittable	No. of profittable Acres disposed of on ye Acts	To whom soe disposed wth their Title whether by Decree, Certificate or Patent, References to ye Record thereof	No. of ye Book or Roll & of ye Page or Skin	No. of ye pfittable Acres remaining undisposed
205 A W H	Lord Clanmorris	Abbott 3 Car: Cont a pcell of ArrableCont a parcell of Wood & wast a parcell of Course heathy pasture whereof & wast Another parcell of arrable belonging to these 3 Cartrons A parcell of & pt profitable	010000	113000 021000 092200 025000 004200	2590,.00	Earle Clanrickard 3 Car W°		p. 243
	Lord Clanmorris and Walter Browne		006000	003000				
202 A W A h	Teige o Kelly Esq ^r	Gragge 3 Car A parcell of Arrable	014000	069000 007000 038000 007000	122000	Mathew firench ∠ Duke of Ormond ∠		
204 A	George ffrench Merchant			041000				
A		A pcell of Wood ² / ₃ ds pfitable ye rest wast Another parcell of Arrable belonging to this Cartron A parcell of Bog ¹ / ₁₆ profitable	124000	0040,.00	060000	Mathew ffrench ∠		
203 A W A B	Walter Browne Merchant	Abbotbeg I Cart A peece of Arrable Cont A peece of Wood & profitable Another parcell of Arrable Cont A parcell of Bog I/20 profitable	006000	033000 004000 010000 007000	054000	Mathew ffrench 4		p. 244
199	Lord Clanmorris	Carrowmore r Quarter \$ to the L4 Clanmorris \$ to Teige o Kelly Esq* and \$ part		054000]			
A C W d h L b		to Walter Browne undivided A parcell of Arrable Another parcell of Arrable Cont A parcell of Wood & profitable	060000 160000 282000	021000 020000 040000 014000 081000 025000	147000	Mathew ffrench ∠ Earle Clanrickard ¼ q ^T W°		
201	Lord Clanmorris	Derrynateghell I Qur whereof		220,,0,,00]			
A b S h		A parcell of Arrable A parcell of Bogg 16 profitable A parcell of Shrubs 3 profitable A parcell of heathy pasture whereof 1 profitable	076000 017000 120000	022000 005000 012000 040000	079000	Earle Clanrickard 1 qr W°		

Co. Galway : Athenree Parish : Athenree 1/2 Barony

No. of Refer- ence in ye Alpha- bett	Proprietors Names Anno: 1641		Denominations	Number of Acres unpro- ffitable	Numbr, of Acres pro- fittable	No. of profittable Acres disposed of on ye Acts	To whom soe disposed wth their Title whether by Decree, Certificate or Patent, References to ye Record thereof	No, of ye Book or Roll & of ye Page or Skin	No. of ye pfittable Acres remaining undisposed
B st h a i k C b	Richard o Kelly	**	Killiclogher 2 Quarters A parcell of Bog I/30 profitable A parcell of Stony pasture ½ pt pro A parcell of heath ½ profitable A peell of Arrable Cont Another parcell of heath ½ profitable Another parcell of heath ½ A parcell of heath Cont Dry Bog I/10 pt pfit	189200 030000 041000 024000 060000	006200 004200 006000 332000 005000 001200 017200	394000	Lord Trimblestowne ≠		p. 245
192 S h	Lord Clanmorris	••	Granard 1 Quarter heathy and Stony pasture \$\frac{1}{8}\$ profit A Parcell of Shrubs \$\frac{1}{8}\$ profitable Another parcell of heath \$\frac{1}{8}\$ profit	146000 009000 018000	074000 003000 004000	081000	Earle Clanrickard 1 qr W° W m Shaw #		
198 a i h k	The Same Teige o Kelly and Walter Browne		Knockanecarra i Qu ^r Arrable Cont a pcell of heath ½ pro a pcell of heath ½ pro Another parcell of heath ½ profit A difference between Teige o Kelly Esq ^r and Walter Brown gent. heathy pasture ½ part profitable	008000 025000 009000 065000	174000 0020.00 006200 002200 013000	198000	Earle Clanrickard 1 q ² W° W ^m Shaw \$\pm\$		
200	Teige o Kelly Esq*		Part of the Quartr of Lissenisky all Arrable		021000	021000	Earle Clanrickard O (? W°) Nicholas Browne #		p. 246
196 h s	Lord Clanmorris		Curfarine I Qr heathy pasture I pt profitable A parcell of Shrubs I profitable	116000	039000	056000	Earle Clanrickard 1 q ^r W° W™ Shaw ≠		
197	Teige o Kelly Esqr		Lissnisky the rest of the Qur heathy pasture 3th parts profitable	027000	084000	008000	George ffrench ‡ Nicholas Browne ‡ Earle Clanrickard 1 q O (? W)		
	Sr Valentine Blake and Teige o Kelly Esqr		Difference between Sr Valentine Blake a Teige o Kelly Esqr heathy pasture & pt profitable Cont	019000	005000	005000	Plus		
	Sr Valentine Blake and Richard Burke Esqr		Difference between Sr Valantine Blake and Rich ⁴ Burke Esqr heathy pasture ¹ / ₄ p ⁴ profitable		0110,.00	} 011000	Plus		
195 A S	Richard Burke Esq ^r			302000	060000 103000 002000	119000 022000 024000	Nicholas Blake # Mathew ffrench /- Nicholas Browne #		

319

Co. Galway : Athenree Parish : Athenree 1/2 Barony

No. of Refer- ence in ye Alpha- bett	Proprietors Names Anno: 1641	Denominations	Number of Acres unpro- fitable	Numbr, of Acres pro- fittable	No. of profittable Acres disposed of on ye Acts	To whom soe disposed wth their Title whether by Decree, Certificate or Patent, References to ye Record thereof	No. of ye Book or Roll & of ye Page or Skin	No. of ye pûttable Acres remaining undisposed
194 A	Teige o Kelly Esq [‡]	Carroreogh I Qur heathy pasture 1/3 pro a parcell of Arrable	185000	093000	122000	Mathew ffrench ∠		,
T.	Lord Clanrickard Richard Bourke Esqr and Jasper French	Larrabeg 2 Qurs all heathy pasture \(\frac{1}{4} \) profit Difference between Richard Bourke and Jasper French heathy pasture \(\frac{1}{4} \) pro.	125 0 00	042000	054000	Earle Clanrickard 2 qrs W°		p. 247
193	Lord Clanmorris	Karroliskoyle i Quarti Heathy pasture i part profit Cont Is a Shrub	178000	091000	991000	Earle Clanrickard 1 q ^r W° W™ Shaw ≠		
22 A S	Richard Bourk Esq ^r	Carrow Me Ulick r Quartr heathy pasture # part profit Cont A parcell of Arrable A parcell of Shrubs # profitable	168000	056000 074000 002000	}	Richard Bourke ≠		
3	Earle of Clanrick ^d and Richard Bourke Esq ^r	Laramore ½ Quarter belonging to ye Earle of Clanrickard ½th part and ½ parts to Richard Bourke Esqr heathy pasture ½ profitable	277009	093000	083000 007000 010000 003000	Richard Bourke # Mathew ffrench — Earle Clanrickard Car W° Plus		
4 a h T b c i	Richard Bourke Esq ^r	Derrymackloghtney 4 Quartrs (viz.) A parcell of Arrable A parcell of heath ‡ profitable A Turlogh ‡ pt profitable A peell of Arrable cont another parcell of Arrable Cont A parcell of heath ‡ profitable	398200 130200 270000	585000 099200 032200 010000 009000		Acres Sett of on yo next Side		p. 248
	Richard Bourke Esqr and Andrew Kirwain	Difference between Richard Bourk Esqr and Andrew Kirwaine gent		010000	822000	Richard Bourke ≠		
	Idem	Difference between Richard Bourke Esqr and Andrew Kirwain gent heathy pasture } profitable	043000	824000	002000	Plus	*	
5 5T	Andrew Kirwain gent Richard Mc Hubert Burke & Ulick Reogh Bourk	Colaran 2 Qu**s whereof And* Kirwain gent holds 7 Cart and a half a Cart Richd Mo Hubert Bourke and Ulick Reogh Burke holds the rest all arrable Cont A parcell of Turlogh \(\frac{1}{2} \) p* profitable	048000	132000	144000	Oliver Browne #		

Co. Galway : Athenree Parish : Athenree 1/2 Barony

No. of Refer- ence in ye Alpha- bett	Proprietors Names Anno: 1641	Denominations	Number of Acres unpro- fitable	Numbr. of Acres pro- fittable	No. of profittable Acres disposed of on ye Acts	To whom soe disposed wth their Title whether by Decree, Certificate or Patent, References to ye Record thereof	No. of ye Book or Roll & of ye Page or Skin	No. of ye pfittable Acres remaining undisposed
6 hhh a	Andrew Kirwaine William M° Waltr Bourke Ulick M° Rich ^d Bourke	Carrownaglogh 2 Quarters Andrew Kirwain ½ Qur W ^m M ^c Waltr Bourke 1 Qur Ulick M ^c Rich ^d Bourke ½ Quartr Arrable and heathy parcells of heath ½ pro a peell of Arrable Cont	374000	106,.0,.00 2380,.00 3440,.00	344000	Oliver Browne ≄		
7 A b	Richard Bourke Esq ^r Andrew Kirwain Gent	Carrownacaltry I Qu* ½ Quarter to Richard Bourke Esq* the other ½ to Andrew Kirwain gentleman A pcell of Arrable Cont A parcell of heath ½ profitable	094000	028000	163000	Richard Bourke ‡ Plus		p. 249
8 A	The heires of Martin Browne	Cleabrowne i Quarter heathy pasture } pro A parcell of Arrable	152000	038000	150000	Oliver Browne #		op.
9 a	Redmund M° Thomas Bourke	Carrowmore r Qur A parcell of heathy pasture 1th pt pro: cont A parcell of Arrable Cont A parcell of Shrubby Stony pasture 1 pt pro	072000	024000 150000 007000	181.,000	Oliver Browne ≠		
188 a h st	Jasper French	Ullardbegg & Farwin 2 Qurs heathy pasture ½ pro Two parcells of Arrable A peell of heath ½ pro A parcell of Stony pasture ½ pt wast	482000 034000 016000	241000 064000 012000 031000	349000	Oliver Browne ‡		
187	Jasper French and Robert French Esq ^r	Difference between Jasper French and Robert French Esq ^r all Heath ½ part profit	058000	019000	019000	James Blake #		æ
189	Robert French Esq ^r Jasper French gent	Difference between Robert French Esqr and Jasper French gent All Heath and Stony pasture	018000	006000	006,.000	Thomas Bourke #		p. 250
190 a, f i p w b c t[?]	Robery French Esquire	‡ pt profitable Monevahan 5 Quarters A parcell of Arrable Cont A peell of Arrable Cont A parcell of Heath ‡ part profitable A parcell of Heath Cont ‡ profitable A parcell of Course pasture ‡ part profit A parcell of underwood ‡ part wast A parcell of dry Bog 1/12 part profitable A parcell of wast Bog cont A Turlogh ‡ pro	464000 244000 023000 027000 021000 092000 00400	276000 045000 116000 061000 012000 082000 002000 596000	533000 015002 046038	Lord Trimblestowne ≰ Arthur Upton ← Plus		

Co. Galway : Athenree Parish : Athenree 1/2 Barony

321

No. of Refer- ence in ye Alpha- bett	Proprietors Names Anno: 1641	Denominations	Number of Acres unpro- fitable	Numbr. of Acres pro- fittable	No. of profittable Acres disposed of on ye Acts	To whom soe disposed wth their Title whether by Decree, Certificate or Patent, References to ye Record thereof	No, of ye Book or Roll & of ye Page or Skin	No. of ye pfittable Acres remaining undisposed
170 p.a.	Lord Clanrickard	Iskergannie i Quarter Bog Most } profit A parcell of Wett pasture and Arrable intermixt i/roth pro	170000	085000 011000	096000	Earle Clanrickard 1 qr W° W		•
169 A P W	The Same	Cadough r Qur A parcell of wett pasture intermixt with Arrable 4th wast cont A parcell of Undr wood 3 parts wast	031200	094200		Acres Sett of on ye next Side		
A b c d	Lord Clanrickard	A parcell of Arrable	017000 086000 029000	055000 002200 004200 002200	219000	Earle Clanrickard 1 q W°		p. 251
		rickard and Donnogh o Kelly all wett Course past 1 part wast cont	003000	219200				
168 a b c	Lord Clanmorris	Carrownakoh i Qr and Leatirre i Cart a parcell of arrable a parcell of Bog i/28 part profitable a parcell of Bogg i/20 profitable A parcell of heath 1 profitable	065000 223000 004000	148000 002200 012000 001000	163200	Earle Clanrickard 1 qr 1 Car W°		
167 A f w	Lord Clanrick ^d	Liclea & Qur whereof A parcell of Arrable Another parcell of Arrable A parcell of underwood & part wast A parcell of Bog 1/20 pt profitable A parcell of 1/16 part profitable	016000 177000 018000	061000 012000 031000 006200 001200	112000	Earle Clanrickard 1 qr W°		
I7I A b c	Lord Clanmorris	Carantarman I Quarter A parcell of Arrable A parcell of Bogg I/30 pt profit Cont A parcell of dry Bog I/24th part profit A parcell of heathy pasture to profit A parcell of Turlogh to part profit A parcell of Turlogh to profit	154200 041000 090000 002220	081000 005200 002000 016000 000200	107000	Acres Sett of on ye next Side Earle Clanrickard I qr We George firench # Plus		p. 252
181	Henry French Esqr .	Knockanakask A parcell of the Qu ^r of Feamore all Heathy pasture ½ th part profitable	037000	012,.0.,00	012000	Lord Trimlestowne 4		
184	Lord Clanrickard and Lord Clanmorris	Difference between L ^d Clanrickard and the Lord of Clanmorris all heathy part profitable	011.,0,.00	003000	003000	Earle Clanrickard W		

Co. Galway : Athenree Parish : Athenree 1 Barony

-					1	1 -	1	4 4 4 4 4 4 4 4 4 4 4 4 4 4 4 4 4 4 4 4
No. of Reference in ye Alpha- bett	Proprietors Names Anno: 1641	Denominations .	Number of Acres unpro- ffitable	Numbr. of Acres pro- fittable	No. of profittable Acres disposed of on ye Acts	To whom see disposed with their Title whether by Decree, Certificate or Patent, References to ye Record thereof	No. of ye Book or Roll & of ye Page or Skin	No. of ye pfittable Acres remaining undisposed
180 a	Lord Clanrickard	Knockanaknuchouse ½ Quart: \\ heathy past \frac{1}{6} part profit cont \\ a parcell of arrable cont \\	046000	012000	028000	Earle Clanrickard ½ qr W°		
11				028000	J			
182	The Same	Knockaneskirtane ½ Qur all heath	077000	019000	} 019000	Earle Clanrickard ½ qr W°		
186	The Same	Knockbrack ½ Quartr heathy & Stony pasture ¼th part profit cont	173000	043000	} 043000	Earle Clanrickard ½ qr W°		
	Lord Clanrickard Martins Brownes heires Jasper French and Rob* French Esquire	A Turlogh 1th profitable containing	003000	000.,2,,00	002000	Earle Clanrickard		
			- v					
185	Lord Clanrickard and Henry French Esq ^r	Controversy between Lord Clan- rickard and Henry French heath } pfit	010000	003000	003000	Earle Clanrickard		p. 253
183	Henry French Esqr	Feamore I Qur heathy pasture	147000	037000	054000	Thomas Bourke ≠		
a		A parcell of arrable		019000	002000	Plus		
			372	056000	-[]			**
178	Sr Dominick Brown	Carroward 1 Qur			1			
	Henry French Esqr	Church Land whereof the 2 Churches Stands A parcell of Arrable				Thomas Double 4		
a		A parcell of Bog 1/25 part profit }	115000	005000	097000	Thomas Bourke ≠		
			113	096000	-			
					-)			
179	Sr Dominick Brown Lord Clanrickard	A parcell of Common in difference between Sr Dom Brown and Lord Clanrickard Course Moory Stony pasture & the part profitable	012000	002000	002000	Earle Clanrickard		
166§	Lord Clanrickard Lord Clanmorris Andrew Browne fitz Oliver Darby o Daly	A parcell of Comon all Heath and Course pasture & pt profit Lord Clanrickard & of it Andrew Browne & Lord Clanmorris & part Darby & Daly & part	050000	007000	007000	Thomas Bourke ≠		
166	Darby o Daly .	. Carrowbane r Qur				· ·		
A b c		A pcell of Arrable cont A pcell of Bog 1/2 pro. Curragh or dry Bog 1/2 pro.	A 1931/049 02 1 25 25 25	093000 001000 058000	152000	Thomas Bourke ≠		
				1520,.00				
165 a b c f	Andrew Browne .	Curskeagh I Qr a parcell of Arrable a parcell of Bog 1/36 part profit a parcell of Bog 1/36 profitable a parcell of Arrable	050000	040000 001200 000200 034000	076000	Thomas Bourke≠		p. 254
				076000				
	1		1		-13			

Co. Galway: Athenree Parish: Athenree ½ Barony

No. of Refer- ence in ye Alpha- bett	Proprietors Names Anno: 1641	Denominations	Number of Acres unpro- ffitable	Numbr. of Acres pro- fittable	No. of profittable Acres disposed of on ye Acts	To whom soe disposed wth their Title whether by Decree, Certificate or Patent, References to ye Record thereof	No. of ye Book or Roll & of ye Page or Skin	No. of ye pfittable Acres remaining undisposed
164 a b	Lord Clanrick ⁴	Shoodane ½ Qu ^r a parcell of Arrable a parcell of Bog 1/36 profitable	107000	055000	058000	Earle Clanrickard ½ qr W°		
163 A	Thom Bodkin Mrcht holden in trust for Thomas's use by Waltr Browne	Cappockmoole I Qu ^r a parcell of Arrable	101,,0,,00	070000	075000	Samuell ffoxon ∠		
172	Lord Clanrickard	Killeene r Qur Arrable cont		047000	} 047000	Earle Clanrickard +* qr W°		
173 θ A b	Thomas Bodkin &c	Glunnavadoge I Cartron Iskybrack I Cart A parcell of Arrable A parcell of Bog 1/20 profitable	018000	038000	04000	Samuell ffoxon		
174	Thom Bodkin Mrcht	Glanisheeg I Cart Arrable cont	2	012000	012,.0,.00	Samuell ffoxon ∠		
177 B	Hugh o Kelly	Canisker ½ Qur Benbeg i Cart Gortbrack i Car Loghanlea all arrable A peell of Bog ½ th pro	013000	110000	111000	Samuell ffoxon ∠		
176	Lord Clanrickard	Ban ½ Quartr Arrable containing		049000	} 049000	Earle Clanrickard ½ q ^r W°		
175	Edward Brown	Lisdoran ½ Qu [†] Arrable Cont		040000	} 040000	Samuell ffoxon ∠		p. 255
162	Teige o Daly Gent Donogh o Daly Esq ^r	Turcoole i Qr all Arrable Cont		097000	} 074000	Samuell ffoxon ∠ Arthur Upton ∠		
161 B a w	Earle of Clanrick ⁴ Donogh o Daly	Clunkenebeg I Qur Bog I/34 th pt pfit a parcell of arrable a parcell of underwood I/20 th pt profit	378000	012000 023000 005000	010000	Arthur Upton ∠ Earle Clantickard 3 Car W° Coll Garrett Moore ∠		
34 a p	Teige o Daly gent	Clumbroske a Qr Bog 1/30 pt profit A parcell of arrable A parcell of Wett pasture 3 pts wast }	353000	011000 148000 011000	127,.000	Samuell ffoxon ∠ John Shea ≠		
33 a	Laughlin o Kelly	Graige ½ Qur Bog 1/22 profit A parcell of arrable	074000	004000	029000	John Bodkin et als ≄		
			* So	in text probably fi	igure I struck throu	gh.		*

Co. Galway : Athenree Parish : Athenree 1 Barony

75-		1/2			1/2		1	
No. of Refer- ence in ye Alpha- bett	Proprietors Names Anno: 1641	Denominations	Number of Acres unpro- fitable	Numbr. of Acres pro- fittable	No. of profittable Acres disposed of on ye Acts	To whom soe disposed wth their Title whether by Decree, Certificate or Patent, References to ye Record thereof	No. of ye Book or Roll & of ye Page or Skin	No. of ye pfittable Acres remaining undisposed
30 b c d w	Thomas Linch fitz Marques Stephen Brown Lewis Bodkin Ionnack Bodkin Christoph [†] Bodkin	Killcornan i Qr Arrable A peell of Bog ½ pro A peell of Bog 1/36 pro A parcell of Bog b part profit A parcell of underwood profitable A parcell of underwood Wett ½ part profitable	088000 047000 019000 016000	110000 004000 002000 016000 005000	139000	Samuell ffoxon ∠		
3 ² B	Andrew Browne fitz Oliver	Carrowlisse I Qr Arrable Cont A parcell of Bog 16 part profit	088000	11100	117000	Samuell ffoxon 4		p. 256
35 b	Walter Browne fitz Marques	Gloues I Qur Arrable A peell of Bog 1/22 pro Bogg	025000	085000	058000 028000 007000	Samuell ffoxon ∠ Arthur Upton ∠ John Shea ‡		
36 w	Andrew Browne fitz Dominick	Gloues I Qur Arrable cont A parcell of wett wood \$ ths wast	005000	131000	137000	John Bodkin et als # ffran: Browne #		
37 b w	S* Dominick Browne	Gloues I Qr Arrable cont A parcell of Bog I/18th pro. A parcell of underwood ½ pt pro	042000	135000 003000 005000	006000 137000 135000	Dominick Browne # Jeoffry Browne # ffran Browne #		
29 A w b	Lord Brimingham	Cluntully ½ Qr and Clunglass ½ Qr Heathy pasture ½ pro A parcell of Arrable A parcell of Underwood ½ pt profitable A parcell of Bog 1/35 part profitable	0610,.00 038000 072000	030000 048000 019000 003000	100000	Lord Barron of Athenree ≰		
D		Difference between these 2 Quarters		025,.000	} 025000	Lord Barron of Athenree ≰		
28	The Same	Carratubber 1 Qr heathy pasture 1 part profit cont	143000	048.,0,.00	} 048000	Lord Barron of Athenree ≠		
A d		A Parcell of Arrable	015000	049000	049000	Lord Baron of Athenree ≠		p. 257

Co. Galway: Athenree Parish: Athenree 1/2 Barony

No. of Reference in ye Alpha- bett	Proprietors Names Anno: 1641	Denominations .	Number of Acres unpro- ffitable	Numbr. of Acres pro- fittable	No. of profittable Acres disposed of on ye Acts	To whom see disposed wth their Title whether by Decree, Certificate or Patent, References to ye Record thereof	No. of ye Book or Roll & of ye Page or Skin	No. of ye pfittable Acres remaining undisposed
26	Lord Brimingham	Carratubber r Qr Heathy pasture ‡ profitable Contain A parcell of Arrable	163000	051000	103000	Lord Barron of Athenree ≠		*
27	Andrew Brown fitz Oliver	Ballydauid I Qr All Heathy past ½ pt profit cont A parcell of Arrable	158000	052300 034000	006000 046000 034200	James Daley ≠ Thomas Bourke ≠ John Whaley ∠		
25 A	Heires of Martin Browne	Karmarkreenod i Qr all Heathy pasture 1 part profit cont A parcell of Arrable	349000	116000	222000	Oliver Browne ≠ Thomas Bourke ≠		
10 S	The heires of Martin Browne	Ullardmore i Qr Heathy pasture 1 part profit cont A parcell of Shrubs 1 pt profit cont	180000	060.,0.,00	047000	Oliver Browne ≠ James Cloan ≠		
A A	James Bodkin fitz Arthur	Karnan ½ part of 2 Qrs Heath ½ part profitable cont A parcell of Arrable containing	056000	028000	048000	Gerrald Dillon for Tho: Bourke ≠		
24 A	James Bodkin fitz Arthur	Faranakista 1 Cartron all heathy pasture 1 pt profit A parcell of Arrable	060000	030000	047000	John Whaley ∠		p₀ 258
23 h a	James Bodkin fitz Arthur Richard Bodkin et als		281000	091000 170000 263000	28700	Sr Thomas Newcomen∠		
12 a	Redmund Mc Shane Bourke	Karnan 3 of 2 Quarters Heathy pasture 1 profitable A parcell of Arrable	080.,000	040000	012000 078000 014000 006000 }	Siluester Heher ≠ Redmund Bourke ≠ Richard Martin ≠		
13 a a	S ^r Rich ⁴ Blake S ^r Robuck Linch	Ahrim 6 Qrs Heathy pasture \{\} part profit cont a parcell of Arrable a parcell of Arrable		510000 537000 022000	535000	S ^r Thomas Newcomen ‡ Peeter Blake ‡		


Co. Galway : Athenree Parish : Athenree 1/2 Barony

No. of Refer- ence in ye Alpha- bett	Proprietors Names Anno: 1641	Denominations	Number of Acres unpro- fitable	Numbr. of Acres pro- fittable	No. of profittable Acres disposed of on ye Acts	To whom soe disposed wth their Title whether by Decree, Certificate or Patent, References to ye Record thereof	No. of ye Book or Roll & of ye Page or Skin	No. of ye pfittable A res remaining undisposed
22 a	Walter Brown James Bodkin fitz Arthur	Rahinorisin ½ Quarter Walter Browne holds 1/7 part of it James Bodkin all the rest all Heath ½th part profit a parcell of Arrable	0800,.00	027000 0400.00	046000	Dominick Browne #	=	
21	John Blake gent	Clurhan ½ Qr all Rocky pasture ½ part wast } cont A parcell of Turlogh ½ part profitable	013000	065000	068000	Plus		
20 T h	Walter Browne Anthony Browne with oth	Ballenmetagh 2 Quartrs and ½ Quartr Stony pasture 1/10 wast a parcell of Turlogh § part pro cont A parcell of Heath Stony pasture § pro	048000 018000 240000	436000 003000 056000 495000	047000 010227 252000 143113 042000	Thomas Smith # Arthur Upton # Thomas Smith # Plus		p. 259
	Walter Browne Hubert M ^o Walt ^r Bourk	Difference between Walter Browne and Hubert Mc Walter Bourk Shrubby and Stony pasture ‡ p ^t wast	006000	018,,0,,00	018000	Plus		
19 A W f*	Hubert Mc Walter Bourke	Farkill 2 Qrs Shrubby and Rocky pasture \$\frac{1}{2}\$ pt wast a parcell of Arrable A parcell of underwood \$\frac{1}{2}\$ part wast A parcell of Turlogh \$\frac{1}{2}\$ pt profitable Another parcell of Turlogh \$\frac{1}{2}\$ pt pro	047000 003000 023000 001000	188000 048000 020000 005000 000200	260000	Countess Mountrath ∠ Plus	*	
17 T	Henry French	Tullogh r Qur Arrable Cont A parcell of heathy pasture 1 pt pro Turlogh 1 pt pro	020000	082000 007000 003000	092000	Countess Mountrath ∠		
16 H T	The Same	Carperall 1 Qr Arrable A parcell of heath 1th profitable a parcell of Turlogh 1 pt profit	064000	107000 021000 004000	}	Acres Sett of on ye next Side		
	Henry French Esq [†] and y ^e { Coheires of Deridonnell being all Avocks	Difference between Henry French and Hubert McAnock Bourke and ye rest of ye Coheires, A parcell of Shrubby heathy pasture 1 pro	010000	004000	135000	Countess Mountrath ∠ Plus		p. 260

* Possibly t

Co. Galway : Athenree Parish : Athenree 1 Barony

No. of Refer- ence in ye Alpha- bett	Proprietors Names Anno: 1641	Denominations	Number of Acres unpro- ffitable	Numbr. of Acres pro- fittable	No. of profittable Acres disposed of on ye Acts	To whom soe disposed with their Title whether by Decree, Certificate or Patent, References to ye Record thereof	No. of ye Book or Roll & of ye Page or Skin	No. of ye pfittable Acres remaining undisposed
18	Walter Browne Anthony Browne & others, he is dead and his Son Andrew Lives	Templegall ½ Qr part of ye Town of Ballenmea- tagh first Walter Browne holds 1/7 part of ye whole then ye Said Waltr holds ½ pt of the rest Anthony Browne another ½ pt then the Said Walter holds ½ pts of ye other ½ pt and Severall Coheires holds ye rest being not to begotten Stony past ½ pt wast Cont	.011000	0790,.00	104000	Thomas Smith ∠ John Shea ‡		*
		A parcell of arrable		025000	0032,.00	Plus		
	Walter Brown	Difference between Walter Browne			003200	1 ***		
	the Coheires of Dery donnell	and the Coheires of Derrydonnell Stony past 4 part wast cont	001,.200	004000				
				108200				
15	Richard Me Anock	Derrydonnell) 047000	Thomas Smith #		
h	Hubert Mc Anock Tybot Mc Anock	2 Quarters Heathy pasture	467000	233000	050000	Edmund Oge o Heher # Richard Martin #		
	Rich ^d M ^c Anock Tames M ^c Anock	† profitable			113000	Countess Mountrath / Thomas Smith #		
a	Coheires	A parceli of Rocky and Stony Arrably 16 part wast cont	018000	275000	100000	John Shea et als #		
		Arrably 16 part wast cont		508.,0,.00	003000	John Shea ‡ Thomas Smith for Rich ^d Dauock ‡ Tibbot Oge M ^c Cooge		
14	Sr Thom Blake	Cloghernackamon 2 Qrs)			
A		Heathy pasture } part profitable A parcell of Arrable	183000	061000		with District Clark		p. 26
				080000	0800,.00	Walter Blake past as in Clare Baro & charged on him there \$\pm\$		
31		The Liberties of Athenree and			1)			
h		Town place Arrable A parcell of heath 1 pro						
b		A parcell of Bog 1/6 pro A parcell of Bog in controversy or challenged to the Abby 1/12 part profitable						
d s:t		A parcell of Bog & pro A parcell of Stony pasture 1/10			040000	Sr Henry Lynch ≠		
T		A parcell of Turlogh 1/8 part profitable A parcell of heath 1/2 profitable						



Loughreagh ½ Barony

containing the parishes of

***		330
	••	330
• •		333
(4.4)	* *	333
**		335
**	• •	339
		340
	••	

¹ For remainder of this parish, see p. 211

Co. Galway : Loughreagh Parish : Loughreagh 1/2 Barony

No. of Refer- ence in ye Alpha- bett	Proprietors Names Anno: 1641	Denominations	Number of Acres unpro- ffitable	Numbr. of Acres pro- fittable	No. of profittable Acres disposed of on ye Acts	To whom soe disposed wth their Title whether by Decree, Certificate or Patent, References to ye Record thereof	No. of ye Book or Roll & of ye Page or Skin	No. of ye pfittable Acres remaining undisposed
46	Earle of Clanrickard	Tomrosteagh 3 quarters Tomrosteagh 1 qur		095000	095000	Earle Clanrickard 1 qr W°		p. 266
49		Moynemore r qur		135,.000	135000	Earle Clanrickard I qr W°		
51		Bannebrock Cnockanimy and }		196000	196000	Earle Clanrickard 1 q W°		
39	Idem	Kinkilly 1 quart ^r		247000	247000	Earle Clanrickard 1 qr W°		
47		Shangarry I qur		159000	159000	Earle Clanrickard 1 qr W°		
44 45 43	Earle Clanrickard	Garrybridge 4 qu ^{rs} (viz ^t) Garrybridge als Glanalower Carrin 1 quarter Cahircarbart 1 qu ^r		305000 141000	194000 305000 141000	Earle Clanrickard 4 Quar's W°		
43 38 35		Cahirohanna i qu ^r Cahir 4 Qu ^{rs} (viz ^t) Cahir i quarter		114000	114000	Earle Clanrickard 4 Quars W°		
34 36 32	3	Tullagh i quarter		141000 350000 114000	141000 350000 114000	W° W°		
50	Earle Clanrickard	Great Parke & Parkbegg I qur		124000	124000	Earle Clanrickard 1 qr W°		
48	Idem	Ballinbroony I qur		142000	142000	Earle Clanrickard 1 q ² W°		
37		Ballygasta als Ballyasta i qu'			1			
	Earle Clanrickard Theobald Mc Edmund Mc	½ qu ^r 3 of ½ q ^r		195000	13000 0	Theobald Mc Cooge 4-		
	William Mc Cooge Edmd Roe Mc Geoffrey Mc Cooge	1/3 of 1/2 qr		064000	040000	Earle Clanrickard ½ qr W° Duke of York ∠ qr Plus		
	Jan Souge J	31		389000	024000	11115		
	John Mc Thomas Mc Wm Mc Cooge 11 qur	Ballybroder 2 qu ^{rs}]			p. 267
40 42		Brackblone i qu ^r Ballrenigan ½ qu ^r	042000	157000	276000	W ^m M ^c Cooge ≠		
41	Walter Sherom Mc Wm Mc Cooge	Errick als Carrowwerick	034000	039000	276000	Edward Lord Bipp of Clonfert ∠		
	,			276000				
33	James Parrer	Ballycorkane i Cartron One Cartron		016.,0.,00	016.,0.,00	Sr Henry Waddington ∠		

Co. Galway : Killenan Parish: Loughreagh 1/2 Barony

II IO	John Lynch ffz Christ ffitz Nicholas	Castleboy 2 qurs Carrownadaffy 1 qur als Cloonemangh ½ in Castleboy	189000			
	Tententius Lynch	Cloonemanagh ½ Car	020,.0.,00	360000	Duke of Yorke Z	Sr William Scawen ⊗
	Ulick Carragh Bourke Esq*	Idem in Mortgadg	151000	201 2 22	Richard Martin #	
			364000	004000	Menard Martin 4	

Co. Galway : Killenan Parish : Loughreagh 1/2 Barony

No. of Refer- ence in ye Alpha- bett	Proprietors Names Anno: 1641	Denominations	Number of Acres unpro- ffitable	Numbr. of Acres pro- fittable	No. of profittable Acres disposed of on ye Acts	To whom see disposed wth their Title whether by Decree, Certificate or Patent, References to ye Record thereof	No. of ye Book or Roll & of ye Page or Skin	No. of ye pfittable Acres remaining undisposed
8 9	Ulick Oge M° Ulick M° Hubert Bourke Walter M° Ulick Bourke	Cloghan 2 qurs qr Leckarrowieragh qur Leckarrowkeele qur Tullaghboy 3 fields near Cloghane and Killenane	305000 385000	113000 141000 005000 001000	259000	Duke of Yorke∠		p. 268 Sr William Scawen ⊗
	Moyler M°Shane M°Hubbert Bourke Ulick M° Edm ^d M°Hubbert Bourke Donnogh Walter M° Richard Bourke Ulick Carroch Burke	Killenan i Cartr Idem ½ Cartron Idem ½ Cart Idem ½ Cart Idem ¼ Cart Idem called Goldramtreughod ½ Cartron }	025000 012000 016000	009000 004000 007000 009000	029000	Edward Lord Bipp of Clonfert &		
6 7	Moyler McShane Mc Hubbert Bourke Hugh Mc Bryen Mc Dorraghan als Wm Mc Richd Bourke	Carrowmoreagh Ballygin I Qu ^r (viz ^t) I Cart Gortnahowanboy I Cart Gortnalackan Egernagaerick I θ Ballinvolin I Cart	067000 034000 033000	046000 004000 025000 026000	101000	Maw Thompson & John Hawes ∠		
6 7	Moyler Mc Shaen Hubert Bourke Doraghane als Walter Mc Richd Bourke Ulick Carragh Bourke	Carrowmoragh I Qur (viz) Gortinanoskey I \theta \ \ \ \ \ \ \ \ \ \ \ \ \ \ \ \ \ \ \	0040,.00 066000 002000 050000 018000	036,.000 004,.000 027,.000 002000 010000	079000	Nathaniell Hurd ∠		
*mapp	Moyler M° Shaen M° W™ Bourke Dorraghan Walter M° Rick ^d Bourke	Cregrosty r Quartr Trannacaddan als Fanacodan ½ qur Esercoe ¼ Cartron Gortvoher ½ Cart Shanvallydonnell ½ Esgerawe ¼ of ½ Čar Killogboy ½ Cart Gorfeighane ¼ of ½ Cart		062000 030000 016000	108000	Henry Greeneways Lease ∠ John Hawes ∠		p. 269
4	* more in Distribucon Ld Clanmorris Earle Clanrickard Moyler Oge Mc Moyler Mc Edmund Bourke John Leann Edmd Mc Henry Mc James Bourke Ulick Mc Rickard Mc Moyler Bourke	Lahardan and Gortatrim I qurand \frac{1}{2} qur Dunkellin Baro \frac{1}{3} qur \frac{1}{6} qu	004000	028000 014000 014000 009000 014000 049000	028000 014000 078000	Earle Clanrickard ½ qr W° Earle Clanrickard ₺ of qr W° Duke of Yorke Gortatrim ∠ qr Deane Dudley Peirce	008000 3	

^{*} Conventional sign resembling capital letter V.

Co. Galway : Killenan Parish : Loughreagh 1/2 Barony

No. of Refer- ence in ye Alpha- bett	Proprietors Names Anno: 1641	Denominations	Number of Acres unpro- fitable	Numbr. of Acres pro- fittable	No. of profittable Acres disposed of on ye Acts	To whom see disposed with their Title whether by Decree, Certificate or Patent, References to ye Record thereof	No. of ye Book or Roll & of ye Page or Skin	No. of ye pfittable Acres remaining undisposed
3 4	Hugh Mc Bryan Mc Hugh ô Moeny John Lenan Kivas Tulley fiz filuence	Killin ½ Quarter called (viz*) Lackanatra I Cart Tonmore als Gortanloghan ½ of ½ Cartron Knockanegappell ½ of ½ Cartron Tonmore als Gortanloghan ¼ Cartron Tonmore als Knockanegappell ¼ Car	007000	021000 013000 007000 003000	044000	Duke of Yorke∠q ^r Maw: Thompson ∠		
Qr 12	Ulick Carragh M° Bourk	Killinpatrick ½ q ^r Cahirniny ½ qu ^r		030000	030000	Richard Power ≠ Duke of Yorke ∠	15	Sr William Scawen ⊗ p. 270
	John Oge Me Thomas Me Saenoge Bourke	Ballyblowagh 4 qurs (vizt) Ballyshea 1 qr Creggagrogy	018000	130000	130000	Richard Power #		7 7
	Henry Mc Shane Oge Bourke	Bellneshine called Lish 1 cart		0180.,00				
	William Mc Ulick McShaen Bourke	In Pellneshinap rd called Gortkooke I θ		019000		=		
	Fordoragh Mc Walter McHubbert Bourke	In Pellneshinap rd $\left.\begin{array}{c} \text{In Pellneshinap}^{\text{rd}} \end{array}\right\}$ $\left.\begin{array}{c} \text{I} \end{array}\right.$		018000	073000	Richard Power #		
	James M ^c Garrett M ^c Shaen Oge Bourke	In Pellneshina p rd 1 Cartron		018000				
	Ulick Oge M° Ulick M° Shane Oge Bourke	Touregey ‡ qr		012000				
	Ferdoragh M ^c W ^m M ^c Hubb ^t Bourke	Idem ½ qu ^r		012000				
	Redm ^d Oge M ^c Redm ^d M ^c Shaen Oge Bourke	Idem 1 Car & Cartron		014000	053000	Richard Power \$		
	Henry Mc Shaene Oge Bourke	Idem } Cartron		005000				
	James M ^c Gerrald M ^c Shaen Oge Bourke	Idem 1 of 1 qr & 1 Cart		010000				
	John Oge M° William M° Shane Oge Bourke	Lismoylan r qur Lismolane ½ qur		067000		Acres Sett of on ye next Side		
	fferdoragh M ^c Walter M ^c Hubb ^t Bourke	Idem 🖁 qu ^r		026000	067000	Richard Power ‡ Donnogh Kelly ∠		p. 271
	James Mc Gerrard Mc Shane Oge Burke	Idem & qur		026000	013000	Plus		
	Ulick Oge M° Ulick M° Shaen Oge Bourke	Idem 1/12 qu ^r		014000				
	W ^m M ^c Ulick M ^c Shaen Oge Bourke	Idem called Carhinrowagh 1/12 qu ^r Mem that this is measured in Iskerkelly parish Dunkellin Barony		014000				

Co. Galway : Killenan Parish : Loughreagh 1/2 Barony

o. of efer- ence n ye lpha- oett	Proprietors Names Anno: 1641	Denominations	Number of Acres unpro- ffitable	Numbr. of Acres pro- fittable	No. of profittable Acres disposed of on ye Acts	To whom soe disposed wth their Title whether by Decree, Certificate or Patent, References to ye Record thereof	No, of ye Book or Roll & of ye Page or Skin	No, of ye pfittable Acres remaining undisposed
5	Ulick Carragh Bourke	Eskerlabane ½ Quarter and Glanahetty ½ qu' Idem Memorand that these two in ye Mapp called Cornaselly & Tanngadi Memorandum yt the Lands of Cregroisty Eskorlebane, ffannacudden Glanahelty Eskerowe, Killinpatrick, Killenan and the Lands of Ulick Carragh Bourk in the parish of Isertkelly are are not found in the Measurer Bookes and therefore not marked here	143000	102000	} 102000	Duke of Yorke 4	[Acres]	Henry Peirce ⊗

Co. Galway : Isertkelly Parish : Loughreagh ½ Barony

	Isertkelly 3 qurs and 3 Cartrons called Ballinla in the Mapp Killinpatrick 1 included in this	1276000	707000			p. 272
Ulick Carragh Burke	(vlz ^t) Ballymaclomane ½ qu ^r Ballynahiny ½ qu ^r Ballynolin ½ qu ^r Cahiertogher and ffernintegleriagh			689000	Duke of Yorke ∠ Henry Greeneways Lease ∠ John Hawes in ffee	Sr William Scawen ⊗
	In Ballinlea 1 Car ½ qu ^r Rastevin 1 qu ^r Ballinacloghy ½ qu ^r			307000	Sr Henry Waddington ∠	
Hubbert M. Shaen Bourke	called Ballinlea 1 Cartron Ballingarrane 3 quart ¹⁸ the 4 qu ¹⁸ called Carrowstillagh in the Parish of Killogillen in Dunkellin Bar ⁰	028,,0,,00	064.,0.,00	064000	Richard Martin ≠	
Rich ^d Bourke ffitz William		430000	282000	282000	Earle Clanrickard 4 qrs W°	
Arch Deacon Reger Floyd	2 ffields called Gortelegurt in the ½ q ^r of Ballynolin 1 field in Ballingarrin Those beling to y ^e Church of Isertkelly				3 qrs	

Co. Galway : Killnedeema Parish : Loughreagh 1/2 Barony

19 20	Richard Bourke Esq ^r W ^m M ^c Shaen Edmund M ^c Cooge Ionack M ^c Edmund	Killnadema 4 qrs Killnadima	1150.,000	217000 021000 127000 502000 061000 023009	055000 075227 137000 058000 141200 127000 355000 Vid Orig: }	John Whaley Garrinegowne ∠ John Whaley ∠ Richard Power in Derrybrine ≠ Mary Carroll Derrybryn ≠ Jane Talbott ≠ Earle Clanrickard 1 q ^r Tynegeeragh Anthony M ^c Cooge 1 q ^r & ½ Plus	p• 273
	ļ.						

Co. Galway : Killnedeema Parish : Loughreagh 1/2 Barony

No. of Refer- ence in ye Alpha- bett	Proprietors Names Anno: 1641	Denominations	Number of Acres unpro- fitable	Numbr. of Acres pro- fittable	No. of profittable Acres disposed of on ye Acts	To whom soe disposed wth their Title whether by Decree, Certificate or Patent, References to ye Record thereof	No. of ye Book or Roll & of ye Page or Skin	No. of ye pfittable Acres remaining undisposed
13	William Mc Shaen Mc Thomas Mc Cooge Walliam Mc Shaen Mc Cooge. Earle Clanrickard Waltor Mc Jeffry als Shaen W m Mc Cooge	Mountaine of Derybrine Buroge als Broge and Glean- chlave 2 qurs Idem 1 qur dqur dqur dqur dqur dqur dqur dqur dqur	940000 280000 140000	501000 051000 100000 042000	227,.000 320000 100000 047000	David Power ≠ Sr Henry Waddington ∠ Earle Clanrickard ½ qr & ⅓ W° Plus		
15	Dorrahane Mc Edwd Mc William Mc Cooge Ambrose Mc Rickard Mcffeigh Mc Cooge Ino als Shaen Mc Thomas Mc Ionack Mc Bourk Ionack Mc Thomas Mc Henry Mc Cooge Henry Moyle Mc Edmund Cooge Ulick Mc Thomas Hubbert Mc Cooge John Lenan	Ballychornavghter i qu ^r (viz ^t) In Ballenegrew i Car In Ballenegrew i Car In Lisceychin ½ Cart Idem ½ Cartron ½ Car ¼ Cartron	178000 178000 0890.00 044000 044000	066000 066000 034000 014000 024000 013000 230000	230000	David Power #		
16 14	James Linch ffitz Rowland ffiz Peirce Moyle M° Rickard M° W M M° Cooge Redmund M° William M° Jeffrey Cooge Hubbert Mc Ionack M° Jeffrey M° Cooge	Ballychoonaghter I quart § of ½ qur I Cartron I Cartron I Cartron I Cartron	120000	089000 046000 068000 069000	2770,.00	David Power #		p. 274
29 30	Ambrose M° Rickard M° ffeogh M° Cooge Donnagh M° Edmund M° Cooge Earle Clanrickard Moyler M° Rickd M° W m Shaen M° Cooge	Cahier-krea als Caherkregher 2 qu ^{rs} ½ qu ^r ½ qu ^r called Carrirabeg ½ qu ^r Caherkreghteragh ½ qu ^r Idem	357000	070000 070000 093000 095000	039000	Nathaniell Hurd ← Earle Clanrickard ⅓ qr W° David Power ≠ Henry Bourke ≠		
31 26	Ambrose Mc Rickard ffeogh Mc Cooge Richard Leigh Mc Shaen Mc Richard Mc Cooge			035000	103000	David Power ≠ Earle Clanrickard ½ q ^r W°		

Co. Galway : Killnedeema Parish : Loughreagh ½ Barony

No. of Refer- ence in ye Alpha- bett	Proprietors Names Anno: 1641	Denominations	Number of Acres unpro- fitable	Numbr. of Acres pro- fittable	No. of profittable Acres disposed of on ye Acts	To whom soe disposed wth their Title whether by Decree, Certificate or Patent, References to ye Record thereof	No. of ye Book or Roll & of ye Page or Skin	No. of ye pfittable Acres remaining undisposed
	John Mc Thomas Mc Ionack Mc Cooge Hugh Mc Bryan Mc Hugh 6 Moeny Hubbert Mc Thomas Mc Ionack Mc Cooge John Lenan Ulick Mc Hubert Mc Thomas Mc Cooge Redmund Mc William Mc Jeoffrey Mc Cooge Hubbert Mc Ionack Mc Jeffrey Mc Cooge Richd Leigh Mc Jno Mc Rickard Mc Cooge	Gransheagh I qur ½ Cartron & ½ Car ½ Cartron ½ Car: & ½ of a Car: ¼ of a Cartron ¼ of a Cartron ¼ of a Cartron & ½ Car ¼ of a Cartron & ½ Car ½ Car & ½ of a Car ½ Car		034000 027000 033000 017000 024000 025000	040000 055000 025000 055000	Acres Sett of on ye next Side David Power \$\frac{4}{\ John Whaley by ye Name of Grange \$\pm\$ Jane Talbot by ye Name of Grange \$\frac{4}{\ John Bodkin by ye Name of Grange \$\frac{4}{\ John Bodkin		p. 275
17	Thomas L ^d visc ^t Clanmorris	Fearenvoyre 1 Cartron 1 Cartron		044000	38000	David Power ≠ Earle Clanrickard ½ Car W°		
11	Ionack Mc Shaen Mc Edwd Mc Cooge Idem Wm Mc Redmund Mc Walter Mc Cooge John Donnellan	Buokine I qur called Knockleagvally \(\frac{1}{3}\) qur called Cnocktororin & Leackenmey \(\frac{1}{3}\) of \(\frac{1}{3}\) qur In Knocktourin \(\frac{1}{3}\) qur In Leackayne \(\frac{1}{3}\) qur	613000	207000 035000 035000	062000 116000 062000 037000	John Whalley ∠ Richard Power ‡ Jane Talbott ‡ Sr Henry Waddington ∠		
23 27	Earle Clanrickard	Parkmore Polbreny and Parkegheragh 2 qu ^{rs} Golancara ½ qu ^r wanting ½ Cohiercregheragh ½ q ^r :		326000	326000	Earle Clanrickard 3 qrs / W°		

Co. Galway : Killconvickney Parish : Loughreagh ½ Barony

52	Two same as	Gortneskeghy I qur	F		1)	1	1	p.276
	Edmund Roe Mc Shaen	I Cart & 1 of a Cart		028000	029000	1			
	Mc Edmund Cooge S	. Idem called Carrow + Car		122 124 125	1925 & 1205				
	Ulick Mc Hubbert Mc			012000	014000	A CONTROL THE THE	T		
		1 Cart & 16 of a Car		009000	008000	009000	Jeoffry ffrench ≰		
	Thomas Mc Cooge	0 1 0 1 1 0							
	Hubbert Mc Edmd Mc	I Cart. & f of a Car		033000	032000	037000	Sr Henry Waddington 4		
	William Mc Cooge	7					and the same was the same of		
	John Mc Thomas Mc Ionack	1 Cartron	27.57	003000	003000	029000	Loughlin Donnellan 4		
	Me Cooge				0.00-0.00		AND THE RESERVE OF THE PARTY OF		
	Theobald Mc Hubbert Mc)	1 & to of a Cartron	2.2	009000	008000	047000	Tibbott Oge Mc Cooge 4	1	
	Cooge			PERENTAL VALUES		100000000000000000000000000000000000000			
	Redmd Oge ffitz Redmd	1 Cart in Gortabrohane als	1	006000	005000				
	Dolphin	Gortuna	15		3	1			
3-3	Walter Mc Redmund Mc	d Cartron Idem	7	006000	005000	1		7	,
	Walter Mc Cooge	• 5000000000000000000000000000000000000	***	500,.000	005000	1			
	111111111111111111111111111111111111111					1			
					104000				
		3	15			J	1		

Co. Galway: Killconvickney Parish: Loughreagh 1/2 Barony

No. of Refer- ence in ye Alpha- bett	Proprietors Names Anno: 1641	Denominations	Number of Acres unpro- fitable	Numbr. of Acres pro- fittable	No. of profittable Acres disposed of on ye Acts	To whom soe disposed wth their Title whether by Decree, Certificate or Patent, References to ye Record thereof	No. of ye Book or Roll & of ye Page or Skin	No. of ye pfittable Acres remaining undisposed
55 56	Earle Clanrickard Walter Me Redm ^d Me Walter Cooge	Laccafinney i q ^r (viz ^t) 3 Cart. Idem 1 Cart Gortatire	041000	142000 034000	142000	Earle Clanrickard 3 Car: W° Jeoffry ffrench \$\pm\$		
53	Tibbot Mc Edmund Mc William Mc Cooge	ı qu ^r Carhowmeneagh	031000	157000	{ 157000 157000	John Eyres ∠ Tibbott Oge M° Cooge 4		
54	Edm ^d Roe M ^e Shaen M ^e Edm ^d M ^e Shaen M ^e Cooge William Thomas M ^e Ulick M ^e Cooge	Laccaleagh I qu ^r 3 Cartrons I Cartron Idem	012000	089000	119000	John Eyres∠		
59 58	John Oge Me Tibbott Me Walter Bourke Redmd Oge ffitz Edmund Dolphin John Me Rickard Me William Bourke Earle of Clanrickard	Cahernemuck I qur (vizt) 1/2 qur Idem 1/6 Cartron I Car wanting Carnamoagh 1/8 of a Cart I Car called Cornannichole		149000 012000 049000 075000	060000 006000 075000 069000 075000	Roger Kennedy ‡ Geoffry ffrench ‡ John Eyres Ł Peeter Power ‡ Earle Clanrickard ½ Car W°		277
65 66 64	Redm ^d Oge M ^c Redm ^d Rolphin* William Roe M ^c Redm ^d M ^c Redm ^d Rolphin* Edm ^d M ^c James M ^c Redm ^d M ^c Dolphin Redm ^d ffitz Patrick ffitz Redm ^d Dolphin	Rahroddy als Rachruddy 2 qu ^{rs} whereof one qu ^r in the ½ Barony of Athenree ½ qu ^r Tomafarron als Tourfaston in Athenry ½ qu ^r Cahirduffe ½ q ^r Shanvallnamigagh ½ qu ^r Gortnalagh	007000 017000 006000	101000 078000 071000 057000 307000	307000	Peeter Power ≠		
	Earle of Clanrickard	Cahernemona I Cartron Idem	003000	025000	} 025000	Earle of Clanrickard 1 Car W°		
621		Caherbristy ½ qu ^r Caherhanehoe & Carnacklery 3 Cartrons Ballyglasse r qu ^r		236000	236000	Earle Clanrickard 1 qr: ½ 3 Car W°		
69		Lissmoyle and Caherneman 2 qrs		151000	151000	Earle Clanrickard 2 qrs W° L		p. 278
96	Edm ^d Roe M ^c Shaen M ^c Edm ^d M ^c Cooge Moyler Oge M ^c Moyler M ^c Henry Bourke Ulick M ^c Hubbert M ^c Thomas M ^c Cooge	Ardnedomane i qu ^r ½ qu ^r Idem i Cart Idem ½ Cart Gortsyly ½ Cart Gortcumenocragh		043000 022000 011000 011000	010000	George ffrench ♯ Sr Henry Waddington Earle Clanrickard ½ qr W° ∠		

* Dolphin in Headfort Book of S. & D.

Co. Galway : Killconvickney Parish : Loughreagh 1/2 Barony

No. of Refer- ence in ye Alpha- bett	Proprietors Names Anno: 1641	Denominations	Number of Acres unpro- fitable	Numbr. of Acres pro- fittable	No. of profittable Acres disposed of on ye Acts	To whom soe disposed wth their Title whether by Decree, Certificate or Patent, References to ye Record thereof	No. of ye Book or Roll & of ye Page or Skin	No. of ye pfittable Acres remaining undisposed
90 91	Earle Clanrickard John Me Thomas Me William Me Cooge Dorrahane Me Edmd Me William Me Cooge	Clownowe I qur (vizt) I Cartron & ½ wanting 9 k Idem 9 Acres esteemed to be ½ θ ½ qur Idem	008000	064000 022000 058000 144000	064000	Earle Clanrickard ½ qr W° ∠ Sr Henry Waddington ∠		*
70	Redmund Roe M° Shaen M° Edmund M° Cooge	Cahertyny 1 Car	008000	041000	} 041,.0,.00	Sr Henry Waddington ∠		
74	ffearebissy Tully M° Dermott M° Shane John Lenan	Killconickney 1 Cart wanting 1 of a Car. 1 Car. Gortnecloghey als Gortneshishreagh		061000	073000	Sr Henry Waddington ∠		
75	William M° Dermott M° Shaen ô Hoghogan r Cartron	Feagh 1 Cartron 1 Cartron		053000	053000	Sr Henry Waddington ∠	4	p. 27 9
88	Tibbott M° Edmund M° William M° Cooge John M° Ionack M° Edmund M° Cooge	Rahinenageragh ½ Qur 1 Cartron Idem		028000	056000 056000 028000	David Power # Earle Clanrickard ½ q ^r W° Tibbott Oge M° Cooge #		
78 79	Edmund Mc Henry Mc Ionack Bourke Morish Lynch ffz Henry Moyler Oge Mc Moyler Mc Henry Bourke William Mc Redmund Mc Walter Mc Cooge Jno Leanlon Mc Bynon John Oge Mc Thomas Mc Shaen Oge Bourke	Levalleycooge 1 Cart ½ Cart ½ Car 1 Cartron ¼ Car 1/12 Car. Clanmopish 1/12 Cartron ½ Car		036000 013000 020000 010000 002000 003000 009000	008000	Geoffry ffrench ≠ Sr Henry Waddington ← Plus		
76 77	Edm ^d M ^e Henry John Oge Mopich Lynch	Carrownecaraha I qu ^t p ^t of Dunkellin Bar ^o but measured here Controversy I Car ² / ₈ Car I Car & ² / ₈ of a Car	003000	098.,000 066.,000		Acres Sett of on yo next Side		
	Idem John Oge Mc Thomas Bourke Idem John Lenan	I Cartron & 1/12 Cart 1/12 Car Clanlowest 1/12 Cartron	002000	065000 008000 024000	233000	Sr Henry Waddington ∠ Plus		p. 280
61	Bishopp Tuam	Tullebanetemple I qu ^r		080000	128000	John Eyres Esq ^r ∠		
73	Moyler Oge M° Moyler M° Harry Bourke	Dugarrane 1 qur wanting 1/7 part	030000	187000	187000	Sr Henry Waddington 4		

Co. Galway : Killconvickney Parish : Loughreagh 1/2 Barony

No. of Reference in ye Alpha- bett	Proprietors Names Anno: 1641	Denominations .	Number of Acres unpro- ffitable	Numbr. of Acres pro- fittable	No. of profittable Acres disposed of on ye Acts	To whom soe disposed wth their Title whether by Decree, Certificate or Patent, References to ye Record thereof	No. of ye Book or Roll & of ye Page or Skin	No. of ye pfittable Acres remaining undisposed
	Idem	Killmoylane in noe qu ^r		054000	054000	Sr Henry Waddington ∠		
		Carrhownamill ½ qu² wanting 1/7 pt	8	34	032000	Sr Henry Waddington 4		
71	Idem	1 Car. wanting 1/7		032000	}	o management		
72	ffarbisly Mc Tully	ı Cartron		054000	2 054000	Plus		
	Mc Dermott Mc Shaene			554.101150	}			
86		Ballengarry I Qur Memorandum that ye 2 qurs more of this are in ye Parish of Kill-			2080.,00	David Power #		
	Terlough Mc Bryan Mc	crist in Dunkellin Barony		137000		Earle Clanrickard ½ Cart W°		
	John Mc Redmund Mc Gilleduffe Burke	ı Cartron		047000	}			
	L ^d visc ^t Clanmorris .	d Cartron		024000				p. 28
				208000				
87		Rahinoughtragh ½ qu*			- 3			
07	Rick ^d M ^e Hubbert M ^e Hubbert Cavock	tannoughtagh & qu'	8 7	010,.0,.00				
	Rickard Mo Hubbert Mo Rickd Cavocke	1/10 of ½ qur	'>	005000				
	Hubert Mc Moyler Mc Thibott Mc Cavock	}		010000	050000	David Power #		
	James Mc Walter Mc Thibbot Mc Cavocke	}		010000				
	Jeffrey Mc Thibbott Mc Sheron Mc Edmund Mc Cavocke	}		010000				
	Henry Mc Rickard Mc Thibbott Mc Cavocke	1/10 of ½ qur		005000				
				050000				
81	John Lenan	Clastokin als Cloghstockin 1 qu ^r		157000	} 157000 078000	Sr Henry Waddington ∠ Earle Clanrickard ½ qr ∠		
82	Idem	In Carrowcloghagh 1 qu ^r 3 Cartron ½ Cartron		115000	1150,.00	Sr Henry Waddington 4		
		More by Distribucon		017000	017000	Plus		
				132000				
95		In Carrowmore & Carrowkeele						
	Idem	½ qur		137000	137000	Sr Henry Waddington L		
		·· ½ qur]			
93 93	John Lenan	Garrane ½ qur vizt Garrankelly 1 Cartron		039000	039000	Sr Henry Waddington L		
94	Lª visct Clanmorris	Gortneskeigh i Cart		026000	026000	ffran: ffarreil 4		
					- 3			
83		Boherduffe r qur	. 006000	156000	148000	Earle Clanrickard 1 qr W° L		p.
84 84	Taber Tames	1 Cartron		029000	029000	Earle Clanrickard & Car W° L John Eaton #		
				214000	029000	Šr Henry Waddington 4		
89		T			- 3			
89	Earle of Clanrickard	Lurga 1 qur		114000	} 114000	Earle Clanrickard I qr W° L	4	

Co. Galway : Kilconvickney Partsh : Loughreagh 1/2 Barony

No. of Reference in ye Alpha- bett	Proprietors Names Anno: 1641	Denominations	Number of Acres unpro- ffitable	Numbr. of Acres pro- fittable	No. of profittable Acres disposed of on ye Acts	To whom soe disposed wth their Title whether by Decree, Certificate or Patent, References to ye Record thereof	No. of ye Book or Roll & of ye Page or Skin	No. of ye pfittable Acres remaining undisposed
85	Idem Clanrickard John Lenan afores d	Killasbugmorlane i quarter		160000 0790.00	160000 067000 058000 012000	Earle Clanrickard * qr W° David Power John Eaton David Power David Power		× **

Co. Galway : Killteskill Parish : Loughreagh ½ Barony

L ^d visc ^t Clanmorris	Ballenecknock I qur (vizt) Idem Leitrim ½ Baro I/18 qur	040000	015000		p. 283
Edmund Mc Shaen Mc Mc Edmd Mc Cooge	Idem ½ qur		077000		
William Me Thomas Rewagh Bourke	1/18 qu*	040000	015000		
Henry Mc Edmund Mc Cooge	. 2/18	080000	030000	218ooo Sr Henry Waddington ∠	
Edm ^d Oge M ^c Jeffrey }	1/9 & 1/27 of a qur	093000	078000	667 Earle Clanrickard I Car & 🖁 Car W°	
Richard Burke ffitz Williams Esqr	2 of 1 of a qur		052000		
William Mc Redmd Mc Walter Mc Cooge	1 of 1 qu ^r		018000		
			285000		
L ^d visc ^t Clanmorris Mellaghlin Oge M ^o Chosney M ^o Brehoone	Ballenegnockan I qu ^I I Cartron Idem I artron Idem	**	044000		
Edmund Roe Mc Sheron Mc Cooge	. r Cartron		044000	044000 Earle Clanrickard 1 Car W° ∠ 132000 Sr Henry Waddington ∠	7 - E-
Edmund M° Shaen M° Bdmd M° Cooge	½ Cartron		176000		
Edmund Bourk Esqr .	Loghane I qu ^r . I Car Acrybegga		022000		
Ambrose M° Rickd M° ffeigh M° Cooge	r Cart called Dromnackrey	.,	023000		
Dorraghan M° Edm ^d M° William M° Cooge	I Cartron I Cartron	**	023000	eqrooo Earle Clanrickard 1 qr W°	
			0910,.00		

Co. Galway : Killtomas Parish : Loughreagh 1/2 Barony

No. of Refer- ence in ye Alpha- bett	Proprietors Names Anno: 1641	Denominations .	Number of Acres unpro- fitable	Numbr. of Acres pro- fittable	No. of profittable Acres disposed of on ye Acts	To whom soe disposed wth their Title whether by Decree, Certificate or Patent, References to ye Record thereof	No. of ye Book or Roll & of ye Page or Skin	No. of ye pfittable Acres remaining undisposed
	Earle Clanrickard & St Albans	Poblemunterfahy 4 Qurs (vizi) Lucknobegg & r qr 1 qr	240000	180000				p. 284
	Teige Mc Owen Mc Bryan }	½ Cartron	060000	047000				
	Hugh Mc Rickard Mc 8 Donilta	½ Car ½ ½ Car	079000	0490.,00		Earle Clanrickard I qr & { W° Walter Mc Cooge Lissadoyle \$\pm\$		
	John Mc Owteny Mc Gillernowe	ng of the Car in Lacknegg		019000	284000	Duke of Yorke 4		Sr William Scawen ⊗
	William Mc Rickard ffeagh Mc William	å Car å Car in Lacknegg qr	033000	035000	162000	Loughlin Donnellan 4		
	Donaghow M ^c Ulick M ^c Hubbert Oge Burke	1/4 Car. 1/8 Car	048.,0,.00	035000				
	John M° Teige M° ffahy }	½ Car. & ½ of ½ Car more by Distribucon	075000	050000				
				490000				
		Garrycappaghard als Cappahard & Kelluragh 1 qu ^r & \frac{1}{3} of a qu ^r						
	Rich d Mc Edmund Mc Owny	½ Car ½ of ½ Car	116000	075000				
	Teige Mc Owen Mc Bryan ô ffahy	½ Car ¼ Car	100,.000	034000				
	Rick ^d M ^e Edmund ffahy	1/8 Car 1/2 Car	010000	004000				
	Connor Me Shaen ô ffahy	1/8 Car	016000	007000		Acres Sett of on ye next Side		
19	John Mc Teige Mc Edmd)	Gleabe		008000				p. 2
	ffahy }	Gleabe		008000	235000	Duke of Yorke ∠		Sr William Scawen ⊗
	John M ^o Rory Reogh ô ffahy.	la Cart Gleabe	027000	037000 008000 013000	099000	Earle Clanrickard ½ Car W° ∠		
	Earle of Clanrickard and St Albans Ionack Burke Esq*	¼ Car in Kellurnagh qu ^r Gleabe ⅓ qu ^r 1 Car 2/4 Car Gleabe	030000	008000 014000 008000 110000		*		
				334000				
25	Rory Oge Mc Dorogh Mc } Teige & ffahy	Garryblakine i qur & ½ of a qur ½ & ½ of ½ a Car	066000	025000				
	John McShaen Mc Rory Reogh ô ffahy	§ of ½ Car. § of ⅓ Car	053000	020,.0,.00				
	Donogh Oge McShaen ô ffahy	½ Car ½ of ½ Cartron	064000	024000		Dishard Markin I		
	Mortogh Mc John ô ffahy .	. \(\frac{1}{4}\) Car 1/10 of \(\frac{1}{2}\) Car	0400.,00	013000	003000	Richard Martin #		
	Connor Mc Rory Mc Mortagh ô ffahy	1 Car 1/10 of 1 Car	040000	013000	020000	Daniell ô Madden ‡		
	Edmund Donogh Me Edmund ffahy	1 Car in Gamlakin	042000	012000	059000	Stephen Deane #		

Co. Galway : Killtomas Parish : Loughreagh 1/2 Barony

	Proprietors Names Anno: 1641	Denominations		Number of Acres unpro- ffitable	Numbr. of Acres pro- fittable	No. of profittable Acres disposed of on ye Acts	To whom see disposed wth their Title whether by Decree, Certificate or Patent, References to ye Record thereof	No. of ye Book or Roll & of ye Page or Skin	No. of ye pfittable Acres remaining undisposed
	L ⁴ Clanmorris	½ Car]	061000	021000	1	Table Bedea 4		
1	Donoghboy Mc Edmund)	ighthalf of a Cart		043000	012000	015000	John Burke ♯ Mawrice Thompson ∠		
1	Redm ^d M ^e Edm ^d ô ffahy	3 of 1 Car & 3 of 1/10 of 1 θ .		043000	0110.,00	069000	Duke of Yorke∠ qr		
	Teige M ^c Murtogh ô ffahy	1 of 1 Car 1 of 1/16 of 1 .		018000	003000	021000	Earle Clanrickard ½ Car W° ∠	X S	
	Donnogh Me Gilloduffe }	1 Car 1/16 of 1 Car		0430,.00	011000				
	Ionack Burke	1 Cart 1/18 of a Car .		163000	011000				
					209000	J			
	Rickard Mc Hubbert Mc	Killcarruneene 2 Quarters 1 qu ^r & ½ qu ^r 2 q ^{rs}		819000	199000				p
	Ulick Burke Sr Rich ^d Blake	1 ant				064000	Richard Martin #		
	Sr Richu Blake	1 qur	1.5	030000	056000	199000	Miles Bourke 4		
-					255000	J			
	Teige M° Owen M° Bryan ô ffahy	Clonrahin ı qu' (vizt)		123000	023.,000				
	Rory Oge Mc Donnogh Mc }	1 & 1 of a Car		050000	012000				
	Ulick Curragh Burke	1 & 1 of a Cartron		052000	062000	168000	Duke of Yorke 4		Sr William Scawen &
	Ionack Bourke	I Cartron ½ Cartron	**	187000	047000				*
1	Hugh Mc Donnagh ffahy	2/4 Cartron	44	085000	024000				* 28
					168000				
	John M° Teige M° Edmd ffahy	Gortinanisky vizt 1 Car ½ of ½ Car		131000	027000				
	Teige Mc Owen Mc Bryan of ffahy	of a Car		054000	010,.0,.00				
	Hugh Mc Donnagh Mc Teige	d of a Car		046000	0080.,00		D. L. of Yarko		Sr William Scawen ⊗
	Connor Me Shaene ô ffahy	. 1 of a Car 1 Car		051000	010,.0,.00	094000	Duke of Yorke L		5 William Scawell &
	Rick ^d M ^c Edmund M ^c Bourke ô ffahy	½ Car & ¼ of ½ Car	*15	080000	016000	005000	Richard Martin #		
	Earle Clanrickard & S ^t Albans	1 of 1 Cart	* *	042000	005000				
	Ionack Bourke	. ½ Car & ½ of ½ Car		084000	015000				
	Rory Mc Murtogh ô ffahy .	. ½ Car		009000	008000	1			
			1		099000				

Co. Galway; Killtomas Parish; Loughreagh 1 Barony


No. of Refer- ence in ye Alpha- bett	Proprietors Names Anno: 1641	Denominations	Number of Acres unpro- ffitable	Numbr. of Acres pro- fittable	No. of profittable Acres disposed of on ye Acts	To whom soe disposed wth their Title whether by Decree, Certificate or Patent, References to ye Record thereof	No. of ye Book or Roll & of ye Page or Skin	No. of ye pfittable Acres remaining undisposed
	Richard M° Hubbt * M° \ Ulick Burke Donnell M° Hugh M° David \ ô Dovelly Rickard M° Hugh M° \ ô Dovelly }	Ballynecrega als Ballinvona 4 qrs (vizt) ½ qur Lissadulta 1 Cart Ballyhugh 1 Cartron	005000	070000 031000 030000	031.000	Miles Bourke 109 ac 4 Tibbot Oge M° Cooge 4 Richard Martin ‡		p. 287
21	Sr Richard Blake Ulick Oge Mc Ulick Mc Hubbert Burk	Cnockatimallin als Ballynacreggye I qu ^r Owaltart I qu ^r I qu ^r Ballyanvoney I qu ^r	021000	085000	} 111000 } 085000 } 099000	Peeter Blake ‡ Duke of Yorke Loughlin Donnellan 4		Sr William Scawen ⊗
22	Earle of Claickard Earle Clanrickard Idem	Cahierfare I qu ^r Rahalla I qu ^r	014000	106000	106000	Earle Clanrickard I qr W° Earle Clanrickard I qr W° Earle Clanrickard I qr W° Loughlin Donnellan 4		
24	Idem	Lahavady I qur	084000	164000 106000 061000 006000	164000	Earle Clanrickard I qr W° Earle Clanrickard I qr W°		
	Edm ^d M ^c Owhney M ^c John of ffahy	a of a Cartron	004000	006000	073000	Maw. Thompson ∠		#

^{*} Single capital letter occurs here in text. It may be the letter P corrected to letter B.

Exd. p W. H. Clk. in ye Qt. Rts.

APPENDIX C

INDEX OF PERSONS



INDEX OF PERSONS

INTRODUCTORY NOTE

Names of persons occurring in this volume are to be found:

- (a) in the second column which shows the proprietors.
- (b) in the seventh column which shows the grantees under the Acts of Settlement and Explanation and other proceedings.
- (c) in the final columns which show the names of purchasers in 1703 of lands forfeited in 1688.
- (d) in the third column where the tenure of land denominations is sometimes described.

All names of persons in these columns in the text have been indexed. References are to pages of the volume and the whole of the relevant page should be examined as names frequently occur more than once. For the purpose of identifying titled persons and ecclesiastical dignitaries in columns 2 and 7 of the text, the years 1636 and 1665 were chosen.

The surnames and christian names are arranged in dictionary order but the attention of the students must be drawn to a certain difficulty in the text which had to be overcome in the preparation of this index. In many cases the prefix O (e.g. Flaherty and O Flaherty) was arbitrarily dropped and to a lesser extent the prefix M(a)c (Gillekelly and Mc Gillekelly) was sometimes omitted. To meet this difficulty, references with and without the prefixes were united in a single entry and all such entries are arranged in dictionary order according to the letters succeeding the prefixes O or M(a)c. For example, Cooge and Mc Cooge references are grouped together in the Cooge entry, while O Flaherty references are to be found among the entries beginning with the letter F.

As the spelling of surnames was by no means consistent—even within the limits of the printed page—the most usual or frequent form was selected and all references are given thereunder. Variant forms are shown in round brackets after the selected form and adequate cross-references are included in the index.

Surnames are followed by the christian name, but in many cases the father or grandfather's name is given, e.g.:

Joyce, Edmund grana mc Edmund, 41.

- Rickard reagh mc Rickard oge Mc Rickard, 40.

Kelly, Teige mc Connor oge mc Connor more, 259.

In some cases the name of the great-grandfather is given, e.g.

Bourke, Walter mc Moyler mc Hubbert fitz Moyler, 229.

Mc Cooge, Edmund (Redmund) roe mc Shaen mc Edmd. mc Shaen 355-7.

Mc Cavock, Jeffry mc Thibbott mc Sheron mc Edmund, 338.

Entries are further arranged by baronies but, where references are found to a particular person whose lands are found in more than one barony, it is for the student to determine whether the references are to a single person or to more.

Among the difficulties encountered in the preparation of this index was the occurrence of christian name or names without a surname (e.g. Davy boy, Mahoon Leah), or of a christian name followed by a further name preceded by Mc (e.g. Owen duffe Mc Shane, Moyler Mc Rory). These latter may, in some cases, include surnames with the prefix Mc. Where identification of these christian names unaccompanied by a surname was certain they were silently placed in the index: where the identification is doubtful, this is indicated by an asterisk (*) before the christian name or names.

The Headfort Book of survey and distribution provided a basis of identification in many cases, but there remained a hard residue of unidentified names which are given at the foot of the introductory note to this index under the caption *Queries*.

One further feature of this index of persons is the inclusion of a small number of entries which would normally occur in an index of subjects. Examples are: Abbey Land, Church Land, Glebe Land and Galway Corporation.

The following abbreviations are used for the baronies of County Galway:

Kilc. = Kilconnell
Kill. = Killian
Kilt. = Kiltartan
Leit. = Leitrim
Longf. = Longford
Lough. = Loughrea
Moy. = Moycullen
Tiaq. = Tiaquin

BREANDÁN MAC GIOLLA CHOILLE.

QUERIES

Arranged in dictionary order for christian names. In all cases the surnames are omitted in the text and where they follow the christian names in the list of queries, they are given merely as possible or suggested surnames.

- CAHELL Mc Teige Beagh, ? surname, Killannin and Kilcummin pars., Moy., 59-60.
- CONNOR Mc RORY, ? st rname=O Lyne (see O Lane), Killannin and Kilcummin pars., Moy., 58.
- DAVID (DAVY) Boy, ? surname=Brown or Bourke, Cummer and Belclare Tuam pars., Clare, 116-7.
- DERMOT GLASS Mc HUBERT, ? surname=O Lyne (see O Lane), Killannin and Kilcumnin pars., Moy., 58.
- DERMOT Mc OWNY Mc DERMOT, ? surname, Killimorbologue par., Longf., 203.
- DONNAGH (DONOGH) Mc RORY, ? surname, Rahoon par., Moy., 75.
- EDMD. Mc DAVY, ? surname, Killannin and Kilcummin pars., Moy., 62.
- EDMUND Mc Moyler Duffe, ? surname, Ballindoon par., B'hinch, 34.
- Errivan Mc Gillyduffe, ? surname=O Flaherty, Kilcummin par., Moy., 64.
- GILLYDUFFE Mc Shanock, ? surname=O Flaharty, Kilcummin par,. Moy., 64.

- Hugh Mc Owen, ? surname = O Lyne (see O Lane), Killannin and Kilcummin pars., Moy., 58.
- JOHN Mc BRIEN Mc (BLANK), ? surname, Fahy par., Longf., 179.
- JOHN Mc HUBERT, ? surname= O Flaharty, Belclare Tuam par-Clare, 117.
- JOHN Mc WILLIAM, ? surname=Bourke or Kelly, Tuam par., Dunm., 288.
- MAHOON LEAH, ? surname, Kilcummin par., Moy., 64.
- MALAGHLIN Mc CAHELE, ? surname=Coghlan, Clonfert par., Longf., 190
- MOYLER Mc RORY, ? surname=O Flaharty, Killannin and Kilcummin pars., Moy., 60.
- Murragh (Murrogh) Mc Henry, ? surname=Darcy, Moycullin par. Moy., 77, 81.
- OWEN OGE Mc OWEN, ? surname = O Lyne (see O Lane), Killannin and Kilcummin pars., Moy., 58.
- OWEN DUFFE Mc SHANE, ? surname=Coghlan, Clonfert par., 190.
- THIRLOGH Mc EDMUND, ? surname = O Lyne (see O Lane), Killannin and Kilcummin pars., Moy., 58.
- TIBBOT Mc RORY ROE, ? surname, Ballindoon par., B'hinch, 35.
- WALTER Mc Bryen, ? surname=O Lyne (see O Lane), Killannin and Kilcummin pars., 58.
- Walterin Hubert Alias Droughan, ? surname=Bourke, Kilconla par., Dunm., 306.
- WILLIAM Mc Shane, ? surname, Killannin and Kilcummin pars., Moy., 59, 62.

INDEX OF PERSONS

Tiaq., 277-8.

	INDEA OF
A	BERMINGHAM, Edwd., Dunm., 292, 294-6.
	Francis, lord baron Athenry, Athen.,
ABBEY LAND, Athen., 314-5, 327.	324-5.
B'hinch, (Monastery of Cong), 33.	— — B'moe, 171. — — Dunm., 286-9, 291-6. — — Leit., 206-7, 212.
Clare, 89, 96, 102, 104-6, 108-11.	— — Dunm., 286-9, 291-6.
— Dunk., 234, 243.	————— Leit., 206-7, 212.
— Dunm., 294-5, 297, 304, 307-8.	— James, Dunin., 292, 298, 300, 300.
Kilc., 140, 143.	— John, Dunm., 288, 298–9, 302, 305.
Kilt., 46.	— Margaret, Dunm., 289.
— Longf., 179, 183-4.	Moyler Dunm., 299.
— Moy., 72, 77.	— Moyler boy, Dunm., 293. — Nalor boy, Dunm., 291.
— Tiaq., 175. — see also Church land, glebe land and	- Nicholas, Clare, 89, 108, 116.
Kilconierin par.	— Dunm., 288, 293, 299.
McAnock (McAvock), see Bourke, Cavock and	— Redmond, Dunm., 298, 301.
? Davoake.	- Richard de, lord of Athenry, Athen.,
ARCHDEACON, Maw., Tiaq., 273, 276.	324-5.
Nicholas, Clonmaon., 126-7.	— Dunm., 286-9, 291-7, 299.
—— Pierce, ——, 128.	— Thomas, Dunm., 288, 305.
ARRAN, earl of, see Butler, Richard.	— Walter, Dunm, 289, 304, 306, 308.
ARTHUR, Dimphna (Dymphna, Dymphny),	Betagh, see Beatagh.
Clare, 97, 101-2, 107, 109.	BINGHAM, sir George, B'moe, 169.
— Dunk., 228-9, 246, 248, 255.	Kilt., 46.
ASHY, Nicholas fitz Nicholas, Dunk., 242.	— — Моу., б1-3, 66-8.
ATHENREE [Athenry], lord baron of, see	BIRMINGHAM. See Bermingham.
Bermingham, Francis and Bermingham,	BIRNE, Barnaby, Clare, 113.
Richard de.	- Francis, B'moe, 166.
AVOCKS, see McAnock. AYLEWARD, Nicholas, Clonmacn., 122, 126.	- Maud, Clare, 97.
Longf., 199, 202.	BLAKE, Andrew, Dunk., 234-5, 237.
Peter, Leit., 216-20.	— Dunm., 289, 291, 293, 297, 304.
20001, 20001, 220 201	— Moy., 58, 62, 70, 75-6, 81-2.
	Francis, Clare, 94.
B.	— — Dunk., 229, 233, 252-3, 255.
	— Dunm., 289, 304-5, 307-9.
Bale, John oge McJohn McJames, Longf.,	— Moy., 71–2.
187.	— Henry, Kilc., 149.
Barlow, Randolph, archbishop of Tuam	— Moy., 58.
(1629–38), Clare, 115.	sir Henry, Clare, 102.
	James, Athen., 320. —— Jeffrey, Kilt., 47.
— — Dunm., 286, 291, 301-2, 305,	— Moy, 59-61, 65.
307, 309. ————————————————————————————————————	— John, Athen., 326.
Lough., 337.	Clare, 104-5, 108.
	Dunm., 303.
——————————————————————————————————————	Longf., 185-6, 202.
- Note that the year 1636 is the basis	Tiaq., 270.
- for this identification. Barlow's	— John alias Cadell, Dunk., 241.
successor in Tuam was Richard	— John fitz Robert, Longf., 185.
Boyle (16381644/5).	— Lady Katherine, Tiaq., 275.
BARNEWALL (Barnewell, Barnwell) Matthias,	Martin, Clare, 90, 103, 113, 117-8.
lord Trimleston, Athen., 318, 320-1.	Nicholas, Athen., 318.
— — Kilt., 46. — — Tiaq., 269, 271.	——————————————————————————————————————
	— — Clare, 104, 108. — — Kilc., 148.
- Richard, Tiaq., 273.	Nicholas alias Cadell, Dunk., 241.
BAYLY, Nicholas, B'hinch, 33.	- N cholas fitz Anthony, Kilc., 147.
William, bishop of Clonfert (1644-64),	—— 1 eeter, Athen., 325.
see Wolley, Edward.	— — Dunk., 228, 249,
BEATAGH (Betagh), Alexander, B'moe, 166.	— — Dunk., 228, 249. — — Lough., 342.
— Kill., 258.	Richard, Longf., 181.
Christo., Tiaq., 272.	- sir Richard, Athen., 314-6, 325.
Gerrald, B'moe, 167.	Clare, 89-90, 92-3, 97, 100, 104.
Gerrald, B'moe, 167. Henry, Tiaq., 269-70.	(Rickard), Dunk., 231-2, 234, 243,
— Rich., Kill., 258-9, 261.	245, 249-50, 253.
— Tiaq., 268, 279.	Longf., 184.
Bellew, Christopher, Tiaq., 268.	Bobert Clara 22 104
— John, Tiaq., 279-80.	— Robert, Clare, 92, 104.
Patrick, B'moe, 167.	— — Dunk., 231-2, 242-3.
Dunk., 244.	— — Dunm., 314-16. — — Tiaq., 278.
— Kill., 258. — Tiaq., 268-70, 282.	—— Thaq., 276. —— Thomas, Ross, 23.
Roger, Tiaq., 268.	- sir Thomas, Athen., 327.
BERMINGHAM (Brmingham, Brimigham,	Dunk., 231, 243.
Brimgingham, Brimingham), Edmd.,	Ross, 24-8, 38-40.
Dunm., 287, 201, 301, 306,	— — Tiag., 277-8.

Dunm., 287, 291, 301, 306.

NDEA OF	FERSONS
., 292, 294-6.	BLAKE, sir Valantine (Valentine), Athen., 318.
Athenry, Athen.,	— — Ross, 39.
	- Walter, Athen., 327.
V 700 2	——————————————————————————————————————
-9, 291-6.	— Clare, 108.
, 212,	— — Dunk., 238, 241.
98, 300, 306.	— — Dunm., 304. — — Kilt., 44, 47.
8-9, 302, 305.	— Mov. 50, 65 60-71 73-4, 77 81
	—— — Moy., 59, 65, 69-71, 73-4, 77, 81. —— Tiaq., 277-8, 282.
93.	William, Clare, 105.
	BODKIN, Alexander, Clare, 112.
8, 116.	Ambrose, Clare, 90-1.
299.	— Bridgett, Clare, 91-3, 112.
301.	— Christopher, Athen., 324.
Athenry, Athen.,	Clare, 92.
T-7 200	— Ionnack, Athen., 324.
91-7, 299. 305.	 James, unm., 286, 292, 302-3. James fitz Arthur, Athen., 325-6.
04, 306, 308.	— John, Athen., 323-4.
-1, 200, 200,	Clare, 90, 93-4, 113-14, 118-19.
160	——————————————————————————————————————
169.	Leit., 211.
	— Lough., 335.
ham,	Tiaq., 269, 273.
	— Lawrence, Clare, 88, 91-2.
	— — Dunm., 307.
	— Tiaq., 270-1, 283.
-5 227	— Lewis, Athen., 324.
-5, 237. 293, 297, 304.	— Marcus, Clare, 91-3, 103, 112.
75-6, 81-2.	— Patrick, Tiaq., 26 .
13 41 42 41	— Richard, Athen., 325. — Thom., merchant Athen., 323.
252-3, 255.	BOURKE (Bourk, Burck Burk, Burke), [],
5, 307-9.	Tiaq., 277.
	coheires o Derydonnell, Athen., 326.
1	- see also Cavo k McCavock and ?
	D vo ke.
	- Anne, marchioness Clanrickard, B'hinch,
	31.
	— Kilc., 134, 139-41, 144, 146. — Tiaq., 275.
	— Tiaq., 275.
	David, Clare, 118.
	*David (Davy), see Queries.
02.	— Leit., 213. — David allegh fitz John fitz Rickd
	— David allagh fitz John f.tz Rickd.,
k., 241.	Dunk., 242. —— *David bane mc Henry, Clare, 100.
f., 185.	— David bane inc Henry, Clare, 100. — Davie, Clare, 101.
, 275.	— Davy mc. Redmund Oge, Dunk., 246.
113, 117-8.	- Donaghow mc Ulick mc Hubbert Oge,
	Lough., 340.
	— Donnogh Walter mc Richard, Lough., 331.
	- Doraghane alias Walter mc Richd.,
	Lough., 331.
Dunk., 241.	Doroghan mc Ulick Oge, Dunk., 241.
Kilc., 147.	— Edmond (Edmund), Clare, 90-1, 101,
~	119.
	— Dunk., 228-9, 234, 247-9, 255-6.
4-6, 325.	— Leit., 209, 213, 215, 217.
3, 97, 100, 104,	— Longf., 180-2, 202. — Lough., 339.
, 231-2, 234, 243,	——————————————————————————————————————
	sir Edmund, nominee, B'moe, 164.
6	- see also sir Redmund Bourke,
	nomines.
	- Edmund Oge, Kilt., 48, 54.
2-3.	Leit., 214.
	Edmund oge mc Edmund, Clare, 98.
	- Edmund oge mc Edmund mc Ulick,
	Dunk., 237, 248.
27.	— Edmund Darragh mc Ionack, Dunk., 230.
0.	- Edmund mc Feagh (Feogh, Feath),
	Clare, 88-9, 96, 99.
	*Edmund mc Henry, Lough., 337.

```
BOURKE, Edmund mc Henry mc Ionack
          (Ionacke), Dunk., 235-6, 244-7.
    — Lough., 337.
— Edmund mc Henry mc James, Lough.,
         331. Edmund mc Henry mc Rickd.,
    Dunk., 242.

Edmund mc Hubert mc Edmund, Dunk.,
      - Edmund mc Ionack mc Ulick, Dunk., 228.
 — Edmund Oney, Clare, 95.

— Edmund oge mc Redmund mc Ulick,
     Dunk., 255.

— Edmund mc Redmd. mc William, Dunk.,
      - *Edmund groomagh mc Reymond, Clare,
     - Edmund mc Richard (Rickard), Clare,
          94, 100.
— Leit., 223.
     - Edmund duffe mc Richard (Rickard),
     Leit., 216, 219-22, 224.

— Edmund fitz Thomas, Leit., 211, 217.

— Edmund mc Tibbot (Tibbott), Leit.,
215, 221-2, 224.

Edmund mc Tibot mc David, Dunk., 242.

Edmund mc Ulick, Clare, 94, 116.
     - Edmund Roe mc Walter, Dunk., 241.
       Edmund mc William, Clare, 115-6.
 - Edmund duffe fitz William, Leit., 212
          216-7, 219.
     - Edmund mc William mc Henry, Dunk.,
      - Edmund me William me John, Dunk.,
      - Elizabeth, Dunm., 296.
     - Leit., 220.
- Elick (Ellick), Kilt., 54-5.
           - see Bourke, Ulick.
 — Fardoragh, Dunk., 234.
— Fardoragh (Ferdaragh, Fordoragh), mc
          Walter mc Hubert (Hubbert), Dunk.
 219-20, 224.

- *Ferdoragh mc William, Dunk., 234.
      - Ferdoragh mc William mc Hubbert,
Lough., 332.

Garrett, Leit., 220.

Garrett mc Hubert, Dunk., 248.
 — Giles, Leit., 220.
— Gilleduffe (Gilliduffe) mc Henry, Leit.,
            216, 219.
       Gilleduffe mc Richard, Leit., 221, 223.
— Henry, B'moe, 164, 167-70.
— Clare, 102-3.
           - Dunk., 235, 240.
        Leit., 218, 221-2, 224.
Lough., 334.
     - Tiaq., 174.
- Henry mc Moyler mc Henry, Dunk.
          237-8.
     - Henry mc Redmund mc Henry, Dunk.,
         238.
      - Henry mc Shane (Shaene) oge, Dunk., 236.
— Henry mc Snane (Snaene) ogc, Dunk., 230.

— Lough., 332.

— Henry mc Tibbott mc Davy, Dunk., 242.

— Henry mc Tibbott mc Moyler, Dunk., 250.

— Hubert (Hubbert), Clare, 90-1.

— Dunm., 298.

— Hubert boy, Dunm., 295-6.
— Hubert mc Anock, Athen., 327.
— Hubert mc Avock, Athen., 326.
 - Hubert mc Henry mc Hubert, Dunk., 239.
```

INDEX OF PERSONS

348	INDEX OF	PERSONS	
BOURKE, Hubert boy mc Henry mc Rickd.,	BOURKE, John fitz Thomas, Leit., 208, 210,	BOURKE, Redmund, Leit., 220.	BOURKE, Richard, Longf., 198-9.
Dunk., 242.	212-3.	— Tiaq., 174, 268-9.	— Killcuane, Longf., 178, 182.
— Hubbert mc Illock (Ullick), Clare, 88-9.	- John oge mc Thomas, Lough., 337.	- sir Redmund, B'moe, nominee 164.	— Lough., 333.
— Hubert mc Ionack, Dunk., 238-9.	- John alias Shaen mcThomas mcIonack,	see also sir Edmund Bourke,	Ross, 38-40.
Hubert mc Ionack mc Tibbott, Dunk.,	Lough., 334.	nominee.	— Tiaq., 270.
—— Hubert mc Redmund mc Redmd., Dunk.,	John fitz Thomas fitz Shane oge, Dunk.,	— Redmund boy, Dunm., 304. — Redmund more, Leit., 217, 219.	— Richard oge, Clare, 117. — Leit., 211, 213.
228.	John oge mc Thomas mc Saen (Shane)	- Redmund oge, Leit., 210-11, 217, 219.	Richard mc Anock, Athen., 327.
- Hubert duffe mc Rickd. mc David, Dunk.,	oge, Dunk., 235, 237.	*Redmund mc Davye, Clare, 95.	- Richard fitz David fitz Walter, Dunk.
242.	—— Lough., 332, 337.	*Redmund mc Edmund mc Edmund mc	235.
Hubbert mc Shane (Shaen, Shaene),	— John oge mc Tibbott mc Walter, Lough.,	Ulick, Ross, 41.	- Richard mc Davie, Clare, 95.
Leit., 215, 218, 223.	336.		- Rickard mc Edmd., Clare, 91, 116-7.
Lough., 333.	— John mc Ullick, Clare, 94.	Redmund me Oge me Richard, Dunk.,	— Richard fitz Edmund, Leit., 208.
— Hubert mc Walter, Athen., 326. — Clare, 90-1.		235.	 Rickard mc Edwd. Leah, Leit., 220. *Rickard mc Feagh, heires of, Clare, 98.
— Hugh, Dunm., 298.	- John mc Walter mc Rickd., Dunk., 243.	Redmund mc Redmund oge, Leit., 224.	- Richard mc Hubert, Athen., 319.
sir Hugh, Dunm., 298.	- John oge mc William mc Shane, Dunk.,	- Redmund oge mc Redmd., Dunk., 238,	- Rickard mc Hubt. mc Ulick, Dunk., 245.
Hugh mc Bryen mc Dorraghan alias Wm.	248.	Redmund oge mc Redmd. Mc Henry,	 Rickard (Richard) mc Hubbert mc Ulick,
mc Richd., Lough., 331.	- John oge mc William mc Shane oge,	Dunk., 240.	Lough., 341-2.
Ionack (Jonack), Kilt., 46, 48, 54.	Dunk., 247, 249-50.	- Redmund oge mc Redmund mc Shane,	- Richard (Rickard) me Ionack me William,
— Lough., 340-2. — Jonack fitz Patrick, Leit., 207.	— Lough., 332.	Dunk., 235-6. Redmund oge mc Redmd. mc Shaen oge,	Dunk., 235, 244-5.
- Ionack mc Hubert mc Edmund, Dunk.,	— Margerett, B'moe, 164. — Margaret, lady Clanmorris, Tiaq., 276-7.	Lough., 332.	
244.	— Miles, Clonmacn., 126-7.	- *Redmd. mc Rickard, Clare, 95-6, 99.	232.
- Ionack mc Hubert mc Moyler, Dunk.,	— Dunk., 234, 245.	101, 114.	- Rickard mc Moyler mc Rickd., Dunk.,
237, 239.	Kilc., 144.	— Redmd. mc Rickd., Dunk., 235.	237-8.
- Ionack mc Moyler mc Henry, Dunk.,	—— Longf., 182.	- Redmund mc Rickard oge, Dunk., 235.	*Richard mc Redmund, Clare, 90.
235, 240.	— Lough., 341-2.	Redmond mc Rickard (Richard) oge,	- Richard (Rickard) mc Redmd., Leit.,
*Ionack mc Moyler mc Rickard Dunk.,	Moyler (Mayler, Myler), Clare, 92, 101,	Leit., 224-5. ——*Redmund me Rickard me Rickard	217, 219, 223. Richard mc Thomas, Clare, 92, 115-6.
Ionock mc Moyler mc Rickard, Dunk.,	Dunk., 235.	Sassonagh, Dunk., 235.	Rickard mc Thomas mc Rickard, Dunk.
240.	Kilt., 53-4.	*Redmund mc S. Rickard, Clare, 96.	247.
Ionack mc Redmond mc Ionack, Dunk.,	—— Ross, 38.	- Redmund mc Shane, Athen. 325.	*Richard mc Thomas roe mc Rickard,
228.	- Moyler (Miler) duffe, Clare, 91, 115-6.	Redmund mc Shane mc Redmund,	Dunk., 232.
- Ionacke mc Thomas, Dunk., 248-9.	— Moyler (Moylerie, Mulieri, Mullerie) oge,	Dunk., 249.	- Rickard mc Tibbot mc Hubbert, Dunk.
— Ionack oge mc Thomas, Leit., 215, 220-24.	Leit., 210-11, 217.	— Redmund mc Thomas, Athen., 320.	230.
— his mother, Leit., 220. — Ionack mc Ulick mc John, Dunk., 228.	— Moyler mc Hubbert, Leit., 216, 219-21,	Redmund (? recte Edmd.) fitz Thomas, Leit., 209, 211.	- Rickard mc Tibot mc Redmund, Dunk.,
— Ionack mc Ulick mc Redmond, Dunk.,	— Moyler mc John mc Ionacke, Dun., 249.	— Redmd. mc Tibbot (Tibbott), Clare, 98.	Rickard mc Ulick mc Rickd., Dunk.,
228.	— Moyler oge mc Moyler mc Edmund,	- Redmd. mc Ulick Roe, Clare, 98.	242.
— James (? recte John), B'moe, 164.	Lough., 331.	Redmd. mc Walter mc Thomas, Dunk.,	- Richard (Rickard) mc (fitz, fitz, sir)
—— — Dunm., 296-8.	Moyler oge mc Moyler mc Harry, (Henry),	243.	William, Clare, 88-90, 92, 116.
- James mc Anock, Athen., 327.	Lough., 337.	- Redmd. oge mc Walter, Clare, 95.	— — Dunk., 236.
— James mc Gerrald mc Shane, Dunk., 236.	Moyler oge mc Moyler mc Henry, Dunk.,	- Redmd. mc William, Leit., 223.	—— Dunm., 288.
— James mc Gerrald (Garrett, Gerrard) mc Shaen oge, Lough., 332.	239-40. Lough 236-7	— Richard, 6th earl of Clanrickard, died Aug. 1666, Athen., 312-9, 321-3.	——————————————————————————————————————
James mc Thomas, Leit., 216-7, 219.	— Lough., 336-7. — Moyler oge mc Moyler mc Moyler, Dunk.,	B'hinch to the ar an ar	——— Longf., 196.
— John, Athen., 312.	245.	B'moe, 164-7, 169.	— Lough., 333, 339.
— (James, ? recte John), B'moe, 164.	- Moyler mc Redmund mc Ionack, Dunk.,	— — Clare, 86-8, 90-1, 93, 96-7,	- Shane mc David, Leit., 217, 219, 223.
— — Dunk., 228, 250.	228.	99-110, 112, 115-7.	— Shane mc Hen., Clare, 110.
— Dunm., 298, 302.	Moyler mc Richard, Leit., 215.	Clonmacn., 124-5, 127, 129-32.	- Shane mc Oge mc William mc Shane,
— Leit., 206, 210-213, 219-24.	- Moyler mc Rickd., Clare, 98.	——————————————————————————————————————	Dunk., 235.
— Lough., 341. — John begg, Clare, 99.	— — Dunk., 235. — Leit., 217.	243-50, 252-6. ————————————————————————————————————	— Shane mc Ulick, Clare, 94-6. — Shane boy mc Wm., Clare, 94.
— John oge, Kilt., 48.	— Moyler mc Shane boy, Clare, 95.	302, 304-5, 307-8.	— heires of, Clare, 96.
sir John, Kilt., 49.	- Moyler mc Shane mc Hubert (Hubbert),	Kilc., 134, 136-49.	— Theobald mc Thomas, Clare, 91-2.
- sir John, nominee, Clare, 88-92, 94-5, 97.	Lough., 331.	Kill., 261-4.	Thomas, lord viscount Clanmorris,
101, 103, 112, 115-6.	- Moyler mc Shane mc Ionack (Ionacke),	—— —— Kilt., 44-6, 48, 53-5.	succeeded by Ulick Bourke, earl of
— John mc Edmd., Clare, 117.	Dunk., 238, 248, 255.		Clanrickard (see also entries for that
— John mc Henry, Clare, 91, 115-6. — John mc Ionack (Jonack), Leit., 215,	 Moyler mc Shaen mc Wm., Lough., 331. Moyler mc Shane mc William mc Hubt., 	St. Albans, Kilt., 48. ————————————————————————————————————	name), Athen., 312, 317-9, 321, 331,
218, 222-4.	Dunk., 245.	— Longf., 178-85, 187-9, 192-3,	341. — Clare, 90.
— John mc Moyler, Dunk., 236.	- Moyler (Miles) mc Wm., Clare, 88-90,	195-8, 200-04.	— — Clonmacn., 127, 129-32.
— Leit., 220.	92, 116.	—— — Lough., 330-1, 333-42.	— — Dunk., 231, 236-9, 241, 244-6,
John mc Redmund mc Gilleduffe, Lough.,	— Mylo, Kilt., 47.	—— —— Moy., 58-61, 63, 65-72, 76,	252-4.
338.	Nicholas, B'moe, 165.	79-80, 82-3.	— — Kilc., 138, 144, 149.
— John mc Redmd., Ellevy mc Hubert,	— — Dunk., 234.		— Kilt., 44-5.
Dunk., 237. — John mc Redmund mc Redmund, Dunk.,	— Moy., 58-9, 64, 79, 81-2.	——————————————————————————————————————	—— —— Leit., 225. —— —— Lough., 335, 338-9.
244.	Oliver mc Rickard mc Thomas, Dunk., 237, 239.	——Richard (Rickard), Athen., 315, 318-20.	— — Lough., 335, 336-9. — — Tiaq., 270-1, 273-4, 280, 282-3.
John mc Rickard mc William, Lough.,	— Oliverus, Leit., 218.	Clare, 87-92, 94, 97-8, 102-03, 105,	— Thomas, Athen., 320, 322, 325.
336.	— Patrick, Leit., 221.	109, 115-8.	—— B'moe, 167-9.
John mc Thom, Longf., 202.	— Redmund, Athen., 325.	— Commer, Clare, 116.	Clare, 90-2, 112-3.
— John mc Thomas, Dunk., 248.	——— Clare, 93, 98, 118.	— Dunm., 296, 302, 304, 306, 309.	——— Kilt., 55.
son and heir of, Clare, 91, 116.	—— —— Dunk., 229. —— —— Dunm., 296-8.	— Kilt., 48, 54-5.	— Leit., 207, 218, 220-1.
— — Kilt., 54-5.	— Бини., 290-о.	—— —— Leit., 213.	——————————————————————————————————————

BOUR	KE, Thomas, Pallis, Longf., 183, 201-2.
100	Thomas, oge, Clare, 92.
	—— Leit., 207.
	Thomas me David me Thomas, Dunk.,
	Thomas ma Edmund Lait are
	— Thomas mc Edmund, Leit., 215, 221-2, 224.
	Thomas mc Feogh, Clare, 88.
	Thom fitz John, Pallis, Longf., 203.
-	Thom mc Jonack mc Thom, Longf., 202.
	Thomas mc Redmund mc Ulicke, Longf.,
	*Thomas Rickard mc Thomas, Clare, 92.
	Thomas mc Shane, Clonmacn., 130.
	Leit., 219.
	— Lishenard, Leit., 218.
-	Thomas mc Ulick, Clare, 98.
	Thomas mc Ulick Roe, Clare, 98.
	Thomas mc Ulick mc Moyler, Dunk., 246.
	*Thomas mc William, Clare, 116.
	Tibot (Tibbott) mc Thomas, Clare, 115-6.
_	Tibot me William me Rickard, Dunk.,
	228.
	Tibot (Tybott,) Kilt., 54-5. Tybot mc Anock, Athen., 327.
	Tibot (Tibbot) mc Collo, Dunk., 243.
-	Tibot mc Ionack mc Tibot, Dunk., 237-8.
-	Tibot mc Shane mc Edmd., Dunk., 228.
	Tibot mc Sheron mc Redmund, Dunk.,
	242.
-	Ulick, 5th earl and marquis of Clan- rickarde, earl of St. Albans, and
	viscount Clanmorris (see also entries
	under Bourke, Thomas, viscount Clan-
	morris), Athen., 312-6, 319, 321-3.
_	— B'hinch, 15, 18-9, 29, 31. — Clare, 86-8, 91, 93, 96-7,
-	— Clare, 86-8, 91, 93, 96-7,
	99-103, 105-12, 115-6. ————————————————————————————————————
	— Dunk., 229, 231-2, 237, 239-41,
	243-50, 252-6.
_	— Dunm., 286-7, 290, 292,
	298-302, 305, 307-8.
	— Kilc., 134, 136-49. — Kill., 261-4.
_	— Leit., 206-24.
	— Longf., 178-80, 182-5, 187-9,
	192-3, 196, 200-3.
	Lough., 330-1, 334-42.
	—— Moy., 58-61, 63, 65-71, 76,
	79-80, 82.
	——— Tiaq., 279, 281.
	— Tiaq., 279, 281. Ulick (Ellick, Ulicke, Ullick,) Clare, 89, 94-6, 98, 101-2, 106, 108, 112.
	89, 94-6, 98, 101-2, 106, 108, 112.
	Castlehackett, Clare, 93.
	— Castlehackett, Clare, 93. — Dunk., 256. — Dunm., 297.
	Kilt., 54-5.
	— Longf., 182, 187. — Ross, 27.
	Ross, 27.
	sir Ulick (Elick), B'moe, 164-8.
	— Dunm., 297-8. — Kill., 265. Ulick (Ulicke), Carragh (Carroch, Cur-
	Ulick (Ulicke), Carragh (Carroch Cur-
	ragh), Dunk., 245, 248.
	Longf 758 181 182
	Longi., 1/0, 101, 103.
_	— — Lough., 330-3, 341.
_	Ulick (Ulicke) Managh (Mannagh), Longf.
_	— Lough., 330-3, 341. Ulick (Ulicke) Managh (Mannagh), Longf. 183-4, 202.
_	Ulick (Ulicke) Managh (Mannagh), Longf.

INDEX OF
BOURKE, Ulick mc Edmd. mc Hubbert,
Lough., 331.
- Ulick mc Moyler mc Rickard, Dunk., 242.
- Ulick mc Richard, Athen., 320.
- Ulick mc Rickard mc Moyler, Dunk.,
244-5.
Lough., 331.
*Ulick mc Shane, Clare, 115-6.
- Ulick mc Shane, an orphan, Clare, 114.
— Castle Hackett, Clare, 114.
- Ulick Moyle mc Tibbot, Dunk., 235.
- Ulick oge mc Ulick mc Hubert (Hubbert),
Lough., 331, 342.
- Ulick oge mc Ulick mc Shane, Dunk.,
236.
- Ulick oge mc Ulick mc Shane (Shaen)
oge, Lough., 332.
*Ulick oge mc Ulick mc Shane mc Ulick,
Dunk., 235.
— Ulick mc (fitz) Walter, Clare, 95, 119. — *Ulick mc William, Clare, 116.
— Ulick mc William of the Clanvicks, Ross,
38.
- Unna, wife of Colla mc Swinny, Dunk.,
238.
Walter, Clare, 90-1, 115-6, 118.
- Walter fitz David fitz Walter, Dunk., 235.
- Walter Moyler (mc Miles, mc Moyler),
Clare, 88, 116.
- Walter mc Moyler mc Hubert, Dunk., 255.
- Walter mc Moyler mc Hubbert fitz
Moyler, Dunk., 229.
Walter fitz Redmond oge, Dunk., 244
Walter m: Redmond mc Ionack, Dunk.
Welter as Bish I (Bished) Class and
— Walter mc Richd. (Rickard), Clare, 100-1 — Walter alias Doraghan mc Rickard
Dunk., 245.
— Walter mc Ulick, Leit., 216, 220-2.
— Lough., 331.
- Walter alias Doroghan mc Ulick mc
Hubert, Dunk., 255.
- Walter alias Dorohan mc Ulick oge
mc Hubt., Dunk., 237.
— William, B'moe, 164, 167.
—— —— Clare, 113.
— — Dunm., 292, 296-7, 302, 304, 306. — — Leit., 218, 221.
— William grana, Clare, 101. — William grana fitz Edmund, Leit., 211.
- William Grange mc Hubber, Clare, 94.
William Graynard (Craynard Granard)
— William Graynard (Craynard, Granard), Clare, 94-5, 97-9.
— William Graynard (Granard) mc Hubbert,
Clare, 99.
- William mc Edmund, Clare, 91.
William mc Hubert mc William, Dunk.,
231, 242.
- William fitz Ionack fitz William, Dunk.,
235.
William fitz John, Clare, 105.
- *William John mc William, Kill, 265.
- William fitz Richard, Leit., 210.
— William fitz Rickard fitz Hubert, Dunk.,
- William mc Shane (Shaen) Dunm 207
 William mc Shane (Shaen), Dunm., 297. William mc Thomas rewagh, Lough., 339.
— William mc Ulick mc Shaen, Lough., 332.
- William me Ulick me Shaen oge, Lough.,
332.
- William mc Walter, Athen., 320.
William mc William mc Edmd., Dunk.,
241.
- William oge mc William mc Shane oge,
Dunk., 248.

ERSONS	
BOYLE, Richard, 1st earl of Cork, Leit., 224.	1
2nd earl of Cork, Leit., 222-4. Longf., 179-81, 183-4, 188-90,	
Longt., 179-81, 183-4, 188-90,	
192, 197, 199. —— archbishop of Tuam (1638-1644/5),	
see entries under Barlow, Randolph.	
Brabason (Brabazon), Mr., Ballynacloe, Kilc.,	
135. —— Anthony, Clonmacn., 122-7. 129-31.	
Kilo T40 T42	
William, Tiaq., 275-6. Bradley, William, Longf., 187.	
Brannagh, Roger duffe mc Rickard, Ross, 41.	
Brasill, Ferdoragh alias Teige O Kelly,	
Clonmacn., 126. Brehoone (McBreun), Meloughlin, Leit., 211.	
— Mellaghlin oge mc Chosney, Lough., 339.	
Brenan, Nicholas, Kilt., 52.	
— Thomas mc Connor mc Thomas, Dunk., 234.	
McBreun, see Mc Brehoone.	
Brian (Bryan, Bryen, O Bryen), Bryen, Kilt.,	
52. — Hugh, Dunm., 301.	
— John fitz Christopher, Longf., 187, 198.	
— Tirlagh, Clonmacn, 131.	
— see also McBryen. BRIGGS, John, Clare, 100, 111-2.	
BRIMINGHAM (Brimigham, Brimgingham), see	
Bermingham.	
Browne (Brown), Andrew, Athen., 322, 327.	
—— —— B'hinch, 36. —— —— Dunk., 229.	
— Andrew fitz Dominick, Athen., 324. — Dunk., 243.	A
— Andrew fitz Oliver, Athen., 322,	4.5
324-5. Dunk., 239.	1 3
— — Dunk., 239. — Anthony, Athen., 326.	
deceased, Athen., 327.	
—— —— deceased, Athen., 327. —— —— B'moe, 171.	
— — Dunm., 289, 300. — Tiaq., 275.	
— Davy, Clare, 116.	
*Davy (David), see Queries.	
— Dominick, Athen., 324, 326. — Dunm., 286, 303, 305, 309.	
— Moy. 74,76. — Ross, 27.	
— Ross, 27. — sir Dominick, Athen., 322, 324.	
Clare, 89, 105-7, 117-9.	
—— —— Dunk., 231, 243.	
— — Dunm., 286, 290, 300, 303. — — Kilc., 138.	
—— Moy, 74-6, 81.	
— Edward, Athen., 323.	
——————————————————————————————————————	
— Clare, 92.	
Leit. 206.	
— Ross, 23. — Edward fitz Edmund, Dunk., 248, 250,	
252.	1
— Francis, Athen., 324.	
——————————————————————————————————————	
— — Dunk., 243, 248-50. — — Dunm., 307. — — Kilt., 48.	
— Kilt., 48.	
— Longf., 201. — Tiaq., 268-9, 282.	
— Geoffrey (Jeoffry), Athen., 324.	1
— — Dunk., 231, 243. — — Clare, 105.	
Geoffry (Jeffery, Jeoffery), nominee,	
Clare, 103, 106, 117-8.	
— — Dunm., 303.	-

```
Browne, Gerrald, Leit., 223.
    — Giles, Dunm. 307.
— James, Clare, 91, 93, 103, 107.
     --- Dunm., 291.
    --- John, B'hinch 15, 17, 20-2, 33.
--- B'moe, 169-70.
       — — Dunk., 231.
— — Kill., 258.
     ___ Kilt., 53.
    — Ross, 24-8, 38-9.
— Tiaq., 174-5.
— Marcus, Dunk. 228-9.
   — Marcus, Dunk. 228-9.
— Dunm., 286, 291.
— Kill., 264.
— Tiaq., 268.
— , clerk, Kilc., 146.
— Martin, heires of, Athen., 320, 322, 325.
     - Nicholas, Athen., 318.
    — — Dunk., 229, 254-5.
— Tiaq., 278.
    — Oliver, Athen., 319-20, 325.
   — Dunm., 287.
— Stephen, Athen., 324.
— Vallentin (Vallentine), Clare, 95.
   — Dunm., 304.
— Walter, Athen., 318, 323, 326-7.
— merchant, Athen., 317.
— Clare, 104, 107.
   - Kill., 259.
- Tiaq., 268, 278.
- Walter fitz Marques, Athen., 324.
    - Walter fitz Thomas, Dunk., 228-9.
   — Kill., 258.
Bryan (B yen). See Brian.
Mc Bryen (? a surname), Donell, Tiaq., 268.
O Bryen. See Brian.
O Bryne, Hugh boy, Kilt., 47.
[Buchanan, William], dean of Tuam, [? 1661-9],
    Clare, 117.

— — Dunm, 302-3.

— see Tuam, dean of.
     Bull, Samuel, B'hinch, 17.
    - Moy., 58, 70-1.
Burke (Burck, Burk), see Bourke.
    Buser, Richard, Tiaq., 268.
Burler, James, duke of Ormond, Athen., 317.
            — — Clonmacn., 122-5, 127, 132.

— Kilc., 134, 141-3, 147-8.
     — — Tiaq., 274-5.
    John, Clonmacn., 130.

Peirce, Clonmacn., 124.
    — — Dunm., 295.
— — Kilt., 50-1.
— Richard, earl of A ran, Arran, 37.
     ______ Leit., 222-4.
______ Longf., 178-9, 183-4, 188-90,
                              192, 197, 199.
     - Theobald, Clare, 111.
     - Thomas, earl of Ossory (1634-80), Leit.
               224-5.
```

CAHELL (? a surname), Daniell, Kilt., 54.
CALLANAN (Callenan, Callenon), Florence,
Longf, 180
— Florence mc Richard, Longf., 200
— Nicholas, Longf, 185, 197-8.
O CANCANNON, see O Concannon.
Mc CARBAN (? a surname), Margret y Edmd.,
Ross, 39.
CARROLL, John, B'm , 169-70.
— Mary, Derrybryn, Lough., 333.
CAVOCK, Rickard mc Hubbert mc Hubbert
Lough., 338.

CAVOCK, see also Mc Cavock and Bourke (entries with mc Avock or mc Anock) Mc CAVOCK (Mc Cavocke), Henry me Rickard mc Thibbott, Lough., 338. - Hubert mc Moyler mc Thibott, Lough., 338. - James mc Walter mc Thibbot, Lough... - Jeffrey mc Thibbott mc Sheron mc Edmund, Lough., 338.
—— see also Cavock, Burke (entries with mc Anock), and ? Davoake. CAYRKE, Thomas, Clare, 108. CEELY, Thomas, Leit., 224-5.
CHALLENER (Challenor), Henry, B'moe, 171. — — Tiaq., 269. — William, Tiaq., 284. CHAMBERS, William, Tiaq., 271. CHANTER, William, Tiaq., 270. CHEEVERS, John, Kill., 258-60, 262. CHOYCE (O Choyce), see Joyce. CHURCH LAND, Athen., 322. —— Clare, 91, 103, 105, 115. —— Clonmacn., 129. - Dunk., 241, 246. — Dunm., 303. - Kilt., 49. --- Tiaq., 284. - see also Abbey Land, Glebe Land and Kilconierin par.

CLANMORRIS, lord viscount, see Bourke,
Thomas and Bourke, Ulick, earl of Clanrickard. - lady, see Bourke, Margaret. CLANRICKARD, earl, see Bourke, Richard and Bourke, Ulick. — Marchioness, see Bourke, Anne. CLARKE, Denniss, Kill., 262. CLARLKE, George, Longf., 188. CLINCH, William, Kill., 258-9. Edward, and also Bayly, William.

Dean of, see Proude, Nicholas.

CLORAN (Clorane), Edmond (Edmund), B'moe, 165. O Coffy (Coffee, Coffy, Coffin), Daniell, Clamacn., 128-9. - Donnagh, Clonmacn., 128. John, Clonmacn., 128. Thomas, B'moe, 168. - Clonmacn., 129. COGHLAN (Coghlane), his survey, Clare, 117.

— Art mc John, Longf., 190. - Terence (Terrence), Clonmacn., 132. - Longf., 190, 192, 194. COLLOONY, lord, Clare, see Coote, Richard. O Concannon (O Cancanan, O Cancanen. O Cancannon, O Cancanon, O Concanan, Concannon), Daniel, Clare, 87. - Edmond (Edmund), Clare, 87. - Tiaq., 269. - Edward Owney, Clare, 86. - John, Clare, 86, 88. - Tiaq., 269-70. - Murtagh (Murtogh), Clare, 87. --- (Drancanon, Murtagh), Clare, 86. - Tiaq., 269. - Teige, Tiaq., 269. - William, Clare, 86. - Kilc., 146. - William reagh (reogh), Clare, 87-8. - — Tiaq., 269-70.

Mc CONMARRA, Donnell roe, Leit., 225. - see also McNemarra. Mc CONMEA, Laughlin (Loghlin). Leit., 225. CONNELL, John, Dunm., 298. - Thomas, Dunm., 298. Mc CONNELLAN, Dermot mc Gilladuffe mc Patrick, Dunk., 230. - William mc William mc Donnogh, Dunk., 230. see also O Connellan. O CONNELLAN, Doñogh mc Shane duffe, Dunk., Gillernew mc William mc Donnogh, Dunk., 230. - see also Mc Connellan. Mc CONNOR, Rory, Leit., 224. O CONNOR (Conner, Connor, O Conner), Bryen mc Teige mc Donnell, Dunk., 231. Cahell mc Shane roe mc Cahell, Dunk., Callagh mc Teige mc Hugh, Dunk., 232. Conner, Tiaq., 269. - Daniell oge mc Tho. mc Donnell, Dunk., - Dermod, Moy., 68. - Dermot mc Art mc Owen, Dunk., 232. - Edmund, Kilc., 146. - Tiaq., 269. James mc Hugh mc Teige, Dunk., 232. - John mc Laugling mc Murtagh, Dunk., Katherine ny, Dunk., 231. - Loughlin, Dunm., 286-7, 291, 299, 304, Owen mc Teige mc Owen, Dunk., 232. - Rahell (? recte Cahell) mc Owenboy. Dunk., 231. - Rickard mc Hugh mc Rickard, Dunk., Teige mc Hugh, Dunk., 231. - Thomas mc Rickard mc Cahir, Dunk., Thomas mc Rickard mc Turlagh, Dunk., 232. - see also Mc Connor. Mc Conroy (Mc Connry, Mc Conry), Dominick boy, Clare, 88. Donnogh, Clare, 90. — Donogh boy, Clare, 89-91. CONRY (Conrey), Charles, B'moe, 169-70. COOGE, see Mc Cooge. Mc Cooge (Cooge, Mc Couge), Ambrose mc Rickard mc Feigh (Feogh), Lough., 334, 339. Anthony, Clare, 111. --- Dunk., 248. — Lough., 333. Donnagh mc Edmund, Lough., 334. - Doroghan (Doroghane, Dorohan), Longf., 199-201. Dorroghane mc Edmond, Longf., 199. - Dorraghan (Dorrahane) mc Edmd. mc William, Lough., 339. - Dorrahane mc Edwd. mc William, Lough... 334. Edmund, Lough., 333. - Edmd. roe mc Geoffrey, Lough., 330. Edmd. oge mc Jeffrey, Lough., 339.
Edmund mc Shaen mc Edmd., Lough., - Edmund (Redmund) roe mc Shaen mc Edmd. Lough., 335-7.

Edmd. roe mc Shaen mc Edmd. mc Shaen, Lough, 336.

- Edmund roe mc Sheron, Lough., 339. - Henry mc Edmund, Lough., 339. - Henry moyle mc Edmund, Lough., 334.

Mc Cooge, Hubbert mc Edmd. mc William, Lough., 335. Hubbert mc Ionack mc Jeffrey, Lough., - Hubbert mc Thomas mc Ionack, Lough., *Ionack mc Edmund, Lough., 333.
—— Ionack mc Shaen mc Edwd., Lough., 335. - Ionack mc Thomas mc Henry, Lough., James, Kilt., 45-6. - John mc Ionack mc Edmund, Lough., John mc Thomas mc Ionack, Lough., 335. - John mc Thomas mc William, Lough., 330, 337.

Moyle mc Rickard mc William, Lough., Movler mc Rickard mc William Shaen, Lough., 334. Redmund mc Moyler mc Rickard, Dunk., 236. - Redmund mc Thomas mc Shane, Dunk... 236. Redmund mc William mc Jeffrey (Jeoffrey), Lough., 334-5. Rickard mc Henry mc Rickard, Dunk., Richard Leigh mc Shaen (John) mc Richard (Rickard), Lough., 334-5. Rickard mc Thomas mc Shane, Dunk., — Theobald, Lough., 330.
— Theobald mc Edmund mc William, Lough., 330. Theobald mc Hubbert, Lough., 335. — Tibbot (Tibbott) oge, Athen., 327. Lough., 335-7, 342.
 Tibbot me Edmund me William, Lough., 336-7.

— Ulick mc Hubert (Hubbert) mc Thomas, Lough., 335-6. Ulick mc Thomas Hubbert, Lough., 334. — Walter, Leit., 210. - Lissadoyle, Lough., 340. - Waltor mc Jeffry alias Shaen William, Lough., 334. Walter mc Redmund mc Walter, Lough., Walter Sherom mc William, Lough., 330. - Walter mc Ulick mc Walter, Dunk., 236. - William, Lough., 330. - William mc Redmund mc Walter, Lough., 335, 337, 339. *William mc Shaen, Lough., 333. William mc Shaen, Lough., 334. William mc Shane (Shaen) mc Thomas Dunk., 236. - Lough., 334. - William Thomas mc Ulick, Lough., 336. COOTE, sir Charles, earl Mountrath, B'moe, 171. Kilt., 44-6. - Jane, countess Mountrath, Athen., 326-7. - B'moe, 168. Dunk., 231. — — Kilt., 45.
— Longf., 179, 181-2.
— Richard, baron of Coloony (lord Colloony), Clare, 95-6, 113. CORK, earl of, see Boyle Richard, 1st earl of Cork - see also Boyle, Richard, 2nd earl of Cork. O CORMAN, Erevan mc Erevan, Longf., 180-2. COROAN, Rickard, Clare, 115. Mc Corra feall, James, Dunm., 292.

Cosgrave, Henry mc William, Dunk., 231.

Mc Costelloe (Costelloe), David mc Walter mc Edmd., Dunk., 234. Edmund mc Davy, Dunk., 234 — Henry mc Edmund, Dunk., 234. — John mc Edmund oge, Dunk., 234 John mc Walter mc Edmund, Dunk., 234. - Moyler mc Dowalto, Dunk., 234. — Thomas mc Dowaltagh, Dunk., 234.

Mc Costo (Mc Costy, Mc Costye), Hubert boy, Dunm., 295. James, Dunm., 291-2. - Moyler, Dunm., 293, 295. - Phillom, Dunm., 291. - Richard boy, Dunm., 293. - Teige, Dunm., 291. CREANE, Andrew, Dunm., 296-7. CREGAN, Daniell, Kilt., 49. CRESSY (Cressey, Cressye, Crestie), sir Robert, B'hinch, 33. - Ross, 25-8. Crow, Edward, Dunm., 286-7, 293, 299, 304. CUFFE, sir James, B'moe, 168. Clare, 107, 111, 117. - Dunm., 290. - -- Longf., 184, 186-8, 190, 193-4. — Ross, 23-4, 39.
— Capt. Thomas, B'moe, 168.
CUIRCKE (Cuirke), Thomas, Clare, 114. CULLEN (Cullin), Thomas, Kilc., 137. O CULLENAGH, John mc Dermot mc Ionack, Dunk., 230. Cunny, Thomas, B'hinch, 18. CURRAGH, Rory, Leit., 206. CURROGH, Thomas, Leit., 207.

D.

O DALLAGHAN (Dellaghane, Dollaghane, O Dallaghane. O Dellaghan, O Dellaghane, O Dollaghane), Hugh, Longf., 179, 191, 193, 195-6, 200. — Hugh oge, Longf., 190.
O DALY (Daley, Daly, O Daley, O Dally, O Dalye), Darby, Athen., 322.
—— Dermott, Kilc., 135, 144.
—— Donogh (Donnogh), Athen., 312-3, 323. - Kilc., 135-6, 147.
- Fardoragh (Ferdoragh), Kilc., 136-7, 147. - James, Athen., 312, 325. - Kilc., 136, 147. Leit., 209. - Tiaq., 272-3, 277. ___ John, Athen., 313. — Kilc., 137. — Longf., 182. - Margerett, Kilc., 136. - Teige, Athen., 323. - Clonmacn., 126-8, 130. — Kilc., 135-6. — Longf., 190, 193 — Tiaq., 273, 276.
Dalton, Walter, Leit., 208-9. DANIELL, Hugh, Kilt., 51. Mc Daniell, see McDonnell. Darcy (Darcey, Darcye, Dorcey, Dorcy, Dorsey, Dorssey), Andrew, B'hinch, 35. Clare, 110. - Dominick, Clare, 98, 101. — James, Athen., 312-3.

— B'hinch, 18-21, 29. — Clare, 93-9, 114.

--- Dunk., 237-8, 253.

--- Kilt., 46, 51.

INDEX OF PERSONS

DARCY, James, Longf., 178, 181-2. — Tiaq., 278. James, alderman, Dunk., 243. — Ross, 39. James oge, Clare, 114. — Moy, 59. — Ross, 24, 26. James reagh, Moy., 77. James alias Owen mc Henry, Moy, 82. Jane, Tiaq., 176. John, Athen., 313. — Ross, 27. Martin (Martine), Tiaq., 176. Mullogh mc Henry, Moy, 82. Owen me Henry alias James, Moy, 82. — Patrick, Clare, 90, 103. — Dunm., 286, 292, 301, 303-4. — Kilt., 52. — Peter, Moy., 65-6, 77-8. Richard, Clare, 97, 101-2. — Moy., 81. DAVOCK (Davoage, Davoge,) Francis, Clare, 86. — Kilt., 48. — Longf., 201. Henry mc Rickard mc Tibbott, Dunk., 230. Richard, Athen., 327. Rickard mc Tibbott mc Rickard, Dunk., 230. — Rickard mc Tibbott mc Rickard, Dunk., 230. Richard, Athen., 327. Rickard mc Tibbott, 323. — Peter, Moy., 65-6, 77-8. Richard, Athen., 327. Rickard mc Tibbott, Dunk., 230. Richard, Athen., 327. Rickard mc Tibbott, Dunk., 230. — Rickard mc Tibbott, Mc Anock, Mc Avock. Dawson, Robert, bishop of Clonfert and Kilmacduagh, Clonmacn., *129. — Dunk., 232. — Dunk., 232. — Longf., 189-90, 192. — Tiaq., 274. Deare, Stephen (Steephen), Athen., 312. — Longf., 189-90, 92. — Dunm., 289. — Ross, 27. Dellaghane, See O Dallaghan. Denny, Arthur, Dunk., 237. Dernor (? a surname), John, Leit., 206. DILLon (Dullon) [], Tiaq., 268. — Col. Carey, B'moe, 168. — Col. Carey, B'moe, 168. — Col. Carey, B'moe, 169. — Kilt., 144. — Kilt., 145. — Leit., 298, 293. Garrett, B'moe, 167. — Mill., 258. — Tiaq., 275. — Geald, (Gerrald), Athen., 325. — B'moe, 167. — Dunm., 286-7, 289, 291-6, 298-9, 301-2, 304- — Kilt., 54. — Tiaq., 275. — Tiad., 175. Dixon, Robert, Kilc., 135. Dolwell, Hen., Kill., 258. Dolon, John oge, Longf., 180-1,
James oge, Clare, 114. Moy, 59. Ross, 24, 26. James reagh, Moy., 77. James rooth, Clare, 100. James alias Owen mc Henry, Moy, 82. Jane, Tiaq., 176. John, Athen., 313. Ross, 27. Martin (Martine), Tiaq., 176. Mullogh mc Henry, Moy, 82. Owen mc Henry alias James, Moy, 82. Patrick, Clare, 90, 103. Dunm., 280, 292, 301, 303-4. Kilt., 52. Peter, Moy., 65-6, 77-8. Richard, Clare, 97, 101-2. Moy., 81. DAVOCK (Davoage, Davoge,) Francis, Clare, 86. Kilt., 48. Longf., 201. Henry mc Rickard mc Tibbott, Dunk., 230. James mc Walter mc Tibbott, Dunk., 230. Richard, Athen., 327. Rickard mc Tibbott mc Rickard, Dunk., 230. ? see also Cavock, Mc Anock, Mc Avock. Dawson, Robert, bishop of Clonfert and Kilmacduagh, Clonmacn., *129. Dunk., 232, 249. Kilt., 140. Kilt., 140. Kilt., 46-7. Longf., 189-90, 192. Tiaq., 274. Deane, Stephen (Steephen), Athen., 312. Lough, 340. Moy., 71. Thomas, Clare, 89-90, 92. Dunm., 289. Ross, 27. Dellaghane, see O Dallaghan. Denny, Arthur, Dunk., 237. Dermott (? a surname), John, Leit., 206. DILLon (Dullon) [], Tiaq., 268. Col. Carey, B'moe, 168. Cloumacn., 126-7, 129-30. Kilc., 136. Kilt., 44-5. Leit., 208, 223. Garrett, B'moe, 167. Milt., 258. Tiaq., 275. Gerald, (Gerrald), Athen., 325. B'moe, 167. Dunm., 286-7, 289, 291-6, 298-9, 301-2, 304. Kilt., 54- Tiaq., 275. Gerald, (Gerrald), Athen., 325. B'moe, 167. Dunm., 286-7, 289, 291-6, 298-9, 301-2, 304. Kilt., 54- Tiaq., 273-5, 279-82. Theobald, Clonmacn., 130. Dixon, Robert, Kilc., 134, 144, 146. Tiaq., 273-5, 279-82. Theobald, Clonmacn., 130. Dixon, Robert, Kilc., 135.
— Moy, 59. — Ross, 24, 26. James reagh, Moy., 77. James rooth, Clare, 100. Jane, Tiaq., 176. John, Athen., 313. — Ross, 27. Martin (Martine), Tiaq., 176. Mullogh mc Henry, Moy, 82. Owen mc Henry alias James, Moy, 82. — Patrick, Clare, 90, 103. — Dunm., 286, 292, 301, 303-4. — Kilt., 52. — Peter, Moy., 65-6, 77-8. — Richard, Clare, 97, 101-2. — Moy., 81. Davock (Davoage, Davoge,) Francis, Clare, 86. — Kilt., 48. — Longf., 201. — Henry mc Rickard mc Tibbott, Dunk., 230. — James mc Walter mc Tibbott, Dunk., 230. — Richard, Athen., 327. — Rickard mc Tibbott mc Rickard, Dunk., 230. — ? see also Cavock, Mc Anock, Mc Avock. Dawson, Robert, bishop of Clonfert and Kilmacduagh, Clonmacn., *129. — Dunk., 232, 249. — Kilt., 46-7. — Longf., 189-90, 192. — Tiaq., 274. Deane, Stephen (Steephen), Athen., 312. — Lough., 340. — Moy., 71. — Thomas, Clare, 89-90, 92. — Dunm., 289. — Ross, 27. Dellaghane, see O Dallaghan. Denny, Arthur, Dunk., 237. Dermott (? a surname), John, Leit., 206. DILLON (Dullon) [], Tiaq., 268. — Col. Carey, B'moe, 168. — Clonmacn., 126-7, 129-30. — Kilt., 44-5. — Leit., 208, 223. — Garrett, B'moe, 167. — Kill., 258. — Tiaq., 275. — Gerald, (Gerrald), Athen., 325. — B'moe, 167. — Dunm., 286-7, 289, 291-6, 298-9, 301-2, 304. — Kilt., 54. — Tiaq., 275. — Richard, Kilc., 134, 144, 146. — Tiaq., 273-8, 279-82. — Thoolad, Clonmacn., 130. Dixon, Robert, Kilc., 135.
James reagh, Moy., 77. James rooth, Clare, 100. James alias Owen mc Henry, Moy, 82. Jane, Tiaq., 176. John, Athen., 313. Ross, 27. Martin (Martine), Tiaq., 176. Mullogh mc Henry, Moy, 82. Owen mc Henry alias James, Moy, 82. Patrick, Clare, 90, 103. Dunm., 286, 292, 301, 303-4. Kilt., 52. Peter, Moy., 65-6, 77-8. Richard, Clare, 97, 101-2. Moy., 81. Davock (Davoage, Davoge,) Francis, Clare, 86. Kilt., 48. Longf., 201. Henry mc Rickard mc Tibbott, Dunk., 230. James mc Walter mc Tibbott, Dunk., 230. Richard, Athen., 327. Rickard mc Tibbott mc Rickard, Dunk., 230. Richard, Athen., 327. Rickard mc Tibbott mc Rickard, Dunk., 230. Passes also Cavock, Mc Anock, Mc Avock. Dawson, Robert, bishop of Clonfert and Kilmacduagh, Clonmacn., *129. Lough., 232, 249. Kilc., 140. Kilc., 146-7. Longf., 189-90, 192. Kilc., 140. Moy., 71. Thomas, Clare, 89-90, 92. Dunm., 289. Ross, 27. Dellaghane, see O Dallaghan. Denny, Arthur, Dunk., 237. Dermott (? a surname), John, Leit., 206. DILLON (Dullon) [], Tiaq., 268. Clonmacn., 126-7, 129-30. Kilc., 136. Kilt., 44-5. Leit., 208, 233. Garrett, B'moe, 167. Kill., 258. Tiaq., 275. Gerald, (Gerrald), Athen., 325. B'moe, 167. Dunm., 286-7, 289, 291-6, 298-9, 301-2, 304. Kill., 54. Kill., 58-9. Kilt., 54. Tiaq., 273-5, 279-82. Theobald, Clonmacn., 130. Dixon, Robert, Kilc., 134, 144, 146. Tholald, Clonmacn., 130. Dixon, Robert, Kilc., 135.
James reagh, Moy., 77. James rooth, Clare, 100. James alias Owen mc Henry, Moy, 82. Jane, Tiaq., 176. John, Athen., 313. Rish, 27. Martin (Martine), Tiaq., 176. Mullogh mc Henry, Moy, 82. Owen mc Henry alias James, Moy, 82. Patrick, Clare, 90, 103. Dunm., 286, 292, 301, 303-4. Kilt., 52. Feter, Moy., 65-6, 77-8. Richard, Clare, 97, 101-2. Moy., 81. Moy., 8
James rooth, Clare, 100. James alias Owen mc Henry, Moy, 82. Jane, Tiaq., 176. John, Athen., 313. — Ross, 27. Martin (Martine), Tiaq., 176. Mullogh mc Henry alias James, Moy, 82. Owen mc Henry alias James, Moy, 82. Patrick, Clare, 90, 103. — Dunm., 286, 292, 301, 303-4. Kilt., 52. Peter, Moy., 65-6, 77-8. Richard, Clare, 97, 107-2. — Moy., 81. Davock (Davoage, Davoge,) Francis, Clare, 86. — Kilt., 48. — Longf., 201. Henry mc Rickard mc Tibbott, Dunk., 230. James mc Walter mc Tibbott, Dunk., 230. Richard, Athen., 327. Rickard mc Tibbott mc Rickard, Dunk., 230. Richard, Athen., 322, 249. Kilc., 140. Kilmacduagh, Clonmacn., *129. — Dunk., 232, 249. — Kilt., 46-7. — Longf., 189-90, 192. — Tiaq., 274. Deane, Stephen (Steephen), Athen., 312. — Lough., 340. — Moy., 71. Thomas, Clare, 89-90, 92. — Dunm., 289. Ross, 27. Dellaghane, see O Dallaghan. Denny, Arthur, Dunk., 237. Dermotr (? a surname), John, Leit., 206. Dillon (Dullon) [], Tiaq., 268. — Col. Carey, B'moe, 168. — Col. Carey, B'moe, 168. — Clonmacn., 126-7, 129-30. Kilc., 136. Kilt., 136. Kilt., 136. Kilt., 258. — Tiaq., 275. Gerald, (Gerrald), Athen., 325. — B'moe, 167. — Dunm., 286-7, 289, 291-6, 298-9, 301-2, 304. Kilt., 54. — Kilt., 54. — Tiaq., 273. Richard, Kilc., 134, 144, 146. — Tiaq., 273-5, 279-82. Theobald, Clonmacn., 130. Dixon, Robert, Kilc., 135.
Martin (Martine), Tiaq., 176. Mullogh mc Henry, Moy, 82. Owen mc Henry alias James, Moy, 82. Patrick, Clare, 90, 103. Dunm., 286, 292, 301, 303-4. Kilt., 52. Peter, Moy., 65-6, 77-8. Richard, Clare, 97, 101-2. Moy., 81. DAVOCK (Davoage, Davoge,) Francis, Clare, 86. Kilt., 48. Longf., 201. Henry mc Rickard mc Tibbott, Dunk., 230. Richard, Athen., 327. Rickard mc Tibbott mc Rickard, Dunk., 230. ? see also Cavock, Mc Anock, Mc Avock. Dawson, Robert, bishop of Clonfert and Kilmacduagh, Clonmacn., *129. ———————————————————————————————————
Martin (Martine), Tiaq., 176. Mullogh mc Henry, Moy, 82. Owen mc Henry alias James, Moy, 82. Patrick, Clare, 90, 103. Dunm., 286, 292, 301, 303-4. Kilt., 52. Peter, Moy., 65-6, 77-8. Richard, Clare, 97, 101-2. Moy., 81. DAVOCK (Davoage, Davoge,) Francis, Clare, 86. Kilt., 48. Longf., 201. Henry mc Rickard mc Tibbott, Dunk., 230. Richard, Athen., 327. Rickard mc Tibbott mc Rickard, Dunk., 230. ? see also Cavock, Mc Anock, Mc Avock. Dawson, Robert, bishop of Clonfert and Kilmacduagh, Clonmacn., *129. ———————————————————————————————————
Martin (Martine), Tiaq., 176. Mullogh mc Henry, Moy, 82. Owen mc Henry alias James, Moy, 82. Patrick, Clare, 90, 103. Dunm., 286, 292, 301, 303-4. Kilt., 52. Peter, Moy., 65-6, 77-8. Richard, Clare, 97, 101-2. Moy., 81. DAVOCK (Davoage, Davoge,) Francis, Clare, 86. Kilt., 48. Longf., 201. Henry mc Rickard mc Tibbott, Dunk., 230. Richard, Athen., 327. Rickard mc Tibbott mc Rickard, Dunk., 230. ? see also Cavock, Mc Anock, Mc Avock. Dawson, Robert, bishop of Clonfert and Kilmacduagh, Clonmacn., *129. ———————————————————————————————————
Martin (Martine), Tiaq., 176. Mullogh mc Henry, Moy, 82. Owen mc Henry alias James, Moy, 82. Patrick, Clare, 90, 103. Dunm., 286, 292, 301, 303-4. Kilt., 52. Peter, Moy., 65-6, 77-8. Richard, Clare, 97, 101-2. Moy., 81. DAVOCK (Davoage, Davoge,) Francis, Clare, 86. Kilt., 48. Longf., 201. Henry mc Rickard mc Tibbott, Dunk., 230. Richard, Athen., 327. Rickard mc Tibbott mc Rickard, Dunk., 230. ? see also Cavock, Mc Anock, Mc Avock. Dawson, Robert, bishop of Clonfert and Kilmacduagh, Clonmacn., *129. ———————————————————————————————————
— Mullogh mc Henry alias James, Moy, 82. — Owen mc Henry alias James, Moy, 82. — Patrick, Clare, 90, 103. — Dunm., 286, 292, 301, 303-4. — Kilt., 52. — Peter, Moy., 65-6, 77-8. — Richard, Clare, 97, 101-2. — Moy., 81. DAVOCK (Davoage, Davoge,) Francis, Clare, 86. — Kilt., 48. — Longf., 201. — Henry mc Rickard mc Tibbott, Dunk., 230. — James mc Walter mc Tibbott, Dunk., 230. — Richard, Athen., 327. — Rickard mc Tibbott mc Rickard, Dunk., 230. — ? see also Cavock, Mc Anock, Mc Avock. Dawson, Robert, bishop of Clonfert and Kilmacduagh, Clonmacn., *129. — Dunk., 232, 249. — Kilc., 140. — Kilt., 46-7. — Longf., 189-90, 192. — Tiaq., 274. DEANE, Stephen (Steephen), Athen., 312. — Lough., 340. — Moy., 71. — Thomas, Clare, 89-90, 92. — Dunm., 289. — Ross, 27. DELLAGHANE, see O Dallaghan. DENNY, Arthur, Dunk., 237. DERMOTT (? a surname), John, Leit., 206. DILLON (Dullon) [], Tiaq., 268. — Col. Carey, B'moe, 168. — Col. Carey, B'moe, 168. — Clonmacn., 126-7, 129-30. — Kilt., 136. — Kilt., 258. — Tiaq., 275. — Gerald, (Gerrald), Athen., 325. — B'moe, 167. — Dunm., 286-7, 289, 291-6, 298-9, 301-2, 304- Kilt., 54. — Tiaq., 273-5, 279-82. — Theobald, Clonmacn., 130. DIXON, Robert, Kilc., 135.
— Owen mc Henry alias James, Moy, 82. — Patrick, Clare, 90, 103. — Dunm., 286, 292, 301, 303-4. — Kilt., 52. — Peter, Moy., 65-6, 77-8. — Richard, Clare, 97, 101-2. — Moy., 81. DAVOCK (Davoage, Davoge,) Francis, Clare, 86. — Kilt., 48. — Longf., 201. — Henry mc Rickard mc Tibbott, Dunk., 230. — James mc Walter mc Tibbott, Dunk., 230. — Richard, Athen., 327. — Rickard mc Tibbott mc Rickard, Dunk., 230. — ? see also Cavock, Mc Anock, Mc Avock. DAWSON, Robert, bishop of Clonfert and Kilmacduagh, Clonmacn., *129. — — Dunk., 232, 249. — Kilt., 140. — Kilt., 46-7. — Longf., 189-90, 192. — Tiaq., 274. DEANE, Stephen (Steephen), Athen., 312. — Moy., 71. — Thomas, Clare, 89-90, 92. — Dunm., 289. — ROSS, 27. DELLAGHANE, see O Dallaghan. DENNY, Arthur, Dunk., 237. DERMOTT (? a surname), John, Leit., 206. DILLON (Dullon) [], Tiaq., 268. — Col. Carey, B'moe, 168. — Kilt., 44-5. — Leit., 208, 223. — Garrett, B'moe, 167. — Kill., 258. — Tiaq., 275. — Gerald, (Gerrald), Athen., 325. — B'moe, 167. — Dunm., 286-7, 289, 291-6, 298-9, 301-2, 304. — Kilt., 54. — Tiaq., 275. — Richard, Kilc., 134, 144, 146. — Tiaq., 273-5, 279-82. — Theobald, Clonmacn., 130. DIXON, Robert, Kilc., 135.
— Patrick, Clare, 90, 103. — Dunm., 286, 292, 301, 303-4. — Kilt., 52. — Peter, Moy., 65-6, 77-8. — Richard, Clare, 97, 101-2. — Moy., 81. Davock (Davoage, Davoge,) Francis, Clare, 86. — Kilt., 48. — Longf., 201. — Henry mc Rickard mc Tibbott, Dunk., 230. — James mc Walter mc Tibbott, Dunk., 230. — Richard, Athen., 327. — Rickard mc Tibbott mc Rickard, Dunk., 230. — ? see also Cavock, Mc Anock, Mc Avock. Dawson, Robert, bishop of Clonfert and Kilmacduagh, Clonmacn., *129. — Dunk., 232, 249. — Kilc., 140. — Kilt., 46-7. — Longf., 189-90, 192. — Tiaq., 274. DEANE, Stephen (Steephen), Athen., 312. — Lough., 340. — Moy., 71. — Thomas, Clare, 89-90, 92. — Dunm., 289. — Ross, 27. Dellaghane, see O Dallaghan. Denny, Arthur, Dunk., 237. Dermort (? a surname), John, Leit., 206. DILLON (Dullon) [], Tiaq., 268. — Col. Carey, B'moe, 168. — Col. Carey, B'moe, 168. — Clonmacn., 126-7, 129-30. — Kilt., 136. — Kilt., 44-5. — Leit., 208, 223. — Garrett, B'moe, 167. — Kill., 258. — Tiaq., 275. — Gerald, (Gerrald), Athen., 325. — B'moe, 167. — Dunm., 286-7, 289, 291-6, 298-9, 301-2, 304. — Kilc., 141. — Kill., 258-9. — Kilt., 54. — Tiaq., 273-5, 279-82. — Theobald, Clonmacn., 130. DIXON, Robert, Kilc., 134, 144, 146. — Tiaq., 273-5, 279-82. — Theobald, Clonmacn., 130.
— Dunm., 286, 292, 301, 303-4. — Kilt., 52. — Peter, Moy., 65-6, 77-8. — Richard, Clare, 97, 101-2. — Moy., 81. DAVOCK (Davoage, Davoge,) Francis, Clare, 86. — Kilt., 48. — Longf., 201. — Henry mc Rickard mc Tibbott, Dunk., 230. James mc Walter mc Tibbott, Dunk., 230. — Richard, Athen., 327. — Rickard mc Tibbott mc Rickard, Dunk., 230. — ? see also Cavock, Mc Anock, Mc Avock. DAWSON, Robert, bishop of Clonfert and Kilmacduagh, Clonmacn., *129. — Dunk., 232, 249. — Kilc., 140. — Kilt., 46-7. — Longf., 189-90, 192. — Tiaq., 274. DEANE, Stephen (Steephen), Athen., 312. — Lough., 340. — Moy., 71. — Thomas, Clare, 89-90, 92. — Dunm., 289. — Ross, 27. DELLAGHANE, see O Dallaghan. DENNY, Arthur, Dunk., 237. DERMOTT (? a surname), John, Leit., 206. DILLON (Dullon) [], Tiaq., 268. — Col. Carey, B'moe, 168. — Clonmacn., 126-7, 129-30. — Kilc., 136. — Kilt., 44-5. — Leit., 208, 223. — Garrett, B'moe, 167. — Kill., 258. — Tiaq., 275. — Gerald, (Gerrald), Athen., 325. — B'moe, 167. — Dunm., 286-7, 289, 291-6, 298-9, 301-2, 304. — Kilc., 141. — Kill., 258-9. — Kilt., 54. — Tiaq., 273-5, 279-82. — Theobald, Clonmacn., 130. DIXON, Robert, Kilc., 135.
— Kilt., 52. — Peter, Moy., 65-6, 77-8. — Richard, Clare, 97, 101-2. — Moy., 81. DAVOCK (Davoage, Davoge,) Francis, Clare, 86. — Kilt., 48. — Longf., 201. — Henry mc Rickard mc Tibbott, Dunk., 230. — James mc Walter mc Tibbott, Dunk., 230. — Richard, Athen., 327. — Rickard mc Tibbott mc Rickard, Dunk., 230. — ? see also Cavock, Mc Anock, Mc Avock. DAWSON, Robert, bishop of Clonfert and Kilmacduagh, Clonmacn., *129. — — Dunk., 232, 249. — Kilc., 140. — — Kilt., 46-7. — — Longf., 189-90, 192. — — Tiaq., 274. DEANE, Stephen (Steephen), Athen., 312. — Lough., 340. — Moy., 71. — Thomas, Clare, 89-90, 92. — Dunm., 289. — Ross, 27. DELLAGHANE, see O Dallaghan. DENNY, Arthur, Dunk., 237. DERMOTT (? a surname), John, Leit., 206. DILLON (Dullon) [], Tiaq., 268. — Col. Carey, B'moe, 168. — Clonmacn., 126-7, 129-30. — Kilc., 136. — Kilt., 44-5. — Leit., 208, 223. — Garrett, B'moe, 167. — Kill., 258. — Tiaq., 275. — Gerald, (Gerrald), Athen., 325. — B'moe, 167. — Dunm., 286-7, 289, 291-6, 298-9, 301-2, 304. — Kilc., 141. — Kill., 258-9. — Kilt., 54. — Tiaq., 273-5, 279-82. — Theobald, Clonmacn., 130. DIXON, Robert, Kilc., 135.
Peter, Moy., 05-0, 77-8.
— Moy., 81. DAVOCK (DAVOAGE, DAVOGE,) Francis, Clare, 86. — Kilt., 48. — Longf., 201. — Henry mc Rickard mc Tibbott, Dunk., 230. — James mc Walter mc Tibbott, Dunk., 230. — Richard, Athen., 327. — Rickard mc Tibbott mc Rickard, Dunk., 230. — ? see also Cavock, Mc Anock, Mc Avock. DAWSON, Robert, bishop of Clonfert and Kilmacduagh, Clonmacn., *129. — Dunk., 232, 249. — Kilc., 140. — Kilt., 46-7. — Longf., 189-90, 192. — Tiaq., 274. DEANE, Stephen (Steephen), Athen., 312. — Lough., 340. — Moy., 71. — Thomas, Clare, 89-90, 92. — Dunm., 289. — Ross, 27. DELLAGHANE, see O Dallaghan. DENNY, Arthur, Dunk., 237. DERMOTT (? a surname), John, Leit., 206. DILLON (Dullon) [], Tiaq., 268. — Col. Carey, B'moe, 168. — Clonmacn., 126-7, 129-30. — Kilc., 136. — Kilt., 44-5. — Leit., 208, 223. Garrett, B'moe, 167. — Kill., 258. — Tiaq., 275. — Gerald, (Gerrald), Athen., 325. — B'moe, 167. — Dunm., 286-7, 289, 291-6, 298-9, 301-2, 304. — Kilc., 141. — Kill., 258-9. — Kilt., 54. — Tiaq., 273-5, 279-82. — Theobald, Clonmacn., 130. DIXON, Robert, Kilc., 135.
DAVOCK (Davoage, Davoge,) Francis, Clare, 86. — Kilt., 48. — Longf., 201. — Henry mc Rickard mc Tibbott, Dunk., 230. — James mc Walter mc Tibbott, Dunk., 230. — Richard, Athen., 327. — Rickard mc Tibbott mc Rickard, Dunk., 230. — ? see also Cavock, Mc Anock, Mc Avock. Dawson, Robert, bishop of Clonfert and Kilmacduagh, Clonmacn., *129. — Dunk., 232, 249. — Kilc., 140. — Kilt., 46-7. — Longf., 189-90, 192. — Tiaq., 274. DEANE, Stephen (Steephen), Athen., 312. — Lough., 340. — Moy., 71. — Thomas, Clare, 89-90, 92. — Dunm., 289. — Ross, 27. DELAGHANE, see O Dallaghan. DENNY, Arthur, Dunk., 237. DERMOTT (? a surname), John, Leit., 206. DILLON (Dullon) [], Tiaq., 268. — Col. Carey, B'moe, 168. — Col. Carey, B'moe, 168. — Clonmacn., 126-7, 129-30. — Kilt., 136. — Kilt., 144-5. — Leit., 208, 223. — Garrett, B'moe, 167. — Kill., 258. — Tiaq., 275. — Gerald, (Gerrald), Athen., 325. — B'moe, 167. — Dunm., 286-7, 289, 291-6, 298-9, 301-2, 304. — Kilc., 141. — Kill., 258-9. — Kilt., 54. — Tiaq., 273-5, 279-82. — Theobald, Clonmacn., 130. DIXON, Robert, Kilc., 135.
— Kilt., 48. — Longf., 201. — Henry mc Rickard mc Tibbott, Dunk., 230. — James mc Walter mc Tibbott, Dunk., 230. — Richard, Athen., 327. — Rickard mc Tibbott mc Rickard, Dunk., 230. — ? see also Cavock, Mc Anock, Mc Avock. Dawson, Robert, bishop of Clonfert and Kilmacduagh, Clonmacn., *129. — Dunk., 232, 249. — Kilc., 140. — Kilt., 46-7. — Longf., 189-90, 192. — Tiaq., 274. DEANE, Stephen (Steephen), Athen., 312. — Lough., 340. — Moy., 71. — Thomas, Clare, 89-90, 92. — Dunm., 289. — Ross, 27. DELLAGHANE, see O Dallaghan. DENNY, Arthur, Dunk., 237. DERMOTT (? a surname), John, Leit., 206. DILLON (Dullon) [], Tiaq., 268. — Col. Carey, B'moe, 168. — Col. Carey, B'moe, 168. — Col. Carey, B'moe, 168. — Kilt., 44-5. — Leit., 208, 223. — Garrett, B'moe, 167. — Kill., 258. — Tiaq., 275. — Gerald, (Gerrald), Athen., 325. — B'moe, 167. — Wilc., 141. — Kill., 258-9. — Kilc., 141. — Kill., 258-9. — Kilt., 54- — Tiaq., 273-5, 279-82. — Theobald, Clonmacn., 130. DIXON, Robert, Kilc., 135.
Henry me Rickard me Tibbott, Dunk., 230.
Henry me Rickard me Tibbott, Dunk., 230.
— James mc Walter mc Tibbott, Dunk., 230. — Richard, Athen., 327. — Rickard mc Tibbott mc Rickard, Dunk., 230. — ? see also Cavock, Mc Anock, Mc Avock. Dawson, Robert, bishop of Clonfert and Kilmacduagh, Clonmacn., *129. — — Dunk., 232, 249. — — Kilc., 140. — — Kilt., 46-7. — — Longf., 189-90, 192. — — Tiaq., 274. DEANE, Stephen (Steephen), Athen., 312. — Lough., 340. — Moy., 71. — Thomas, Clare, 89-90, 92. — — Dunm., 289. — Ross, 27. DELLAGHANE, see O Dallaghan. DENNY, Arthur, Dunk., 237. DERMOTT (? a surname), John, Leit., 206. DILLON (Dullon) [], Tiaq., 268. — Col. Carey, B'moe, 168. — Col. Carey, B'moe, 168. — Col. Carey, B'moe, 168. — Kilt., 136. — Kilt., 44-5. — Leit., 208, 223. — Garrett, B'moe, 167. — Kill., 258. — Tiaq., 275. — Gerald, (Gerrald), Athen., 325. — B'moe, 167. — Dunm., 286-7, 289, 291-6, 298-9, 301-2, 304. — Kilc., 141. — Kill., 258-9. — Kilt., 54. — Tiaq., 273-5, 279-82. — Theobald, Clonmacn., 130. DIXON, Robert, Kilc., 135.
? see also Cavock, Mc Anock, Mc Avock. Dawson, Robert, bishop of Clonfert and Kilmacduagh, Clonmacn., *129. ———————————————————————————————————
Dawson, Robert, bishop of Clonfert and Kilmacduagh, Clonmacn., *129. ———————————————————————————————————
Kilmacduagh, Clonmacn., *129. — — Dunk., 232, 249. — Kilc., 140. — Kilc., 140. — Longf., 189-90, 192. — Tiaq., 274. Deane, Stephen (Steephen), Athen., 312. — Lough., 340. — Moy., 71. — Thomas, Clare, 89-90, 92. — Dunm., 289. — Ross, 27. Dellaghane, see O Dallaghan. Denny, Arthur, Dunk., 237. Dermott (? a surname), John, Leit., 206. Dillon (Dullon) [], Tiaq., 268. — Col. Carey, B'moe, 168. — Clonmacn., 126-7, 129-30. — Kilc., 136. — Kilt., 44-5. — Leit., 208, 223. — Garrett, B'moe, 167. — Kill., 258. — Tiaq., 275. — Gerald, (Gerrald), Athen., 325. — B'moe, 167. — Dunm., 286-7, 289, 291-6, 298-9, 301-2, 304. — Kill., 141. — Kill., 154. — Tiaq., 273. — Richard, Kilc., 134, 144, 146. — Tiaq., 273-5, 279-82. — Theobald, Clonmacn., 130. Dixon, Robert, Kilc., 135.
— — Dunk., 232, 249. — Kilc., 140. — Kilt., 46-7. — Longf., 189-90, 192. — Tiaq., 274. Deane, Stephen (Steephen), Athen., 312. — Moy., 71. — Thomas, Clare, 89-90, 92. — Dunm., 289. — Ross, 27. Dellaghane, see O Dallaghan. Denny, Arthur, Dunk., 237. Dermott (? a surname), John, Leit., 206. Dillon (Dullon) [], Tiaq., 268. — Col. Carey, B'moe, 168. — Clonmacn., 126-7, 129-30. — Kilc., 136. — Kilt., 44-5. — Leit., 208, 223. Garrett, B'moe, 167. — Kill., 258. — Tiaq., 275. — Gerald, (Gerrald), Athen., 325. — B'moe, 167. — Dunm., 286-7, 289, 291-6, 298-9, 301-2, 304. — Kilc., 141. — Kill., 258-9. — Kilt., 54. — Tiaq., 273. — Richard, Kilc., 134, 144, 146. — Tiaq., 273-5, 279-82. — Theobald, Clonmacn., 130. Dixon, Robert, Kilc., 135.
— Moy., 71. — Thomas, Clare, 89-90, 92. — Dunm., 289. — Ross, 27. Dellaghane, see O Dallaghan. Denny, Arthur, Dunk., 237. Dermott (? a surname), John, Leit., 206. Dillon (Dullon) [], Tiaq., 268. — Col. Carey, B'moe, 168. — Clonmacn., 126-7, 129-30. — Kilc., 136. — Kilt., 44-5. — Leit., 208, 223. — Garrett, B'moe, 167. — Kill., 258. — Tiaq., 275. — Gerald, (Gerrald), Athen., 325. — B'moe, 167. — Dunm., 286-7, 289, 291-6, 298-9, 301-2, 304. — Kilc., 141. — Kill., 258-9. — Kilt., 54. — Tiaq., 273. — Richard, Kilc., 134, 144, 146. — Tiaq., 273-5, 279-82. — Theobald, Clonmacn., 130. Dixon, Robert, Kilc., 135.
— Moy., 71. — Thomas, Clare, 89-90, 92. — Dunm., 289. — Ross, 27. Dellaghane, see O Dallaghan. Denny, Arthur, Dunk., 237. Dermott (? a surname), John, Leit., 206. Dillon (Dullon) [], Tiaq., 268. — Col. Carey, B'moe, 168. — Clonmacn., 126-7, 129-30. — Kilc., 136. — Kilt., 44-5. — Leit., 208, 223. — Garrett, B'moe, 167. — Kill., 258. — Tiaq., 275. — Gerald, (Gerrald), Athen., 325. — B'moe, 167. — Dunm., 286-7, 289, 291-6, 298-9, 301-2, 304. — Kilc., 141. — Kill., 258-9. — Kilt., 54. — Tiaq., 273. — Richard, Kilc., 134, 144, 146. — Tiaq., 273-5, 279-82. — Theobald, Clonmacn., 130. Dixon, Robert, Kilc., 135.
— Moy., 71. — Thomas, Clare, 89-90, 92. — Dunm., 289. — Ross, 27. Dellaghane, see O Dallaghan. Denny, Arthur, Dunk., 237. Dermott (? a surname), John, Leit., 206. Dillon (Dullon) [], Tiaq., 268. — Col. Carey, B'moe, 168. — Clonmacn., 126-7, 129-30. — Kilc., 136. — Kilt., 44-5. — Leit., 208, 223. — Garrett, B'moe, 167. — Kill., 258. — Tiaq., 275. — Gerald, (Gerrald), Athen., 325. — B'moe, 167. — Dunm., 286-7, 289, 291-6, 298-9, 301-2, 304. — Kilc., 141. — Kill., 258-9. — Kilt., 54. — Tiaq., 273. — Richard, Kilc., 134, 144, 146. — Tiaq., 273-5, 279-82. — Theobald, Clonmacn., 130. Dixon, Robert, Kilc., 135.
— Moy., 71. — Thomas, Clare, 89-90, 92. — Dunm., 289. — Ross, 27. Dellaghane, see O Dallaghan. Denny, Arthur, Dunk., 237. Dermott (? a surname), John, Leit., 206. Dillon (Dullon) [], Tiaq., 268. — Col. Carey, B'moe, 168. — Clonmacn., 126-7, 129-30. — Kilc., 136. — Kilt., 44-5. — Leit., 208, 223. — Garrett, B'moe, 167. — Kill., 258. — Tiaq., 275. — Gerald, (Gerrald), Athen., 325. — B'moe, 167. — Dunm., 286-7, 289, 291-6, 298-9, 301-2, 304. — Kill., 54. — Kill., 54. — Tiaq., 273. — Richard, Kilc., 134, 144, 146. — Tiaq., 273-5, 279-82. — Theobald, Clonmacn., 130. Dixon, Robert, Kilc., 135.
— Moy., 71. — Thomas, Clare, 89-90, 92. — Dunm., 289. — Ross, 27. Dellaghane, see O Dallaghan. Denny, Arthur, Dunk., 237. Dermott (? a surname), John, Leit., 206. Dillon (Dullon) [], Tiaq., 268. — Col. Carey, B'moe, 168. — Clonmacn., 126-7, 129-30. — Kilc., 136. — Kilt., 44-5. — Leit., 208, 223. — Garrett, B'moe, 167. — Kill., 258. — Tiaq., 275. — Gerald, (Gerrald), Athen., 325. — B'moe, 167. — Dunm., 286-7, 289, 291-6, 298-9, 301-2, 304. — Kilc., 141. — Kill., 258-9. — Kilt., 54. — Tiaq., 273. — Richard, Kilc., 134, 144, 146. — Tiaq., 273-5, 279-82. — Theobald, Clonmacn., 130. Dixon, Robert, Kilc., 135.
— Moy., 71. — Thomas, Clare, 89-90, 92. — Dunm., 289. — Ross, 27. Dellaghane, see O Dallaghan. Denny, Arthur, Dunk., 237. Dermott (? a surname), John, Leit., 206. Dillon (Dullon) [], Tiaq., 268. — Col. Carey, B'moe, 168. — Clonmacn., 126-7, 129-30. — Kilc., 136. — Kilt., 44-5. — Leit., 208, 223. — Garrett, B'moe, 167. — Kill., 258. — Tiaq., 275. — Gerald, (Gerrald), Athen., 325. — B'moe, 167. — Dunm., 286-7, 289, 291-6, 298-9, 301-2, 304. — Kill., 54. — Kill., 54. — Tiaq., 273. — Richard, Kilc., 134, 144, 146. — Tiaq., 273-5, 279-82. — Theobald, Clonmacn., 130. Dixon, Robert, Kilc., 135.
— Thomas, Clare, 89-90, 92. — Dunm., 289. — Ross, 27. Dellaghane, see O Dallaghan. Denny, Arthur, Dunk., 237. Dermott (? a surname), John, Leit., 206. Dillon (Dullon) [], Tiaq., 268. — Col. Carey, B'moe, 168. — Clonmaen., 126-7, 129-30. — Kilc., 136. — Kilt., 44-5. — Leit., 208, 223. — Garrett, B'moe, 167. — Kill., 258. — Tiaq., 275. — Gerald, (Gerrald), Athen., 325. — B'moe, 167. — Dunm., 286-7, 289, 291-6, 298-9, 301-2, 304. — Kilc., 141. — Kill., 258-9. — Kilt., 54. — Tiaq., 273. — Richard, Kilc., 134, 144, 146. — Tiaq., 273-5, 279-82. — Theobald, Clonmaen., 130. Dixon, Robert, Kilc., 135.
— Dunm., 289. — Ross, 27. Dellaghane, see O Dallaghan. Denny, Arthur, Dunk., 237. Dermott (? a surname), John, Leit., 206. Dillon (Dullon) [], Tiaq., 268. — Col. Carey, B'moe, 168. — Clonmacn., 126-7, 129-30. — Kilc., 136. — Kilt., 44-5. — Leit., 208, 223. Garrett, B'moe, 167. — Kill., 258. — Tiaq., 275. — Gerald, (Gerrald), Athen., 325. — B'moe, 167. — Dunm., 286-7, 289, 291-6, 298-9, 301-2, 304. — Kilc., 141. — Kill., 258-9. — Kilt., 54. — Tiaq., 273. — Richard, Kilc., 134, 144, 146. — Tiaq., 273-5, 279-82. — Theobald, Clonmacn., 130. Dixon, Robert, Kilc., 135.
Deliaghane, see O Dallaghan. Denny, Arthur, Dunk., 237. Dermott (? a surname), John, Leit., 206. Dillon (Dullon) [], Tiaq., 268. — Col. Carey, B'moe, 168. — Clonmacn., 126-7, 129-30. — Kilc., 136. — Kilt., 44-5. — Leit., 208, 223. — Garrett, B'moe, 167. — Kill., 258. — Tiaq., 275. — Gerald, (Gerrald), Athen., 325. — B'moe, 167. — Dunm., 286-7, 289, 291-6, 298-9, 301-2, 304. — Kilc., 141. — Kill., 258-9. — Kilt., 54. — Tiaq., 273. — Richard, Kilc., 134, 144, 146. — Tiaq., 273-5, 279-82. — Theobald, Clonmacn., 130. Dixon, Robert, Kilc., 135.
Deliaghane, see O Dallaghan. Denny, Arthur, Dunk., 237. Dermott (? a surname), John, Leit., 206. Dillon (Dullon) [], Tiaq., 268. — Col. Carey, B'moe, 168. — Clonmacn., 126-7, 129-30. — Kilc., 136. — Kilt., 44-5. — Leit., 208, 223. — Garrett, B'moe, 167. — Kill., 258. — Tiaq., 275. — Gerald, (Gerrald), Athen., 325. — B'moe, 167. — Dunm., 286-7, 289, 291-6, 298-9, 301-2, 304. — Kilc., 141. — Kill., 258-9. — Kilt., 54. — Tiaq., 273. — Richard, Kilc., 134, 144, 146. — Tiaq., 273-5, 279-82. — Theobald, Clonmacn., 130. Dixon, Robert, Kilc., 135.
Denny, Arthur, Dunk., 237. Dermott (? a surname), John, Leit., 206. DILLON (Dullon) [], Tiaq., 268. — Col. Carey, B'moe, 168. — Clonmacn., 126-7, 129-30. — Kilc., 136. — Kilt., 44-5. — Leit., 208, 223. — Garrett, B'moe, 167. — Kill., 258. — Tiaq., 275. — Gerald, (Gerrald), Athen., 325. — B'moe, 167. — Dunm., 286-7, 289, 291-6, 298-9, 301-2, 304. — Kilc., 141. — Kill., 258-9. — Kilt., 54. — Tiaq., 273. — Richard, Kilc., 134, 144, 146. — Tiaq., 273-5, 279-82. — Theobald, Clonmacn., 130. DIXON, Robert, Kilc., 135.
DILLON (Dullon) [], Tiaq., 268. — Col. Carey, B'moe, 168. — Clonmacn., 126-7, 129-30. — Kilc., 136. — Kilt., 44-5. — Leit., 208, 223. — Garrett, B'moe, 167. — Kill., 258. — Tiaq., 275. — Gerald, (Gerrald), Athen., 325. — B'moe, 167. — Dunm., 286-7, 289, 291-6, 298-9, 301-2, 304. — Kilc., 141. — Kill., 258-9. — Kilt., 54. — Tiaq., 273. — Richard, Kilc., 134, 144, 146. — Tiaq., 273-5, 279-82. — Theobald, Clonmacn., 130. DIXON, Robert, Kilc., 135.
— Col. Carey, 5 Hoe, 108. — Clonmacn., 126-7, 129-30. — Kilc., 136. — Kilt., 44-5. — Leit., 208, 223. — Garrett, B'moe, 167. — Kill., 258. — Tiaq., 275. — Gerald, (Gerrald), Athen., 325. — B'moe, 167. — Dunm., 286-7, 289, 291-6, 298-9, 301-2, 304. — Kilc., 141. — Kill., 258-9. — Kilt., 54. — Tiaq., 273. — Richard, Kilc., 134, 144, 146. — Tiaq., 273-5, 279-82. — Theobald, Clonmacn., 130. DIXON, Robert, Kilc., 135.
— Kilc., 130. — Kilt., 44-5. — Leit., 208, 223. — Garrett, B'moe, 167. — Kill., 258. — Tiaq., 275. — Gerald, (Gerrald), Athen., 325. — B'moe, 167. — Dunm., 286-7, 289, 291-6, 298-9, 301-2, 304. — Kilc., 141. — Kill., 258-9. — Kilt., 54. — Tiaq., 273. — Richard, Kilc., 134, 144, 146. — Tiaq., 273-5, 279-82. — Theobald, Clonmacn., 130. DIXON, Robert, Kilc., 135.
— Kilc., 130. — Kilt., 44-5. — Leit., 208, 223. — Garrett, B'moe, 167. — Kill., 258. — Tiaq., 275. — Gerald, (Gerrald), Athen., 325. — B'moe, 167. — Dunm., 286-7, 289, 291-6, 298-9, 301-2, 304. — Kilc., 141. — Kill., 258-9. — Kilt., 54. — Tiaq., 273. — Richard, Kilc., 134, 144, 146. — Tiaq., 273-5, 279-82. — Theobald, Clonmacn., 130. DIXON, Robert, Kilc., 135.
— Kilt., 44-5. — Leit., 208, 223. — Garrett, B'moe, 167. — Kill., 258. — Tiaq., 275. — Gerald, (Gerrald), Athen., 325. — B'moe, 167. — Dunm., 286-7, 289, 291-6, 298-9, 301-2, 304. — Kilc., 141. — Kill., 258-9. — Kilt., 54. — Tiaq., 273. — Richard, Kilc., 134, 144, 146. — Tiaq., 273-5, 279-82. — Theobald, Clonmacn., 130. DIXON, Robert, Kilc., 135.
— Kill., 250. — Tiaq., 275. — Gerald, (Gerrald), Athen., 325. — B'moe, 167. — Dunm., 286-7, 289, 291-6, 298-9, 301-2, 304. — Kilc., 141. — Kill., 258-9. — Kilt., 54. — Tiaq., 273. — Richard, Kilc., 134, 144, 146. — Tiaq., 273-5, 279-82. — Theobald, Clonmacn., 130. DIXON, Robert, Kilc., 135.
— Kill., 250. — Tiaq., 275. — Gerald, (Gerrald), Athen., 325. — B'moe, 167. — Dunm., 286-7, 289, 291-6, 298-9, 301-2, 304. — Kilc., 141. — Kill., 258-9. — Kilt., 54. — Tiaq., 273. — Richard, Kilc., 134, 144, 146. — Tiaq., 273-5, 279-82. — Theobald, Clonmacn., 130. DIXON, Robert, Kilc., 135.
— Kill., 250. — Tiaq., 275. — Gerald, (Gerrald), Athen., 325. — B'moe, 167. — Dunm., 286-7, 289, 291-6, 298-9, 301-2, 304. — Kilc., 141. — Kill., 258-9. — Kilt., 54. — Tiaq., 273. — Richard, Kilc., 134, 144, 146. — Tiaq., 273-5, 279-82. — Theobald, Clonmacn., 130. DIXON, Robert, Kilc., 135.
Gerald, (Gerrald), Athen., 325. B'moe, 167. Dunm., 286-7, 289, 291-6, 298-9, 301-2, 304. Kilc., 141. Kill., 258-9. Kilt., 54. Tiaq., 273. Richard, Kilc., 134, 144, 146. Tiaq., 273-5, 279-82. Theobald, Clonmacn., 130. DIXON, Robert, Kilc., 135.
Gerald, (Gerrald), Athen., 325. B'moe, 167. Dunm., 286-7, 289, 291-6, 298-9, 301-2, 304. Kilc., 141. Kill., 258-9. Kilt., 54. Tiaq., 273. Richard, Kilc., 134, 144, 146. Tiaq., 273-5, 279-82. Theobald, Clonmacn., 130. DIXON, Robert, Kilc., 135.
— Dunm., 286-7, 289, 291-6, 298-9, 301-2, 304. — Kilc., 141. — Kill., 258-9. — Kilt., 54. — Tiaq., 273. — Richard, Kilc., 134, 144, 146. — Tiaq., 273-5, 279-82. — Theobald, Clonmacn., 130. DIXON, Robert, Kilc., 135.
301-2, 304. — Kilc., 141. — Kill., 258-9. — Kilt., 54. — Tiaq., 273. — Richard, Kilc., 134, 144, 146. — Tiaq., 273-5, 279-82. — Theobald, Clonmacn., 130. DIXON, Robert, Kilc., 135.
— Kilc., 141. — Kill., 258-9. — Kilt., 54. — Tiaq., 273. — Richard, Kilc., 134, 144, 146. — Tiaq., 273-5, 279-82. — Theobald, Clonmacn., 130. DIXON, Robert, Kilc., 135.
— Kill., 258-9. — Kilt., 54. — Tiaq., 273. — Richard, Kilc., 134, 144, 146. — Tiaq., 273-5, 279-82. — Theobald, Clonmacn., 130. DIXON, Robert, Kilc., 135.
— Kilt., 54. — Tiaq., 273. — Richard, Kilc., 134, 144, 146. — Tiaq., 273-5, 279-82. — Theobald, Clonmacn., 130. DIXON, Robert, Kilc., 135.
— Tiaq., 273. — Richard, Kilc., 134, 144, 146. — Tiaq., 273-5, 279-82. — Theobald, Clonmacn., 130. DIXON, Robert, Kilc., 135.
— Richard, Kilc., 134, 144, 146. — Tiaq., 273-5, 279-82. — Theobald, Clonmacn., 130. DIXON, Robert, Kilc., 135.
— Tiaq., 273-5, 279-82. — Theobald, Clonmacn., 130. DIXON, Robert, Kilc., 135.
— Theobald, Clonmacn., 130. DIXON, Robert, Kilc., 135.
DIXON, Robert, Kilc., 135.
Dolan (Dollan, O Doellan, O Dolean, O
DULAN IDUIGII, O DUCHAII, O DUCAII, O
Dolenn), John oge Longf, 180-1
183. 189.
— John, Clonmacn., 122.
— John, Clonmacn., 122. — Malrowny (Mallrowney), Clonmacn., 127.
Dollaghane, see O Dallaghan.

Mc

INDEX OF
DOLPHIN (Dolphine, mc Dolphin), Edmd. fitz
James, Athen., 313. —— Edmd. mc James mc Redmd., Lough.,
336. — Redmund, Kilc., 135.
— Redmund fitz Patrick fitz Redmund,
Lough., 336. Redmund oge fitz Edmund, Lough., 336. (Rolphin in text, but probably =
Dolphin). Redmund oge mc Redmund.
Lough, 335-6. — William, Leit., 213. — William oge, Athen., 313.
William roe mc Redmd. mc Redmd., Lough., 336.
O Donehe, Thomas, Moy., 80. O Donilta, Hugh mc Rickard, Lough, 340.
Donnalay (Donnallay), see Donnelay.
O Donne (Doone, O Donnee, O Doone, O Doune, O Downe), Connor, B'hinch, 34.
O Downe), Connor, B'hinch, 34. — Connor oge, B'hinch, 16-7, 36.
— Donnogh, B'hinch, 35. — James, B'hinch, 34-5.
Donnelay, see O Donolly.
DONNELL (Donnel), John, Longf., 187, 196-7. Mc DONNELL (McDaniell, mc Donnoll), Owen,
Moy., 70-1.
O DONNELLAN (Donnallan, Donnellan, Donnellane,
Donllean, Donolane, O Donnellan), Mr. Justice, Kill., 262-3.
— Edmund, Clonmacu., 124, 126,
— Euellin, Tiaq., 273.
— James, Kill., 261-3. — John, Athen., 316.
— Clonmacn., 122-4, 126-7, 132.
Kilc., 140.
— Leit., 206, 209-10. — Longf., 179-81, 188-9, 192, 194, 196,
108-200
— Lough., 335. — Laughlin (Lawghlin, Loughlin), Athen.,
316. ————————————————————————————————————
—— — Clonmacn., 122-4, 126. —— Kilc., 143.
— Leit., 213-4, 220-1.
— Longf., 184, 187, 195, 203. — Lough., 335, 340, 342.
Miaghin, Longi., 187.
— Mlaghlin mc John, Longf., 185. Donnellay, see O Donolly.
Mc Donogh (McDonnogh), Bryan, Moy., 71.
— Daniell mc Rory, Moy., 65.
— Edmund mc Rory, Moy., 65. — Feogh, Moy., 71.
Feogh mc Rory, Moy., 65.
— Hugh boy mc Redmond, Moy., 68.
— Hugh oge mc Rory, Moy., 70. — John, Moy., 66, 69.
— John, Moy., 66, 69. — John oge mc Edmd., Moy., 71.
— Moyler, Moy., 68.
Moyler, Moy., 68. Murragh, Moy., 71. Murragh mc Rory, Moy., 65.
Owen mc Connor, Moy., 68.
Owen mc Rory, Moy., 70 Rory oge mc Owen, Moy., 65.
— Thom, Ross, 40.
O Donolly (Donnalay, Donnalay, Donnelay, Donnelay, O Donoloy), Edmd., Clare,
—— Evan, Clonmacn., 132.
John, Clonmacn., 132.
- Laughlin (Lawghlin) Clonmach 132
— Thomas, Clare, 115. O Doogane (Doogan), Denniss, Kilc., 134.
—— Teige, Kiic., 134.
Doone, see O Donne (under letter D.)

```
DORCEY (Dorcy, Dorsey), see Darcy.
O DOVELLY, Donnell mc Hugh mc David, Lough.,
   Rickard me Hugh mc[], Lough., 342.
DRANCANON (? recte O Concanon), Murtagh,
            Clare, 86.
DRURY, John, see Dury, John.
O DUAN, Connor oge, B'hinch, 30.
DUBLIN COLLEGE, B'hinch, 14, 29.
    Ross, 23-7, 39, 41.
DULCHANTY, Roger, Clare, 110-11.
               · Kilc., 145.
    DULLON, see Dillon.
    [Dunmore par], parsons and vicars, Dunm., 294.
O DURMUDDA, Richard mc Henry mc Hugh boy,
            Ross, 41.
   Dury (? recte Drury), John, Leit., 208-9.
Dwiggin, Roger, Kilt., 51.
                           E.
   EGAN (Eagan, Eagon), Carbury, Clonmacn., 128.
    - Edmund, Clonmacn., 128, 130.
    — Edmd., Tiaq., 279.
— Flan and Fran., B'moe, 167.
    ___ James, B'moe, 166-7.
    - John, Clonmacn., 128.
               - Longf., 202.
    - Teige, Kilc., 143.
    — Una (Unna), Leit., 206.
    ____ Longf., 178-9.
       - see also McEgan, Gegan, and McKegan.
Mc Egan (Mc Eggan), Cormurk, Clare, 96.
    Donogh, Clare, 96.

Teige, Tiaq., 279.
    - William, Tiaq., 283.
    - see also Egan, Gegan, mc Kegan and
            Mc Rogan.
    EATON, John, Lough., 338-9.
    ELPHIN, bishop of, for 1636 or 1641 references see King, Edward and Tilson, Henry.
              - for 1665 references, see Parker,
    John.
Eyres, Edward, Longf., 187.
       - John, Clonmacn., 122, 127.
                Kilc., 135, 138, 145-6.
                Leit., 213.
              - Longf., 179, 187-8, 191-8, 203.
        - ___ Lough., 336-7.
       — Moy, 69-70, 80-1.
                           F.
O FAHY (Fagh, Faghy, Fah, Fahy, Mc Fahy, O Fah, O Fagh), [ ], Lough., 342.
    — Connor mc Rory mc Mortagh, Lough, 340.
— Connor mc Shaen (Shaene), Lough.,
    — Dermod oge, Dunk., 250.
— Donnogh mc Gilloduffe, Lough., 341.
— Donogh oge mc Shaen, Lough., 340.
        - Donogh boy mc Edmond, Lough., 341.
    - Edmund Donogh mc Edmund, Lough.,
     - Edmd. mc Owhney mc John, Lough.,
          Hugh mc Donnagh, Lough., 341.
        - Hugh mc Donnagh mc Teige, Lough., 341.
    John, Kilt., see O Tagh, J.
John mc Rory reagh, Lough., 340.
           John mc Shaen mc Rory reogh, Lough,.
             340.
```

```
O FAHY, John mc Teige mc Fahy, Lough., 340.
       - John mc Teige mc Edmd., Lough., 340-1.
   — Murtogh (Murto), Kilt., 54-5.

— Mortagh mc John, Lough., 340.
         Redmd. mc Edmd., Lough., 341.
   — Rickard mc Edmund, Lough., 340.
— Rickard mc Edmund mc Bourke, Lough.,
     - Richard mc Edmund mc Owny, Lough.,
            340.
         Rory oge mc Donnogh (Dorogh) mc
     Teige, Lough., 340-1.

Rory mc Murtogh, Lough., 341.
   Shane, Kilt., 54.

Teige, Kilt., 53-5.

Kilt., see also O Tagh.
   - Teige mc Murtogh, Lough., 341.
       - Teige mc Owen mc Bryan, Lough.,
   FALLON (Fallan, Fullan), Anthony, Clare, 101.
              - Dunm., 306.
         Colla, Kill., 261.
   Edmund, Tiaq., 174-5.

Hugh mc Donogh, Dunk., 242.
   — Hugh mc Mlaughlin mc James, co. Rosc.,
             Kill., 261.
       - Keadagh, B'hinch, 14.
   Loughlin, Kilc., 144, 146.
FANNING, William, B'moe, 171.
              - Dunm., 208.
   FARRELL, Fran., Lough., 338.

—— Irrill, Tiaq., 276.
O FEALAN, Murragh oge, Moy., 69.
—— Murragh reagh (? recte O Flaharty),
   Moy., 67.
FENNER, Richard, B'moe, see Tenner, Richard.
O FERILA, Dermot, Longf., 201.

Ross mc Turlogh mc Ross, Longf., 201.
   FINGALL, Countess of, see Plunkett, Mabel.
   FITZ GERRALD (? a surname), Edward, Dunk.,
   FITZ GIBBON (? a surname), Gibbon, Dunm.,
            287-8.
   FITZMARTIN (? a surname), Oliver groome,
             Dunk., 243.
O FLAHARTY (Flaharty, Flahartye, O Flahartye,
             O Flaherty, O Flahertye), [ ], Moy.,
          61, 63.
Began (? recte Bryan) mc Murrogh,
B'hinch, 21.
        Bryan, Moy., 58, 62, 64, 68-70.
Bryan (Bryen) mc Morogh (mc Murragh,
             O mc Murrogh), B'hinch, 19-21, 33.
       — Daniell, Moy., 68, 71.

— Daniell mc Murragh (mc Murrogh), Moy.,
    62, 65-7, 69-70.

— Daniell (Donnell) mc Owen, B'hinch,
         Daniell mc Rory, Moy., 68.
    - Daniell mc Rory mc Shoyagh (Shoyragh),
        Muck., 67, 69.

Daniell (Donnell) vade (o voyd),
            B'hinch, 19-20.
   — Dermot, Moy., 78.

— Dermot mc Owen, Moy., 78.

— Edmund, B'hinch, 15, 18-21, 29-33.

— Edmd. mc Edmd., B'hinch, 32-3.
   *Edmund mc Hugh, Moy., 68.

Edmund mc Meogh, B'hinch, 19.

Edmund mc Murrogh, B'hinch, 21.
    - Edmund mc Murrogh Fagrart, B'hinch, 21
   Ervan, Moy., 83.

Ervan mc Kugh, Moy., 64.

*Errivan mc Gillyduffe, Moy., 64.

*Evavon mc Hugh boy, B'hinch, 16.
     --- Hugh, his heires, Moy., 73-4, 76, 79-81.
```

52		
0	FLAHARTY, John mc Hu, Clare, 117.	F
	*John mc Hubert, Clare, 117.	
	— Murragh (Murrogh), B'hinch, 14-19,	
	21, 33-6. —— Mov. 71, 76-7, 82.	
	— — Moy., 71, 76-7, 82. — Ross, 39. — his mother, B'hinch, 33, 35.	
	his mother, B'hinch, 33, 35.	
	— Murragh reagh, Moy., 67.	
	Murrough mc Art, B'hinch, 14.Murragh (Murrogh, Murtagh) mc Bryan,	
	B'hinch, 29.	
	— — Moy., 65, 67-9, 71. — — Ross, 38-41.	
	Ross, 38-41.	
	- Murrogh me Dow, B'hinch, 14.	
	— Murrogh na Dow (Morragh na Dowe, Murraghan Dow, Murrough a Dow,	
	Murrogh O Dow, Murragh a na Dow),	
	Ross., 23-6.	
	— Murragh (Murrogh) na (ne) Mart., B'hinch, 17-8, 31.	
	- Murragh (Murrogh) mc Rory, Moy.,	
	64. 66. 68-9.	1
	— Murrogh o bodie, B'hinch, 20.	
	— Owen, B'hinch, 35. — Owen fitz Daniell, B'hinch, 18.	
	Owen mc Donnell roe, B'hinch, 21.	1
	*Owen mc Rory, Moy., 78 Owen fitz Teige, B'hinch, 19.	
	- Owen fitz Teige, B'hinch, 19.	
	— Roger, B'hinch, 17. — Moy, 58, 61, 82.	
	Rory, B'hinch, 29-30, 33, 35.	
	— Moy, 64. — Ross, 26.	
	Ross, 26.	1
	*Rory mc Dermod (Dermot), Moy., 68, 78.	
	*Rory mc Lice (Lissagh), Moy., 78.	1
	— Rory mc Moyny, Moy., 64, 69-70.	
	- Rory mc Murragh, Moy., 70. - *Rory mc Teige (surname doubtful,	
	possibly O Soolyvan), Moy., 68. Rory oge, Ross, 26. Rory oge me Rory, Moy. 60	1
	- Rory oge, Ross, 26.	
	- Roly oge me really, may	
	—— Shane mc Teige, Moy., 78. —— Syralagh, Moy., 64.	
	Teige (Tage), Moy., 71.	
	————— Ross, 23-7, 38, 4I.	
	— Teige kittagh, B'hinch, 30.	
	Teige mc Murrogh mc Teige, Ross, 39, 41.Teige oge, Ross, 23-5, 27.	
	Frovn archdeacon Roger, Lough, 333,	
	FOLLIN, Ferdinando, B'hinch, 14. FORBUS, Sir Arthur, Athen., 315.	
	Forbus, sir Arthur, Athen., 315.	+
	FOSTER, Francis, Clonmacn., 129. ———————————————————————————————————	
	Mov., 67.	
	— James, Clonmacn., 129, 131. — John, Tiaq., 272.	
	Foxon, Samuell, Athen., 323-4.	
	— Tiaq., 268-9.	
	FRENCH, Anthony, B'hinch, 36.	1
	Dunm., 291, 306.	1
	Leit., 200-7, 211.	
	— — Dunm., 291, 306. — Leit., 206-7, 211. — Moy., 80-1. — Tiaq., 273.	
	— Arthur, Dunk., 228, 233-4, 252, 254, 250.	
	— Dominick, Moy., 59.	
	— Edmund, Moy., 80. — Edward, B'hinch, 35.	1
	Moy., 82.	
	Englin Tian 250-2	1
	Geoffrey (Jeoffrey, Jeoffry), B'moe, 164-5, 167-9.	
	Dunk., 233, 254, 250.	
	Lough., 335-7-	1
	Lough., 335-7. Tiaq., 174-5, 269.	1
	— George, Athen., 316-8, 321.	1

```
RENCH, George B'hinch, 31-2.
             B'moe, 169-70.
             Clare, 103-4, 110, 113.
             Dunk., 229, 235-9, 244, 250, 253,
              256.
             Dunm., 287, 292-3, 298-9, 302, 304.
             Kill., 262-3.
             Kilt., 46.
            Leit., 214.
            Lough., 336.
            Moy., 60, 78.
            Tiaq., 174, 176, 270-1, 279-81,
              283-4.
      - Henry, Athen., 321, 326.
            Clare, 97.
            Dunm., 286, 300.
       Henry fitz Walter, Dunk., 229, 231, 256.
     - James, Dunk., 243.
            - Tiaq., 272, 283-4.
       Jasper, Athen., 319-20, 322.
—— Clare, 89.
             Kilc., 145.
            Kill., 262-3.
          - Tiaq., 281.
  -- [Jasper] fitz Andrew [fitz William, extra
          names from Headfort book], Clare, 89.
        John fitz Dominick, Kilc., 147.
        John fitz Edmund, Dunk., 233, 253.
        John fitz Edward, Dunk., 254.
        John fitz William, Dunk, 233.
  --- Martin, Dunm., 286.
   - Mathew, Athen., 317-9.
       - Tiaq., 270, 282-4.

Nicholas, Tiaq., 270, 273, 276, 283-4.

Nicholas oge, Ross, 25.
      - Patrick, B'hinch, 35.
            - Dunmore, 300.
            - Moy., 60, 82.
            - Tiaq., 270-2.

    Peter, Moy., 74, 77.
    orphan, heires of, Clare, 97, 113.

   - Robert (Robery), Athen., 320, 322.
            - Dunk., 229-30.
        Robuck, Dunk., 252-4.
   - Thomas, Moy., 77-9.
        Walter, Clare, 96.
     - William, Clare, 99.
   FULLAN, see Fallon.
   FURY, James, Kilc., 145.
                       G.
   GALAVAN, Daniell, Athen., 312.
   GALWAY, Corporation of, Moy., 72.
   GEOGHEGAN, Art, Athen., 313, 316.

— Kilc., 147-8.
    —— Conly, Leit., 206, 209.
   - Edward, B'hinch, 15-6, 33, 35-6.
    - Hugh, B'moe, 166, 169
              Dunk., 228.
       - Rose, Leit., 206, 209.
Mc George (? a surname), John mc Thom, Kilc.,
         Redman mc William, Kilc., 149.
      — Walter mc Redmond, Kilc., 149.
Mc Gerrald (?= McGillekelly), John, Dunk.
        233, 253.
John mc Shane, Dunk., 253.
    GIBBON, Ellen, Dunk., 238, 253.
        Morriss (Morrise), Dunk., 238, 253.
    GILLAKELLY (Gillekelly, Gillykelly), see Mc
            Gillekelly.
```

```
Mc GILLEDUFFE (Mc Gilldouffe, Mc Gilliduffe,
           Mc Gillyduffe), Carbrey, B'hinch, 34.
         Errivan, Moy., 64.
— Hugh, Kilc., 144.

Mc Gillekelly, (Gillakelly, Gillekelly, Gillykelly, Kilkelly, Kilkelly, Killekelly, Mc Gillakelly, Mc Gillakelly, Mc Gillakelly, Mc Gillakelly, Bryan,
            Dunk., 228, 250-1.
              - Kilt., 50.
       - Constance mc Shane mc Voghny, Dunk.,
           247.
          Cosney mc Donnogh mc Rickard, Dunk.,
           254.
        - Cosney mc Rickard mc Cosney (Cosny),
            Dunk., 249, 252-4.
          Dermot mc Hugh mc Murtagh, Dunk.
          252, 254.
          Edmund mc Edmund, Dunk., 254.
          Edmund mc Edmund mc William, Dunk.
          Hugh mc Brien, Dunk., 253.
        - Hugh mc Brien revagh, Dunk., 253
       - Hugh mc Donnogh mc John, Dunk.,
          252-3.
John, Dunk., 250.
          John mc Gerrald, Dunk., 229, 254.
              - see also Mc Gerrald, J.
      - John mc Gerrald mc Shane, Dunk.,
            229, 252-3.
          Margrett ny James ny
         233-4, 256.
Morrogh, Dunk., 234.
     - Murtagh mc Flyn (Flan) mc Hugh,
            Dunk., 252, 254.
           Richard mc Ferriagh mc Richard, Dunk.
     - Shane mc Gerrald mc Shane, Dunk., 254.
          Teig mc Murrogh, Dunk., 253.
     - Teige mc Murrogh mc William, Dunk.
 Mc Gillela (Mc Killilea), John mc William mc
              Connor, Dunk., 235, 246.
          Teige mc William mc Teige, Dunk., 235.
 Mc Gillernowe), Donnogh mc Teige
             Enorgus, Dunk., 250.
           John mc Owteny, Lough., 340.
 Mc GILLYKELLY, see Mc Gillekelly.
 Mc Glannin, Cormuck, Clare, 96.
      - Donnogh, Clare, 96.
        - Ony, Clare, 96.
     GLEBE LAND, Athen., 312, 315
          - B'hinch, 21, 32.
           Clare, 87, 91, 99-100, 113.
     - Clonmacn., 122.
      -- Dunk., 229, 237, 241, 246.
          Dunm., 289, 293-4, 303, 306.
     - Kilc., 146-7.
      — Kilt., 44, 46, 48
          Leit., 207-9, 211, 220, 223.
     Lough., 330, 340.
— Moy., 67, 73, 79.
      — Tiaq., 270, 275, 280, 284.
— see also Abbey Land, Church Land and
            Kilconierin par.
     GLYNN (Glinn), alias Gorrumley, (Gorumly),
             Ceely, B'moe, 171.
     GORE, sir Francis, Kilc., 148.
               - Longf., 179, 185, 187-8, 192, 195-6,
        — Tiaq., 273, 276.
— George, B'moe, 164.
      Gorges, Dr. Robert, Dunk., 231-3, 241-2.
      GORUMLEY, alias Glynn, Ceely, see Glynn,
             Ceely.
      Gough, Edward, Dunm., 299-301.
                                                            - Flan, Clare, 114.
```

GREENEWAY, Henry, Leit., 218. — — Lough., 331, 333. GRIFFIN, Edmund, B'moe, 169. GROOME (Grome, ? a surname), Oliver fitz Martin, Dunk., 243. - William, Kilc., 137.

H. HACKETT (Hacket), Edmd., Clare, 101. - Richard mc Thomas, Clare, 102. - Thomas, Clare, 108-10, 115. - Thomas mc Shane, 101-2. - Tibbot (Tibbott), Clare, 101. - Ulick, Clare, 101. O HAINE (O Hane), see O Heine. O HALLORAN (Hallaran, Halloran), Donnogh, Dunk., 232. Edmund, Moy., 74-5, 80. Hugh, Moy., 74.
Hamilton, William, Longf., 179.
Hanley, Edmund, B'moe, 167. O HANNYN (Hannin, Hanyn, Hanyne, O Hanyn), Hugh, Longf., 186. Hugh mc Murtagh, Longf., 186. - John mc John, Longf., 197. Murtagh, Longf., 186, 197. Nicholas, Longf., 185-6, 197, 203. Nicholas mc John, Longf., 197-8, 201, - Nicholas mc John junior, Longf., 202. Nicholas mc John mc Donogh (Donnogh), Longf., 185-7, 198, 203. Nicholas mc John mc Nicholas, Longf., 185-6. Nicholas mc John mc Thomas, Longf., HARBET (Harbert), Nicholas, Longf., 184, 203. O HARGIDON, Dominick reagh, Clare, 97. Donagh reagh, Clare, 99. Redmd., Clare, 99. Hawes, John, B'hinch, 15-7, 29. - Dunk., 248-9. - Kilt., 50. - Leit., 206-7. - Lough., 331, 333. — Muck., 59, 64, 70. — Ross, 24-5. HEATON, Richard, dean of Clonfert, see Proude, Nicholas. O HEHER (Heher), Edmund oge, Athen., 327. - Silvester, Athen., 325. B'moe, 166. O Heine (Haine, Hene, Heyne, O Haine, O Hane, O Hene, O Heyne, O Hine). Brien mc Flan mc Hugh boy, Dunk., 251. Bryen mc Hugh mc Bryen, Dunk., 230, 250-I. Connor, Kilt., 44.
Connor mc Brien mc Hugh boy, Dunk., 250. Coogelly mc Edmund mc Rory, Dunk., 230. — Donogh, Kilt., 46-7. Donagh mc Byrne, Kilt., 47. — Edmund, Clare, 113-4. - Kilt., 44-5. Edmund mc Bryen mc Cogilly, Dunk., 230. - Edmund Owen, Kilt., 44. - Fair mc Hugh mc Coogilla, Dunk., 251. - Farragh (Farro), Dunk., 253.

- Kilt., 44-5, 47.

O'HEINE, Flanbay (Flanboy), Kilt., 44. —— Flan alias Florence mc Edmund, Dunk.,	Ho
— Flan mc Edmd., Kilt., 45. — Florence mc Bryen mc Bryen, Dunk., 251.	Ho
Florence mc Florence mc Bryen, Dunk., 251.	ОНо
— Francis mc Edmund, Dunk., 230. — George, Kilt., 47.	-
— George mc Edmund mc Owen, Dunk., 250.	_
— Henry, Kilt., 46. — Hugh, Kilt., 45. — Hugh boy, Kilt., 47.	_
Hugh boy mc Hugh mc Owen Mantagh,	_
Dunk., 250-1. Hugh boy mc Owen Mantagh, Dunk., 230.	
— John mc Brien mc Teige, Dunk., 230, 255.	-
— Laghenre, Kilt., 46. — Owen, Clare, 114. — Kilt., 44.	=
— Owen Garbay, Kilt., 44. Owen mc Teige movle, Kilt., 46.	Ho
— Rory, Clare, 114. — Teig (Teige), Kilt., 44. — Teige reagh, Kilt., 46.	O Ho
— Teige reagh, Kilt., 46. — Teige mc Bryen mc Teige, Dunk., 230,	ОНо
- Turlagh (Turlo, Turlogh), Clare, 114.	Hu
— Kilt., 44-5. — Turlogh mc Bryen mc Bryen, Dunk., 230. — Tirlogh mc Coggilla, Dunk., 247.	H
Darcy, Owen mc Henry, and	
Herne (Horne), Edmund, Leit., 206.	
— Longf., 201-4. — John, Longf., 183-4.	Ht
Heyne, see O Heine.	
HIFFERNAN (Hiffernane, Hiffernon), James, Clonmacn., 123-5.	MC ION
O Higgin (Higgin, Higgin, Higgins, Higin, O Higgan, O Higgen, O Highen), Bryan, Dunm., 292, 302, 304.	Mc In
— Cacogery (Cacoghery), Dunm., 305-6. — Connor, Dunm., 298.	Iv.
— Gillcallin (Gillcollin), Dunm., 306. — Hugh (High), Dunm., 292, 300, 302, 304.	
— John, B'moe, 166. — Loghlin, Tiaq., 273.	JA
— *Nicholas, Tiaq., 273. — Tully, Dunm., 292, 299, 301-2, 304. — Tiaq., 273.	Mc Jo
— — B'moe, 167, 169. — Kilc., 146.	
O Hine, see O Heine. O Hogan, (Hogan), Murtagh, Leit., 221.	Ξ
— Ogan, Longf., 185-5, 203. O Hoghogan, Hugh mc William mc Shane,	Jo
Dunk., 236. — Rory alias Roger mc William mc Shane,	_
Dunk., 236. William mc Dermott mc Shaen, Lough.,	=
— William mc Donogh mc William mc Shane, Dunk., 236.	Ξ
HOLCROFT, Richard and wife, Kilc., 143. HOLLOW [SWORD] BLADES [COMPANY], Dunm.,	=
301-2. — Kill., 258-60, 262.	_
—— Tiaq., 273.	-

	INDEX OF	p
		1
	HOLMES, sir Robert, B'hinch, 19-20.	
	— — В'moe, 170-г. — Dunm., 288, 296. Норкімя, Edmund and Edward, Dunm., 299.	
	HOPKINS, Edmund and Edward, Dunm., 299.	
0	HORAN (Horan, Horane, O Howran), Anthony	
	mc Edmund, Longf., 199. —— Cahir mc Rory, Longf., 178-9, 188.	
	Conner mc Dermot, Longf., 170-9, 100.	
	- Conner mc Dermod (Dermot) mc Connr.,	
	Longf., 179, 188-9.	
	— Daniel mc Shaneboy, Longf., 196.	
	 Dermot reogh mc Conner, Longf., 188. Edmund mc Conner mc Dermod (Dermot), 	
	Longf., 179, 188-9, 200.	
	— John, Clonmacn., 126.	
	— — Kilc., 143.	
	- John mc Rory mc Conner, Longf.,	
	188-90, 192, 196. — John mc William mc Conner, Longf.,	
	189.	
	Roger, Kilc., 145.	
	— Longf., 187.	
	Hore, Mathew (Matthew), Dunm., 291-4,	
	296-7, 304. Horne, see Herne.	
0	HORORAN, John mc Rory mc Connr., Longf.,	
	179.	
0	HOWRAN, see Horan. Hughes, Mary, Kilt., 46.	
	Hughes, Mary, Kilt., 46.	
	Hurd, John, Clare, 112. — Nathaniel (Nathaniell), Dunk., 245, 248.	
	Lough., 331, 334.	
	HURLEY, sir Maurice (Maw., Mawrice, Mawrise,	
	— Lough., 331, 334. HURLEY, sir Maurice (Maw., Mawrice, Mawrise, Morrise, Morrish, Morriss), B'moe,	
	TD4=7	
	— — Dunk., 258-64. — — Kilc., 134-5, 139, 144, 146.	
	Hussey, sir Robert, Ross, 27.	
	A CONTRACTOR OF THE PARTY OF TH	
	I.	
	1,	
MC	IONNIN (Mc Johnin), Edmd., Dunm., 308.	
	— Redmd., Dunm., 308-9. — Thomas, Clare, 97.	
V.	Thomas, Clare, 97.	
VIC	IREAGH, Conner, Tiaq., 268. IVERS, Henry, B'moe, 170.	
	— Dunk., 251.	
	James, duke of York (= James II), see York,	
	JAMES, duke of York (= James 11), see York, duke of.	
Vic	JOHNIN, see Mc Ionnin.	
	IONES, Henry, bishop of Meath, Dunk, 243	
	Dunm., 305. — identification based on year	
	identification based on year	
	1665; his predecessor was Henry Lesley.	
	— Roger, B'hinch, 17.	
	Mov. 58 60 60-77 80-7	
	— Tiaq., 271.	
	JOYCE (Choyce, Mc Shoy, O Choyce, Shoy), Colla mc Tibot mc William, Ross, 41.	
	— Edmund, Ross, 28.	
	Edmund grana mc Edmund Ross at	
	Edmd. mc Fiagh, Ross, 25. *Edmund ballagh mc Moyler, Ross, 41.	
	Edmund ballagh mc Moyler, Ross, 41.	3
	— Edmund mc Tibbott, Ross, 25. Edmund mc Ulick oge, Ross, 40.	N
	- Edmund mc Walter Ross 22	
	- Edmund mc Walter oge, Ross, 39-40.	
	— Gilleduffe alias Moyler mc Rickard, Ross,	
	—— Henry mc Fiagh, Ross, 24.	
	— Hugh mc Rory mc [], Ross, 38, 40.	

PERSONS		
	Joyc	E, John, Clare, 113.
	-	John mc Edmund duffe, Ross, 41. John mc William mc Allen, Ross, 38.
		Marcus, B'moe, 166.
	-	Kilt., 45.
		Moyler mc Fiagh mc Thom, Ross, 39. Moyler mc Henry, Ross, 25.
		Moyler mc Moyler mc Shane, Dunk., 246.
	-	Moyler mc Moyler mc Tibot, Ross, 41.
	-	Moyler oge mc Moyler mc Tibot, Ross,
		Moyler mc Murrogh (probably a Joyce),
		Ross, 25.
		Moyler mc Richard (Rickard), Ross, 25. Moyler mc Richard, B'hinch, 29.
	-	Ross, 24-5.
	_	Moyler mc Rickard buye, Ross, 26. Moyler mc Shane sallagh, Ross, 38, 40-1.
		Moyler mc Shane mc William, Ross, 38.
	-	Moyler mc Shane mc William, Ross, 38. Moyler mc Tibot (Tibbot) mc Edmund,
		Ross, 38, 40. Moyler mc Walter mc Rickard, Ross,
		39-40.
		Redmund mc Edmd. mc Shane, Dunk.,
		246. Richard, Dunm., 287, 296.
		Ross, 27.
		Richard oge, Ross, 24. Richard mc Edmund, Ross, 23.
		Rickard mc Edmund duffe, Ross, 41.
	-	Richard mc Henry, Ross, 24.
		Rickard mc Henry mc Rickard, Ross, 39. Richard mc Moyler, Ross, 23.
	_	Rickard mc Moyler mc Cogy, Ross, 40.
	-	Rickard mc Moyler mc Hugh, Ross, 38,
		Rickard mc Redmund, Ross, 40.
		Rickard reagh mc Rickard oge mc
		Rickard, Ross, 40. Rickard mc Rickard mc Rory, Ross, 38.
	-	Rickard mc Rory mc Rickard, Ross, 40.
	-	Rickard mc Rory mc Shane, Ross, 39. Rickard mc Shane mc Edmund, Dunk.
		246.
		Robert mc Redmund [probably a Joyce],
	-	Ross, 25. Rory mc Donnogh mc Shane, Ross, 40.
	-	Thom mc Edmund, Ross, 23.
		Thom me Edmund me Colla, Ross, 38-9, 41.
	-	Thom me Edmund me Rickard, Ross, 30.
		Thom mc Killaduffe, Ross, 25. Thom oge mc Redmund, Ross, 23, 38, 40.
	-	Thomas mc Redmund, B'hinch, 14.
		Ulick mc Walter mc Henry, Ross, 40. Walter mc Edmund, Ross, 23.
	-	Walter me Hamind grana Koss 26
	-	Walter mc Rickard, Ross, 41.
		William oge mc William, Ross, 40.
		K.
	KEAL	v (Keally), Bryan, Clonmacn., 128.
		James, Clonmacn., 128. Thomas, Clonmacn., 128, 132.
	KEAT	ring (Keateing), Lawrence, Kilt., 52.
Ma	_	Mathew, Dunk., 242.
MIC		av, Patrick, Leit., 208. see also Egan, Mc Egan, Gegan and next
_		entry.
0	KEGG	see also Egan, Mc Egan, Gegan, and
		Mc Kegan.
0		Y (Kelley, Kelly), [], Dunm., 288.
		— Tiaq., 276.

O KELLY, see also Pelly, Relly. — Bryan, Clonmacn., 132. — Longf., 189. - Bryan mc Carbery, Kilc., 138. — Bryan mc Murtagh, Clonmacn., 130.
— Bryan mc Shane, Longf., 196. - Caher, Kilc., 144. — Callow me Bryan, Dunm., 289. — Carbrey, Tiaq., 282. — Carragh me Shane, Kill., 259. Ceely, Kill., 260.

Cha., Clonmacn., 131.

Charles, Clonmacn., 132. - Chayer, Clonmacn., 129. Connell, Clonmacn., 132.
Connor [or Walter mc Thos. mc Conner], Clonmacn., 122. - see also Relly, Connor. — Connor (Conner), Kilc., 135. — Clonshee, Kilc., 145. — Tiaq., 269, 273, 275-6, 282. — Conner grana, Kilc., 144-5. - Kill., 260. - Connor reagh, Kilc., 142. — Connor mc Donnogh, Tiaq., 276.
— Connor mc Hugh, Clonmacn., 127. - Connor crone mc Laughlin, Kilc., 138. Conner oge mc Manny, Longf., 194-5.

Conner mc Murtagh, Kilc., 145. - Connor mc Shane, Kilc., 138. — Coochy, Tiaq., 279. — Cornelius, B'moe, 166. --- Clonmacn., 127, 130. Daniell, Clonmacn., 127, 132.
 Daniell alias Ferdoragh (Fordoragh), Clonmacn., 128, 130.

*Daniell mc Reagh, Clonmacn., 125.

Daniell mc Rory, Clonmacn., 131. - Kilc., 146. - Donnogh, Athen., 312, 321. — Dunk., 241, 247, 249. - Kilc., 145. — Lough., 332.
— Moy., 66-8, 72, 76-7.
— Tiaq., 174-5, 269, 271-3, 279.
— Donogh Moile, Tiaq., 279.
— Donnogh mc Bren Duodally, Kill., 260. - Donnogh mc Brien mc Laughlin oge, Kill., 262. Donnogh mc Colla, Kill., 261. — Donnogh mc Colla mc Hugh, Kill., 262, — Donagh mc Hugh, Tiaq., 279. - Donnogh me Hugh carragh mc Shane, Kill., 259.

— Dwaltagh, Clonmacn., 131. - Kilc., 144. Edmd., Clonmacn., 124-5, 132.

— see also Relly, Edwd.

— Lisnebaltagh, Clonmacn., 126. — Kilc., 137-8, 148. — Moote, Kilc., 136. - Kill., 258. — Tiaq., 176, 269, 273. — Edmund mc Collo, Kilc., 149. - Edmund mc Connor, Kilc., 147-8. - Edmd. mc Donnogh, Kill., 261. - Edmd. mc Donnogh mc Farriagh, Kill., 262-5. — Edmd. mc Feogh mc Shane, Kill., 260. — Edmund mc Ferdoragh (Fardoragh, Fardorough, Fardrogh, Ferdrigh), Kilc. 140, 147-8 — Edmd. mc Teige, Kill., 264. Edmund me Tho., Kilc., 143.

Edmund fitz Thomas (Thom.), Longf., 191, 194.

14	
KELLY, Eguaghan (Equaghan) mc Brien	KELLY, Owen mc Donogl
(Bryen), Kill., 259-60.	- Owen mc Hugh, Tia
Fardoragh mc Teige, Tiaq., 268.	Peeter, see Pelly, T
- Farriagh mc Rory mc Owen, Kill., 262.	- Richard, Athen., 31
- Farrow boy, Clonmacn., 129.	Richard bog, Kilc.,
Feagh (Feogh), Clonmacn., 128, 131.	- Richard Fardoragh,
— Dunm., 299.	- Richard mc Farriag
Ferdoragh (Ferderagh, Ferdrogh), Kilc.,	— — Tiaq., 273. — Richard Jarrath, Ki
— Ferdoragh (Fordoragh) alias Daniell,	Roger, Kilc., 143.
Clonmacn., 128, 130.	- Rory (Rorey), Clon
	Kilc., 145.
— Francis, Clonmacn., 130-1.	
— see also Relly, F.	Rory mc Shane, Ki
	- Sisley (Sisly, Slisly)
Freagh, Clonmacn., 130.	——— Tiaq., 274.
Garrett, Clonmacn., 132.	- Teige (Teig), Athen
— Kilc., 144.	— B'moe, 169.
— Gerald, Clonmacn., 129. — Gilduffe (Gelladough), Clonmacn., 131.	Dunm 280
— Dunm., 296-7.	— — Tiag., 268, 2'
- Gurtarduffe mc Shane, Kilc., 135.	- Gallagh, Kill,
*Gwalter, Clonmacn., 129.	— — Clonmacn., 12 — — Dunm., 289. — — Tiaq., 268, 2; — — Gallagh, Kill. — Tiaq., 2
Kelly, Gyles alias Syly mc Hugh, Kill., 259.	- leige bane, Cionnia
Hubbert, Kill., 260-1.	Teige Keogh (Ke
Hugh, Athen., 323.	274-5, 281-2.
———— Clare, 87-8.	- Teige oge, Aughri
Kilc., 145-b.	- Teige reogh, Kilc.,
Kilc., see also Nascarne, Hugh.	- Teige alias Ferdora
— Kill., 260.	— Teige (Teig) mc Co
— Tiaq., 268-9, 273-4, 276, — Hugh ballagh, Clonmacn., 127.	— Teige inc Connor
— Hugh mc Bryen callough, Kill., 259.	Kill., 259.
— Hugh mc Brien mc Hugh, Kill., 261-2.	- Teige mc Farigh,
- Hugh mc Colla mc Thurlo, Kill., 260.	 Teige mc Farigh, Teige mc Reagh,
Ioreagh, Tiaq., 269.	- Teige oge mc Teige
— James, B'moe, 109,	- Terrence, Clonmaci
— Clonmacn., 127, (?) 129, 131-2. — Kilc., 144.	— Thomas, Kilc., 14.
———— Kilc., 144.	- Longf., see Pe
*James, Clonmacn., 129.	——— Tiaq., 269.
James mc Teige, Clonmacn., 128.	— Thomas mc Owen, — Walter, Clonmacn.
Jaspher, Kilc., 145 John, Clonmacn., 126-8.	- see also Relly
— Dunm., 296-7.	
— Kilc., 137-8.	- Walter Relly, Clon
Kill., 258-64.	Walter mc (fitz) Ti
— Jo[hn], Tiaq., 175, 269, 283.	187, 190-1, 193-
— John oge, Kilc., 137.	- William, Clonmaci
— Col. John, B'moe, 165.	— — Kill., 262.
— Kill., 258-65. — Tiaq., 174-5.	— — Leit., 206. — Tiaq., 268-9,
— John mc Bryan, Clonmacn., 127.	- William farrow, Clo
— John boy mc Corbrey (Carbro), Kilc.,	William oge, Kilc.
149.	* Tiaq., 273.
—— Tiaq., 273.	— Capt, William, Ki
— John mc Dermod, Longf., 194.	- Capt. William Jol
- John mc Mullrony mc Teige, Kill., 260,	William fitz Hugh,
263.	William mc Laugh
John mc Owen, Clonmacn., 128, 130.	- William mc Owen,
- see also Relly.	- William mc Teige,
*John mc Reagh, Clonmacn., 125.	- William mc Teige m
— Keadagh, B'moe, 166. — Laughlin (Laughlen, Loughlin, Laughlyn),	Longf., 191, 194 — William mc Teige
Athen., 323.	191, 194.
Clare, 90.	William oge mc V
Clonmacn., 124-5, 132.	KENNEDY, Daniell, B'n
— Kilc., 141-3, 146.	- Dermott, Longf.,
— — Aughrim, Kilc., 134-5. — — Tiaq., 268-9, 274-5.	Donnogh, Longf.,
Tiaq., 268-9, 274-5.	- Donnogh, Longf., - Edmund, B'moe, - Nicholas, Tiaq., 2'
*Laughlin mc Reagh, Cionmach., 125.	- Nicholas, Tiaq., 2
- Laughlin mc Teige, Kilc., 135.	"Nicholas, Itaq-, -
Manny mc Connor, Longi., 191.	Roger, Lough., 33
Margrett, Clonmacn., 127.	KENT, Andrew, Kill., 2
— Murtogh oge, Clonmacn., 127. — Owen roe, Clonmacn., 130.	Квобн, Francis, Tiaq., —— Rose, Leit., 206.
— Owen roe, Clonmacn., 130. — Owen mc Donnell, Clonmacn., 127.	Kerevan, see Kirwan.
and the same of th	

INDEX OF
KELLY, Owen mc Donogh, Kilc., 143.
Owen mc Hugh, Tiaq., 268.
Peeter, see Pelly, Peeter.
— Richard Fardoragh, Kilc., 148.
Richard mc Farriagh (Farro), Kilc., 138.
- Richard Jarrath, Kile., 149.
— Roger, Kilc., 143.
— Tiaq., 273. — Richard Jarrath, Kilc., 149. — Roger, Kilc., 143. — Rory (Rorey), Clonmacn., 129. — Kilc., 145. — Tiaq., 279-80. — Rory mc Shane, Kilc., 142.
— Tiag., 279-80.
Rory mc Shane, Kilc., 142-
—— Sisley (Sisly, Slisly), Dunm., 288. —— Tiaq., 274.
Toigo (Toig) Athon 217-0
- Teige (1987), Killer, 327-9. - B'moe, 169. - Clonmacn., 128. - Dunm., 289. - Tiaq., 268, 270, 272-4, 279-80. - Gallagh, Kill., 259. - Taige, 272, 282-3. - Teige here Clonmacn., 127.
— Clonmacn., 128.
— Tiag., 268, 270, 272-4, 279-80.
— — Gallagh, Kill., 259.
— — Tiaq., 272, 282-3.
— Teige bane, Clonmacu., 127. — Teige Keogh (Keagh, Keath), Tiaq.,
274-5, 281-2.
— Teige oge, Aughrim, Clonmacn., 123.,
— Teige reogh, Kilc., 135. — Teige alias Ferdoragh Brasill, Clonmacn.
126.
Teige (Teig) mc Connor, Kill., 260-1.
— Teige mc Connor oge mc Connor more, Kill., 259.
- Teige mc Farigh, Longf., 194.
- Teige me Reagh Clonmach, 125,
— Teige oge mc Teige Redmd., Kill., 264. — Terrence, Clonmacn., 131. — Thomas, Kilc., 145-6.
— Thomas, Kilc., 145-6.
— Longf., see Pelly, Thos. — Tiaq., 269. — Thomas mc Owen, Clonmacn., 129.
——————————————————————————————————————
Walter Clonmach, 120-5.
- see also Relly, W.
— see also Relly, W. — Kilc., 142-3. — Walter Relly, Clonmacn., 122.
- Walter mc (htz) Inomas (Inom), Longi.
187, 190-1, 193-5, 198.
— Kill., 262. — Leit., 206. — Tiaq., 268-9, 272, 274, 276, 280.
— Tiaq., 268-9, 272, 274, 276, 280. — William farrow, Clonmach., 129.
William farrow, Clonmach., 129 William oge, Kilc., 138.
——*— Tiag., 273.
— Capt, William, Kill., 263. — Capt. William John, Kill., 262.
William fitz Hugh Tian, 282
— William fitz Hugh, Tiaq., 282. — William mc Laughlin, Kill., 259.
- William mc Owen, Clonmacn., 130.
William mc Teige, Longf., 195. William mc Teige mc Mlaghlin (Mlaughlin)
Longf., 191, 194.
- William mc Teige mc William, Longi,
KENNEDY Daniell, B'moe, 165.
— Dermott, Longi., 185.
Donnogh, Longi., 202-3.
— Edmund, B'moe, 165. — Nicholas, Tiaq., 272. — *Nicholas, Tiaq., 273.
*Nicholas, Tiaq., 273.
Roger, Lough., 330-
Kent, Andrew, Kill., 258-9. Keogh, Francis, Tiaq., 268.
Rose, Leit., 206.
Kupevan see Kirwan.

E	RSONS	
	KERNEY, John oge mc Bryen, Dunk., 242. KERUAN (Kerwan), see Kirwan.	
	[Kilconierin Parish], the Vicar, Dunk., 237. — see also Abbey land, Church land and Glebe land.	
	KILCONNELL, vicar of, Kilc., 140. KILKELLY (Killekelly), see Mc Gillekelly. KILLIAN, incumbent of parish of, Kilc., 147.	
	KILLILEA, see Mc Gillela. KILMACDUAGH (Kilmacouth), bishop of, Kilt., 47.	
	— — see Dawson, Robert. King, Edward, bishop of Elphin, Kilc., 146. — — Tiaq., 280. — identification based on year	
	Henry Tilson (1639-55).	
	— John, baron Kingston (lord Kingston), B'moe, 164. — Clare, 88-92. — Dunm., 286, 290, 293, 295,	
	298. —— —— Tiaq., 175.	
	KIRWAN (Kereyan, Kerowan, Kerreuan, Keruan Kerwan, Kirivan, Kirowan, Kirrewan, Kiruan, Kirwain, Kirwaine, Kirwin), Andrew, Athen., 319-20.	
	Clare, 102-3, 105, 110-12,	
	— James, merchant, Clare, 90. — Jesper, Dunm., 294. — John, Clare, 113. — Dunm., 289-90.	
	— Marcus, Clare, 93. — Dunm., 286. — Marcus fitz Dominick, Dunm., 287.	i
	— Martin, Clare, 87, 93, 111. — Dunm., 286-7, 291, 293, 298-9,	1
	305, 307. — Peeter, Clare, 92. — Dunm., 309. — Moy., 60-1, 66.	
	— Robert, Tiaq., 278. — Stephen, Dunk., 233-4, 254, 256. — Stephen fitz Richard, Dunk., 254.	
c	Knavin, Bryan, Leit., 206. — Daniell oge, Leit., 196. — Darby, Leit., 206.	
	 Dermot, Leit., 206-7. Donnogh, Leit., 206-7. John, Leit., 206. 	
	KNIGHT, Thomas, B'hinch, 14, 17. — William, Dunk., 251. — Kilt., 45-6.	
	L. Laffan, Andrew, Dunm., 298.	
	LALLIS, James, Dunm., 286, 289. ———————————————————————————————————	
0	LANE (O Leine, O Lyne), David fitz John ny Feagh, Dunk., 234.	
	— David mc Shane mc Feagh, Dunk., 255. — Daniell mc Rory, Moy., 58, 62. — Donnogh, Killer, 146.	1
	— Donnogh, Kilc., 146. — Tiaq., 282. — see also Connor me Rory in Queries. — Edmund, Moy., 58, 62. — ? recte O Lie, O Loy, see also	
	O Lov	
	 Laughlin, Moy., 58, 62. Mortagh (Mortugh), Moy., 58, 62. Shane me Murtagh me Teige, Dunk., 255. 	1

O LARKAN (O Lorkan), Roger, Longf., 197. - Roger mc Molrony (Mollrony), Longf. 179, 189. - Rory mc Duggin (Dungin), Longf., 197-8. - Rory mc Molrony, Longf., 197. - see also Lorcan. LARUES, John, Clonmacn., 127. LAURENCE, see Lawrence. Lawless (Lawlyes), Donnell, Dunm., 287.

— James, Dunm., 287. — see also Lallis, J.
LAWRENCE (Laurance, Laurence, Lawrance), John, Clonmacn., 128. - Longf., 193-5, 197, 199-200, 202-4. - Walter, Longf., 198. - Walter fitz John, Longf., 185, 187, 197. - Walter fitz John fitz Walter, Longf., 187. LEANN, see Lennan. LEANLON, LEANN, see Lennan. LEDWITCH, Nicholas, Clare, 97. [LEE, Peter], provost of Tuam instituted 1631]. Dunm., 290, 302-3. - - see Tuam, provost of. LEGG, William, Clare, 110, 114-6. --- Col. William, Clare, 97-8, 109-11, 115-6. O LEINE, see O Lane. LENAGHAN, Roger, Clare, 116. LENNAN (Leanlon, Leann, Lenan, Mc Lennon), John, Dunk., 236, 244-5.

— Lough., 331-2, 334-5, 337-9.

— John mc Brien, Dunk., 244-5.

— John mc Bynon (surname = Leanlon), Lough., 337. - Terlough mc Bryan, Lough., 338. - Thirlagh fitz Brien, Dunk., 244. Mc Lennon, Terlough, see Lennan, Terlough. Leonard, John, Kilc., 149. LESLEY, Henry, bishop of Meath, see Jones. Henry. LESTRANGE, Thomas, Longf., 179. LITTLER, Thomas, Kilt., 49. LORCAN (Lurckan), Augustin, Kilc., 144. - Bryan, Clonmacn., 122. - see also O Larkan. O LORKAN, see O Larkan. LOVELACE, Thomas, Tiaq., 272-3, 279. LOVELOCK, Deminick, Dunm., 301-2. O Lov, Edmund, B'hinch, 34. - see also O Lane, Edmund. — Laughlin, B'hinch, 33-4. Lurckan, see Lorcan and O Larkan. LYNCH (Linch), [], Moy., 58.

— Lady, Dunk., 251. — Ambrose, Kilc., 148. - Andrew, Clare, 91, 115-6. --- Dunm., 295. --- Ross, 23, 25. — Tiaq., 273.
— Andrew fitz William, Dunk., 242. — Ross, 24, 38-9.
— Dominick, Kilc., 146, — Leit., 209, 218-9, 221-4. — Moy., 73, 75, 78, 80.
— Dominick fitz Jeffrey, Moy., 73-6, 81.
— Dominick fitz John, Moy., 77-8.
— Edward fitz Peeter, Kilc., 139. Tiaq., 275.
Ellick (Elick), see Lynch, Ulick. George, Moy., 74.
— sir Henry, Athen., 327. - Clare, 109-11, 115-6. -- Dunk., 228-9, 243, 254. --- Kilt., 48. - Ionuck, Ross, 27. - Issedorus (Issidorus), Dunk., 233. --- Moy., 60, 79-80.

Lynch, James, Kilt., 45. ———————————————————————————————————	
— Tiaq., 269-70, 278. — James fitz Rowland, Dunk., 244.	M.
- James fitz Rowland fitz Peirce, Dunk.,	
251.	O MA
Lough, 334.	
— John, Clare, 109. — Moy., 73, 81.	
- John oge Mopich, Lough., 337.	_
— John fitz Anthony, Dunk., 242-3.	-
- John fitz Christ, fitz Nicholas, Lough.,	-
330.	100
- John fitz Geoffrey (Geoffery, Geoffry),	
Clare, 98, 112, 116.	
— Dunk., 229.	
- Kate, widow of Stephen L. Kill., 259:	-
— Marcus, Clare, 104.	
— Clonmacn., 127— — Dunk. 228, 231.	
Kilc., 144.	-
— Dunk., 228, 231. — Kilc., 144. — Ross, 42.	
- Nearth, Mov., 50	_
Mary, Dunm., 306.	
— Mathew, Tiaq., 269-70, 278, 282. — Maurice (Morish, Morrish), Dunk., 235.	
244-5, 247.	
244-5, 247- ————————————————————————————————————	
Morish fitz Henry, Lough., 337	
Michaell, Dunm., 306.	-
- Michael more (moore), Moy., 60.	
Michaell fitz Stephen, Dunk., 244.	-
- Nicholas, Dunm., 295-6	
— Moy., 74-5.	
Nicholas, doctor, Moy., 60.	-
 Nicholas more, Moy., 59, 62, 64, 66, 75. Nicholas oge, Dunm., 306. 	-
— Kilt., 46.	-
- Oliver fitz Robert fitz Peirce, Dunk.,	-
233, 253-4.	-
Patrick, Clare, 87-8, 107.	
— Moy., 76.	
— Peeter, Dunm., 302-3, 306.	=
— Robert, Kilt., 46. — sir Robert, Arran, 37.	=
Clare. 80-03.	
Clare, 89-93 Ross, 24	
Robuck, Clare, 116.	
- sir Robnek, Athen, 325.	-
— Arran, 37.	-
Clare, 104, 108-13, 115-5.	-
— — Arran, 37. — Clare, 104, 108-13, 115-6. — Dunk., 233-4, 242-3, 248, 251-2, 256.	
- Stephen (Steephen), Kill., 259.	
Moy., 58, 60, 62, 73, 83.	
- Stephen more, Moy., 73.	
- Tententius, Lough., 330.	
— Teotonius, Dunk., 251.	
- Thomas (Thom), B'hinch, 16, 18-20, 35,	
Clare of toa	
Dunn. 302.	
Kill 261	_
— Kilc., 144-5 — Kill., 261. — Moy., 58-9, 67, 69, 79-80.	-
Ross, 23, 41.	-
Tiaq., 268-9, 279.	
— Ross, 23, 41. — Tiaq., 268-9, 279. — lawyer, Kilc., 146.	1
- recorder, Mov., 79, 81.	
- Inomas htz Marquess, Athen, 324.	
Thomas fitz Sleven, Tiaq., 284.	-
Thomas fitz Stephens, Kill., 259.	-
— Ulick (Elick, Ellick), Dunm., 294-6. — Walter, Moy., 60.	-
waiter brov. 60:	30

M. ACKALE (Makale), James, Clonmacn., 128, 130 DDEN (Madden, O Maddin), Ambrose Longf., 189-90, 192, 197. Ambrose meol (Moyle), Longf., 192, 194. Ambrose mc Demcy, Longf., 182. Ambrose mc Donogh, Longf., 182 Ambrose mc Dunny, Longf., 178. Ambrose mc Mlaughlin, Longf., 189. Ambrose moale (moole, muell) mc Rory Longf., 190, 200. Ambrose mc Teige, Longf., 185. Ambrose mc Teige mc Ambrose, Longf. 184, 187, 197. Awly mc Owen, Longt., 187. Brazell (Brazill), Leit., 206. Longf., 188.
Brassell mc Donogh, Longf., 181. Brassell mc Doony, Longf., 178. Brassill me Farriagh, Longf., 201. Brassill mc Farriah kittagh, Longf., 201. Brassell mc Hugh, Longf., 179, 196. Brassill mc Owen, Longf., 201 Brassell roe mc Shane, Longf., 188, 191, - Bryan, Leit., 206. Longf., 182, 202. Bryan mc Daniell (Donnell), Longf., 179, 184, 187, 197. Bryan reagh mc Rory, Longf., 190, - Cahell, Longf., 198. - Cahell (Cahill) mc Owen, Longf., 178, Cohagh mc Laughlin, Longf., 198. Colagh me Mlaghlin, Longf., 197. Colla mc Rowry, Longf., 189. Conner mc Hugh, Longf., 195. Daniell, Lough., 340 - Derrenehewny, Longf., 202. Daniel Evaghery (Evarghoory, Ivaghery), Longf., 178, 182. Daniell mc Feary mc Rory, Longf., 190. Daniell mc Richard mc Denny, Longf., Daniell mc Shane, Longf., 178, 180-2. — Derryhewny, Longf., 202. Denniss; Longf., 195. Dermot oge mc Dermot, Longf., 189. Dermod mc Murrogh, Longf., 184. Donnogh (Dunagh) mc Brassell (Brassill), Longf., 189-90, 192-6, 199-201. - Mindin, Longf., 200 Donnogh (Donogh) mc Cahagh (Cohugh) mc Mlaghlin (Melaghlin), Longf., 185. Donnogh mc Collah mc Mlaghlin, Crownelane, Longf., 178. Donnogh mc Dermot, Longf., 183. Donogh mc Shane, Longf., 204. Donnogh mc Shane (Shaen) mc Donnogh (Donogh), Longf., 185, 199, 202, Edmund roe mc Edmund, Longf., 198 Farigh mc Donnogh, Longf., 184. Farriagh (Farrigh) mc Owen, Longi. Farigh mc Thomas, Longf., 183. - Fergus, Leit., 208. - Longi., 196, 202-3. Garret mc Murrogh, Longt., 181. Gilliduffe mc Shane, Longf., 178. Hugh, Clare, 107. Hugh, Clare, 107. - Hugh carragh mc Donnell mc Shane, Longi., 185, 197-8.

O MADDEN Hugh mc Donnell dorrogh mc Shane, Hugh mc Murrigh (Murrogh) mc Mlaghlin, Longf., 178, 185. John, Longf., 179, 181-2, 186, 188, 190, 193-8, 203. John me Ambrose, Longf., 203. John (Shane) me Gilladuffe (Gillyduffe), Longf., 180, 194. John mc Gilleduffe mc Richard, Longf., John ichalla mc Murragh mc Dermott. Longf., 202. John duffe mc Rory, Longf., 195. John oge mc Shane kittagh, Longf., 192. John oge mc Shane mc Ferriagh, Longf., Jonack (Jonaick) mc Thom (Thomas) duff (duffe), Longf., 185-6, 203. Laughlin mc Donnell, Longf., 184, 194. - McLaughlin, Longf., 189. Mleaghlin, Clare, Longf., 203. - Mlaghlin (Mlaughin), Longf., 179, 193. - Mlaghlin mc Donell (Donnell), Longf., 178, 180. Morgan, Leit., 206.Murrogh me Farrigh, Longf., 190. Owen oge, Longf., 109-201.
 Owen mc Daniell (Donnell), Longf. 178, 181-2. Owen mc Murrogh, Longf., 180. Owen oge mc Oge, Longf., 199. Owen oge mc Owen, Longf., 199. Owthny alias Owny mc Hugh, Longf. Richard mc Donnaghboy, Longf., 195. Rory mc Farriagh, Longf., 203. Rory mc Farigh mc Shane, Longf., 196. - Rory carragh me Mlaghlin, Longf., 179. Rory carragh mc Mlaghlin oge, Longf., Teige mc Donnogh (Downy), mc Teige, Longf., 189, 199. Teige mc Duny mc Hugh, Longf., 195. MAGENNIS (Magenniss), Anthony, Clare, 111. Bryan, Clare, 105. — Dunk., 228, 238. — Kilc., 137, 142, 147. Magner, Redmond, Kilt., 48. MAGRATH, Redmand (Redmond), Clonmacn., 125-6. — Kilc., 140, 147-8.
— Tiaq., 273.
O Manin (Manin, Maning, Mannin, Manning, Manyn, O Maning, O Manning), Catling, Tiaq., 284. Donnogh (Donock, Donogh), Kilc., 137. ___ Tiaq., 271, 283. - Donagh o moyle, Tiaq., 271. Hugh, Tiaq., 175, 270-1, 283.
Hugh fitz Thomas, Tiaq., 284. — John, Tiaq., 270, 283. - see Oage. - Morlogh, Tiaq., 282. — Teig, Tiaq., 282-3. - Teig mc Donnell reagh, Tiaq., 283. - Thomas, Kilc., 144-5 — Tiaq., 283-4 — William, Tiaq., 271. O Marcho, Davy, see O Morocho. MARTIN (Martine) [], Moy., 58.

— Dominick, Moy., 73-4 --- Edmund, Moy., 76. - George, Moy., 82. - Jeffrey (Jeffry), B'hinch, 14, 17, 30,

32-3, 35-6.

MARTIN, Julian, Moy., 74. — Mary, Moy., 74. — Nicholas, B'hinch, 36. --- Kilc., 142. --- Oliver, Dunk., 233, 235, 247-53 — Kilt., 44-9, 52-5. — Moy., 58, 74, 81. - Peeter, Kilc., 138, 147. — Kilt., 48-9, 53. — Richard (Rickard), Athen., 325, 327. - B'hinch, 14-22, 29-30, 34, 36, B'moe, 164-7.
Clare, 87-8, 102. -- Clonmacn., 124. Dunk., 240, 242-4, 249. — — Dunm., 294. Kilc., 135, 140, 147-8. his children, Kilc., 135. --- Kilt., 44-5, 50-1, 53. - Leit., 215, 217-8, 221-3, 225. - Longf., 202-3. --- Lough., 330, 333, 340-2. - Moy., 58-60, 62, 64-5, 67-72, 74-6, 79-83. Tiaq., 274. - - lawyer, Tiaq., 273. - Robert, Clare, 101. ___ Kilt., 55-— Moy., 58-69, 72, 76. — Stephen, Clare, 100. — Moy., 61, 63-4.
— William, his heires, Moy., 74.
— William fitz William, Dunk., 233, --- William fitz William fitz Robert, Dunk., 256. Masson (Mason), Robert, Kilt., 50. — Leit., 211, 213, 220-1. ____ Longf., 178. MATHEWS (Mathewes), Francis, B'hinch, 17. Mawes, John, Leit., 207.
Mc Maughan, Dermot, B'hinch, 34. MEADE, Dominick, Leit., 221-2, 225. MEATH, bishop of, see Jones, Henry. MEREDITH (Merredith, Merridith), sir Thomas, B'hinch, 14, 16-7, 19-20, 29. — Kilt., 44. — Moy., 62-5. MICHELL, James, Tiaq., 272. Mc Mickenn, Shane, Leit., 225. MILLER, Robert, Clare, 101. O MOENY, Hugh mc Brien (Bryan) mc Hugh, Dunk., 245. —— Lough., 332, 335. Монан, Bryan, Clare, 112. Mollyn, Richard, Tiaq., 274. Molloy, Hugh, Clare, 106-9. - Dunk., 241-3. O Money, Thomas, Dunk., 246. O MONYNE, Thomas mc Hugh, Kill., 261. Moore, Garrett, Dunk., 249, 256. — Longi., 190-, 194, 196, 200. - Tiaq., 273 - Col. Garrett Athen., 312, 323. —— Dunm., 305. - Kilt., 47-8. — Leit., 215, 219-20. — Longf., 178, 181, 185, 188-91, 193-7, 199-200. — — Tiaq., 272. — Garrett fitz John, Longf., 189, 193, 199. — John oge, Dunk., 234. — Neale mc Murtagh, Longf., 189. MORAN, Dermot, Dunm., 298. - see Muran. Mongan, Charles, Dunk., 234, 246, 248, 250.

56	INDEX OF
Morgan, John, Dunk., 229, 234, 242, 247, 250-1	r, O.
——————————————————————————————————————	OAGE (? a surname, ?= Manin), John, Tiaq., 283. OBIKIN (Obbykin), Bryan, Dunm., 298-9. Mc Onelly, Donogh, Kilt., 54. Mc Oresly, Donogh, Kilt., 53.
O Morocho (O Marcho, O Moroho), Davy (Dony Clare, 115-6.	— B'moe, 165, 168, 171.
 — Edmd., Clare, 116. O Morris (Morris, Morriss, Morrrise), Dermo Tiaq., 283. — Gilla Patrick, Tiaq., 272. — Kilpatrick, Kilc., 147. — Laughlin, Kilc., 147. — Margeret (Margarett), Athen., 313. 	t, — Rin., 204-5. — Ross, 27. — Tiaq., 174-6, 269. — George (? recte sir Edward), Tiaq., 175. — Joseph, Dunk., 256. Ossory, earl of, see Butler, Thomas.
— Kilc., 136. — Mary, Athen., 313. — Thomas, Kilc., 147. — William, Kilc., 147. Moston, Richard fitz William, Longf., 204. — Richard fitz William fitz Robert, Longf. 203. MOUNTRATH, Countess of, see Coote, Jane.	— — Kilc., 146. — these entries may refer to his
— Earl of, see Coote, sir Charles. MULLONE, Edmd., Longf., 202. O MULLVIHILL, Daniell, Longf., 202. — Donnogh mc William, Longf., 198. — Edmund mc Shane, Longf., 198. — John mcDonnell, Longf., 198. MURAN, Davey, Dunm., 298. — see Moran.	successor, John Hodson (1667-86). — archbishop of Tuam (1667-79), see entries under his predecessor, Samuel Pullen (1661-7). PARRER, James, Lough., 330. PEIRSE (Peirce, Pierce), Dudley, Dunk., 245. — Kill., 259. — Deane Dudley, Clonmacn., 130. — Lough., 331.
N.	— Doctor Dudley, Clonmacn., 129. — Kill., 260.
NASCARNE (?= surname, ? Kelly), Hugh, Kike 144. O NAUGHTEN (Naughten, Nawghten), Andre mc Thom, Longf., 195.	[Peirse, Dudley], archdeacon of Tuam,
— John, Clonmacn., 128. — Daniell, B'moe, 164. O Nelle, John, Clare, 111. O Nellan, John mc Donnagh mc Thomas, Dunk	PEIRSE, Henry, Dunk., 245. Lough., 333. PELLY (Pilley, ? recte Kelly), Peeter, Clonmacn., 126-7.
Nelly (O Nelly), [], Dunk., 256. — Florence fitz Florence, Dunk., 241. — Nicholas, vicar, Dunk., 229.	— Longf., 187, 197, 202. — Thomas, Longf., 188-9, 191-2, 196, 200, 202. PENDERGAST, Jeffry, Tiaq., 274.
Mc Nemarra, Hugh, Kilt., 51. — John, Kilt., 50. — see also McConmarra. Netterville (Nettervile, Nettervill), Joh Kill., 259. — Mary, Kill., 258-9.	[PEYTON, Thomas], dean of Tuam [? 1625-37], Clare, 117.
— Nicholas, Kill., 258-9. Newcomen (Newcoman), sir Thomas, Ather 325-6. — Clare, 113. — Clonmacn., 127-8. — Dunk., 240. — Longf., 193. Newgent, Thomas, Leit., 206-7, 210, 212-3. — Longf., 187, 201-3.	Dunm., 302-3. ———————————————————————————————————
—— see Nugent. Nolan (Noland, Nollan, Nowlan, Nowlan Nowlane), Gregory, Clare, 96, 103, 10	
——————————————————————————————————————	Power, David, Leit., 208-14. Lough., 334-5, 337-9. James [? recte James Bourke], Dunk.,
— Dunm., 287, 291. — Patrick, Clare, 115-6. Nugent, Richard, earl of Westmeath, B'hinch, 30-2. — Longf., 185, 201-2.	— Dunm., 297. — James fitz William, Dunk., 254. — Longf., 178, 187, 202. — Col. Miloe (Millo), Kilc., 134-5, 141, 146.
see Newgent.	- Mawrice (Morrish), Dunm., 297-8.

```
PERSONS
    Power, Peeter, Dunk., 245.
    ____ Longf., 195.
            - Lough., 336.
       - Richard, Dunk., 234-7.
    — — Dunm., 297.
           — Leit., 220.
          - Lough., 332, 335-

    Derrybrine, Lough., 333.

   [PROUDE, Nicholas], dean of Clonfert, Kilc.,
                   identification based on year
                   1665: other possible names
are Richard Heaton and
                   Samuel Pullen.
    Pullen, Samuel, archbishop of Tuam (1661-7),
          B'hinch, 14.
            — B'moe, 165, 170-1.
                — Clare, 108, 115, 117, 119.
            - Dunm., 286, 290-2, 301-2,
                    305, 307, 309.
                 _ Leit., 214.
          — Ross, 38.
— Tiaq., (?) 173, 283.
— dean of Clonfert, see Proude,
          Nicholas.
   PURCELL, Garrett, Dunm., 297.
   - Phillip, Dunm., 295.
    - Redmond, B'moe, 167.
   PUREFOY, Capt. Peeter, Kilt., 55.
                      R.
   RALLY, James, Dunm., 289.
Mc Ray, Owen, Kilt., 45.
   READEING, Robert, Tiaq., 175.
    RELLY (Rely, ? recte Kelly), Connor, Clonmacn.,
           122.
         Edwd., Clonmacn., 122.
    - Ferdoragh alias Daniell, Clonmacn., 130.
    - Francis, Clonmacn., 130.
    - John mc Owen, Clonmacn., 130.
    — Thomas, Clonmacn., 122.
     — Walter, Clonmacn., 122.
Mc Robin, Shane, Ross, 26.
   Roch, David, Clonmacn., 125.
    -- Dominick, Clare, 116.
    ____ Longf., 197-8, 201.
    - Tibbot (Tibbott), Clare, 97, 99.
    ROCHFORD, Robert, Athen., 313-4, 316.
           - Leit., 223.
Mc Rogan (? scribal error for McEgan, q.v.),
       Carbery, Clonmacn., 128.

— Carlan, Clonmacn., 128.
    — Conlan, Clonmacn., 128, 130.
    — Daniell, Clonmacn., 126, 130.
— Daniell glasse (glassey), Clonmacn., 127-8.
    - Dwaltagh (Dwaltogh), Clonmacn., 128,
    - Laughlin, Clonmacn., 128, 130.
    - Owen, Clonmacn., 127.
      - Soloman, Clonmacn, 130.
    ROLPHIN, Redmund oge mc Redmund, see
          Dolphin, Redmund, &c.
 O Rorick, Teige mc Owen, Longf., 201.
         - his wife, Longf., 201.
    RUSH (Ruish), Thomas, Dunm., 289.
       - Thomas and wife, Kilc., 149.
    Ryan, Honora, Kile., 144.
```

- William, Kilc., 144.

SADLER, Thomas, Clare, 102-7, 112. St. Albans, earl of, see Bourke, Ulick, earl of Clanrickard. Sr. Francis, Abbey of, Moy., 77 St. George, sir George, B'moe, 165-7. — Dunm., 293-5, 298. — Tiaq., 174-5. — sir Oliver, B'moe, 169-70. --- Clare, 94-102, 113-4. — Dunm., 293-4, 296. Salt, Joseph, Dunk., 251, 253. Sands, William, Longf., 179. SAVAGE, mc Richard, Dunk., 235. Scawen, sir William, Dunk., 237-9, 241, 248. -- Leit., 206, — doctor, Ross, 23-7, 39, 41. Mc Shaen (Mc Shaene, Mc Shane), Clan., Leit., 221. - Richard, Dunm., 295. - William, 296. O SHAGHNESSY (Shaghness, Shaghnessey, Shaghnussey, Shawnully, Shawnussy, Shaghness, O Shaghnessey, O Shaghnessye, O Shaghnussey, O Shaghnussy, O Shawnussy), Charles, Kilt., 52. — Daniell, Kilt., 53-5. - Dermot, Moy., 7 - Dermot alias Gilladuffe mc Teige mc William, Dunk., 241. - sir Dermott, Kilt., 47, 49-50. — Donnell oge, Kilt., 53. - Gilleduff mc David mc Dermod, Dunk., 230. — James oge mc Hugh, Dunk., 241. — Maughin mc Dermott, Kilt., 51. - Mlaughlin mc Bryen mc William, Dunk. - Murtagh mc Teige mc William, Dunk., 241 — Owen mc Hugh, Kilt., 51-2. - sir Roger, Kilt., 47-55 - Roger oge, Kilt., 53. --- Rory, Kilt., 54 - Shane, Kilt., 52. — William, Dunk., 252, 254. — Kilt., 46-8, 53, 55. — William oge, Dunk., 250. - William mc Shan, Kilt., 51. SHAW, William, Athen., 318-9. --- Clare, 113. ---- Dunk., 231, 251. — Kilt., 44-5. — Longf., 178. SHAWNULLY (Shawnussy), see O Shaghnussey. SHEA (Shee), John, Athen., 323-4, 327. — B'moe, 167-9. --- Clare, 105. -- Dunk., 228, 240, 246, 248, 250, 256. --- Kilc., 142. --- Longf., 197. — Tiaq., 273, 276. — Richard, Kilc., 148. - Leit., 210-11. - Robert fitz Henry, Kilc., 148-9. Ny Sheeda, Onnora, Leit., 225. SHEILE, Tirlagh, Longf., 197. SHERARD, Walter, Dunm., 286. SHORTALL, Peirce, B'moe, 168. Mc Show, see Joyce. Skahell, Rose, B'moe, 166.

SKELTON (Skelletton), Stephen, Clare, 98.

INDEX OF PERSONS

	SKERRITT (Skerred, Skerret, Skerrett), Dominick	TASEBO
	Clare, 86-8, 97-8. —— Edmond (Edmund), Clare, 93-101, 113-4, 118-9.	TAYLO
	— Martin, Clare, 93, 95, 110-12, 114, 117. — Peeter, Kilt., 44, 51.	TEASBO
	—— Stephen, Clare, 114. —— William, Clare, 115. SLINGSBY (Slingesbey, Slingesby), sir Henry,	Mc Teige, Teirn
	B'moe, 171. — Tiaq., 174, 268-9, 272, 280-1.	Telle: Tenne
	SMITH, Thomas, Athen., 326-7. ————————————————————————————————————	Тномр
	SMOYNE (? a surname) mc Edmund, Kilc., 148. ————————————————————————————————————	
0	Soolyvan, Murrogh mc Teige, Moy., 64. Rory mc Teige, Moy., 64.	
	Soule, Edmond, Tiaq., 271.	-
	Spencer, William, Clonmacn., 129-30.	TILSON
	Spillman, Erasmus, Kilc., 134-5, 145. ————————————————————————————————————	Tobin
	STANLEY, Michael (Michaell), B'moe, 169.	V
	Stanton, George, Dunm., 291-3. ————————————————————————————————————	O Toole
	STOAKES, Nicholas, Kill., 258.	<u> </u>
	STRANGE, Richard, B'moe, 166-7.	i
	SUTTON, John, Kill., 258-60.	
Mc	SWINIE (Mc Swinny, Mc Swyne, Mc Swyny,	č
	Swinnie), Colla, Dunk., 238. —— Donnell, Athen., 312-3.	F
	—— John, Tiag., 273.	
	— John mc Edmund, Kilc., 149. — Roland mc Donall, Kilc., 149.	O Trassy
	SWOYNE, Edmund mc Donnogh, Kilc., 148.	J
	— see also Smoyne.	
	SYMPSON, Mathew, B'moe, 167-8.	
		TRENC
	T.	TENC
	TAAFFE, Elizabeth, Clare, 90, 113.	= j
	Tiaq., 273.	
	— Lucas, Dunm., 304-7.	TRIML
	— his wife, Dunm., 305. — Tiaq., 174.	TRIME
0	Tagh (? recte O Fagh), John, Kilt., 53.	T
	Teige, Kilt., 53. TALBOTT (Talbot), James, Tiaq., 273.	TUAM,
	Jane, Lough., 333, 335.	

INDEX OF	PI
TASEBORROUGH (Teasborrough), Cressey,	ľ
B'hinch, 33.	
— Ross, 25, 27-8.	
Taylor, Walter, Clonmacn., 129, 131.	
—— —— Dunk., 233, 251, 255. —— —— Kilt., 51.	
Transportation on Topohorrough	
TEASBORROUGH, see Taseborrough. Mc Teige, Feaffy, Dunm., 298.	
Teirna, Murragh, Tiaq., 281.	
Tellevy, William, Clare, 113.	
TENNER (? recte Fenner), Richard, B'moe,	
167-9.	
THOMPSON, Mau. (Maw., Morriss), B'hinch,	
71.6	
Clonmacn., 122.	
Dunk., 229, 245, 248.	
—— — Kilt., 50.	
Leit., 206, 212, 221.	
Lough., 331-2, 341-2.	
— — — — — — — — — — — — — — — — — — —	100
hishon of and King Edward	
Tobin (Tobbin, Tobine, Tobyn), John, B'moe,	
167-8.	
— Walter, B'moe, 168-9.	1
O TOOLE (O Tooler), Connor, B'hinch, 21. — David me Killaduffe, B'hinch, 21.	
David mc Killaduffe, B'hinch, 21.	
— David me Plataie, B filines, 20.	
Dowallagh (Dwauld), B'hinch, 21.	1
Hugh mc Bryan, B'hinch, 20.	
— Hugh me Bryan, B'hinch, 20. — John, B'hinch, 21. — Owane, B'hinch, 21.	
Dhalim me Dhaagh R'hinch at	
—— Phelim mc Turlogh B'hinch 20-1	
— Phelim mc Pheagh, B'hinch, 21. — Phelim mc Turlogh, B'hinch, 20-1. — Tibot (Tibbot) mc Bryan, B'hinch, 20.	
O Trassy (Trassy, Tressy), John mc Donell	1
O Trassy (Trassy, Tressy), John mc Donell mc Mlaghlin, Longf., 202.	
— John mc Daniell mc Mleagh, Longf., 202.	
 John mc Daniell mc Mleagh, Longf., 202. John mc Daniell mc Rory, Longf., 202. 	
- John mc Keadagh mc William, Dunk.,	
238.	
— Murrogh mc Donell, Longf., 202.	
Trench, Frederick (Fredick), Clonmacn.,	
——————————————————————————————————————	
— John Clonmacn. 125-6.	
Kilc., 138, 140, 147-8.	
— John, Clonmacn., 125-6. — Kilc., 138, 140, 147-8. — Tiaq., 273, 281.	
TRIMLESTON (Trimbleston, Trimblestowne,	
Trimlestowne), lord, see Barnewall,	Mill C
Matthias).	
TUAM, archbishop of, see Barlow, Randolph;	
Pullen, Samuel, and also Boyle,	
Richard.	1

1	TUAM, Ad., Dunm., 286.
	Archdeacon, Dunm., 290.
	(died 1662) and Pierse, Dudley (1662-99)
	— Dean of, Clare, 117.
	— — Dunm., 302-3. — ?= Peyton, Thomas (? 1625-37) and
	(= Peyton, Inomas (? 1025-37) and
	Buchanan, William (? 1661-9).
	Provost of, Dunm., 290, 302-3.
5:	Clare 117, 170
	— — Clare, 117, 119. — — Dunm., 290, 306.
40	TUITE, William, Dunk., 251.
	——————————————————————————————————————
	Tully (Tulley), Conly, Dunk., 246, 248, 250,
	252.
	Deane, Clonmacn., 128-30.
	— Dermott, Kilt., 50.
	— Dermott, Kilt., 50. — Edmd., Clonmacn., 131.
1/1/	- Farbisly (Fearebissy) mc Dermott mc
	Shane (Shaene), Lough., 337-8.
,	— Katherine, Kilc., 144.
	- Keavas mc Florence mc Keavas, Dunk.,
	245.
	— Kivas fitz Fluence, Lough., 332.
	— Mary, Dunk., 248, 250, 252.
	— Thomas, Tiaq., 271. — William, Tiaq., 270.
- 1	TYERNEY, Andrew mc Rickard mc Teige,
	Dunk., 242.
	U,
3	Underwood, James, Dunk., 255.
11	UPTON, Arthur, Athen., 320, 323-4, 326.
11.	— — Clare, 95-6, 112. — — Kilc., 136.
2.	Kile., 136.
	Kilt., 47, 50, 53.
100	——— Tiaq., 273-7.
1911	
	V.
'	Vaughan, Hector, Clonmacn., 127.
	John, Dunm., 293-4.
	Owen, Tiaq., 175.
	W.
8	
	WADDINGTON, sir Henry, Dunk., 228-9, 235-6,
	246-8, 251, 255.
13	— Kilt., 45. — Leit., 206, 211, 215-7, 221. — Tiaq., 175.
20	— Leit., 206, 211, 215-7, 221.
	——————————————————————————————————————

1	Wall, John, Kill., 258-60. ————————————————————————————————————
	John mc Ulick, Athen., 314.
	— mc Ulick oge (?= John mc Ulick), Athen.,
	314.
	Peter, Athen., 315.
	— Walter, Athen., 316. Mc Ward, Ennis, Tiaq., 274.
	Mc Ward, Ennis, Tiaq., 274.
	Hugh, Kilt., 48.
	Tiaq., 274.
	WESTMEATH, earl of, see Nugent, Richard.
	WHALEY (Whalley), John, Athen., 325.
	— — Dunk., 243-4. — — Leit., 216.
	——————————————————————————————————————
	— Mov., 72-4.
	— Lough., 333, 335. — Moy., 72-4. White, Nicholas, Leit., 217-21.
	—— Inomas, Kill., 258-60.
	Wickombe (Whikecomb, Wickcombe), Chris-
	topher, Kill., 258, 263. —— Marcus, Kill., 260, 263.
	Marcus, Kill., 260, 263.
	Mc William, William mc Rickard Feagh, Lough.,
	Wilson, Edward, Dunm., 289.
	Wolley, Edward, bishop of Clonfert and
	IZII a a day at Day 1
	Kilmacduagh, Dunk., 232, 249-50. — Kilc., 140. — Kilt., 46-7. — Leit., 207. — Longf., 186, 189-90, 192, 196-7 — Lough., 330-1. — Tiaq., 272, 274. — note that the year 1665 was
	Kilt., 46-7.
	—— —— Leit., 207.
	—— —— Longf., 186, 189-90, 192, 196-7
	Lough., 330-1.
	note that the year 1665 was the basis of identification.
	Wolley's predecessor was
	William Bayly (1644-64)
	WOOLHOUSE OF WOODHOUSE, John arch-
	deacon of Tuam, died 1662, Dunm.,
	290.
	see Tuam, archdeacon of.
	X.
	7.77
	Y.
	YELVERTON, George, Dunk., 248, 250.
	- Kate, alias Donnellan, Dunk., 248, 250.
	YORK (Yorke, Yourke), Duke of, Athen., 315.
	— — Clare, 90.
	——————————————————————————————————————
	248.
	——————————————————————————————————————
	Lough., 330-3, 340-2.
	0 7 33 37 34











